

Route 9 Priority Corridor Study Framingham and Natick, Massachusetts



Route 9 Priority Corridor Study

Framingham and Natick, Massachusetts

Project Manager Seth Asante

Project Principal Mark Abbott

Data Analysts Kathy Jacob Julie Dombroski

Graphics
Kenneth Dumas

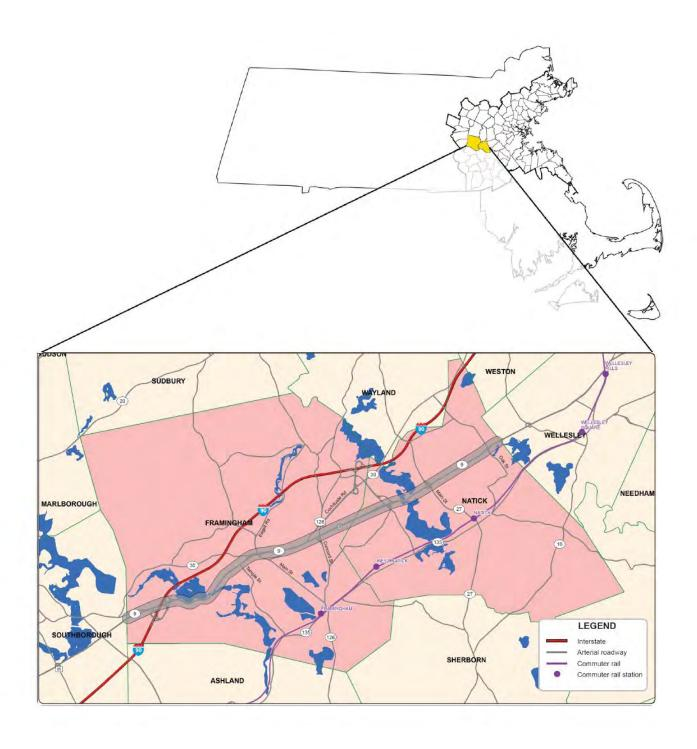
Cover Design Kim DeLauri

Editor
David Davenport

The preparation of this document was supported by Federal Highway Administration through MPO Combined PL and 5303 #112310 and MPO Combined PL and 5303 #114674.

Central Transportation Planning Staff is directed by the Boston Region Metropolitan Planning Organization (MPO). The MPO is composed of state and regional agencies and authorities, and local governments.

July 2022



For general inquiries, contact

Central Transportation Planning Staff State Transportation Building Ten Park Plaza, Suite 2150 Boston, Massachusetts 02116 857.702.3700 ctps@ctps.org ctps.org

The Boston Region Metropolitan Planning Organization (MPO) operates its programs, services, and activities in compliance with federal nondiscrimination laws including Title VI of the Civil Rights Act of 1964 (Title VI), the Civil Rights Restoration Act of 1987, and related statutes and regulations. Title VI prohibits discrimination in federally assisted programs and requires that no person in the United States of America shall, on the grounds of race, color, or national origin (including limited English proficiency), be excluded from participation in, denied the benefits of, or be otherwise subjected to discrimination under any program or activity that receives federal assistance. Related federal nondiscrimination laws administered by the Federal Highway Administration, Federal Transit Administration, or both, prohibit discrimination on the basis of age, sex, and disability. The Boston Region MPO considers these protected populations in its Title VI Programs, consistent with federal interpretation and administration. In addition, the Boston Region MPO provides meaningful access to its programs, services, and activities to individuals with limited English proficiency, in compliance with U.S. Department of Transportation policy and guidance on federal Executive Order 13166.

The Boston Region MPO also complies with the Massachusetts Public Accommodation Law, M.G.L. c 272 sections 92a, 98, 98a, which prohibits making any distinction, discrimination, or restriction in admission to, or treatment in a place of public accommodation based on race, color, religious creed, national origin, sex, sexual orientation, disability, or ancestry. Likewise, the Boston Region MPO complies with the Governor's Executive Order 526, section 4, which requires that all programs, activities, and services provided, performed, licensed, chartered, funded, regulated, or contracted for by the state shall be conducted without unlawful discrimination based on race, color, age, gender, ethnicity, sexual orientation, gender identity or expression, religion, creed, ancestry, national origin, disability, veteran's status (including Vietnam-era veterans), or background.

A complaint form and additional information can be obtained by contacting the MPO or at http://www.bostonmpo.org/mpo_non_discrimination. To request this information in a different language or in an accessible format, please contact

Title VI Specialist
Boston Region MPO
10 Park Plaza, Suite 2150
Boston, MA 02116
civilrights@ctps.org

By Telephone:

857.702.3702 (voice)

For people with hearing or speaking difficulties, connect through the state MassRelay service:

Relay Using TTY or Hearing Carry-over: 800.439.2370

Relay Using Voice Carry-over: 866.887.6619 Relay Using Text to Speech: 866.645.9870

For more information, including numbers for Spanish speakers, visit https://www.mass.gov/massrelay

Abstract

The Route 9 Priority Corridor Study focuses on one of the locations identified in the Needs Assessment for Destination 2040, the Metropolitan Planning Organization's (MPO) Long-Range Transportation Plan (LRTP) endorsed in 2019. The LRTP is used to guide investment decisions regarding transportation infrastructure improvements in the Boston region. The MPO prioritized Route 9 in Framingham and Natick for study after considering a number of factors: the need to address poor safety conditions and traffic congestion; the desire to enhance multimodal transportation; and the potential for recommendations from the study to be implemented. This report details the existing conditions, assesses safety and operational problems, discusses options for improvements, and makes recommendations for implementing improvements. The recommendations, if implemented, would transform the roadway into a more pedestrian- and bicyclist-friendly roadway, improve safety at high-crash locations, make traffic flow and operations efficient, support local businesses, and promote multimodal transportation.

TABLE O	F CONTE	NTS	PAGE
Executiv	e Summ	ary	9
ES.1	Backgr	ound	9
ES.2	Existing	g Conditions and Needs Assessment	9
ES.3	Improv	ements	10
		Short-Term Improvements	10
		Long-Term Improvements	11
ES.4	Conclu	sion	11
Chapter	1—Intro	duction	13
1.1	Origin (of Study	13
Chapter	2— Stud	ly Location and Process	15
2.1	Selection	on Process	15
2.2	Study (Goals and Objectives	17
2.3	Adviso	ry Task Force	17
Chapter	3—Road	lway Characteristics	19
3.1	Route 9	9 Corridor	19
3.2	Major (Crossing Streets	19
	3.2.1	California Avenue	19
	3.2.2	Country Club Lane	21
	3.2.3	Temple Street	21
	3.2.4	Maynard Road	21
	3.2.5	Main Street and Edgell Road	21
	3.2.6	Prospect Street	22
	3.2.7	Cochituate Road	22
	3.2.8	Concord Street (Route 126)	22
	3.2.9	Caldor Road	22
	3.2.10	Speen Street	23
	3.2.11	Oak Street	23
3.3	Study I	ntersections	23
	3.3.1	Route 9 and California Avenue Intersection	23
	3.3.2	Route 9 and Country Club Lane Intersection	24

		3.3.3	Route 9 at Temple Street Intersection	24
		3.3.4	Route 9 at Edgell Road/Main Street Intersection	.25
		3.3.5	Route 9 at Prospect Street Intersection	25
		3.3.6	Route 9 at Cochituate Road Interchange	26
		3.3.7	Route 9 at Route 126 (Concord Street) Intersection	26
		3.3.8	Route 9 at Caldor Road Intersection	26
		3.3.9	Route 9 at Speen Street Interchange	.27
		3.3.10	Route 9 at Oak Street Intersection	.27
Chap	oter 4	—Data (Collection	. 29
4	l .1	Traffic D	Oata	.29
4	1.2	Intersec	tion Layouts And Signal Timing Data	29
4	1.3	Crash D	oata	.29
4	1.4	Projects		29
Chap	oter 5	—Existi	ng Conditions	. 31
5	5.1	Walking	, Biking, and Riding the Bus	31
		5.1.1	Walking and Biking Volumes	31
		5.1.2	Challenging Environment for People Walking	34
		5.1.3	Walking Level of Service	36
		5.1.4	Challenging Environment for People Biking	36
		5.1.5	Biking Level of Service (BLOS)	39
		5.1.6	Challenging Environment for People Riding the Bus	39
5	5.2	Driving i	in the Corridor	39
		5.2.1	Vehicle Volumes	.40
		5.2.2	Intersection Levels of Service (LOS)	.40
		5.2.3	Crash Summaries	.48
		5.2.4	Analysis of Collision Diagrams	.49
		5.2.5 Ch	naracteristics of the Crashes	.49
5	5.3	Needs		50
Chap	oter 6	—Impro	vements	. 63
6	6.1	Corridor	-Wide Improvements	63
6	6.2	Intersec	tion-Related Improvements	64
6	3.3	Short-Te	erm Improvements	64

	6.4	Long-1	Ferm Improvements	76
	6.5	Future	Levels of Service (LOS)	76
		6.5.1	Intersection LOS	76
		6.5.2	Pedestrian LOS	81
		6.5.3	Bicycle LOS	
	6.6		Impacts of Proposed Improvements	
,				
(napter	/—Cond	clusion and Next Steps	89
ΤΔ	BLES			
		oute 9 F	Projects in Framingham and Natick	30
			iod Walking and Biking Volumes	
			on Level of Service Criteria	
			of Intersection Crash Statistics: 2015–19	
		,		
FIC	GURES			
F	Figure 1 F	Regional	I Map	16
			tersections	
	•	•	th High Potential of Walking and Biking Trips: Framingham	
	•		th High Potential of Walking and Biking Trips: Natick	
	_		Challenges	
	•	_	hallenges	
	•	_	y Peak-Hour Turning Movement Volumes and Speed Regulation.	
	•	-	Conditions: Weekday AM Peak-Hour Level of Service and Delays	
	•	•	Conditions: Weekday PM Peak-Hour Level of Service and Delays	
F	igure 10	Problen	ns: Route 9 and California Avenue Intersection	51
F	igure 11	Problen	ns: Route 9 and Country Club Lane Intersection	52
			ns: Route 9 and Temple Street Intersection	
F	igure 13	Problen	ns: Route 9 and Maynard Road Intersection	54
			ns: Route 9 and Main Street/Edgell Road Intersection	
F	igure 15	Problen	ns: Route 9 and Prospect Street Intersection	56
F	igure 16	Problen	ns: Route 9 and Cochituate Road Intersection	57
F	igure 17	Problen	ns: Route 9 and Concord Street (Route 126) Interchange	58
F	igure 18	Problen	ns: Route 9 and Caldor Road Intersection	59
F	igure 19	Problen	ns: Route 9 and Speen Street Interchange	60
			ns: Route 9 and Oak Street Intersection	
F	igure 21	Improve	ements: Route 9 and California Avenue Intersection	65
	_	-	ements: Route 9 and Country Club Lane Intersection	
	_	-	ements: Route 9 and Temple Street Intersection	
F	iaure 24	Improve	ements: Route 9 and Maynard Street Intersection	68

Figure 25 I	mprovements: Route 9 and Main Street/Edgell Road Intersection	69
Figure 26 I	mprovements: Route 9 and Prospect Street Intersection	70
Figure 27 I	mprovements: Route 9 and Cochituate Road Intersection	71
Figure 28 I	mprovements: Route 9 and Concord Street (Route 126) Interchange	72
Figure 29 I	mprovements: Route 9 and Caldor Road Intersection	73
Figure 30 I	mprovements: Route 9 and Speen Street Interchange	74
Figure 31 I	mprovements: Route 9 and Oak Street Intersection	75
Figure 32 S	Separated Bike Lane Designs	77
Figure 33 F	Roadway Accommodation Improvement Alternatives	78
Figure 34 E	Examples of Bike Accommodations	79
Figure 35 S	Safe Crossing Opportunities: Improvements for Walking and Biking	80
Figure 36 2	2030 Conditions: Weekday AM Peak-Hour Level of Service and Delays	82
Figure 37 2	2030 Conditions: Weekday PM Peak-Hour Level of Service and Delays	84

APPENDICES

Appendix A: Advisory Task Force, Comments, and Selection Process

Appendix B: Pedestrian and Bicycle Levels of Service

Appendix D: Traffic and Signal Timing Data
Appendix D: Intersection Level of Service Analysis

Appendix E: Traffic Safety Data

Appendix F: MassDOT Highway Division Project Development Process

Executive Summary

ES.1 BACKGROUND

The Boston Region Metropolitan Planning Organization (MPO) selected Route 9 in Framingham and Natick as the subject of a corridor study in federal fiscal year 2021. The study focused on one of the locations identified in the Needs Assessment for the MPO's Long-Range Transportation Plan, *Destination 2040*. The location was prioritized for study after considering a number of factors, including the need to address poor safety conditions and traffic congestion; desire to enhance multimodal transportation; need to maintain regional travel capacity; and the potential to implement the study recommendations. This report analyzes the existing conditions, assesses safety and operational problems, and develops improvements.

ES.2 EXISTING CONDITIONS AND NEEDS ASSESSMENT

Route 9 in Framingham and Natick is a two-way, four-lane principal arterial under the jurisdiction of the Massachusetts Department of Transportation (MassDOT). A series of maps are included in this report. The maps in Figures 1 and 2 show the study area and the study intersections. Because of the long corridor (approximately nine miles) the study was focused on improving safety, operations, and multimodal transportation at key locations along the corridor. MassDOT Highway Division and MPO staff collected and assembled the data used to assess the existing conditions and identify problems in the corridor. The data included vehicular, pedestrian, and bicycle volumes; traffic speeds; and crashes.

Key concerns for people walking include poor accommodations such as crossing safety issues, poor sidewalk conditions, lack of pedestrian activated signals and pushbuttons on side streets, limited safe crossing opportunities, long crosswalks without refuge areas, gaps in the sidewalk network, insufficient crossing times, and curb ramps that are not compliant with the Americans with Disabilities Act (ADA).

Key concerns for people biking include, but are not limited to, lack of safe biking facilities such as separated bike lanes, high volumes and speeds of vehicles, crashes involving people biking, and lack of awareness for people biking. Although there are bikeable shoulders on Route 9, they are not marked as bike lanes, are of inconsistent width, and end at the signalized intersection where the shoulders are used as turn lanes. In addition, there is a considerable variation in posted speed limits throughout the corridor (40 miles per hour [mph] to 50 mph) that results in increased stress levels for people biking.

A key concern for people driving in the corridor is the greater-than-expected number of crashes: three intersections are on the list of the Top 200 high-crash locations in Massachusetts and eight intersections (including the three top 200 high-crash locations) are on the list of Highway Safety Improvement Program (HSIP) crash clusters. For many of the crashes, the contributory factors include lack of advance intersection lane control signs, pavement markings, yellow retroreflective borders on signal head backplates, and inadequate street lighting leading to high number of nighttime crashes. Additional contributory factors are short acceleration and deceleration lanes, horizontal and vertical curves that limit sight distances, and lack of advance notifications. In addition, human factors such as failure to yield, inattention or distraction, following too closely, ignoring traffic control regulations, and other aggressive driving behaviors contributed to the high number of crashes.

People riding the bus are also presented with challenges in the corridor, which in many ways are similar to those walking or biking listed above. Additional challenges for bus operations and riders include lack of safe bus stops on Route 9 as several major intersections lack space for dedicated bus stops. In addition, congestion effects travel time and on-time performance of the buses as the corridor lacks transit signal priority equipment.

ES.3 IMPROVEMENTS

MPO staff, working with an advisory task force (representatives from MassDOT, the City of Framingham, and Town of Natick) developed short- and long-term improvement for the corridor.

Short-Term Improvements

The short-term improvements are typically low cost, relatively uncomplicated and inexpensive to implement, require minimal design efforts, and typically take fewer than five years to implement. These improvements can be included in MassDOT projects and in corridor or maintenance activities. They include upgrading sidewalks and curb ramps to MassDOT standards and ADA-compliance; adding countdown timers to help expedite pedestrian crossings; painting high visibility crosswalks; adding new or repainting pavement markings; upgrading signs and advance notifications; and repairing poor sidewalks. Additional short-term improvements include retiming signals to reduce congestion, modifying change

¹ An HSIP crash cluster is a location in which the number and severity of crashes—as measured on the Equivalent Property Damage Only (EPDO) index—ranks the location among the top five percent of crash clusters in the region. The EPDO method assigns weighted values to each crash based on whether the crash resulted in property damage (unweighted), injury (weighted by five), or a fatality (weighted by 10).

and clearance intervals to MassDOT standards, and adding retroreflective backplates with yellow borders to the signal heads to make them more visible to motorists.

Long-Term Improvements

The long-term improvements, generally high cost, require more design and engineering efforts and more funding resources. These improvements would focus on modernizing the roadway to make it safer and multimodal. They include reconstructing intersections, closing gaps and upgrading sidewalk network, adding separated bike lanes, and upgrading signal equipment. Additional long-term improvements include constructing new at-grade or grade-separated crossings for people walking and biking, upgrading emergency vehicle preemption systems, improving bus transit accommodations at selected locations, and installing bus transit priority signal systems.

ES.4 CONCLUSION

The concepts developed in this study provide MassDOT, the City of Framingham, the Town of Natick, and other stakeholders an opportunity to review the improvements for addressing deficiencies in the corridor before committing design and engineering funds to a roadway improvement project. This document provides a guide for possible improvements on this roadway; however, MassDOT, the City of Framingham, and the Town of Natick are not obligated to make these improvements. If implemented, the proposed improvements offered in this report would increase traffic safety, make traffic operations more efficient, and modernize the roadway to accommodate all users. The study aligns with the Boston Region MPO's goals of increasing safety on the region's highway system; modernizing roadways to improve capacity and mobility by expanding the quantity and quality of walking and bicycling infrastructure; making transit service more efficient; reducing congestion; and preserving the transportation system.

Chapter 1—Introduction

1.1 ORIGIN OF STUDY

The Boston Region Metropolitan Planning Organization (MPO) has been conducting studies of roadway corridors identified through the Needs Assessment of the Long-Range Transportation Plan (LRTP) as needing infrastructure improvements to address safety, mobility, and traffic operations problems. Municipalities in the region and the Massachusetts Department of Transportation (MassDOT) have been receptive to these studies, which provide the opportunity to review conceptual options to improve a specific arterial segment before committing design and engineering funds to a project. If a proponent initiates a project that qualifies for state and federal funds, the study's documentation may be useful to both MassDOT and the project proponent for completing MassDOT Highway Division's project initiation forms, identifying problems along the corridor, justifying the need for improvements, and providing improvement concepts to advance into the preliminary design and engineering stages.

MPO staff identified a number of arterial roadway segments listed in the LRTP that should be prioritized because the roadways require maintenance, modernization, and safety and mobility improvements. To address the problems that exist in some of these arterial segments, a LRTP priority corridor study was included in the federal fiscal year (FFY) 2021 Unified Planning Work Program (UPWP).³ Staff selected Route 9 in the City of Framingham and the Town of Natick as the subject of the priority corridor study. MPO staff selects locations for study (considering agency, municipal, subregional, and other public feedback) and collects data, conducts technical analysis, and recommends improvements. Recommendations from the study are sent to implementing agencies, which may choose to fund improvements through various federal, state, and local sources, separately or in combination.

² Boston Region Metropolitan Planning Organization, *Destination 2040: The New Long-Range Transportation Plan of the Boston Region Metropolitan Planning Organization*, endorsed by the Boston Region MPO on August 29, 2019.

³ Boston Region Metropolitan Planning Organization, Unified Planning Work Program, FFY 2021, endorsed by the Boston Region Metropolitan Planning Organization on July 16, 2020.

Chapter 2—Study Location and Process

2.1 SELECTION PROCESS

On November 7, 2020, the Boston Region Metropolitan Planning Organization (MPO) identified Route 9 in the City of Framingham and the Town of Natick for study, following a selection process that involved a review of safety conditions, congestion, multimodal and regional significance of the roadway, regional equity, and the potential for implementing study recommendations.^{4,5,6,7,8,9} Figure 1 shows the study corridor and the surrounding area.

The study location was selected from a list of 44 arterial segments in 37 municipalities in the Boston Region MPO area. ¹⁰ A copy of the technical memorandum describing the selection process is included in Appendix A. Massachusetts Department of Transportation (MassDOT) Highway Division District 3, the MassDOT Office of Transportation Planning, the City of Framingham, and the Town of Natick supported the study of Route 9 by collecting data needed for the analyses, reviewing documentation of existing conditions, identifying problems, and developing improvements to mitigate the problems.

⁴ Safety Conditions: The location has a higher-than-average crash rate for its functional class; contains a crash cluster that makes it eligible for HSIP funding; contains a crash location on MassDOT Highway Division's Top High Crash Locations Report; or has a significant number of pedestrian and bicycle crashes (two or more per mile).

⁵ Congested Conditions: The travel time index is at least 1.3. The travel time index is the ratio of the peak-period travel time to the free-flow travel time.

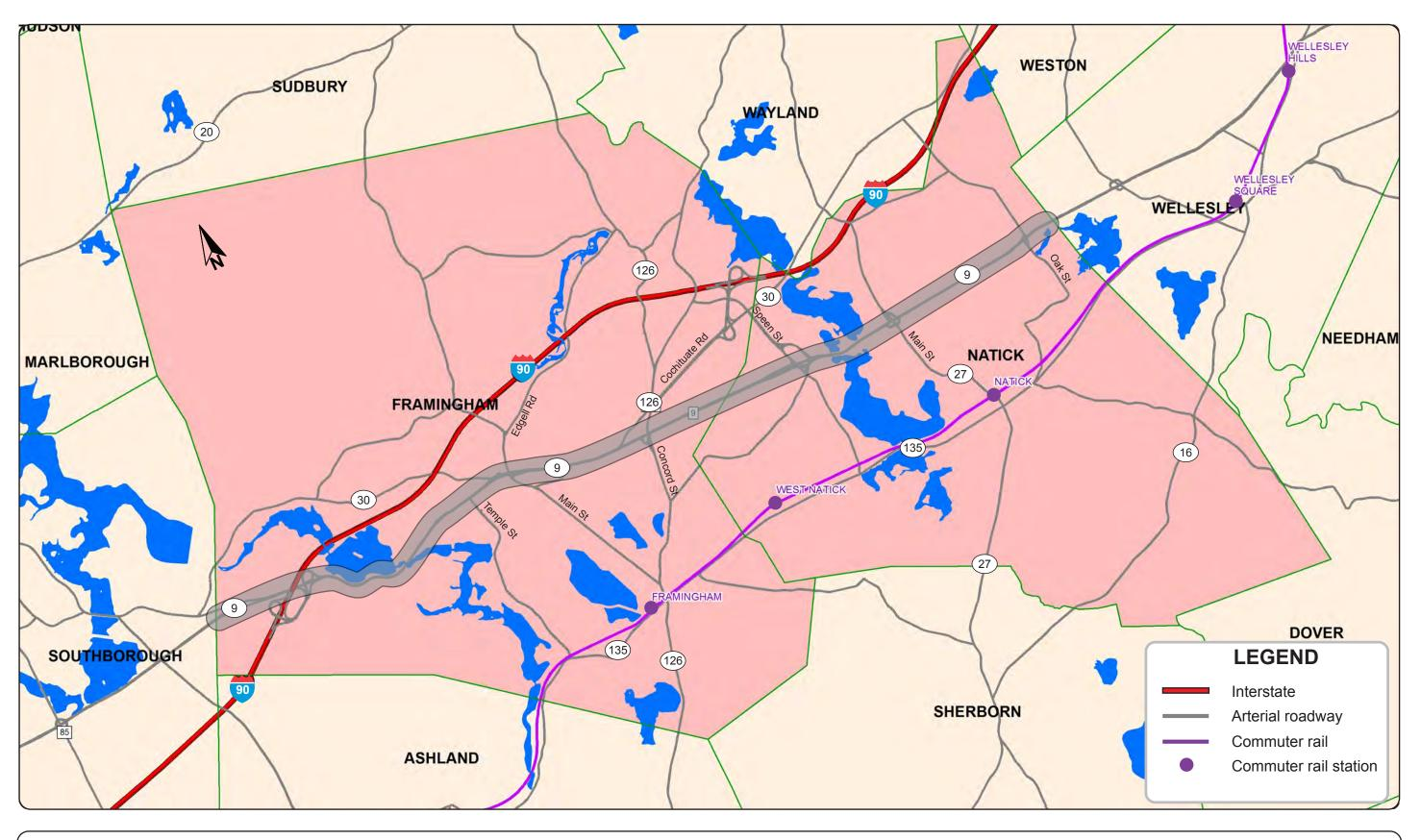
⁶ Multimodal Significance: The roadway carries one or more bus routes or is adjacent to a transit stop or station; the roadway supports bicycle or pedestrian activities or there is a project planned that will support these activities; there is a need to accommodate people who walk and bicycle and improve transit on the roadway; or there is a significant amount of truck traffic on the roadway serving regional commerce.

⁷ Regional Significance: The roadway is on the National Highway System; carries a significant portion of regional traffic (average daily traffic of 20,000 vehicles or more); lies within 0.5 miles of environmental-justice transportation analysis areas or zones; or is essential for the region's economic, cultural, or recreational development.

Regional Equity: To ensure that, over time, all subregions in the MPO's planning area receive support from the MPO in the form of UPWP planning studies, during each funding cycle, MPO staff select no more than one location per subregion to study and choose a location in a different subregion from the location studied in the preceding cycle.

⁹ Implementation Potential: The study location is proposed by the jurisdictional agency or agencies for the roadway; proposed or prioritized by a subregional group; or identified as a priority for improvement by other stakeholders.

¹⁰ Boston Region Metropolitan Planning Organization, Selection of FFY 2020 LRTP Priority Corridor Study Location, Technical Memorandum, November 7, 2019.



BOSTON REGION MPO

Figure 1 Regional Map Addressing Priority Corridors from the LRTP Needs Assessment: Route 9 in Framingham and Natick

2.2 STUDY GOALS AND OBJECTIVES

MassDOT, the City of Framingham, and the Town of Natick have shown a commitment to improving conditions to transform this car-centric corridor into a route for everyone by

- increasing safety for motorists, pedestrians, and bicyclists;
- increasing the quality and quantity of walking and bicycling options;
- modernizing the roadway and making travel more efficient and reliable;
 and
- supporting economic vitality and livability of the communities.

Toward that end, the objectives of this study were to

- collect data on roadway conditions and users;
- analyze data and identify existing problems;
- determine the needs of the corridor considering people who walk, bicycle, drive, or take the bus; and
- develop improvement concepts to address problems and needs.

2.3 ADVISORY TASK FORCE

Stakeholder participation is a crucial part of any study. Hence, MPO staff used a number of methods to engage stakeholders in planning for improvements to Route 9. An advisory task force composed of representatives from Framingham, Natick, MassDOT, and MetroWest Regional Transit Authority was established to guide this study. MPO staff met with the task force to discuss existing problems and proposed improvements. MPO staff also participated in Road Safety Audits that were conducted for the corridor. This report reflects the task force's feedback as well as the safety audits members' feedback. Appendix A includes a list of task force members and comments.

Chapter 3—Roadway Characteristics

3.1 ROUTE 9 CORRIDOR

Route 9 in Framingham and Natick is a state highway. It is classified as an urban principal arterial and part of the National Highway System (NHS) program. The nine-mile-long corridor assumes the local road names of Worcester Road in Framingham and Worcester Street in Natick. It is a four-lane, two-way roadway that widens at the signalized intersections to accommodate turn lanes. Route 9 has no access control and open to all traffic including trucks. The roadway's right-of-way width varies between 85 feet and 105 feet, with the wider sections on the segment at the Framingham and Natick lines in the vicinity of the Shoppers' World and Natick Mall. This roadway serves regional and local traffic, carrying between 40,000 and 60,000 vehicles per day. The posted speed limit varies from 40 miles per hour (mph) to 50 mph throughout the corridor. Segments of roadway have different characteristics and contexts that define needs along the corridor as Route 9 serves uses including residential, recreational, educational, industrial and office parks, commercial, and open spaces. The corridor includes several MPO transportation equity zones such as low-income, minority populations, carless household, and low-English proficiency.

3.2 MAJOR CROSSING STREETS

Figure 2 shows the major streets intersecting Route 9 that were included in the study. They serve the mix of land uses in the corridor. These intersecting streets include major and minor arterials and collector roadways that connect to downtown and commercial areas, industrial and office parks, educational centers, and neighborhoods in Framingham and Natick. The following describes the intersecting streets of the major intersections included in the study.

3.2.1 California Avenue

California Avenue is located west of the study area. It is a two-lane, two-way street with one lane in each direction and widens at its approach to Route 9 to accommodate turn lanes. California Avenue is a city-owned street with a posted speed limit of 25 mph and is open to all traffic. It is classified as a local street and provides access to the Framingham industrial and office park, which houses companies such Sanofi, Bose, and Genzyme. It has a six-foot sidewalk on the west side and street lights.





3.2.2 Country Club Lane

Country Club Lane is located 0.9 miles east of California Avenue. It is a two-lane, two-way street with one lane in each direction and widens at its approach to Route 9 to accommodate turn lanes. Country Club Lane is a city-owned street with a posted speed limit of 25 mph and is open to all traffic. It is classified as an urban collector. It provides access to the Halstead Framingham Apartments and connects to Gates Street serving residential neighborhoods and the Framingham Country Club. There is no sidewalk on Country Club Lane, and it lacks street lights.

3.2.3 Temple Street

Temple Street is approximately one mile east of Country Club Lane. It is a two-lane, two-way street with one lane in each direction and widens at its approach to Route 9 to accommodate a northbound left-turn lane. Temple Street is a city-owned street with a posted speed limit of 25 mph and is open to all traffic. It is classified as an urban collector and provides access to the commercial area at its intersection with Route 9. In addition, it connects to Route 30, Salem End Road, and Old Worcester Road, all serving residential neighborhoods in Framingham. There is a sidewalk on the east side of Temple Street and street lights are present on the street.

3.2.4 Maynard Road

Maynard Road is approximately 0.4 miles east of Temple Street. It is a two-lane, two-way street with one lane in each direction. Maynard Road is a city-owned street with a posted speed limit of 25 mph and is open to all traffic. It is classified as a local road and provides access to residential areas north and south of Route 9. Through movements are prohibited at the intersections because of the median on Route 9 and only right-turn-in and right-turn-out are allowed. Maynard Road north of Route 9 connects to Route 30 and serves residential neighborhoods. South of Route 9, Maynard Road connects to the Framingham State University and Salem End Road. There are sidewalks on either side of Maynard Road north of Route 9 but none on the portion south of Route 9. Street lights are present on Maynard Road.

3.2.5 Main Street and Edgell Road

Main Street and Edgell Road is approximately 0.4 miles east of Maynard Road. Both streets are two-lane, two-way streets with one lane in each direction, and widen at their approaches to Route 9 to accommodate turn lanes. Main Street and Edgell Road are grade-separated over Route 9 in the vicinity of the Route 9 interchange. They are city-owned streets with posted speed limit of 30 mph and are open to all traffic. Both are classified as urban minor arterials and provide

access to the Framingham State University, Framingham Centre Common Historic District, and commercial and residential areas north and south of Route 9. They carry between 15,600 and 19,000 vehicles per day. There are sidewalks on either side of Main Street and Edgell Road and both have street lights.

3.2.6 Prospect Street

Prospect Street is approximately 0.65 miles east of the Main Street/Edgell Road. It is a two-lane, two-way street with one lane in each direction and widens at its approach to Route 9 to accommodate southbound left-turn and right-turn lanes. Prospect Street is a city-owned street with a posted speed limit of 30 mph and is open to all traffic. It is classified as an urban collector and serves residential areas north of Route 9 in Framingham. There is a sidewalk on the east side of Prospect Street and street lights are present on the street.

3.2.7 Cochituate Road

Cochituate Road is approximately 0.4 miles east of Prospect Street. It is a two-lane, two-way street with one lane in each direction. Cochituate Road is a city-owned street with posted speed limit of 30 mph and is open to all traffic. It is classified as an urban minor arterial and connects to the commercial areas in Framingham and Natick. There are sidewalks on either side of Cochituate Road and street lights are present on the street.

3.2.8 Concord Street (Route 126)

Concord Street is grade-separated over Route 9 and just 0.2 miles east of the Cochituate Road. It is a two-lane, two-way street with one lane in each direction. Concord Street is a city-owned street with a posted speed limit of 30 mph and is open to all traffic. It is classified as an urban principal arterial, part of the NHS, and connects several Framingham neighborhoods including the Downtown and Framingham Commuter Rail Station. Concord Street carries about 19,600 vehicles per day in both directions. There are sidewalks on either side of Concord Street and street lights are present on the street.

3.2.9 Caldor Road

Caldor Road is 0.5 miles east of the Concord Street. It is a two-lane, two-way street with one lane in each direction. Caldor Road is a privately owned local street that serves the Shoppers World commercial area. It is posted with a 15-mph speed limit and is open to all traffic. There is a sidewalk on the east side Caldor Road and street lights are present on the street.

3.2.10 Speen Street

Speen Street is grade separated over Route 9. In the vicinity of Route 9, it is four-lane, two-way divided roadway. It is a town-owned street; however, the ramps and overpasses are under Massachusetts Department of Transportation (MassDOT) jurisdiction. Speen Street is classified as minor arterial with a posted speed limit of 25 mph. It is a town-owned street; however, the ramps and overpasses are under MassDOT jurisdiction. There are sidewalks on both sides of the street and street lights are present on the street.

3.2.11 Oak Street

Oak Street is 3.5 miles east of the Caldor Road. It is a two-lane, two-way street with one lane in each direction. Oak Street is a city-owned street with a posted speed limit of 30 mph and is open to all traffic. It is classified as an urban minor arterial and serves residential neighborhoods in Natick. Oak Street carries about 19,600 vehicles per day in both directions. South of Route 9, Oak Street has a sidewalk only on the east side. North of Route 9, Oak Street has sidewalks on either side of the street. Street lights are present on the street.

3.3 STUDY INTERSECTIONS

Several cross streets and driveways intersect Route 9 as mentioned in the previous section, which creates safety and operations issues for users. Figure 2 shows the eight intersections identified in the Framingham segment with safety and operations problems and included for assessments. Chapters 5 and 6 include figures of the intersections showing the problems and proposed improvements, respectively. The following section describes the geometry, traffic and control, and land uses surrounding the signalized intersections. All of the intersections on Route 9 in the study area are under the jurisdiction of Massachusetts Department of Transportation.

3.3.1 Route 9 and California Avenue Intersection

California Avenue intersects Route 9 to form a four-leg signalized intersection. At the intersection, Route 9 eastbound approach has five travel lanes, two left-turn lanes, two through lanes, and a share through/right lane, while the westbound approach has four lanes, three through lanes and an exclusive right-turn lane. California Avenue southbound approach has three lanes, an exclusive left-turn lane, a shared left/through lane, and an exclusive right-turn lane. The driveway to the Route 9 East park-and-ride lot located south of the intersection, has two lanes on the approach, exclusive left-turn and right-turn lanes. The posted speed limits on Route 9 in the vicinity are 50 mph westbound and 45 mph eastbound and 25 mph on California Avenue. Sidewalk is present on the north side of Route 9 with a crosswalk across California Avenue. The intersection is equipped with a

fully actuated and isolated traffic signal with bicycle detection. The signal heads are mounted on span wires with backplates and no retroreflective yellow borders. There are street lights installed on the California Avenue and the driveway to the park-and-ride lot but not on Route 9. The MetroWest Regional Transit Authority serves the park-and-ride lot and the industrial and office park north of the intersection.

3.3.2 Route 9 and Country Club Lane Intersection

Country Club Lane intersects Route 9 to form a three-leg signalized intersection. It is located on a horizontal and vertical curve. The Foss Reservoir is located to the north of the intersection and the Halstead Framingham Apartments to the south. Each approach on Route 9 has two through lanes. In addition, the eastbound approach has an exclusive U-turn lane and right-turn lane while the westbound approach has an exclusive left-turn/U-turn lane. Country Club Lane has two lanes on the approach, an exclusive left-turn lane and a shared left-turn/right-turn lane at the approach. The intersection has a fully actuated and isolated traffic signal with bicycle detection. The signal heads are a mixture of mast arm and post mounts and have backplates without retroreflective yellow borders. Street lights are installed on the Country Club Lane but not on Route 9. There is a sidewalk on the north side of Route 9 but not on the south side.

3.3.3 Route 9 at Temple Street Intersection

Temple Street intersects Route 9 to form a five-leg signalized intersection. The intersection is located in a busy commercial area that includes Stop & Shop, Bank of America, CVS Pharmacy, Gulf Service Station, and McDonald's. At the intersection, Route 9 eastbound approach has two through lanes and exclusive left-turn and right-turn lanes. On the westbound approach of Route 9, there are three through lanes. All turns on the westbound approach must turn right onto Old Worcester Road to make a left turn/U-turn or continue onto Old Worcester or Temple Street northbound. Temple Street northbound approach has two travel lanes, an exclusive left-turn lane and a shared through/right-turn lane while the southbound approach has one lane serving all movements. The intersection is equipped with a fully actuated and isolated traffic signal system. The signal heads are a mixture of span wire, mast arm, and post mounts, and have backplates without retroreflective yellow borders. Crosswalks with wheelchair ramps with detectable warning plates are present on the east leg of Route 9, south leg of Temple Street, and east leg of Old Worcester Road. Some street lights are present on Temple Street and Route 9.

3.3.4 Route 9 at Edgell Road/Main Street Intersection

Main Street and Edgell Road intersect with the Route 9 ramps and High Street to form two closely space signalized intersections. Edgell Road and Route 9 westbound on-and-off ramps intersection is located north of Route 9. Edgell Road has two lanes on the southbound approach, a through lane and a shared through/right-turn lane, while the northbound approach has exclusive left-turn and through lanes. Route 9 westbound off-ramp has three lanes, two exclusive left-turn lanes, and a shared through/right-turn lane.

Edgell Road, Main Street, High Street, and Route 9 on-ramp is located south of Route 9. Edgell Road southbound approach and Main Street northbound approach each has two lanes, a shared left-turn/through lane, and a shared through/right-turn lane. High Street eastbound approach has three lanes, exclusive left-turn lane, shared left-turn/through lane, and exclusive right-turn lane.

The two intersections are equipped with a fully actuated and interconnected signal system that operates as a clustered intersection. The signal heads are a mixture of mast arm and post mounts and have backplates without retroreflective yellow borders. Crosswalks are present at the intersections, and they have wheelchair ramps with detectable warning plates and street lights. The intersection serves several land uses including Framingham State University to the south and the Framingham Historic and Commons District and commercial area to the north.

3.3.5 Route 9 at Prospect Street Intersection

Prospect Street intersects Route 9 at an oblique angle to form a three-leg signalized intersection. At the intersection, Route 9 eastbound approach has three lanes (two through lanes and shared through/right-turn lane), while the westbound approach has four lanes (three through lanes and an exclusive left-turn lane). Prospect Street southbound approach has three lanes (two left-turn lanes and a right-turn lane). The intersection is equipped with a fully actuated traffic signal system that is interconnected with the traffic signal at Route 9 and Main Street. The signal heads are a mixture of span wire and post mounts and have backplates with no retroreflective yellow borders. Crosswalks with wheelchair ramps and detectable warning plates are provided across the east leg of Route 9 and Prospect Street. Functioning pedestrian-activated pushbutton signals are present at the intersection. The intersection is located in a busy commercial area that includes Trader Joe's, Walgreens Drug Store, Whole Foods Market, and other retail stores.

3.3.6 Route 9 at Cochituate Road Interchange

Cochituate Road intersects Route 9 westbound at an oblique angle to form a three-leg unsignalized intersection. Only right-turns in and out of Cochituate Road can be made at the intersection. Route 9 westbound has two through lanes at the approach while Cochituate Road has one lane on the approach serving all traffic. A traffic beacon flashing red on Cochituate Road and yellow on Route 9 westbound has been installed at the intersection. Traffic on Cochituate Road is controlled by a stop sign, Route 9 westbound traffic is not controlled. A crosswalk is present across Cochituate Road with wheelchair ramps and detectable warning plates. Street lights are present at the intersection. The land uses near the intersection are mixed with the retail stores, offices, automobile dealers, and repair services.

3.3.7 Route 9 at Route 126 (Concord Street) Intersection

Concord Street intersects Route 9 to form a substandard clover-leaf interchange. Concord Street runs over Route 9 and connects to Route 9 through a series of substandard ramps. Most of the ramp terminals are controlled by stop signs. Route 9 has two lanes in each direction, while Concord Street has one lane in each direction. There are limited accommodations for people walking and biking at the intersection. The land uses near the intersection are mixed with the retail stores and offices and commercial areas on the north side of Route 9 and mostly residential areas on the south side of Route 9.

3.3.8 Route 9 at Caldor Road Intersection

Caldor Road intersects Route 9 to form a four-leg signalized intersection. At the intersection, Route 9 eastbound has five lanes (two left-turn lanes, two through lanes, and a shared through/right-turn lane). The westbound approach also has five lanes (two left-turn lanes, two through lanes, and a shared through/right-turn lane). Caldor Road has three lanes on the southbound approach (two left-turn lanes and a right-turn lane). The northbound approach has two lanes, an exclusive left-turn lane, and a shared left-turn/right-turn lane. The intersection is equipped with an adaptive traffic signal controller, which adjusts the signal timings to accommodate changing traffic patterns to ease traffic congestion. The signal heads are mounted on span wires and have backplates without yellow retroreflective borders. There are crosswalks at the intersection with wheelchair ramps, except for the west leg of Route 9. There are street lights present at the intersection. The land uses in the vicinity is primarily commercial including Shoppers' World, Natick Mall, and Sherwood Plaza.

3.3.9 Route 9 at Speen Street Interchange

Route 9 intersects with Speen Street ramps to form a complex nontraditional cloverleaf interchange. At the interchange, Speen Street is divided as the northbound and southbound passes over Route 9 via two overpasses. There are ramps and connectors for making all possible movements at the interchange, although many of the ramps are substandard. The ramp terminals are controlled by yield signs. There is no dedicated accommodation for people biking at the interchange; however, there are sidewalks along the west side of Speen Street southbound and east side of Speen Street northbound. The sidewalks are in poor conditions and do not meet MassDOT standards. In addition, there are streetlight poles in the sidewalks along Speen Street, particularly on the overpasses, that reduce the effective widths to less than four feet. The land uses near the interchange are mixed with commercial and retail stores, office park, residential, and recreational areas. During peak-hours of travel, the signalized intersections on Speen Street experience congestion and queueing.

3.3.10 Route 9 at Oak Street Intersection

Oak Street intersects Route 9 to form a four-leg signalized intersection. The intersection was reconstructed in 2015–16. At the intersection, each approach of Route 9 has two through lanes, an exclusive left-turn lane, and a shared through/right-turn lane. Oak Street has three lanes on each approach (a left-turn lane, a through lane, and a right-turn lane). The intersection is equipped with a fully actuated traffic system operating in isolation mode. The signal heads are mounted on span wires, and they have backplates without yellow retroreflective borders. There are crosswalks on all legs of the intersection with wheelchair ramps and detectable warning plates. Functioning pedestrian signals with pedestrian-activated pushbuttons are provided. Street lights are present at the intersection. The land uses surrounding the intersection is mixed with residential, educational, and commercial uses.

Chapter 4—Data Collection

Metropolitan Planning Organization (MPO) staff gathered data on vehicular traffic, volumes of people walking and biking, crashes, signal timing information, and roadway and intersection geometry data for existing conditions analyses. The information also includes planned and programmed projects in the corridor to address needs.

4.1 TRAFFIC DATA

Massachusetts Department of Transportation (MassDOT) Highway Division's Traffic Data Collection section collected traffic data for the study. Automatic traffic recorder (ATR) counts were collected during a five-day period from Monday, May 3, 2021, to Friday, May 7, 2021. The ATR counts included daily traffic volumes, speeds, and traffic mix (light and heavy vehicles). MassDOT also collected turning-movement counts (TMC) in the study area on Tuesday, May 4, 2021. The TMC counts were performed during the weekday AM peak travel period (6:00 AM to 9:00 AM) and weekday PM peak travel period (3:00 PM to 6:00 PM). In all cases, heavy vehicles, pedestrians, and bicycles were recorded separately. Analysis of the traffic data is presented in Chapter 5 and the traffic data included in Appendix C

4.2 INTERSECTION LAYOUTS AND SIGNAL TIMING DATA

MassDOT provided MPO staff with existing signal timings, as-built traffic signal plans, and signal-phase sequences of the signalized intersections. Staff conducted field visits to verify modifications to the intersection layouts and signal timing plans. The signal information, layouts, and traffic data were used to assess the levels of service of the study intersections presented in Chapter 5. Appendix C includes the signal information

4.3 CRASH DATA

MPO staff used crash data obtained from MassDOT's Registry of Motor Vehicles database from January 2015 through December 2019 to evaluate safety for motorists, pedestrians, and bicyclists in the study area. Analysis of the crash data is presented in Chapter 5 and the crash data and summary are included in Appendix E.

4.4 PROJECTS

MassDOT's projects in the Route 9 corridor that address the study area problems are presented in Table 1. The table provides descriptions of the projects and their status.

Table 1
Route 9 Projects in Framingham and Natick

MassDOT Project			
Number	City/Town	Project Description	Status
600036	Erominghom	Drainage Improvements and Related Work (Including Salt Shed Demolition) at the Intersection of Routes 9 and 126 Worcester Road and Concord Street	Construction
608836	Framingham Worcester,	Noau and Concord Street	Constituction
	Shrewsbury, Westborough, Southborough,		
	Framingham,	Route 9 Connected Corridor (SPaT	
609003	Natick, Wellesley	Challenge)	Construction
609247	Framingham	Framingham–Park and Ride Reconstruction and Salt Shed Depot Site Work on Route 9	Design
609402	Framingham- Natick	Resurfacing and Related Work on Route 9	Design
		Bridge Replacement, N-03-020, Route 27 (North Main Street) Over Route 9 Worcester	
605313	Natick	Street and Interchange Improvements	Design

MassDOT = Massachusetts Department of Transportation. SPaT = Signal Phase and Timing.

Chapter 5—Existing Conditions

5.1 WALKING, BIKING, AND RIDING THE BUS

The Route 9 corridor support several land uses with the potential for generating and attracting walking and biking trips. Figures 3 and 4 show these locations and the sites where people can cross Route 9 such as at the signalized intersections and major bridges over the roadway. Spaces between the crossing sites can be as far part as 2.5 miles.

5.1.1 Walking and Biking Volumes

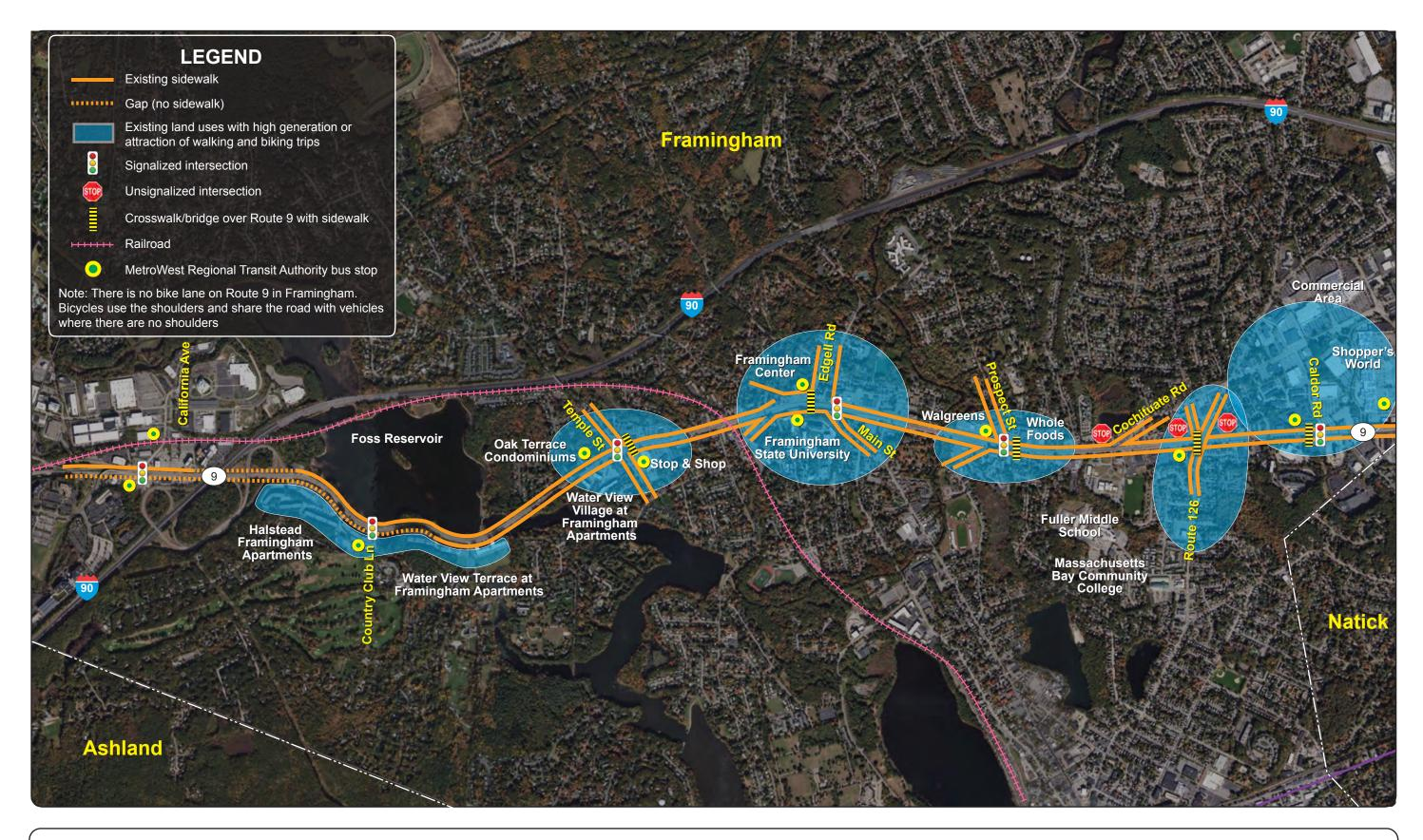
Table 2 presents the number of people walking and biking that were counted at the study intersections during the three-hour collection periods (weekday AM and PM peak periods). The low volumes were attributed to lack of safe walking and biking facilities, which create high stress environment and safety concerns.

Table 2
Peak Period Walking and Biking Volumes

Tour Fortou Training and Diving Tolamo			
	People	People	
Intersection	Walking	Biking	Total
Route 9 at California Avenue	8	0	8
Route 9 at Country Club Lane	0	0	0
Route 9 at Temple Street	47	5	52
Route 9 at Edgell Road/Main Street	41	1	42
Route 9 at Prospect Street	42	12	54
Route 9 at Cochituate Road	9	0	9
Route 9 at Concord Street (Route 126)	71	18	89
Route 9 at Caldor Road	57	12	69
Route 9 at Oak Street	5	7	12

Note: Weekday AM = 6:00 AM to 9:00 AM. Weekday PM = 3:00 PM to 6:00 PM.

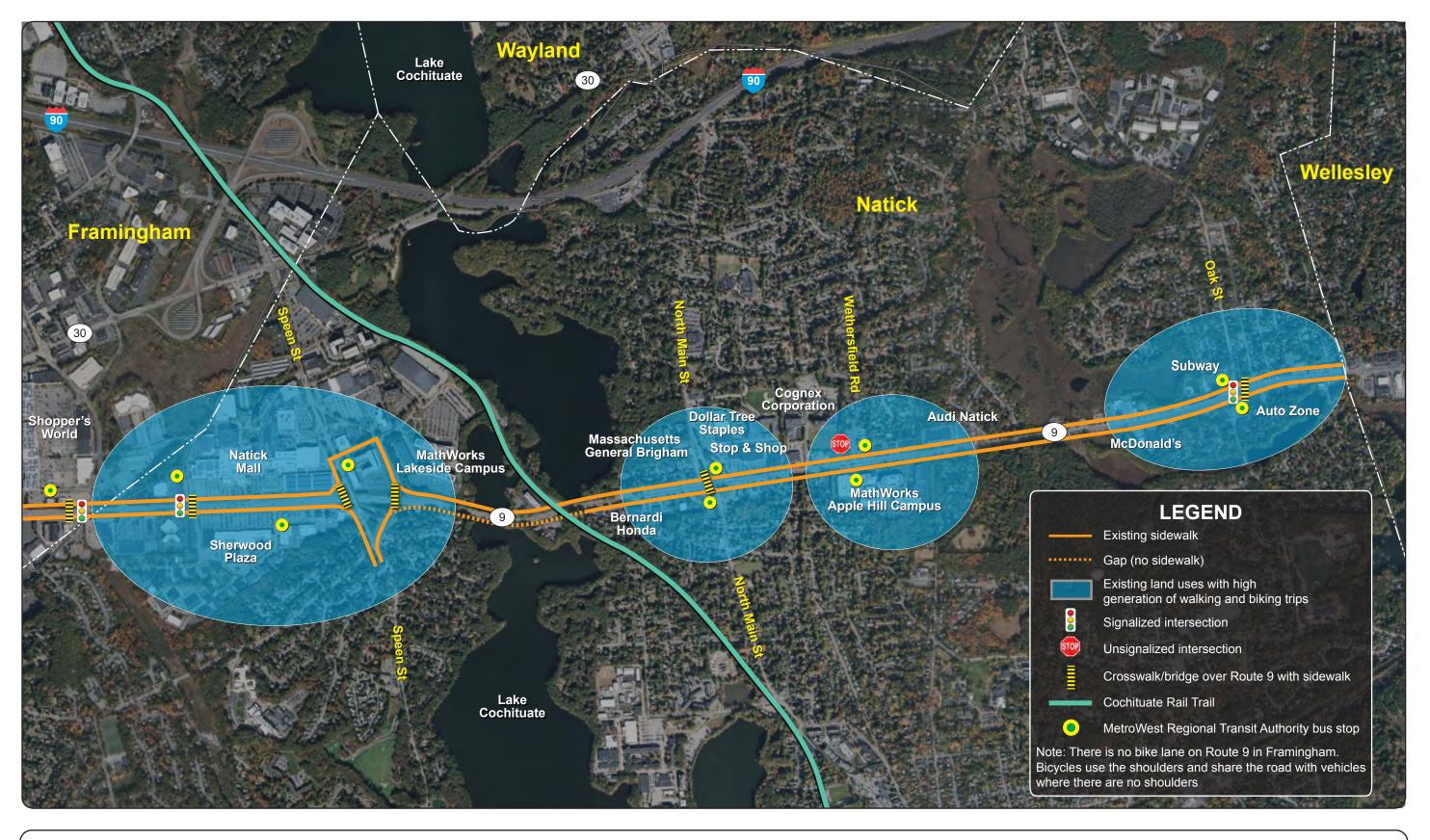
Source: Central Transportation Planning Staff.





BOSTON REGION

MPO





BOSTON REGION

MPO

5.1.2 Challenging Environment for People Walking

People walking in the corridor are presented with a number of challenges. Out of the four fatal crashes in the corridor three involved people walking. Following analysis of crash data, field reconnaissance, review signal data, and road safety audits, these challenges were identified, some of which are shown in Figure 5.

- Crashes involving people crossing Route 9 or side streets: California Avenue, Main Street and Edgell Road, Prospect Street, Concord Street, Caldor Road
- Lack of crosswalks across some legs of Route 9 at the signalized intersections (California Avenue, Country Club Lane, Temple Street, Prospect Street, and Caldor Road)
- Lack of safe crossing opportunities—crossing opportunities in the corridor are available only at selected signalized intersections, which can be a mile or more apart
- Long crosswalks across Route 9 (about 100 feet long, all single-stage crossing)
- Lack of refuge areas in the long crosswalk across Route 9, which can be a problem for the elderly and people using assistive mobility devices
- Long pedestrian wait times and insufficient crossing intervals at the signalized intersections
- Lack of accessible pedestrian signals to assist people with assistive mobility devices such as Americans with Disabilities Act (ADA)-compliant curb ramps, audible signals, countdown timers
- Lack of pedestrian-activated pushbuttons on many of the side streets at the signalized intersections
- Gaps in the sidewalk network
- Poor sidewalk conditions (uneven surface, broken with cracks, overgrown with vegetation)
- Obstacles in sidewalk that reduce width to less than four feet (utility poles, street furniture, and outgrown vegetation)
- Curb cuts and sidewalk ramps do not meet ADA/Massachusetts Department of Transportation (MassDOT) standards
- Lack of signs alerting motorists of the presence of people walking and biking, especially at areas where they cross streets
- Lack of adequate street lighting pose safety and security concerns for people walking



Gap in sidewalk network near Water View Terrace at Framingham Apartments



Lack of a crosswalk across Route 9 at Country Club Lane



Lack of pedestrian signals and pushbuttons on Temple Street



Gap in sidewalk network on Concord Street at Route 9



Deteriorating staircase on Concord Street at Route 9

5.1.3 Walking Level of Service

The quality of walking travel is affected by the roadway infrastructure, such as whether there are sidewalks and crosswalks present or pedestrian signals that allow people walking time to cross an intersection before vehicles get a green light. To reflect the complex relationship between people walking and the travel environments, Metropolitan Planning Organization (MPO) staff developed a tool that grades a given roadway on its quality of walking travel and whether it reflects the following objectives: safety, system preservation, capacity management and mobility, and economic vitality. Based on the tool, Route 9 in Framingham and Natick was rated *poor* for all the objectives. Overall, the assessment indicates that the roadway needs improvements to safely accommodate people walking. The ratings from this assessment tool are in Appendix B.

5.1.4 Challenging Environment for People Biking

Conditions in the corridor are not favorable for biking. Although there are bikeable shoulders on Route 9 and there are signs installed for people biking to share the road at locations without shoulders, the character of Route 9 does not encourage people to bike in the corridor for safety and security reasons. Following a similar process accessing the walking environment, the following challenges were identified, some of which are shown in Figure 6.

- Lack of safe accommodations for people biking (in general bike facilities are lacking in the corridor)
- High speeds of vehicles (speed limits in the corridor vary from 40 miles per hour [mph] to 50 mph) prevent people from biking due to safety concerns (even where there are bikeable shoulders; people biking choose to ride on the sidewalks)
- High volumes of traffic (47,000–60,000 vehicles per day) make people biking uncomfortable on the shoulders or sharing the road with vehicles
- Bikeable shoulders are present on Route 9, however
 - they are not marked as bike lanes,
 - o they are of inconsistent width, and
 - they end at the signalized intersections.
- High stress environment for people biking (high vehicle speeds and volumes). Most people biking in the corridor are usually riding on the sidewalks, even at locations with adequate shoulders

¹¹ Ryan Hicks and Casey-Marie Claude, Pedestrian Level-of-Service Memorandum, Technical Memorandum to the Boston Region Metropolitan Planning Organization, January 19, 2017.

- Lack of connectivity of bike trips between Route 9 and crossing arterials
- Lack of adequate street lights in Route 9 corridor presents safety and security concerns for people biking







Biking on the sidewalk

Biking on the sidewalk

Biking on the sidewalk



Sign telling people biking to share the road



Biking on the sidewalk

5.1.5 Biking Level of Service (BLOS)

The quality of bicycling travel is affected by the character of the roadway, safety, and security, such as speed of vehicles, travel time, comfort and convenience, and freedom to maneuver. The BLOS tool is intended to help users and planners assess the infrastructure to facilitate bicycle travel. The approach is similar to the Pedestrian Level of Service (PLOS) tool in that it grades locations with features that are suitable or unsuitable for bicyclists—areas well suited for bicycle travel are awarded high scores and areas unsuitable for bicycle travel are awarded low scores. In addition, the BLOS ratings correlate with the objectives emphasized for PLOS. Based on the BLOS tool, Route 9 in Framingham and Natick was rated *poor* in terms of safety, *poor* in terms of system preservation, *poor* in terms of economic vitality, and *poor* in capacity management and mobility. Overall, the assessment indicates that the roadway needs improvements to accommodate bicyclists. The ratings from this bicycle assessment tool are in Appendix B.

5.1.6 Challenging Environment for People Riding the Bus

The Route 9 corridor in Framingham and Natick and surrounding areas are served by buses operated by the MetroWest Regional Transit Authority (MWRTA). Figures 5 and 6 also shows the MWRTA service stops along Route 9. During weekdays, Route 9 connections can be made by bus routes 1, 2, 3, 4, 7, 8, 9, 10, and 11. On Saturdays, when there is limited service, Route 9 connections can be made by Routes 2, 3, 4, 7, and 10.

People riding the bus are also presented with challenges, which in many ways are similar to those walking or biking listed above. Additional challenges for bus operations and riders include

- lack of safe bus stops on Route 9 (Temple Street and Prospect Street intersections and several intersections along the corridor);
- congestion and travel delays affecting on-time performance of the buses;
 and
- lack of facilities to support safe and efficient transit such as safe crosswalks at bus stops and transit priority signals.

5.2 DRIVING IN THE CORRIDOR

Route 9 is an automobile centric corridor. It serves both local and regional travel, work and non-work-related travel, including shopping, recreation, and school trips. Like the walking and biking travel, automobile travel is also challenging in the corridor, resulting in many high-crash locations.

5.2.1 Vehicle Volumes

MassDOT Highway Division collected traffic data for analysis. The counts were taken in May 2021. Because of the COVID-19 pandemic, the traffic volumes were on the low side. By comparing the May 2021 counts to 2018 historical counts on Route 9 west of Route 27, it was determined that they were 20 percent lower. In addition, comparing the May 2021 counts to 2019 historical counts obtained from HNTB indicated that the turning volumes to and from the industrial and office parks along the corridor were on the low side. One reason for the low counts was that many workers were working from home or had a shorter workweek. The 2019 counts were used for many of the study intersections along with seasonal and growth factors. For the intersections of Route 9 at Main Street/Edgell Road and Route 9 at Concord Street (Route 126) where there were no 2019 counts, we followed methodology suggested by MassDOT. The May 2021 counts were adjusted up by 20 percent along with seasonal and growth factors. Figure 7 shows the turning movement volumes at nine intersections during weekday AM and PM peak hours. The turning movement data are included in Appendix C.

5.2.2 Intersection Levels of Service (LOS)

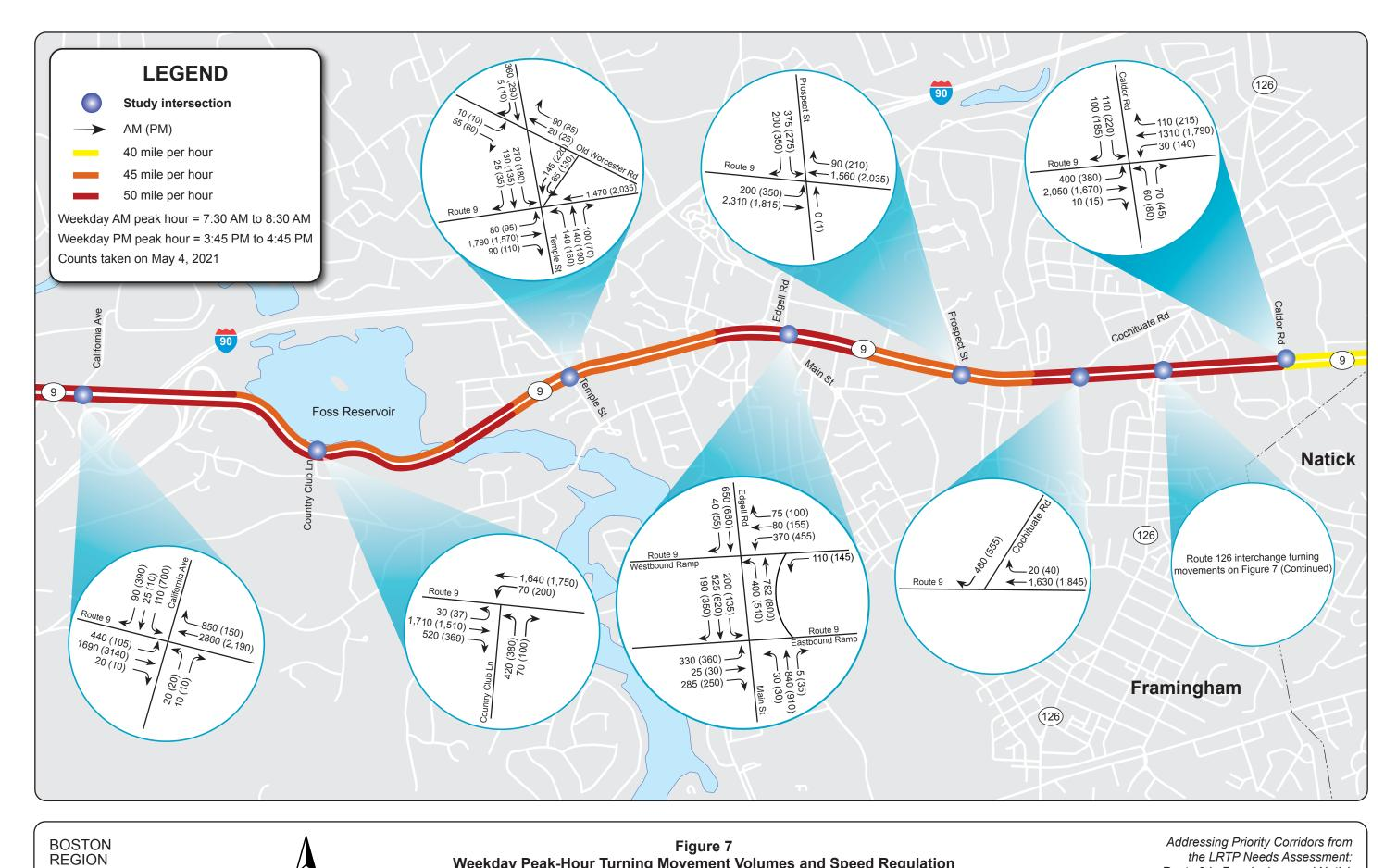
MPO staff conducted traffic operations analyses consistent with the Highway Capacity Manual (HCM) methodologies. ¹² HCM methodology is used to assess traffic conditions at signalized and unsignalized intersections and to rate the LOS from A to F. LOS A represents the best operating conditions (little to no delay), while LOS F represents the worst operating conditions (long delay). LOS E represents operating conditions at capacity (the limit of acceptable delay). Table 3 presents the control delays (standards for comparison) associated with each LOS for signalized and unsignalized intersections.

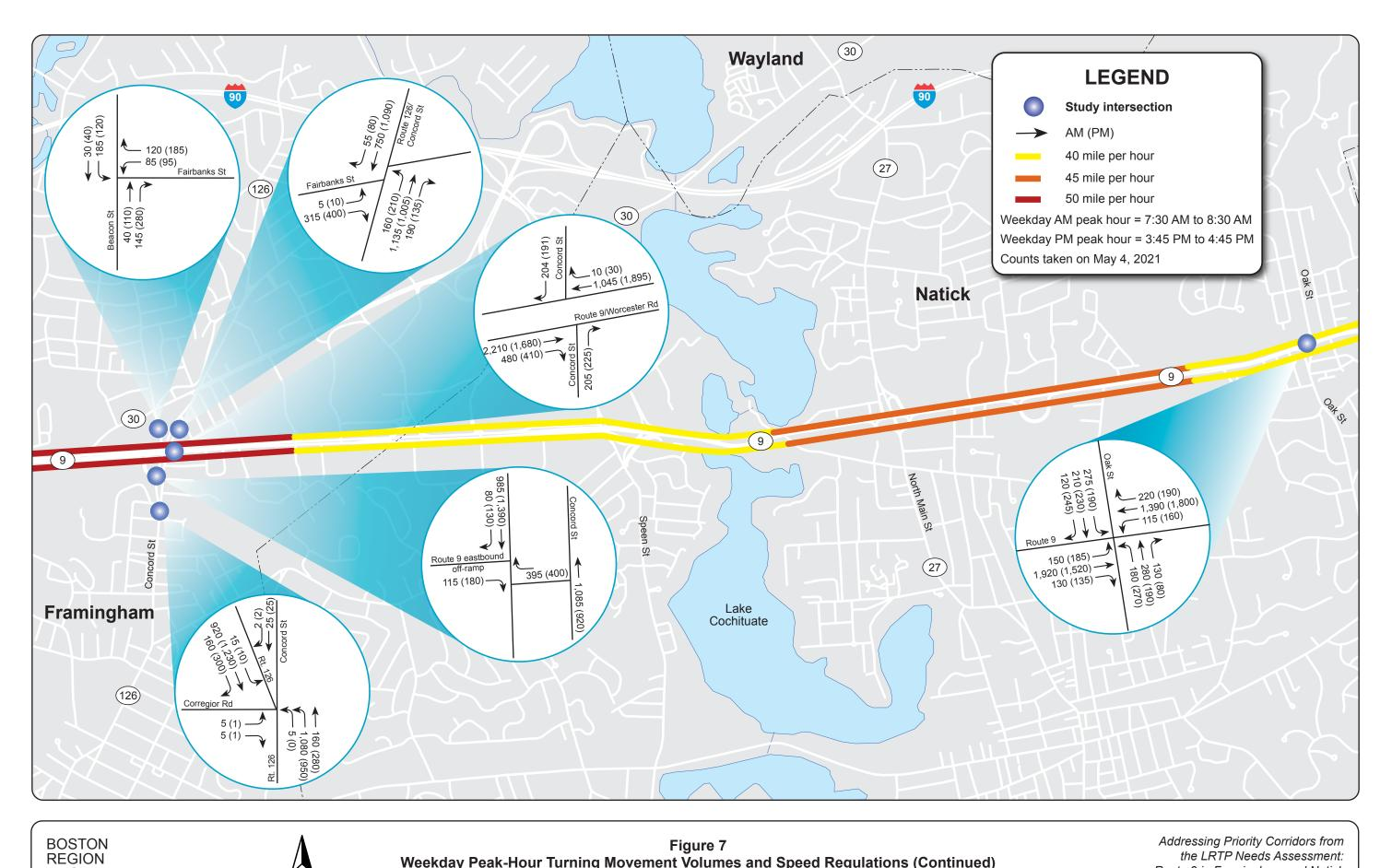
Table 3
Intersection Level of Service Criteria

Level of Service	Signalized Intersection Control Delay (seconds per vehicle)	Unsignalized Intersection Control Delay (seconds per vehicle)	
Α	< 10	< 10	
В	10–20	10–15	
С	20–35	15–25	
D	35–55	25–35	
Е	55–80	35–50	
F	> 80	> 50	

Source: Highway Capacity Manual 2010.

¹² Transportation Research Board of the National Academies, *Highway Capacity Manual, Sixth Edition: A Guide for Multimodal Mobility Analysis,* Washington, DC, September 2020.

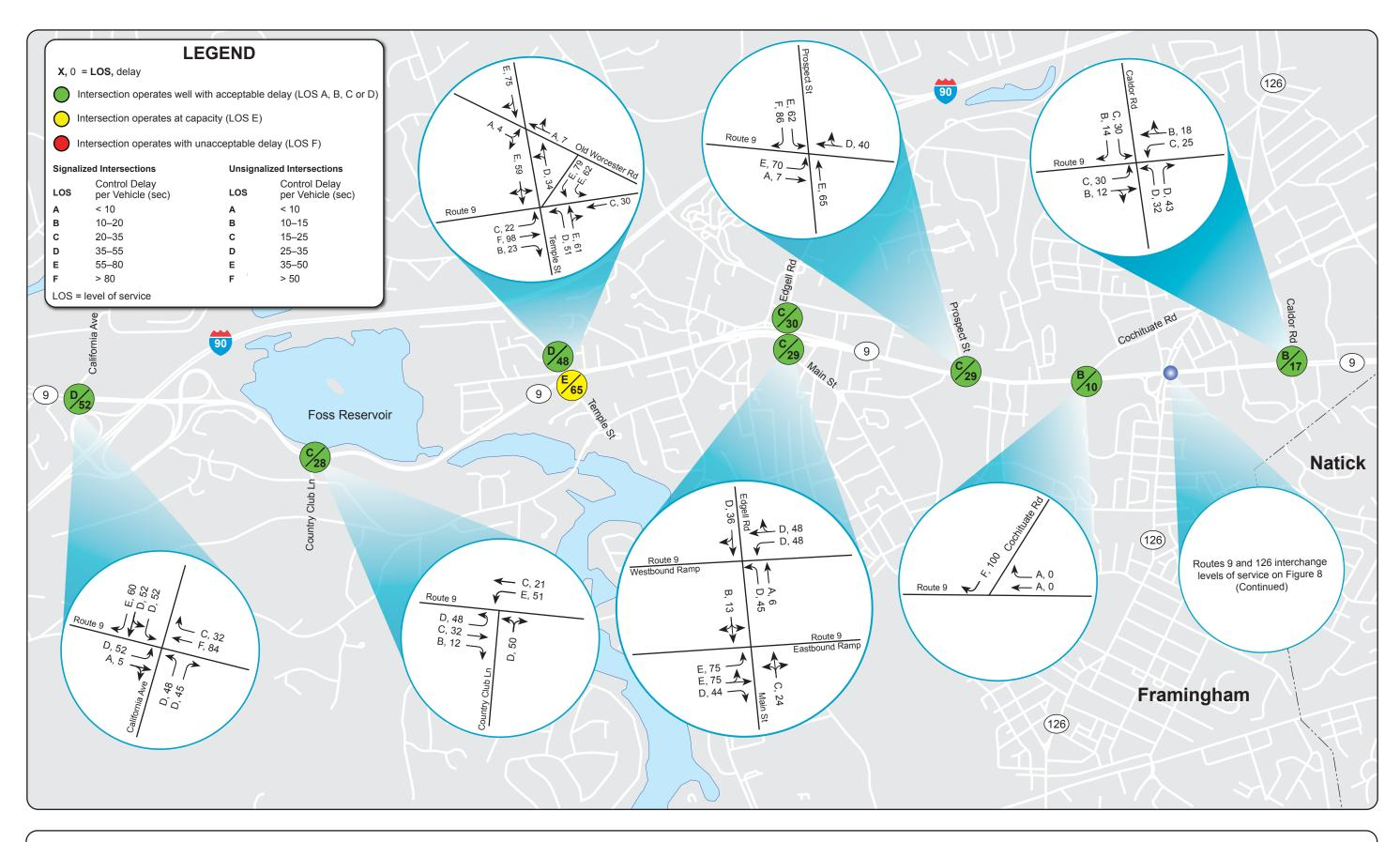




Using Synchro traffic analysis software, MPO assessed the capacity and levels of service of intersections.¹³ Figures 8 and 9 show the analysis results for the weekday AM and weekday PM, respectively. Appendix D presents the existing conditions LOS analysis worksheets. Based on the traffic operations analyses, the following intersections were found to operate under congested conditions and have long queues during peak travel hours:

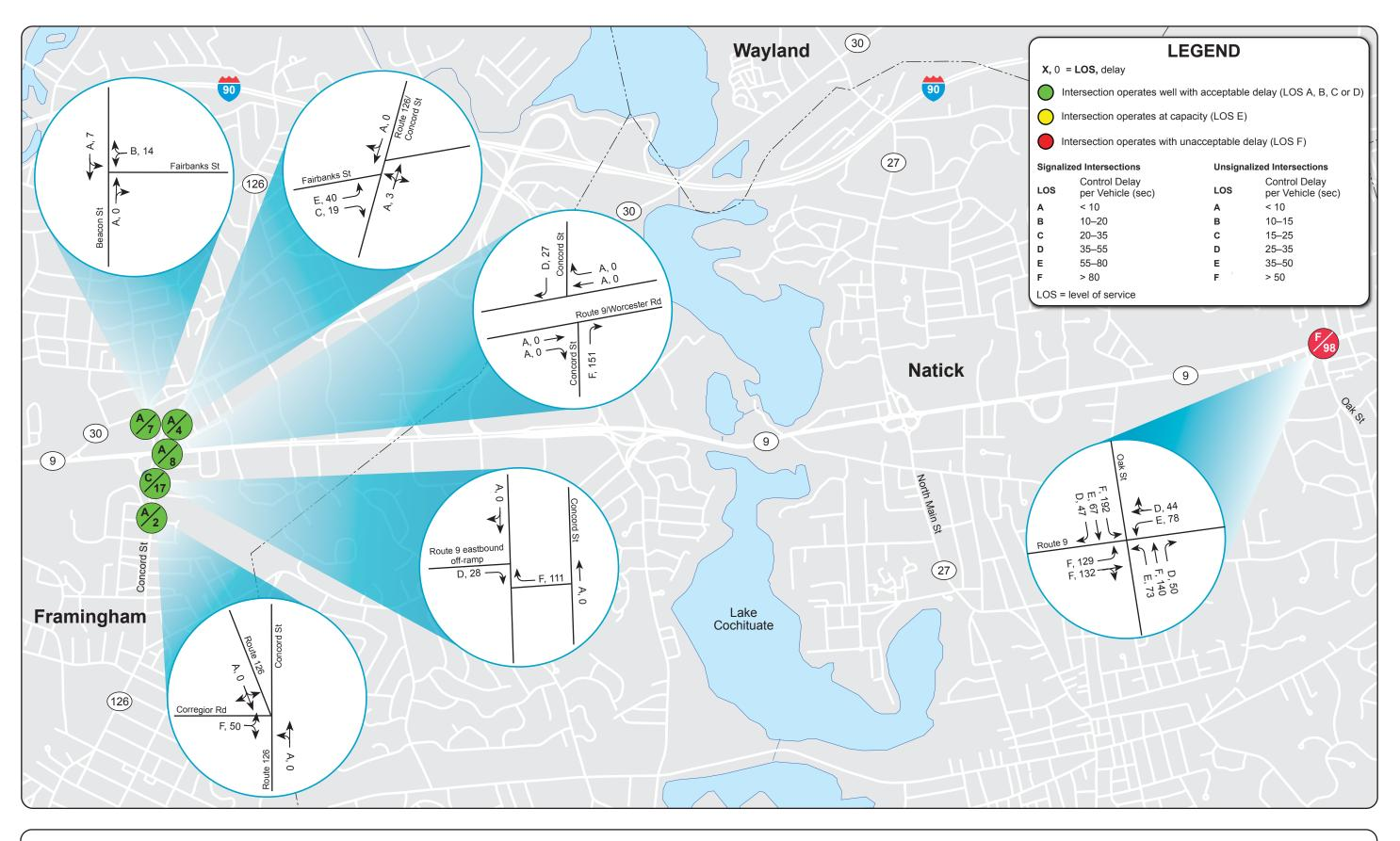
- Route 9 at Temple Street
- Route 9 at Edgell Road/Main Street
- Route 9 at Prospect Street
- Route 9 at Cochituate Road
- Route 9 at Caldor Road
- Route 9 at Oak Street

¹³ CUBIC, Trafficware Inc., Synchro plus SimTraffic, Version 11.1 Build 1 version 6 (11.1.1.6), Sugar Land, Texas.

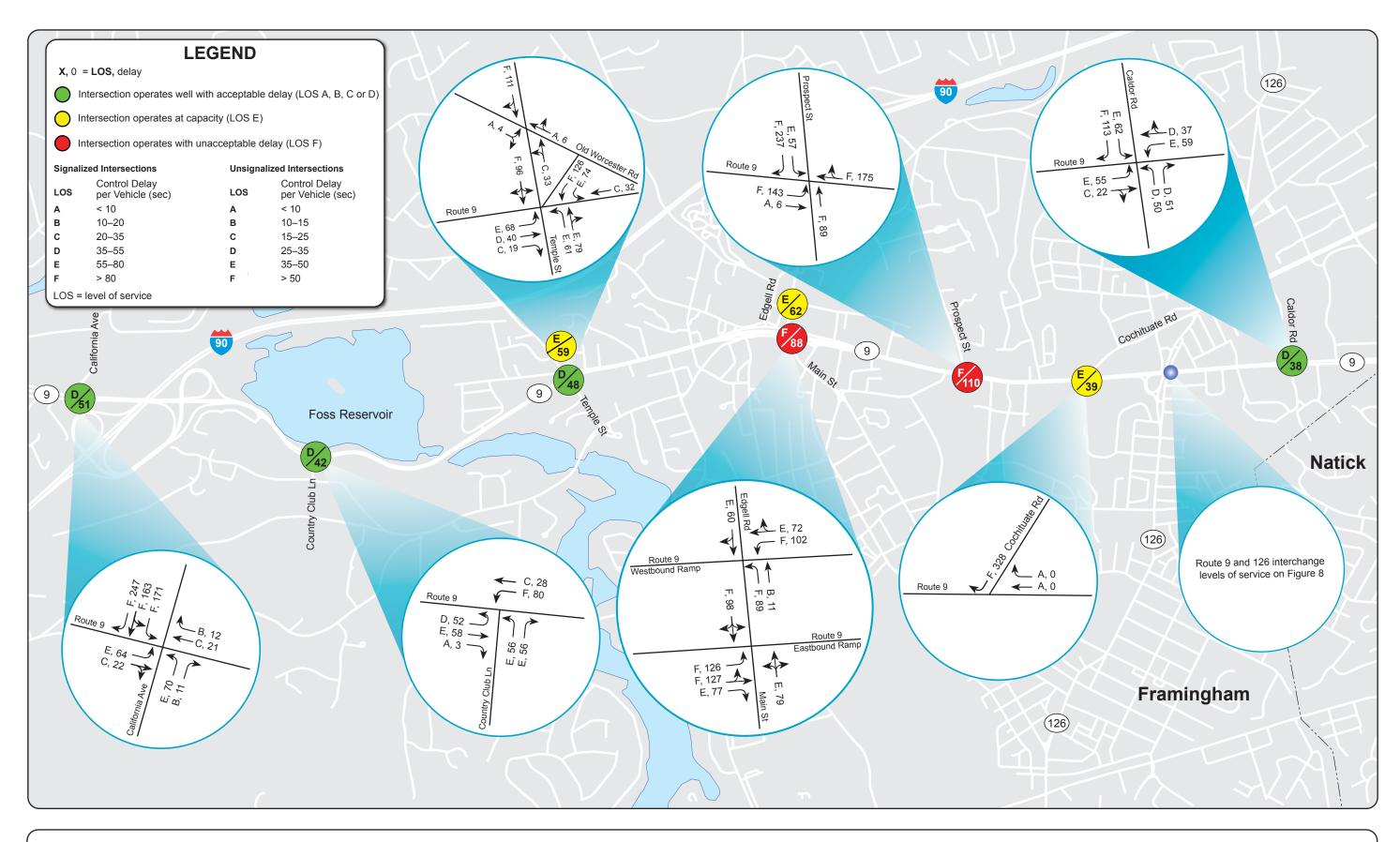




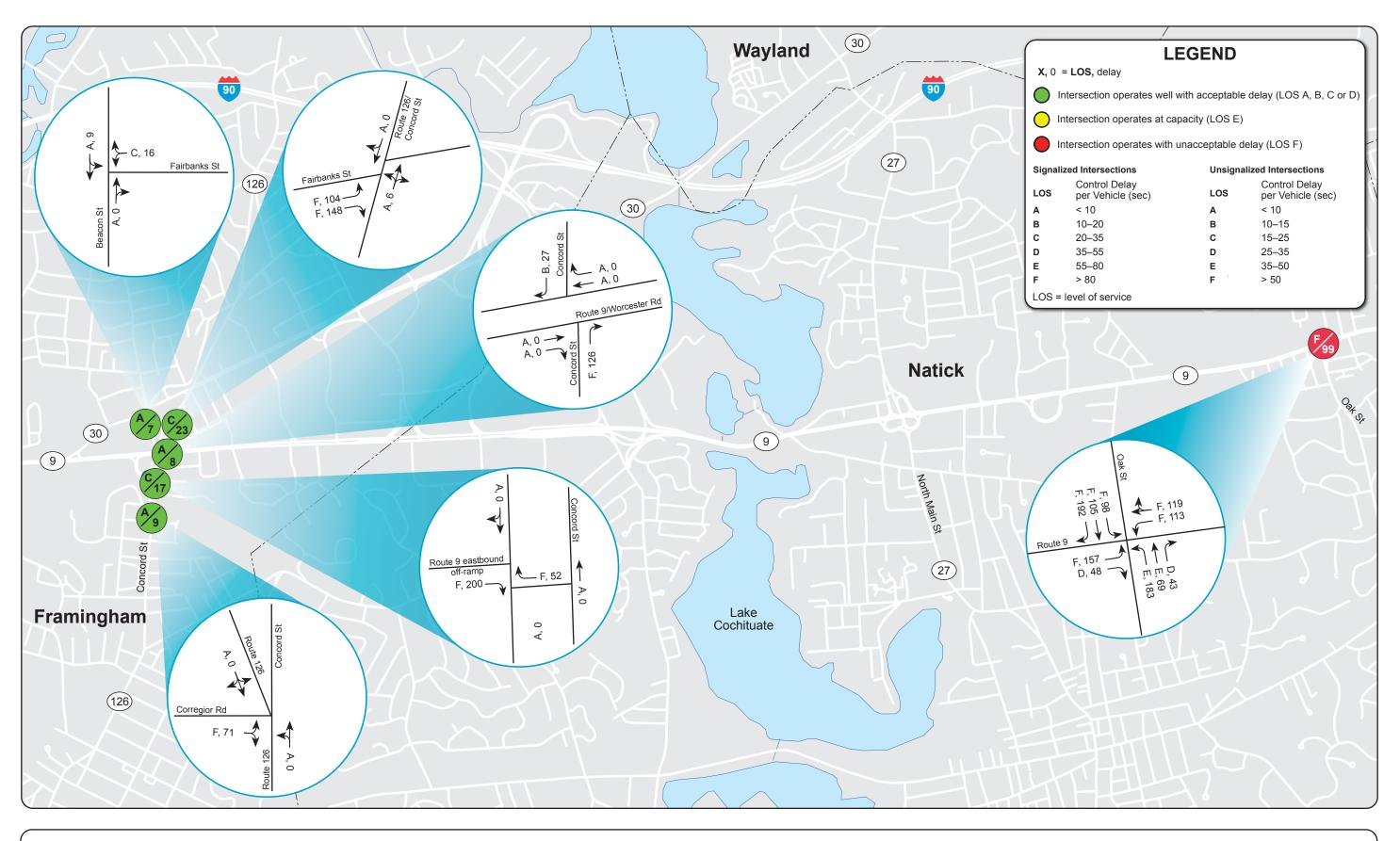
BOSTON REGION



BOSTON REGION







BOSTON REGION

5.2.3 Crash Summaries

Analysis of Route 9 crash data obtained from MassDOT's Registry of Motor Vehicles database from January 2015 through December 2019 is presented in Table 4. The data comprise crashes that occurred at the eight Highway Safety Improvement Program intersection clusters in the corridor and at the Maynard Road intersection and Routes 9 and 126 interchange. During the five-year analysis period, a total of 954 crashes were recorded in the corridor at the 10 locations. Table 4 presents a summary of the crash statistics.

Table 4
Summary of Intersection Crash Statistics: 2015–19

Summary of intersection crash Statistics. 2015–19				
Crash Variable	5-Year Total	Percent		
Total number of crashes	954	100		
Severity: Property damage only	723	76		
Severity: Possible injury	69	7		
Severity: Non-incapacitating	136	14		
Severity: Incapacitating	18	2		
Severity: Fatality	4	0		
Severity: Not reported/unknown	5	1		
Collision type: Single vehicle	79	8		
Collision type: Rear-end	465	49		
Collision type: Angle	212	22		
Collision type: Head-on	9	1		
Collision type: Sideswipe, same direction	182	19		
Collision type: Sideswipe, opposite direction	6	1		
Collision type: Not reported/unknown	1	0		
Daylight	662	69		
Dark—lighted roadway	226	24		
Dark—unlit roadway	24	3		
Dark—unknown	4	0		
Dawn	11	1		
Dusk	25	3		
Unknown/other	2	0		
Involved pedestrian(s)	14	1		
Involved cyclist(s)	6	1_		
Occurred during weekday peak periods*	309	32		
Wet or icy pavement conditions	164	17		
Dark conditions (lit or unlit)	254	27		

^{*} Peak periods are 6:00 AM to 9:00 AM and 3:00 PM to 7:00 PM, Monday through Friday. Source: Central Transportation Planning Staff.

5.2.4 Analysis of Collision Diagrams

MPO staff prepared collision diagrams for the 10 locations to examine patterns within the crash data and factors contributing to the crashes. The collision diagrams are included in Appendix E. The associated tables may be used to look up additional details for specific crash events. The collision diagrams reveal the safety problems outlined in the following sections.

5.2.5 Characteristics of the Crashes

Based on the summaries and collision diagrams, the following characteristics were identified.

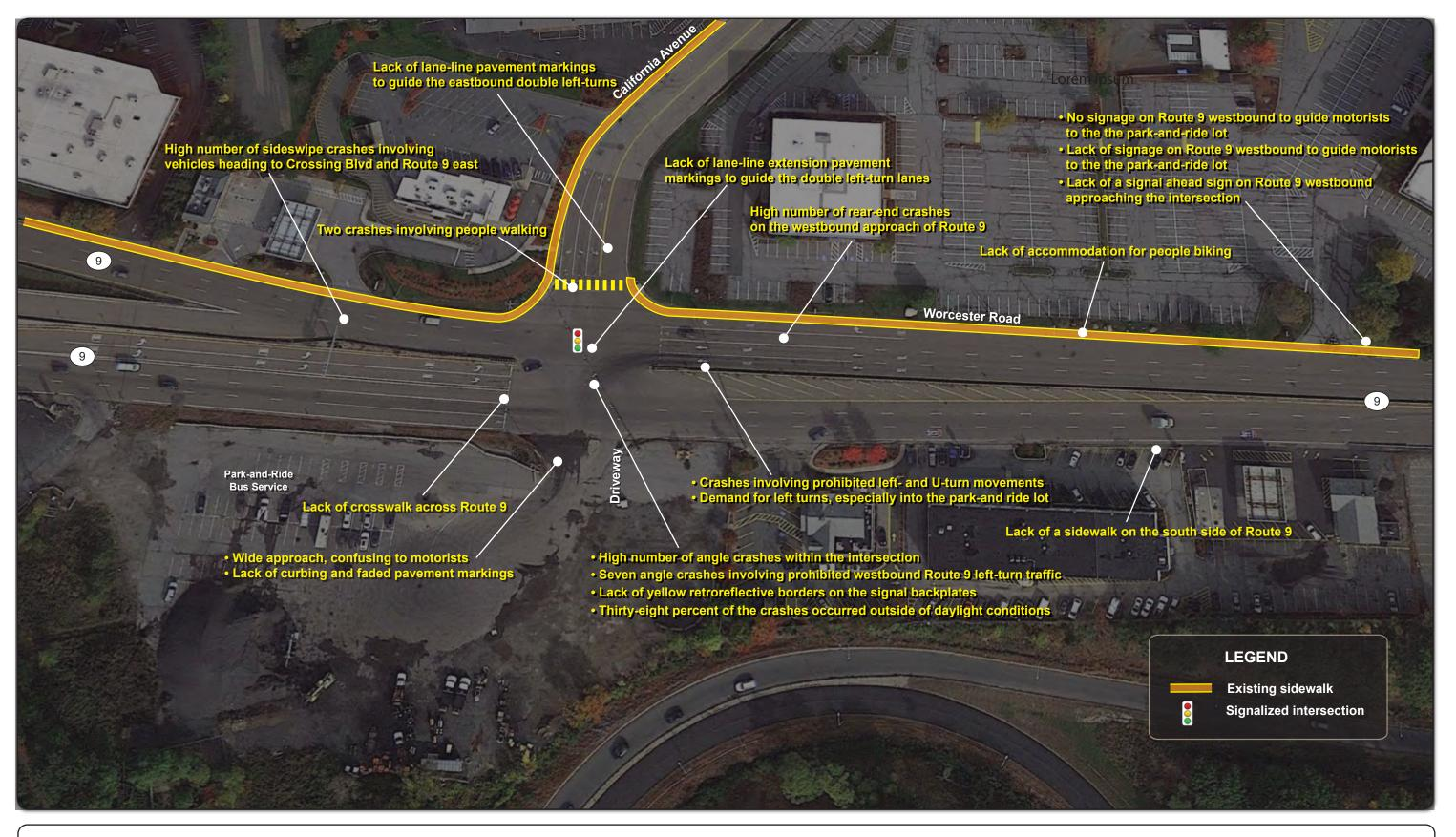
- Overall, 98 percent of the crashes at the high-crash locations were vehicle-to-vehicle collisions.
- Four fatal crashes, two involving people crossing Route 9 at the Prospect Street intersection, one involving a person crossing Route 9 at Caldor Road intersection, and one involving a person driving through the Oak Street intersection.
- Approximately 24 percent of the total crashes resulted in injury to at least one of the involved parties. There are several contributory factors including excessive speeds, restricted sight distances, poor signal visibility, disregard of signs and controls, and driver inattention and distraction.
- Approximately 22 percent of all crashes were angle crashes. Likely
 causes of the angle crashes in the corridor are poor signal visibility,
 restricted sight distance, inadequate advance intersection warning signs,
 excessive speeds on the approaches, inadequate signal timing, and high
 total intersection volume/congestion.
- Approximately 49 percent of all crashes were rear-end crashes. Probable
 causes of the rear-end crashes in the corridor are lack of signage, short
 sight distance, driver distraction, driver inattention, impaired driving,
 following too closely, speeding, lane drop, inadequate intersection
 identification, insufficient left-turn lane and acceleration/deceleration lanes,
 inadequate signal timing or phasing, lack of dilemma zone protection, poor
 visibility of signals, and sun glare issues due to the east-west direction of
 the roadway.
- Approximately 19 percent of all crashes were sideswipe, same direction crashes. Possible causes of these crashes in the corridor include inadequate signing, inadequate pavement markings, excessive speeds, and inadequate channelization.

- Approximately 32 percent of crashes took place during peak travel period (defined as 6:00 AM to 9:00 AM and 3:00 PM to 6:00 PM).
- Fourteen crashes involved people walking and six crashes involved people biking, representing about two percent of the crashes. Likely causes of these crashes are inadequate street lighting, restricted sight distance, inadequate protection for people walking and biking, inadequate signals and signal phasing, and high vehicle speeds.
- Approximately 27 percent of crashes occurred during dark (lit or unlit).
 Possible causes are poor visibility or lighting, and inadequate channelization or delineation.

5.3 NEEDS

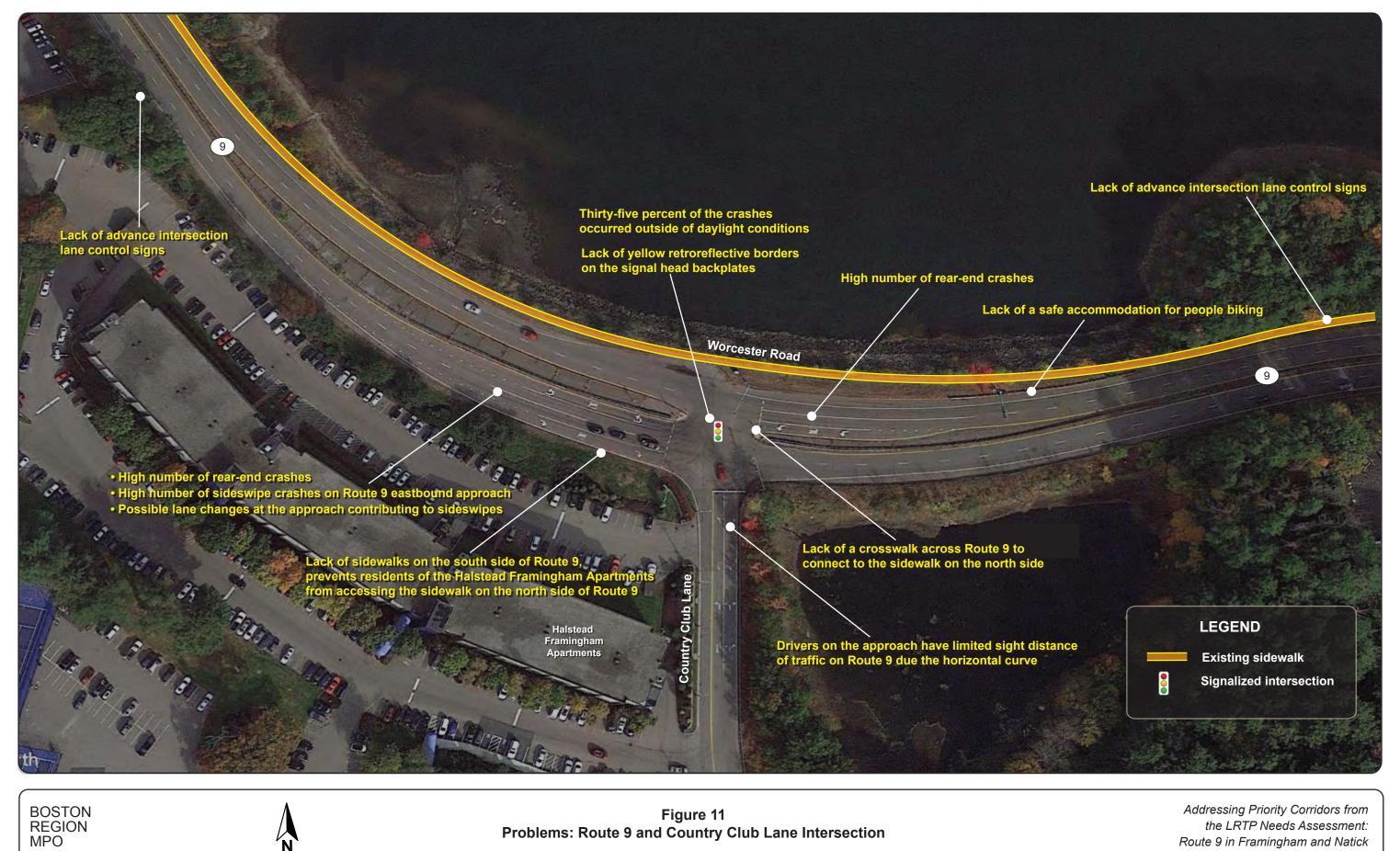
Figures 10 through 20 show the problems at 11 intersections selected for study. Together, they show the need for following:

- measures to calm traffic
- measures to improve safety and security for people walking, biking, and taking the bus
- measures to reduce crashes in the corridor
- measures to reduce congestion in the corridor
- measures to improve wayfinding in the corridor
- measures to simplify movements at complex intersections or upgrade substandard interchanges and acceleration/deceleration lanes
- measures to support livability and economic vitality of the communities

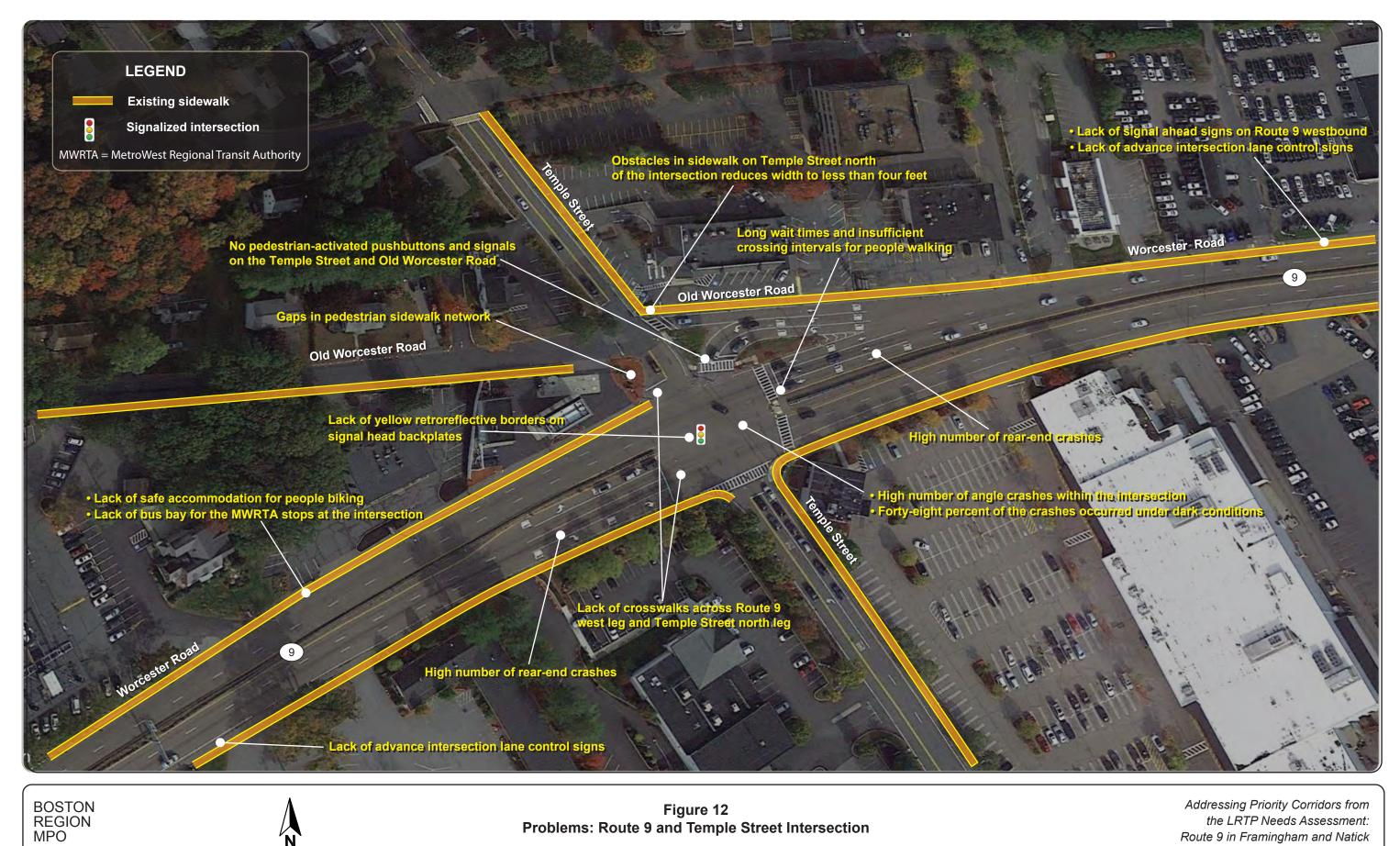




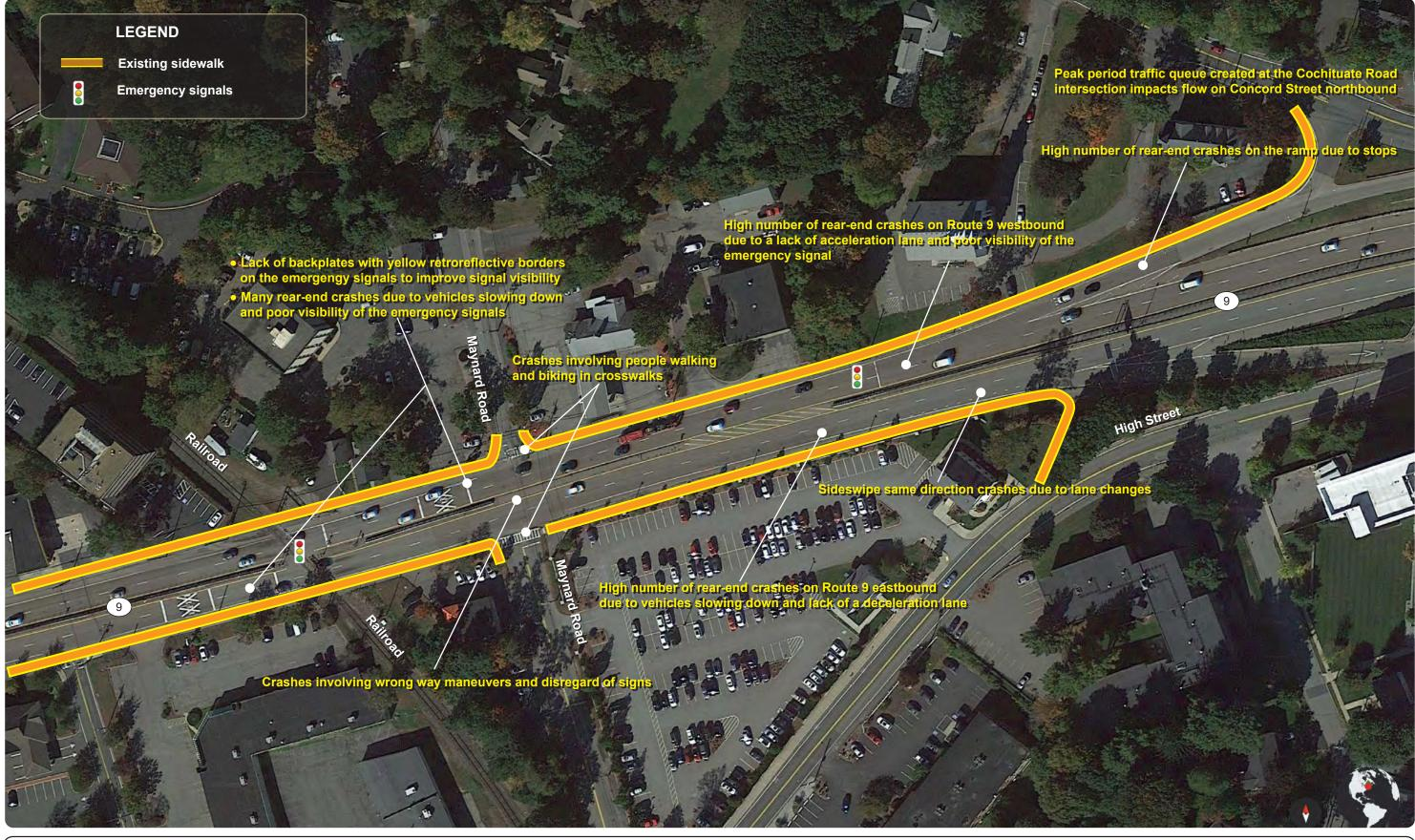
REGION





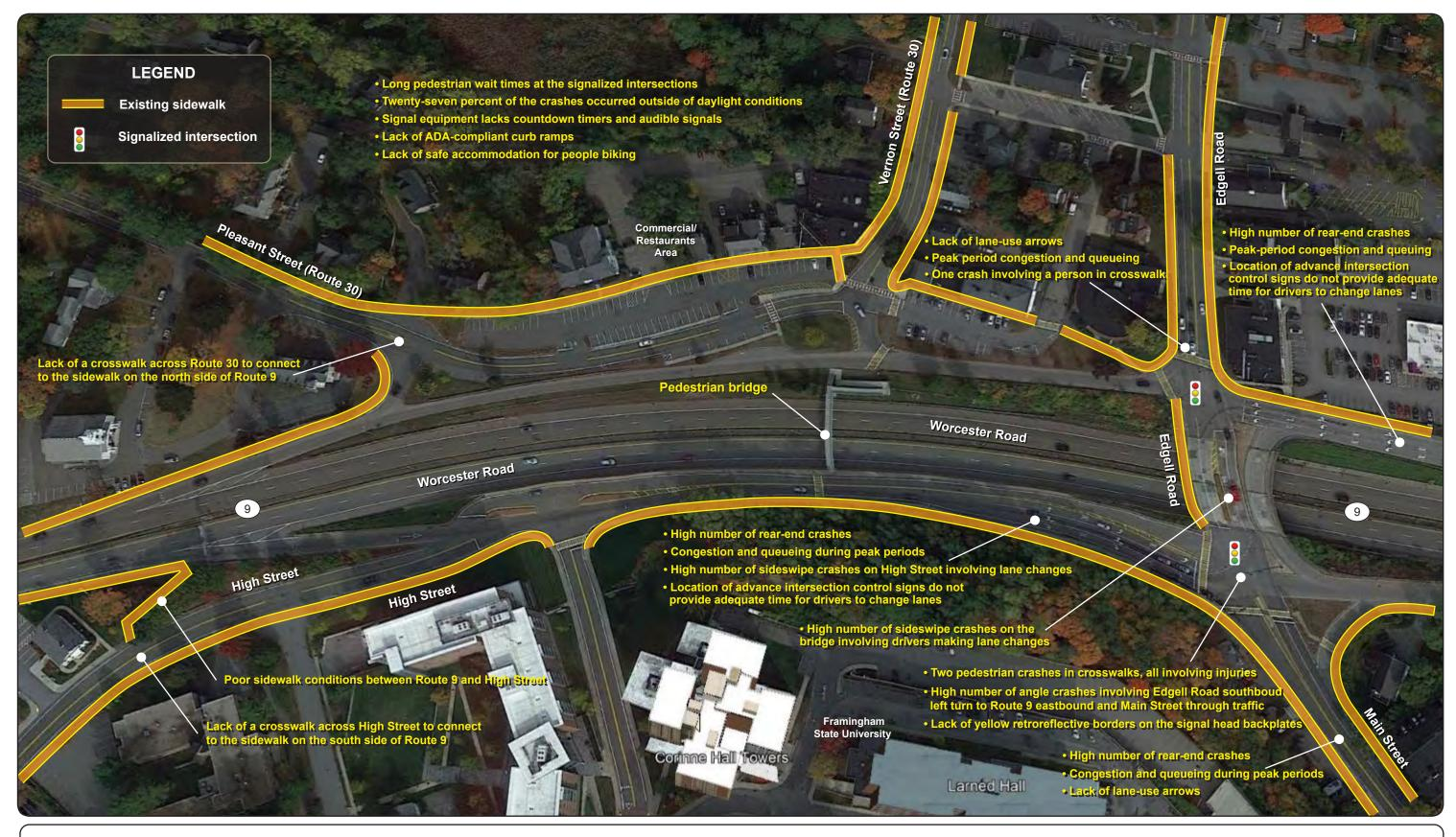




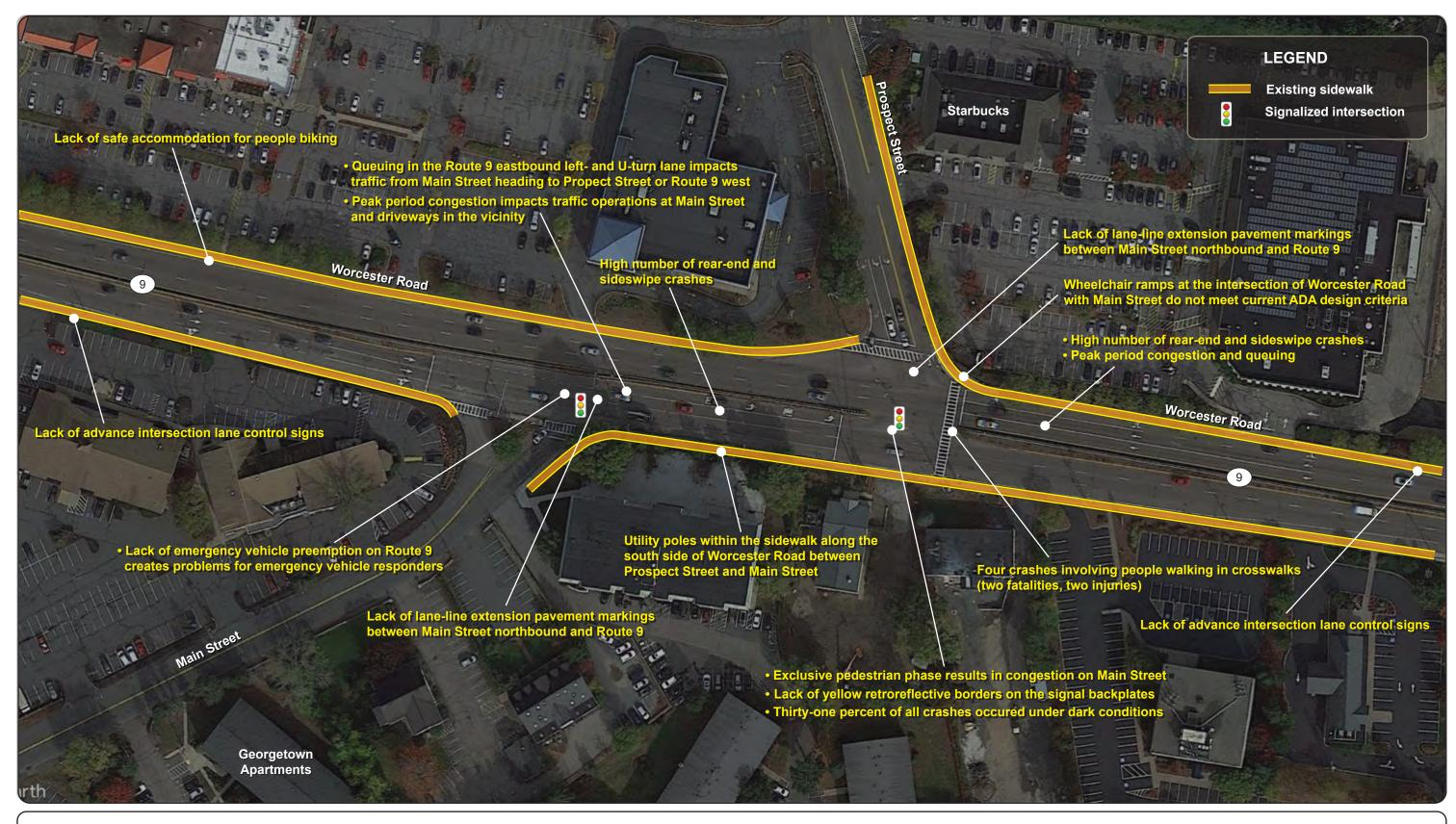





BOSTON REGION MPO

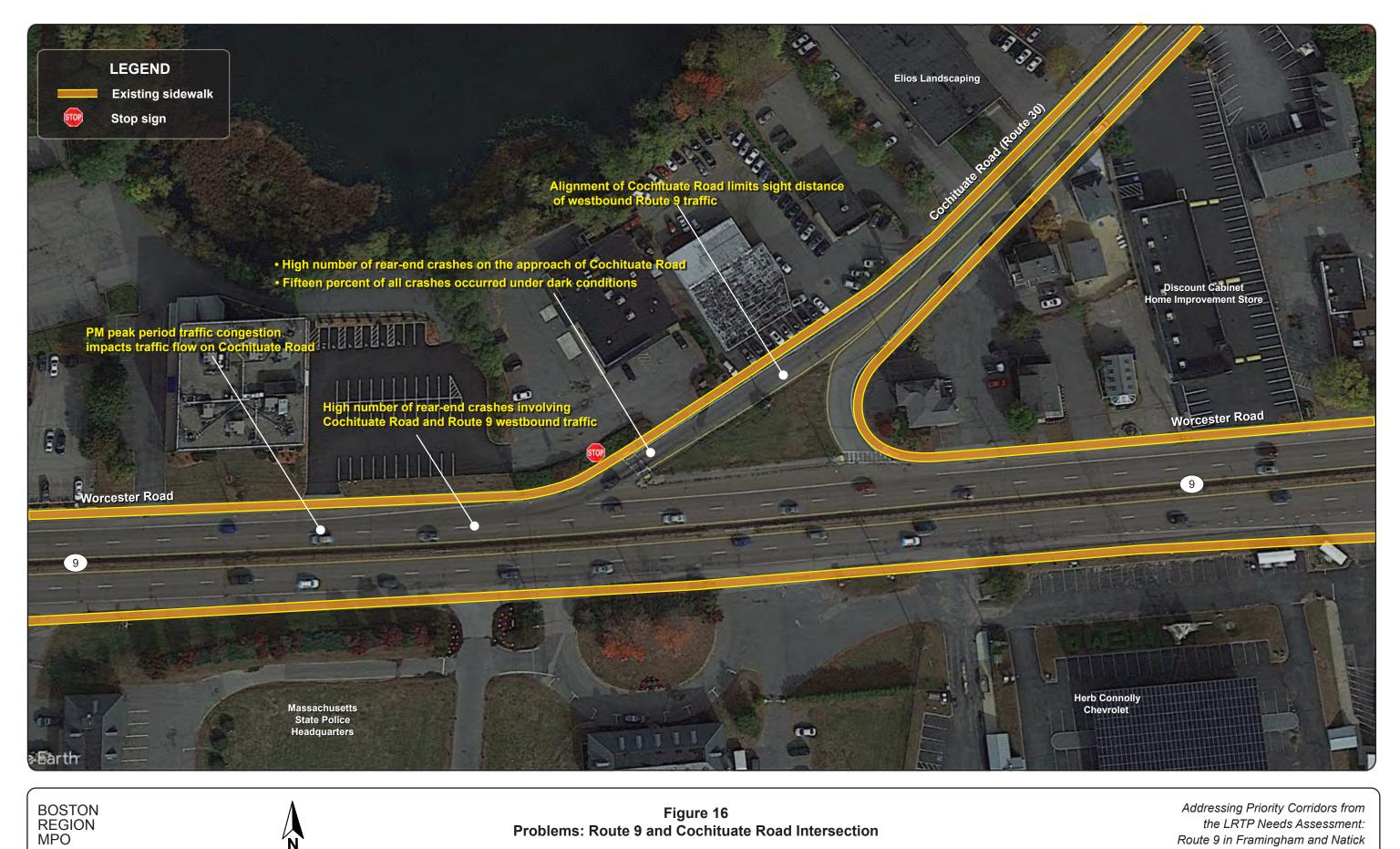




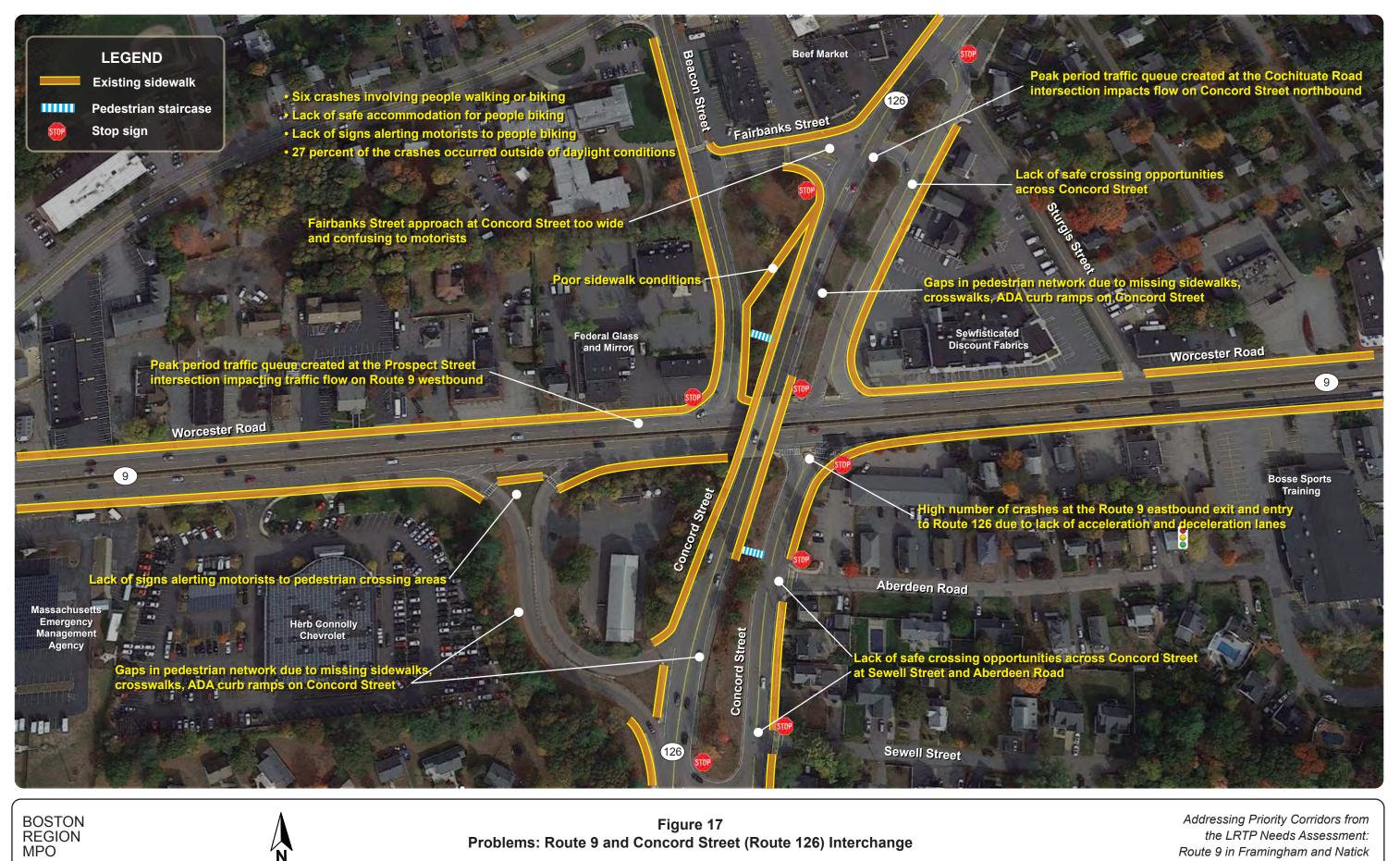




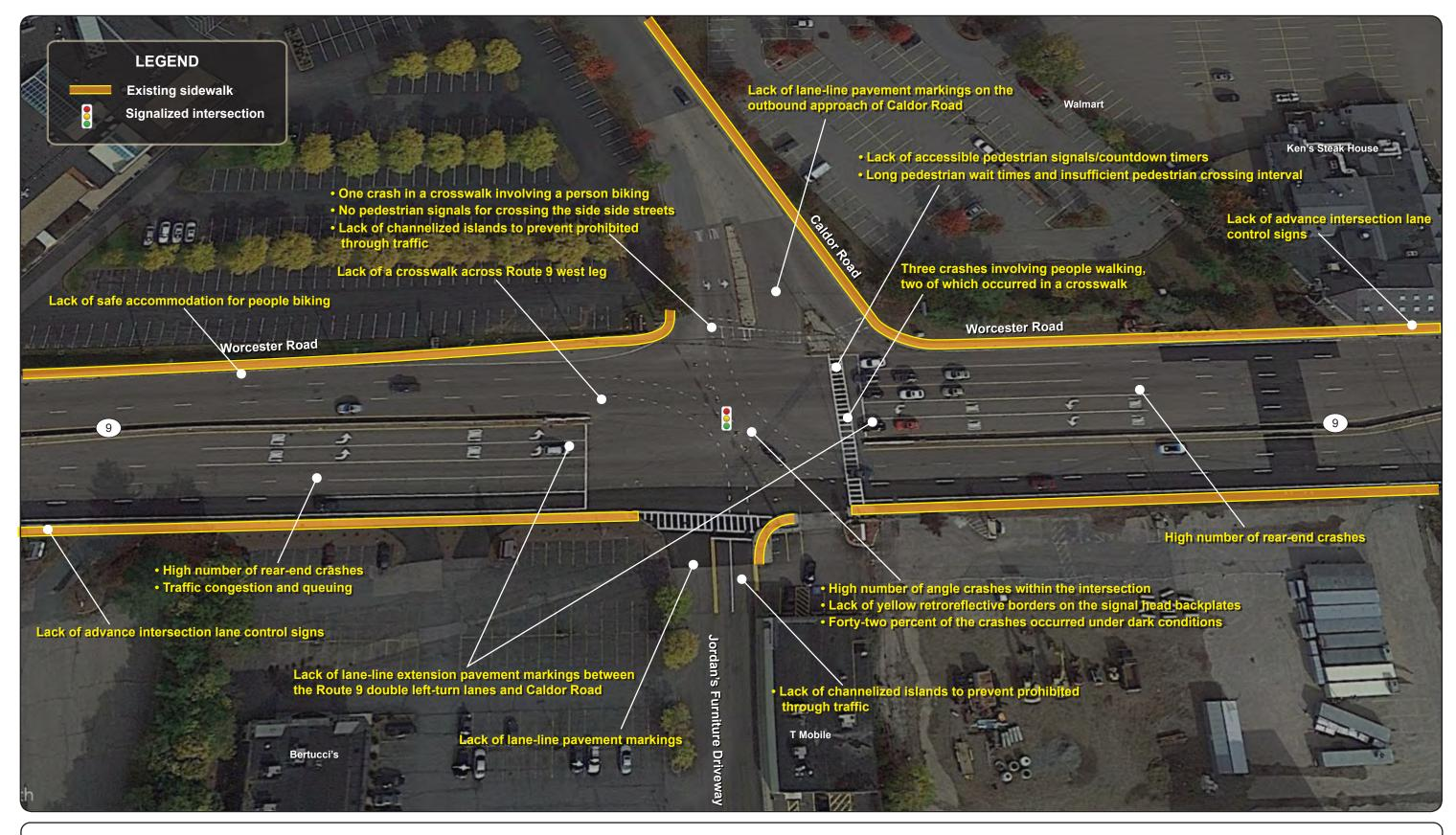
REGION



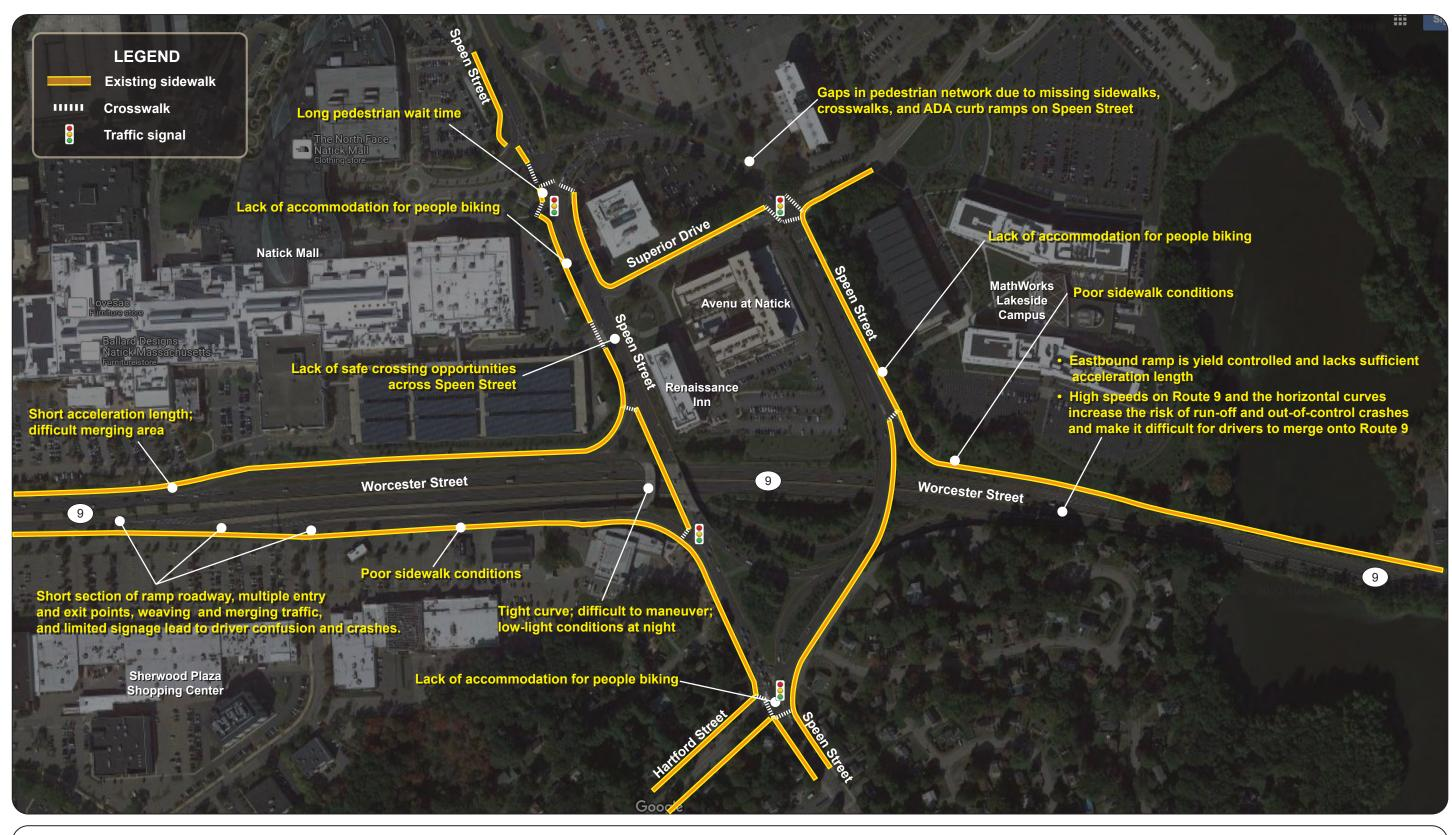






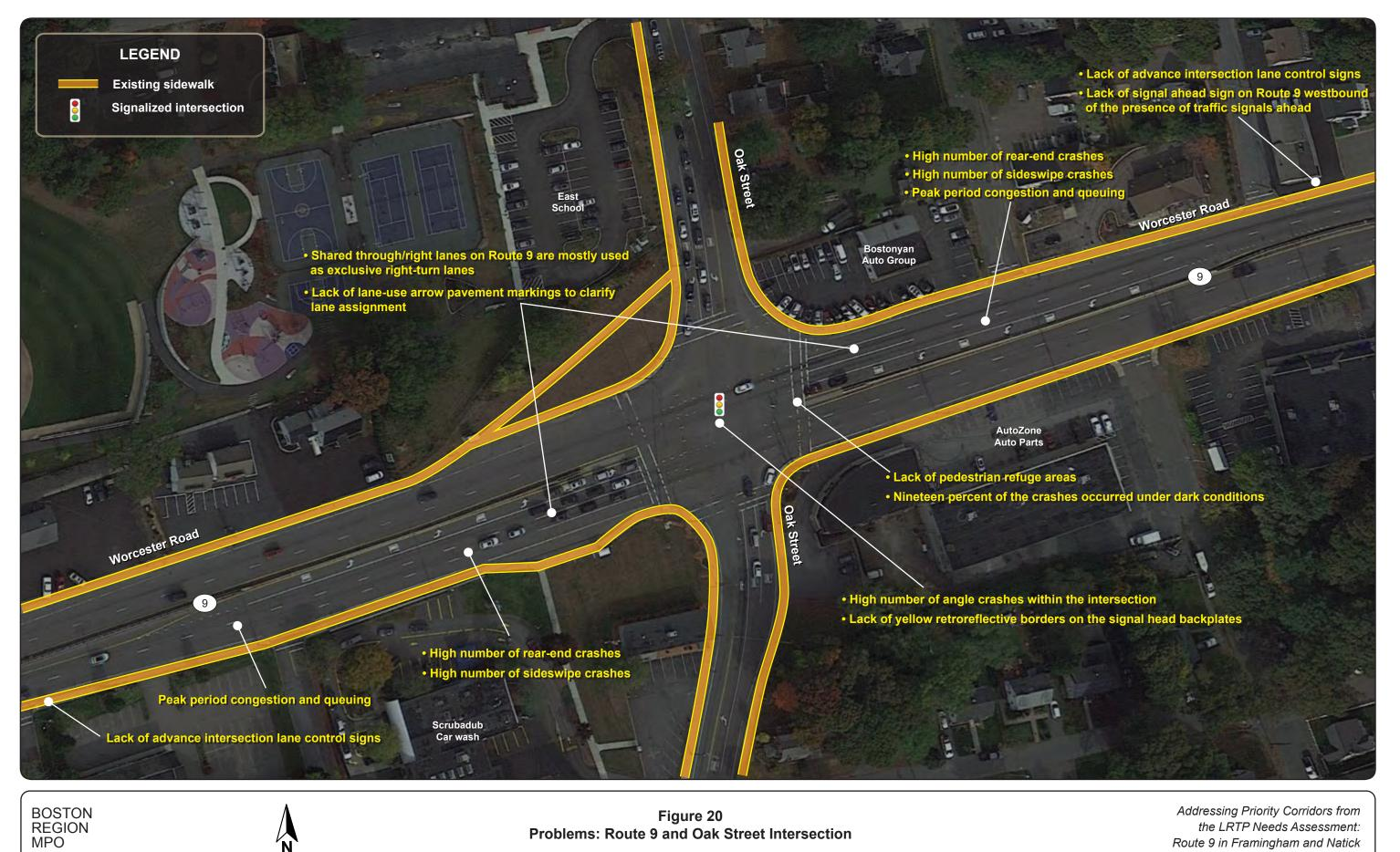








REGION





Chapter 6—Improvements

6.1 CORRIDOR-WIDE IMPROVEMENTS

The following improvements apply to the entire corridor.

- Improved roadway lighting to reduce crashes under dark conditions (street lighting on arterial roadways such as Route 9 is typically the responsibility of the municipality through agreement with the utility company)
- Adjust change (yellow) and clearance (all red) intervals to Massachusetts Department of Transportation (MassDOT) standards to reduce rear-end crashes at signalized intersections
- Remove and relocate obstacles in sidewalk that reduce width to less than four feet and obstructions in or too close to the roadway
- Install/improve advance warning devices and notifications to reduce crashes at intersections
- Install/upgrade emergency vehicle preemption systems (typically owned and maintained by the municipality)
- Supplement intersection pavement markings with appropriate advance intersection lane control signs to reduce crashes
- Install/improve curb ramps at intersections and driveways to MassDOT/Americans with Disabilities Act standards to assist people using assistive mobility devices
- Install/improve backplates with yellow retroreflective borders to increase signal visibility
- Install/improve overhead signals with mast-arm mounts
- Construct sidewalk-level separated bike lanes to increase safety and security for people biking
- Open Route 9 median at several locations to install safe crossing opportunities for people walking and biking and connect neighborhoods north and south of Route 9. Alternatively, consider building pedestrian bridges at vantage points for crossing Route 9 safely.
- Introduce measures to calm traffic and reduce speeding, such as uniform speed regulations and enforcement
- Move pedestrian signal phase to occur before Route 9 through traffic
- Retime traffic signals, optimize signal phasing and coordination, and fine tune adaptive signal control to reduce congestion

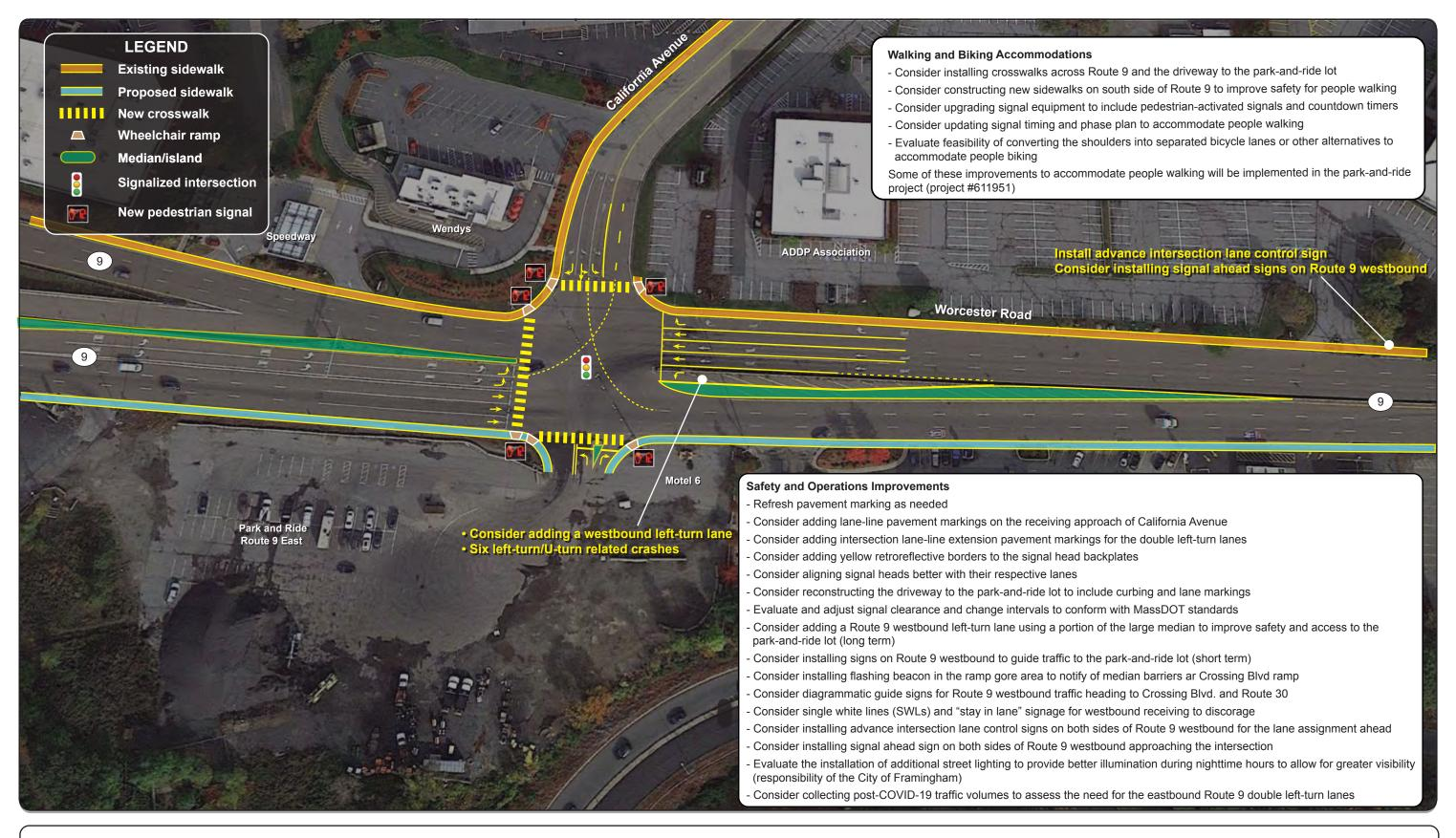
- Evaluate feasibility of adding median refuge areas for crosswalks across Route 9
- Consider uniform speed regulations throughout the corridor
- Install/improve wayfinding by adding advance street name signs, street name plaques, and directional signing
- Install/improve acceleration/deceleration lane for traffic entering/exiting Route 9 at the interchanges
- Install new crosswalks across Route 9 to facilitate safe crossing opportunities
- Install pedestrian signal heads and pushbuttons on the side streets to facilitate safe crossing opportunities
- Install/upgrade delineation to reduce crashes during dark conditions and on horizontal curves

6.2 INTERSECTION-RELATED IMPROVEMENTS

The intersection-related improvements are described in Figures 21 through 31. They include some of the corridor-wide improvements as well as specific measures to reduce crashes and congestion and accommodate people walking, biking, and taking the bus. All improvements fall within the roadway's right-of-way width and considers the needs of abutters and users.

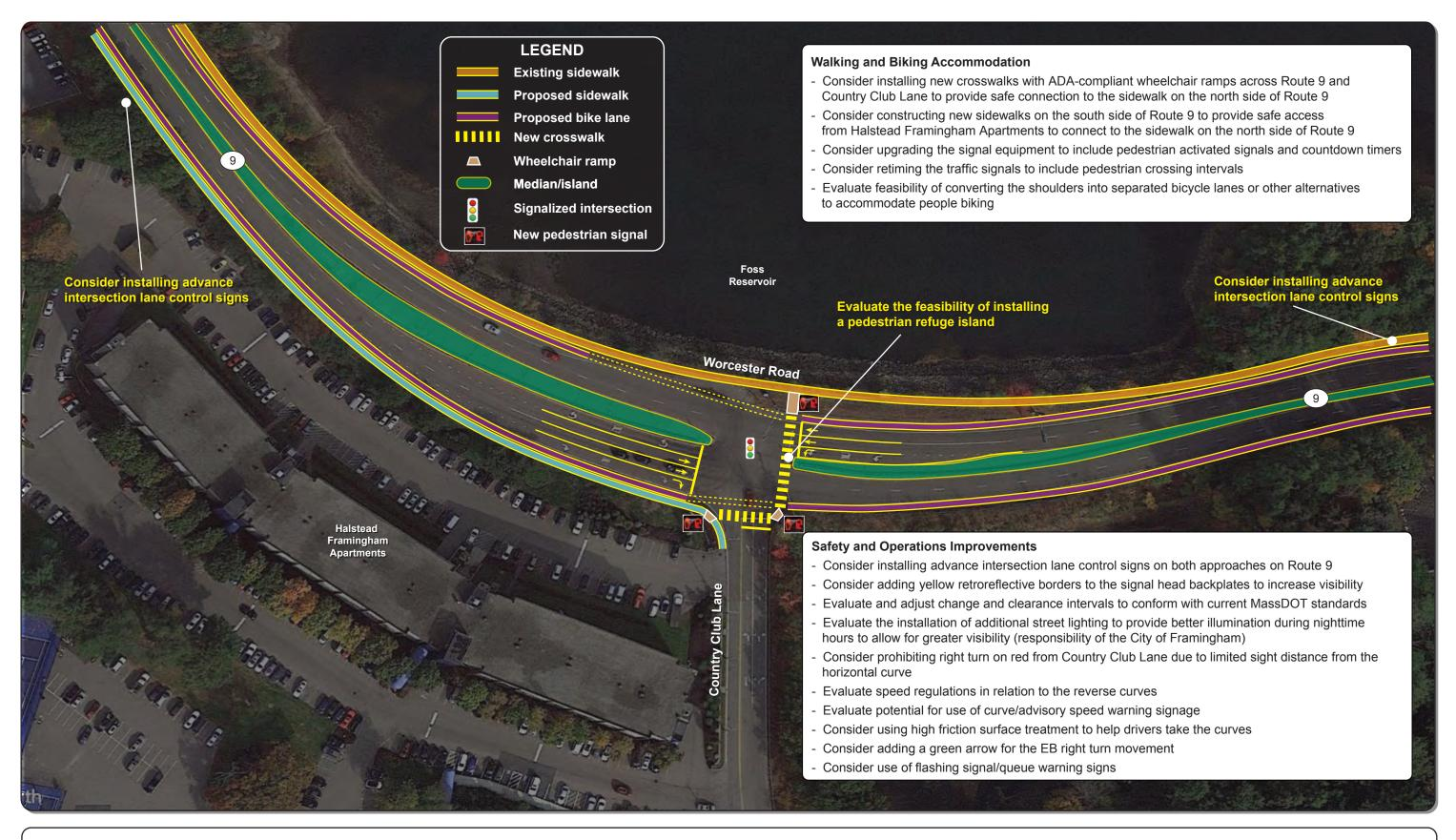
6.3 SHORT-TERM IMPROVEMENTS

The time frame categorized as *short-term* is typically less than five years and the costs are typically low, which can be funded through maintenance budgets. Some of the short-term improvements could be included in MassDOT's projects that are currently under construction, in design, or through maintenance activities. These improvements include installing new signs, upgrading old signs, pavement stripping, painting high-visibility crosswalks, adding detectable warning plates to curb ramps, upgrading signal-head sections, and adding yellow retroreflective backplates. Additional improvements include adding countdown timers, retiming and coordinating signals, and repairing substandard sidewalks.



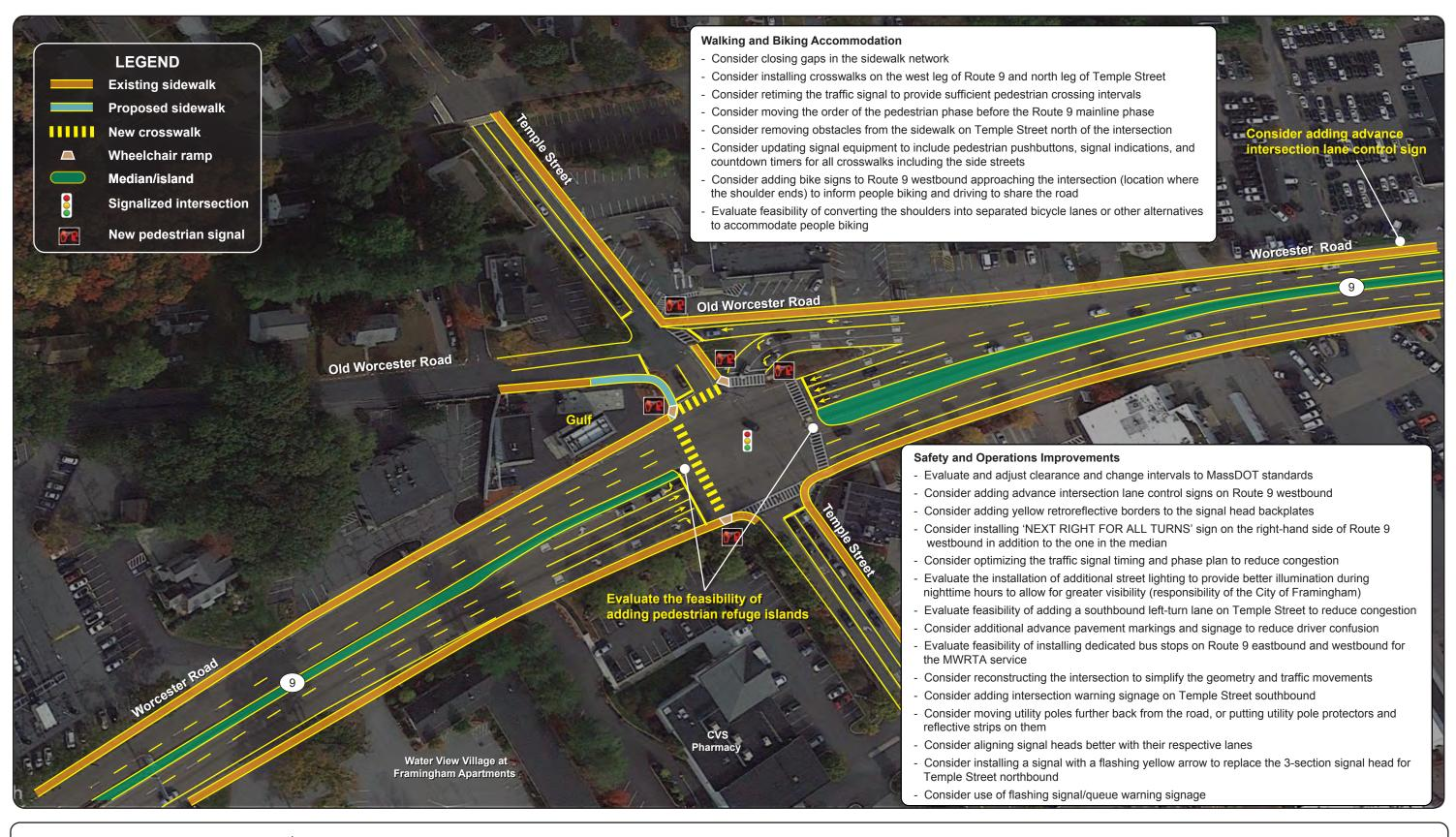


REGION



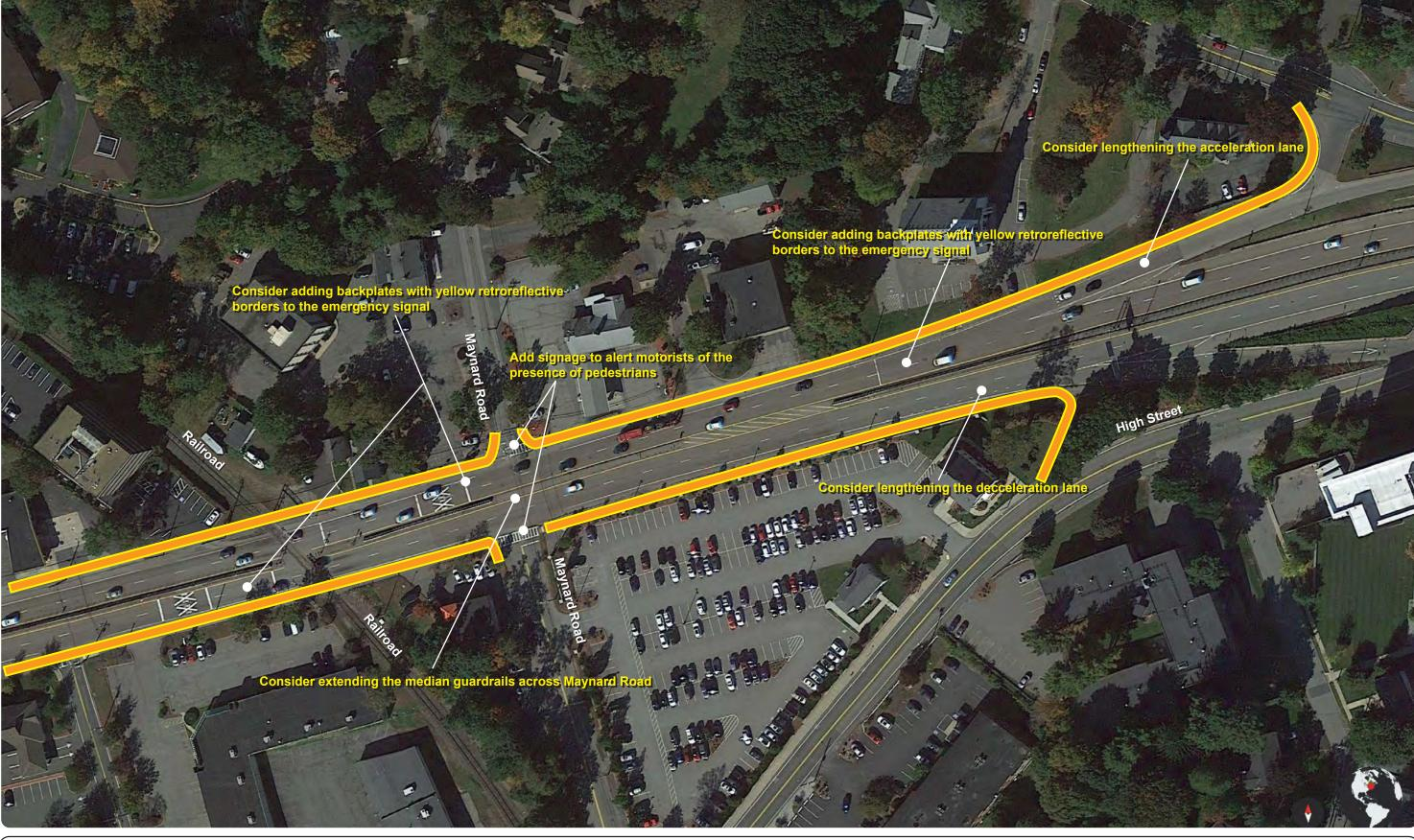


REGION

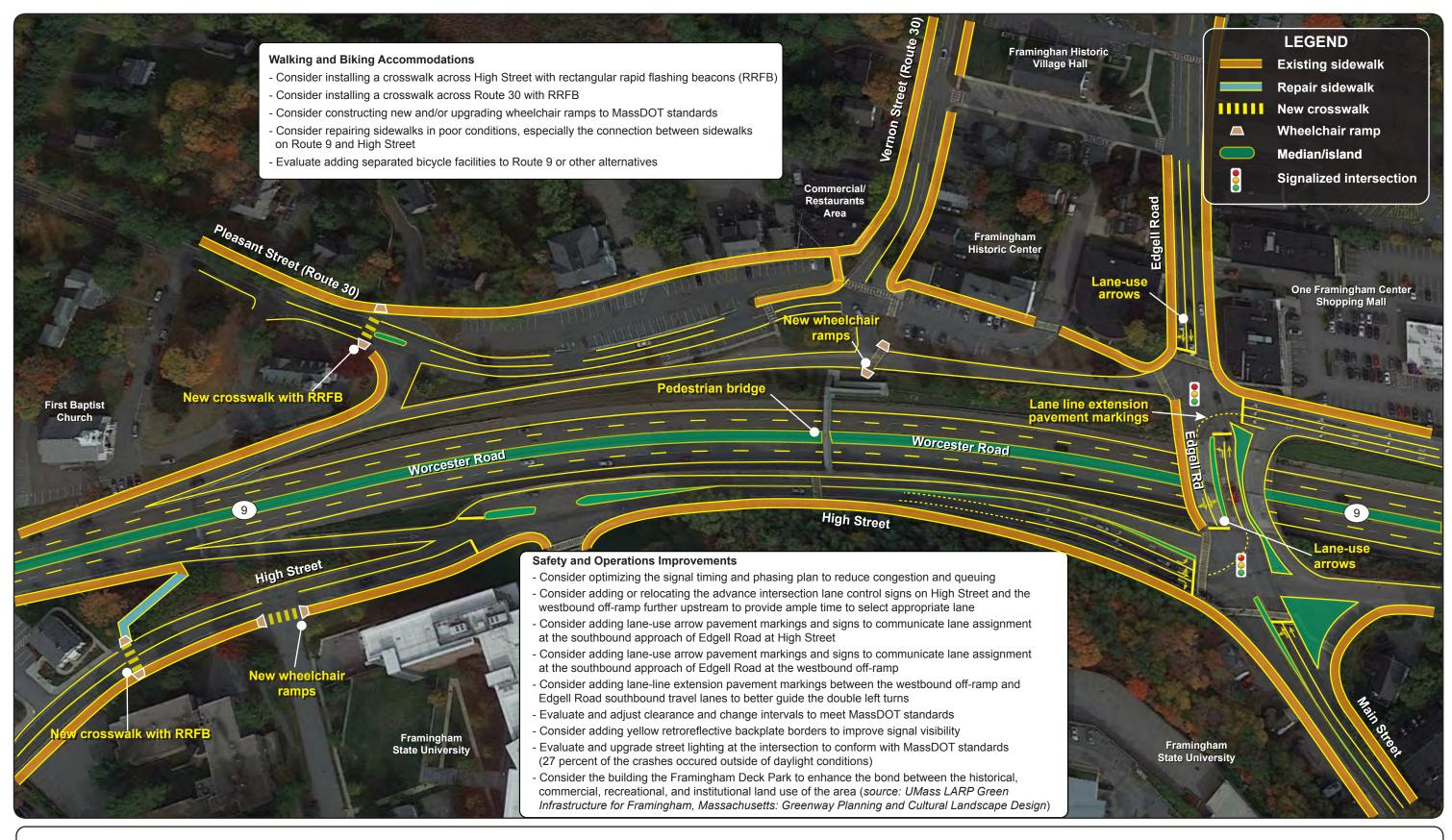






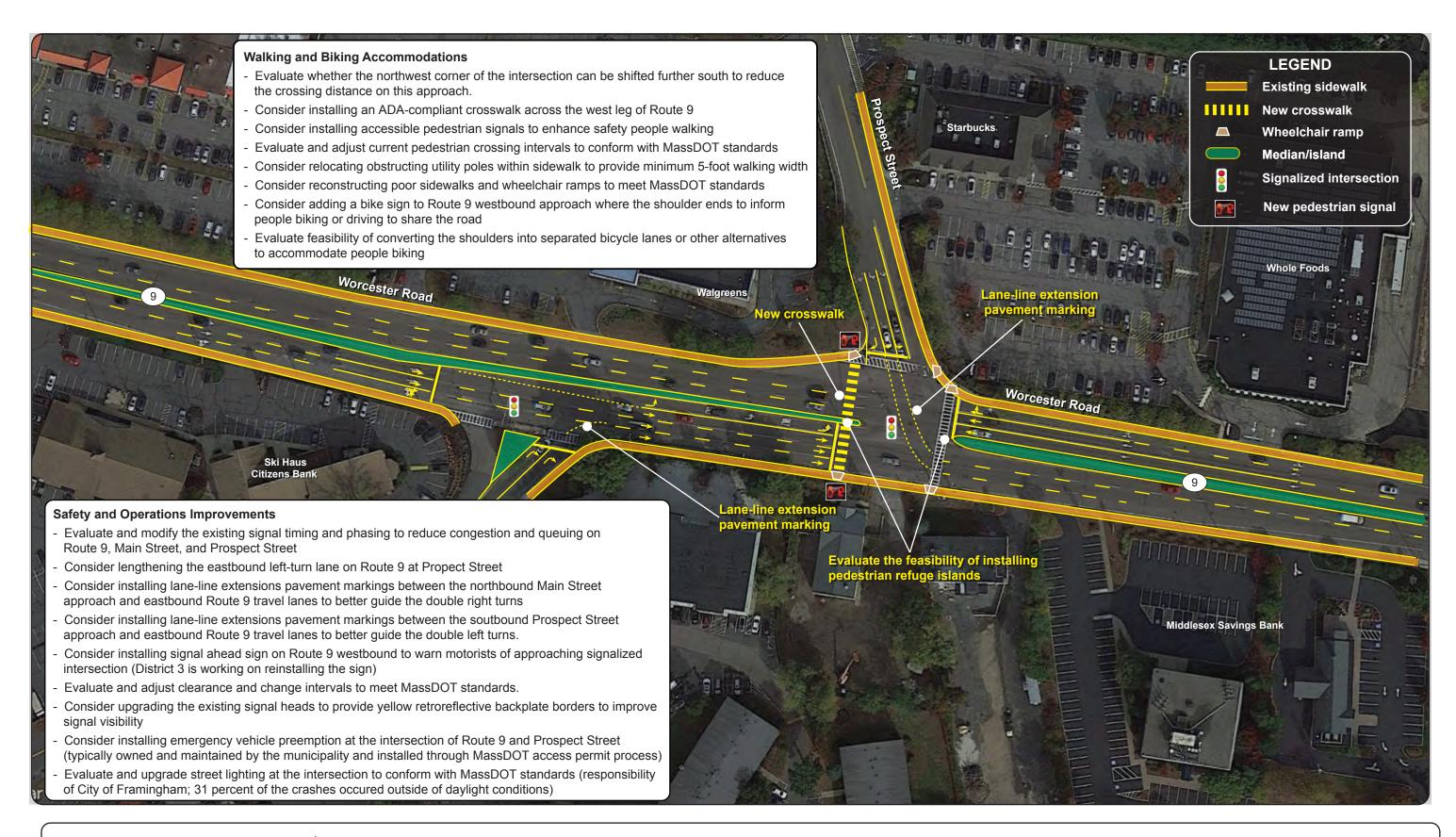






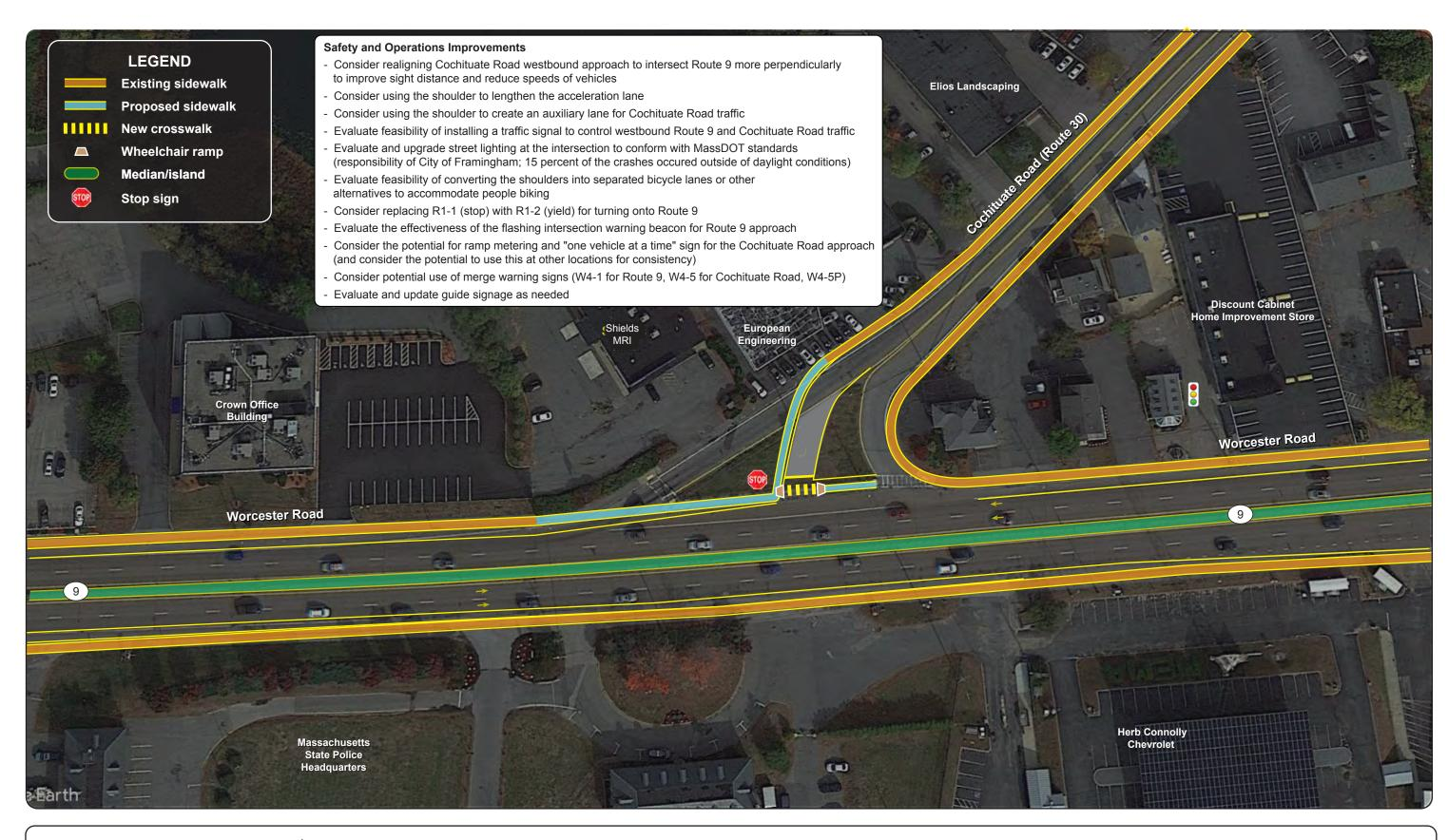








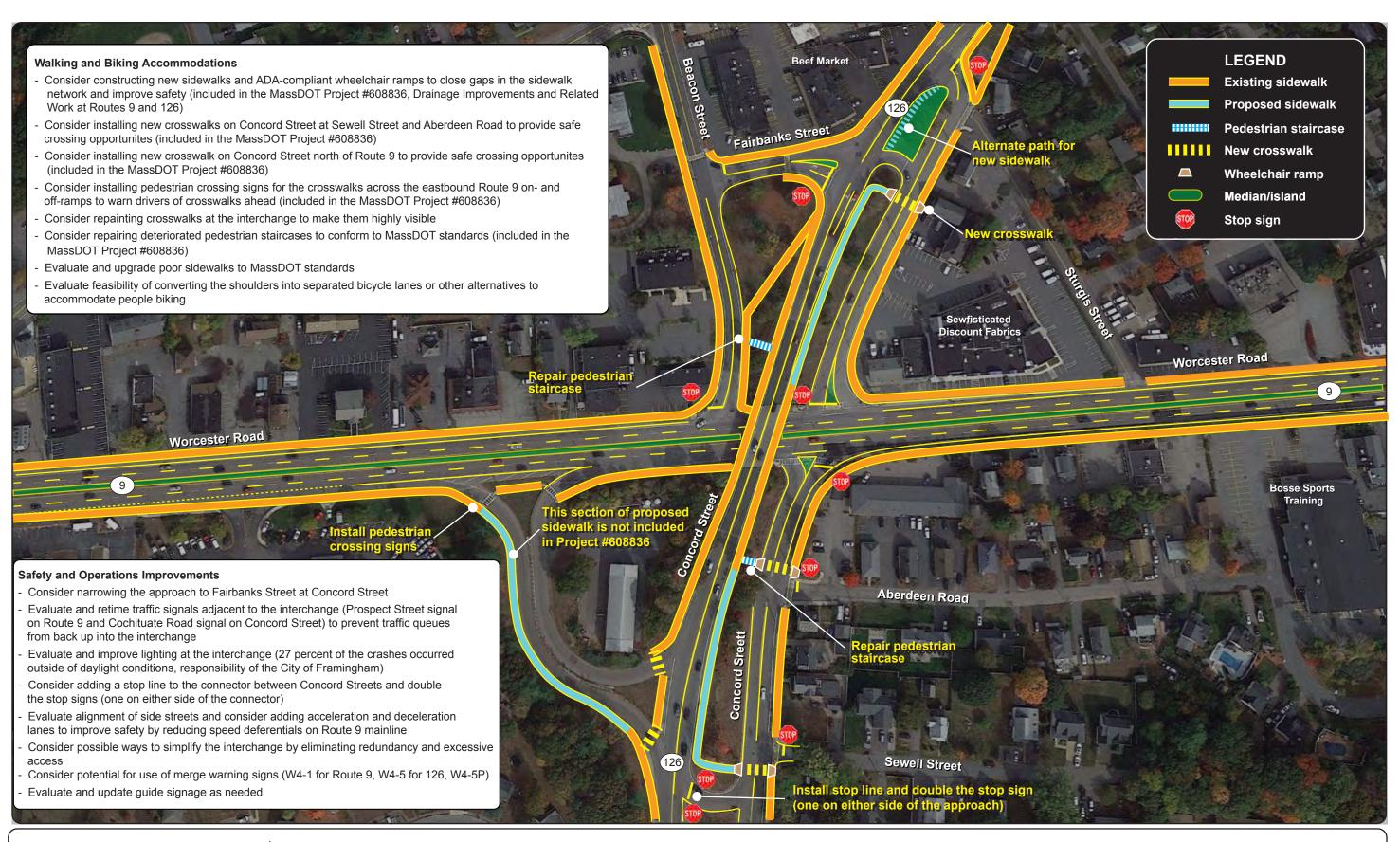






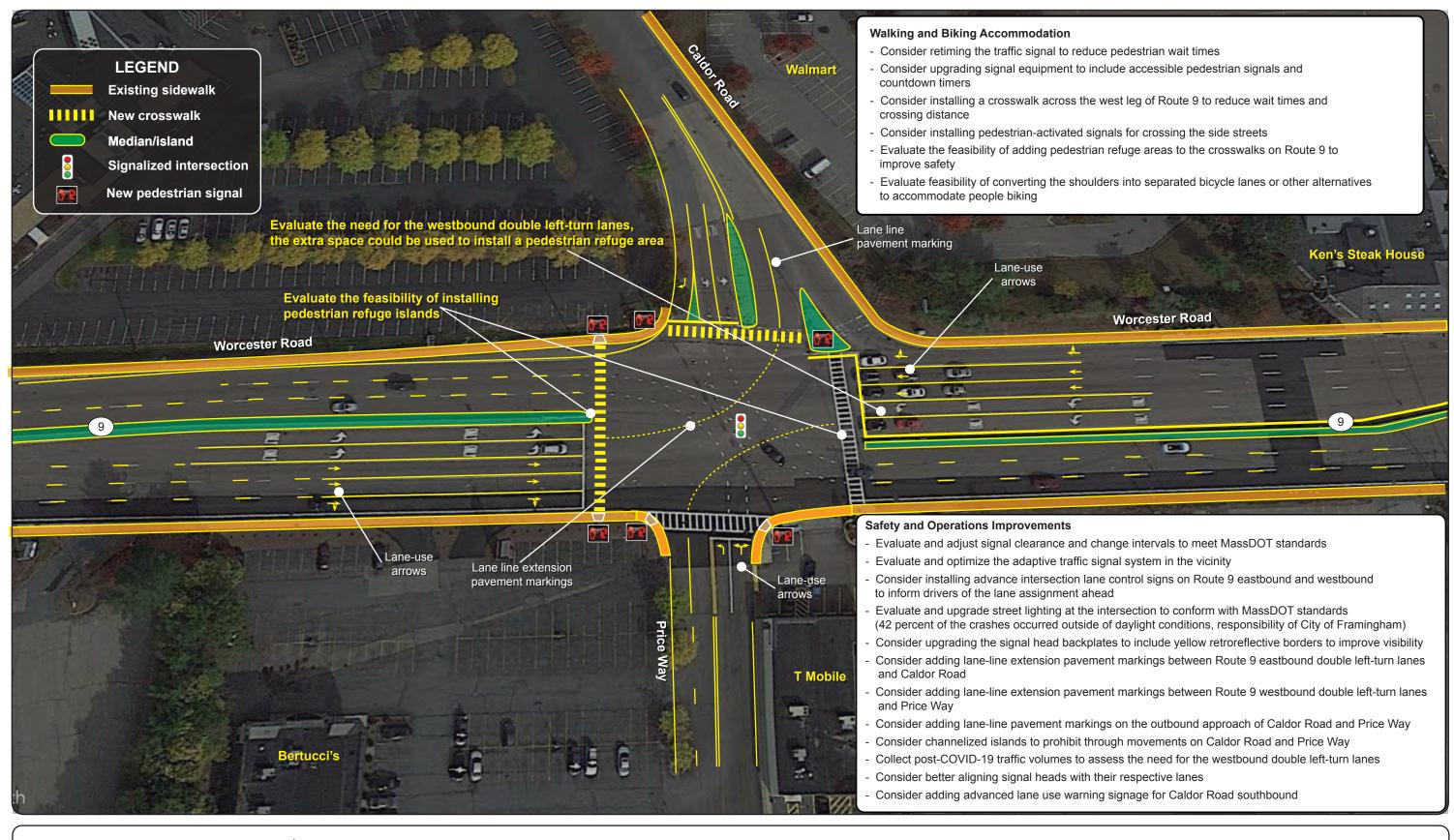
REGION





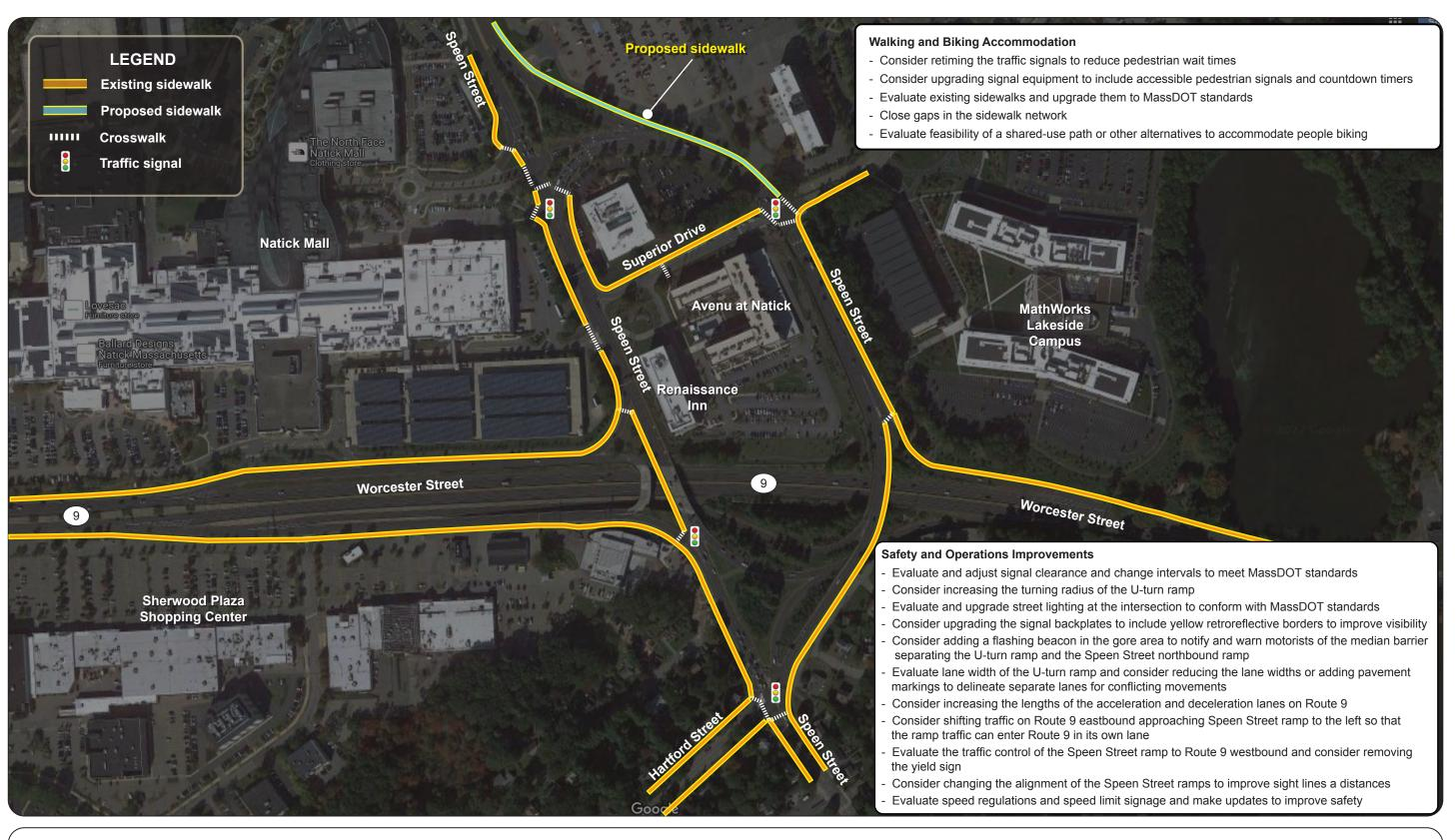








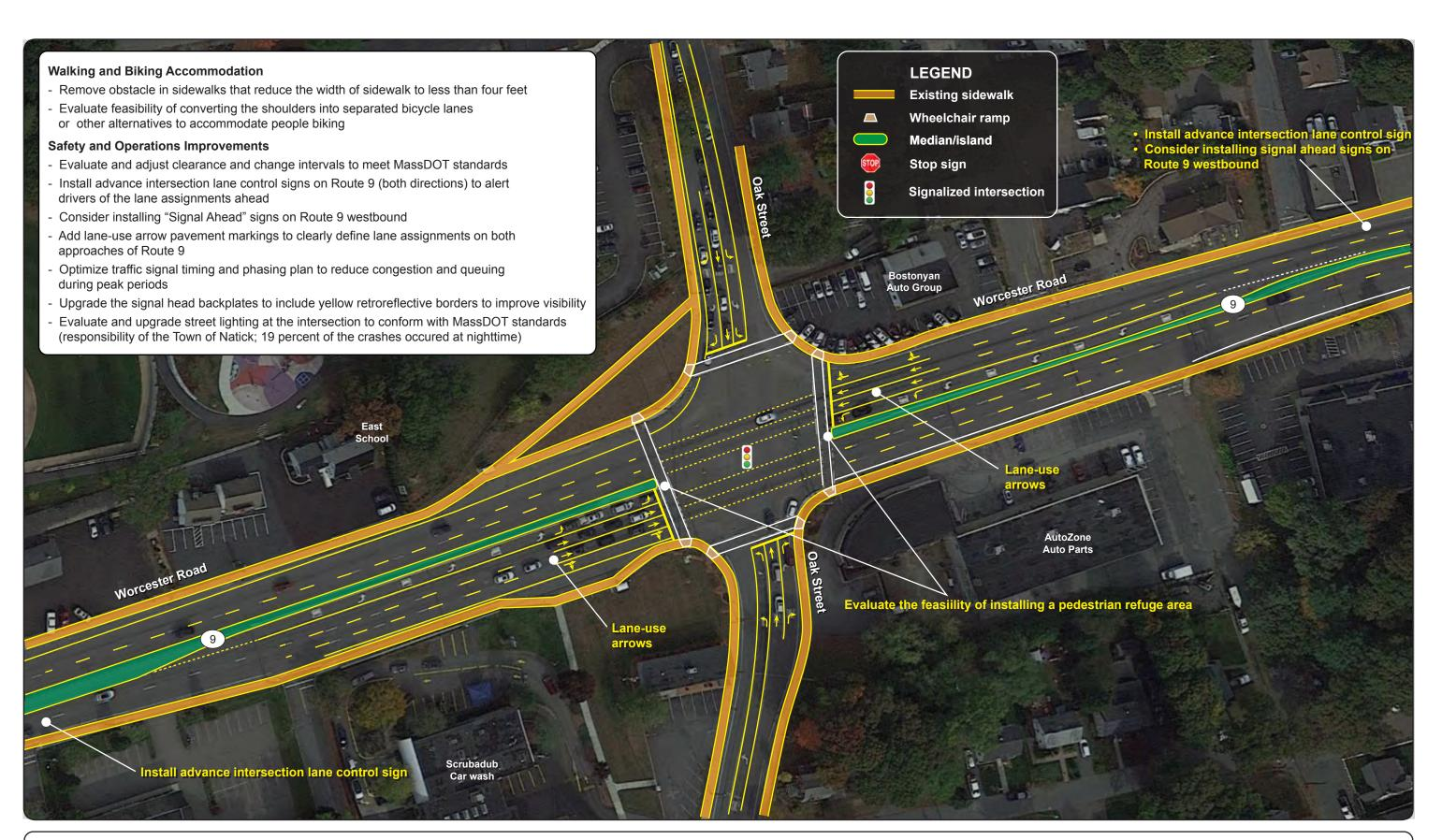






BOSTON

REGION







6.4 LONG-TERM IMPROVEMENTS

The time frame categorized as *long-term* is typically more than five years. Long-term improvements require design and engineering efforts and larger funding sources. The long-term improvements address safety and multimodal transportation needs, such as increased safety for people who walk, bicycle, or ride the bus, and to support livable communities and economic vitality. They include safety improvements such as upgrading major signal equipment and timing, adding separated bike facilities, constructing new sidewalk or upgrading sidewalks and curb ramps to MassDOT standards, opening the Route median at several locations to construct additional safe crossing opportunities for people walking and biking or building pedestrian bridges, and reconstructing intersections to improve safety. Figures 32 through 35 show some of the improvements to address walking and biking issues.

6.5 FUTURE LEVELS OF SERVICE (LOS)

The Boston Region MPO's transportation planning model, which was adopted for the Long-Range Transportation Plan, was used for forecasting traffic. The model's socioeconomic components are derived from forecasts produced by the Metropolitan Area Planning Council. Using this model, staff projected that between now and 2030, traffic volume on Route 9 in Framingham and Natick would grow by 0.25 percent annually in the AM peak period and 0.3 percent annually in the PM peak period. These growth rates also apply to the intersecting streets, as they are usually developed for areas, not specific streets.

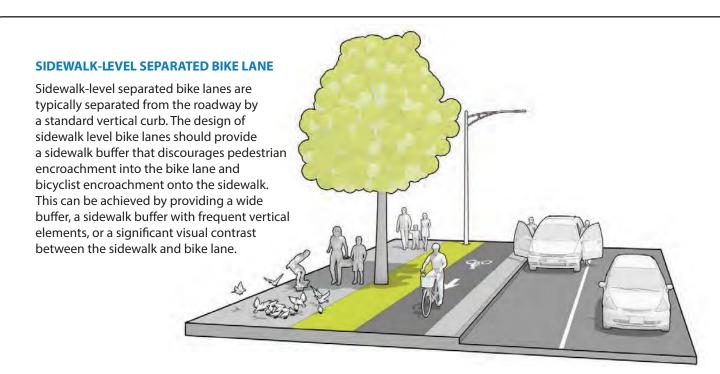
6.5.1 Intersection LOS

The LOS analysis focused on using the future volumes and optimized signal timings, phase sequences, and pedestrian phases from the Signal Phase and Timing Challenge (SPaT C) to determine the effects of changes. ^{14,15,16} The results of the future LOS analyses are shown in Figures 36 and 37. Appendix D presents the future LOS analysis worksheets. The existing and future LOS analyses indicated that the proposed improvements would prevent congestion from worsening—less than 3 percent increase delay from 2021 to 2030.

¹⁴ Signal Phase and Timing (SPaT) message defines the current intersection signal light phases. The current state of all lanes at the intersection are provided, as well as any active preemption or priority.

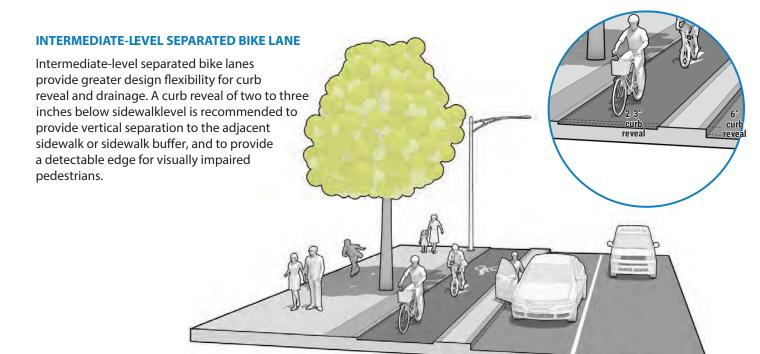
¹⁵ SPaT Challenge is for state and local public sector transportation infrastructure owners and operators to achieve deployment of dedicated short-range communications (DSRC) 5.9 GHz infrastructure with SPaT broadcasts in at least one corridor or network (approximately 20 signalized intersections) in each of the 50 states by January 2020 through cooperation and coordination.

¹⁶ DSRC refers to two-way radio communication operating on the 5.9GHz band for the purpose of supporting vehicle-to-vehicle and vehicle-to-infrastructure traffic applications.



STREET-LEVEL SEPARATED BIKE LANE

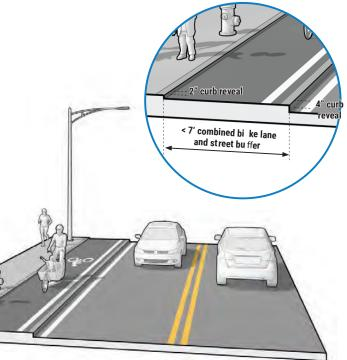
Street-level separated bike lanes are common in retrofit situations where a separated bike lane is incorporated into the existing cross section of the street. They are also used for new construction where there is a desire to provide a strong delineation between the sidewalk and the bike lane in order to reduce pedestrian encroachment in the bike lane. Street-level separated bike lanes are usually compatible with accessible on-street parking and loading zones.



RAISED BIKE LANE

Like intermediate-level separated bike lanes, raised bike lanes may be built at any level between the sidewalk and the street. They are directly adjacent to motor vehicle travel lanes at locations where provision of a street buffer is not feasible.

Raised bike lanes are only appropriate in constrained locations where the combined bike lane and street buffer width is less than seven feet and sidewalks are narrow or the sidewalk buffer is eliminated. Because of their narrow street buffer, raised bike lanes are not recommended for two-way operation or adjacent to on-street parking.



Source: MassDOT Separated Bike Lane Planning and Design Guide, 2015, pp. 25–28.

BOSTON REGION MPO

Figure 32 Separated Bike Lane Designs Addressing Priority Corridors from the LRTP Needs Assessment: Route 9 in Framingham and Natick

Lorem ipsum

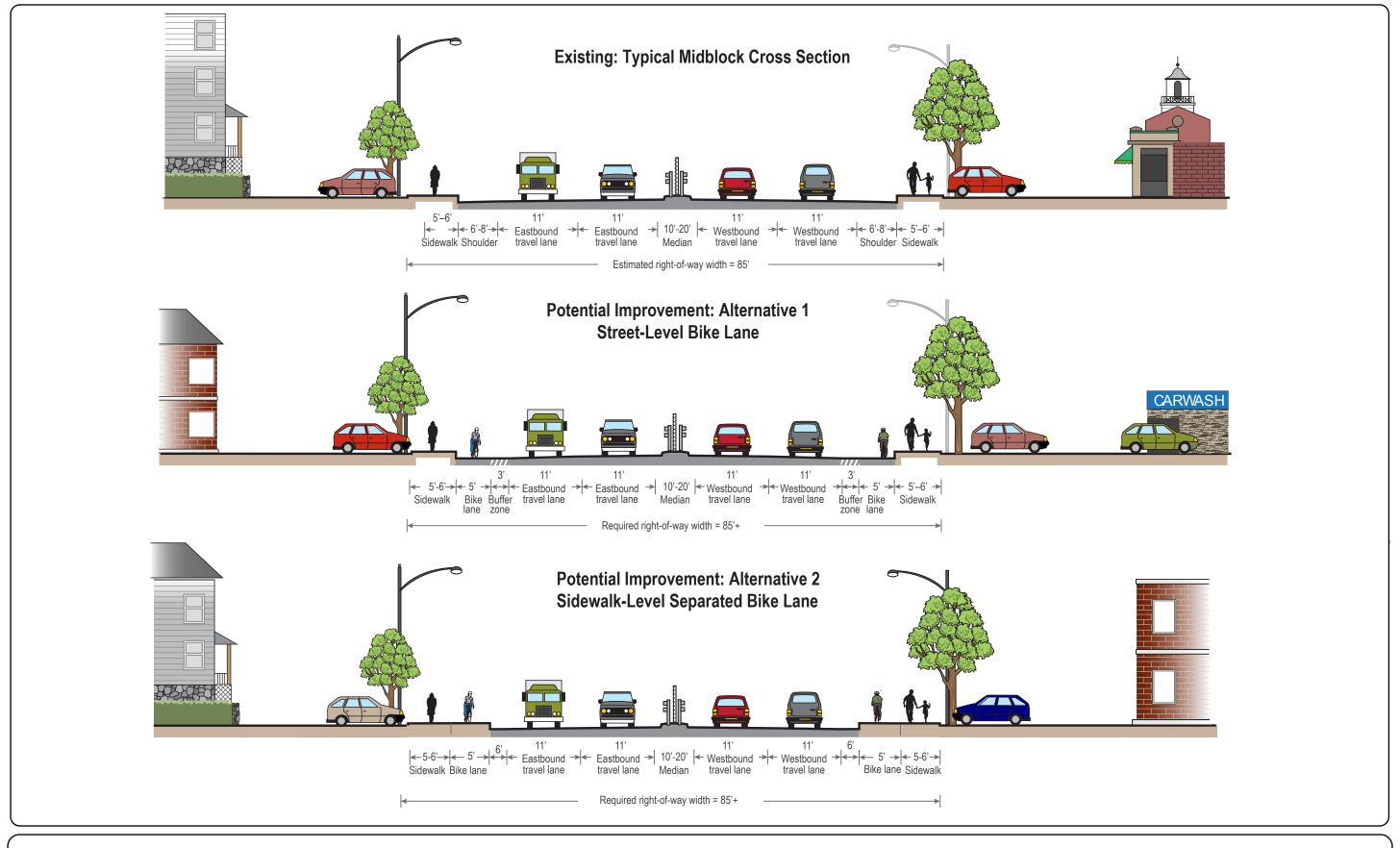


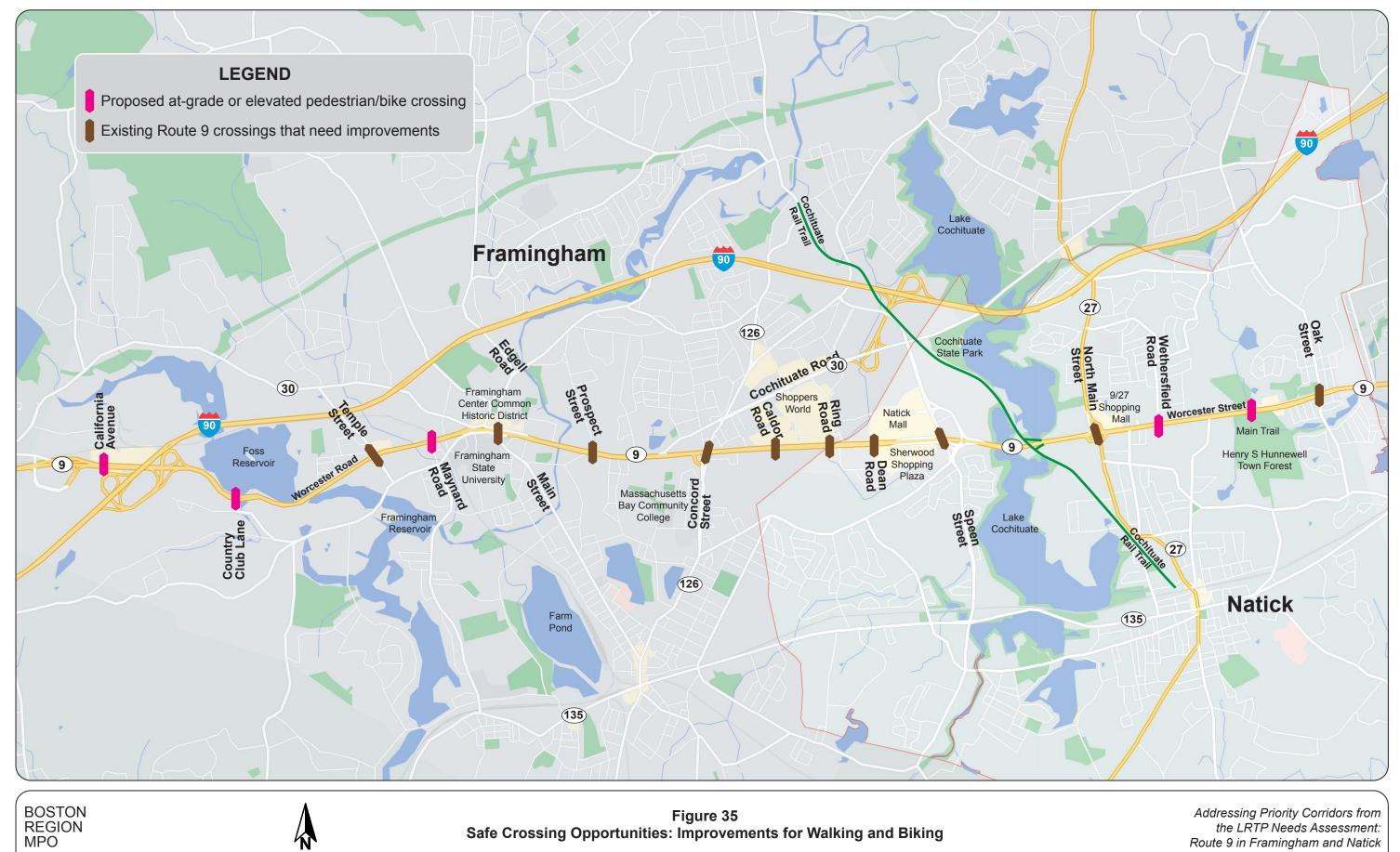








Figure 34
Examples of Bike Accommodations



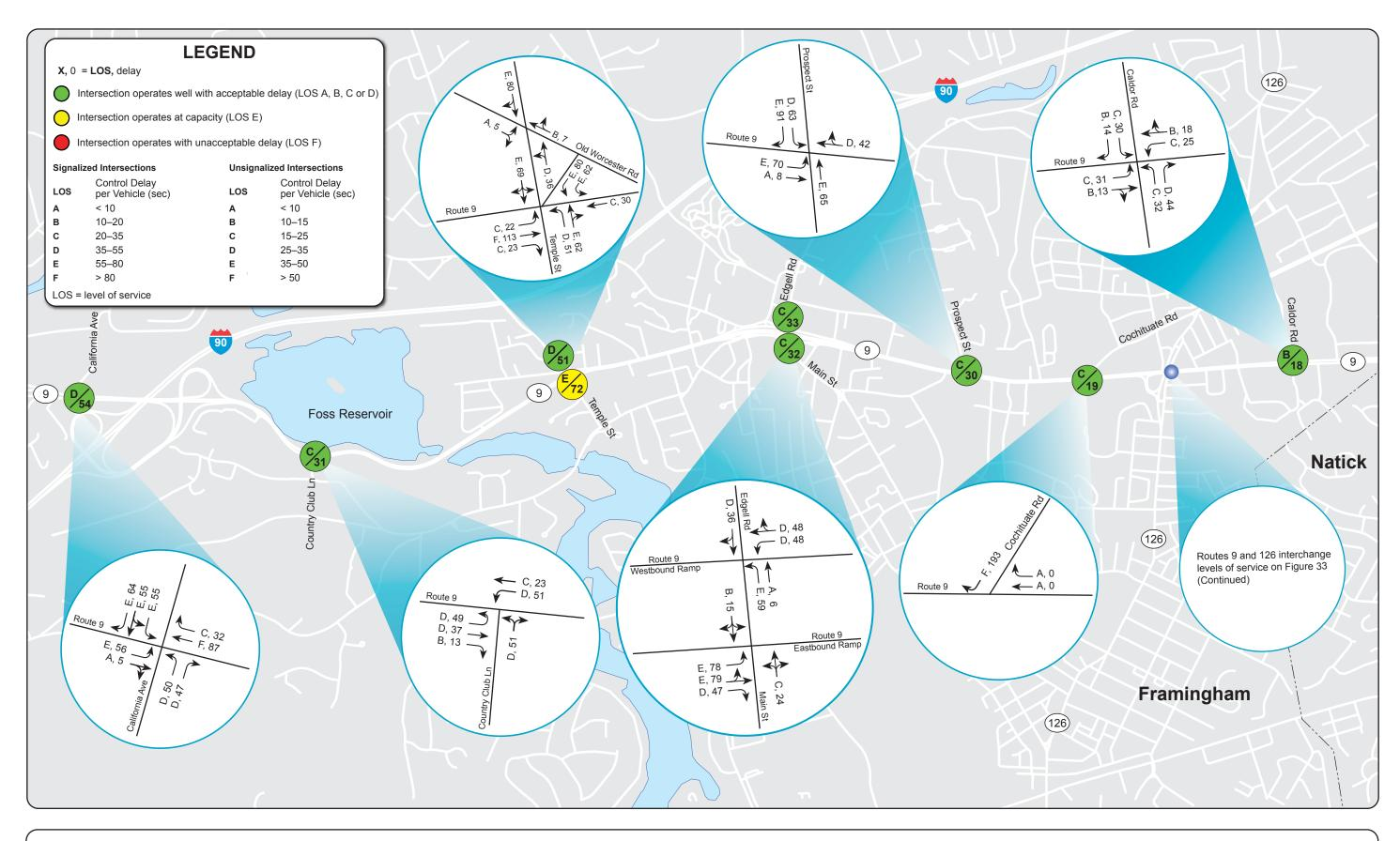
6.5.2 Pedestrian LOS

Currently, crossing Route 9 is possible at only a few locations at some signalized intersections and bridges over Route 9. Over the nine-mile corridor, there are only 10 locations where people walking and biking can safely cross Route 9: five locations in Framingham and another five locations in Natick. Opening the Route 9 median at several locations to install safe crossing opportunities for people walking and biking would enhance connections between neighborhoods north and south of Route 9. Alternatively, building pedestrian bridges at vantage points for crossing Route 9 safely would work. Additional improvements include ADA-compliant sidewalks and wheelchair ramps, accessible pedestrian signals, pedestrian refuge islands, adequate pedestrian crossing times, and moving pedestrian phases to occur before the Route 9 phases.

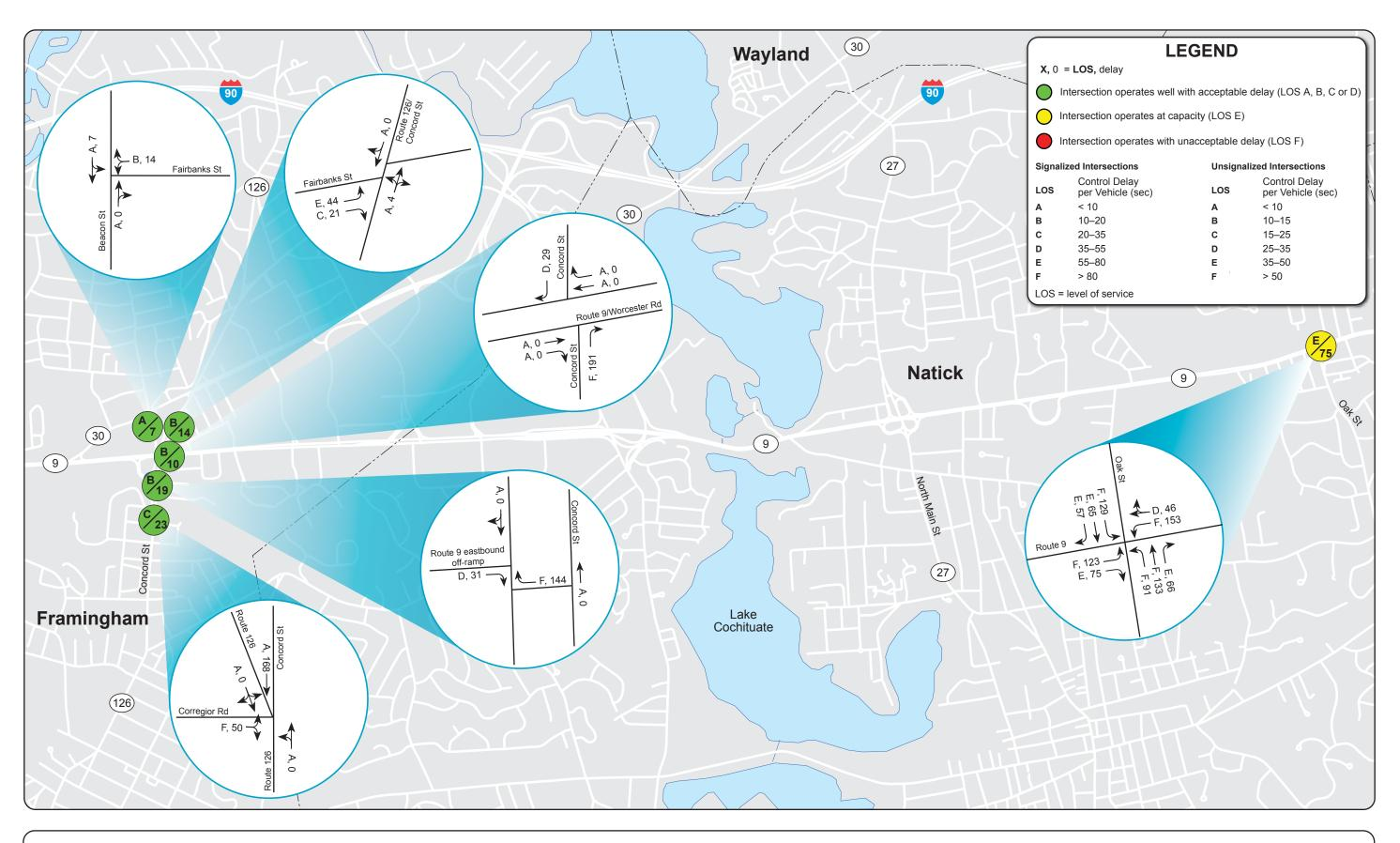
MPO staff evaluated what the future LOS for people walking would be if the pedestrian safety improvements from this study were implemented. Appendix B contains results of the LOS scorecard analyses. Based on the assessment, Route 9 was rated *good* in terms of meeting the MPO's goals for safety, capacity management and mobility, and system preservation; and *fair* for economic vitality because of the prioritization of safe accommodations for people who walk.

6.5.3 Bicycle LOS

Presently, Route 9 lacks safe accommodations for people biking; MPO staff recommends long-term improvements to construct sidewalk-level or street-level separated bike lane. MPO staff evaluated what the future LOS for people biking would be if the sidewalk-level or street-level separated bike lane recommendations were implemented. Appendix B contains results of the LOS scorecard analyses. Based on the assessment, Route 9 was rated *excellent* in terms of meeting the MPO's goals for capacity management and mobility and system preservation, and *acceptable* for safety and economic vitality because of the prioritization of safe accommodations for people who bike.

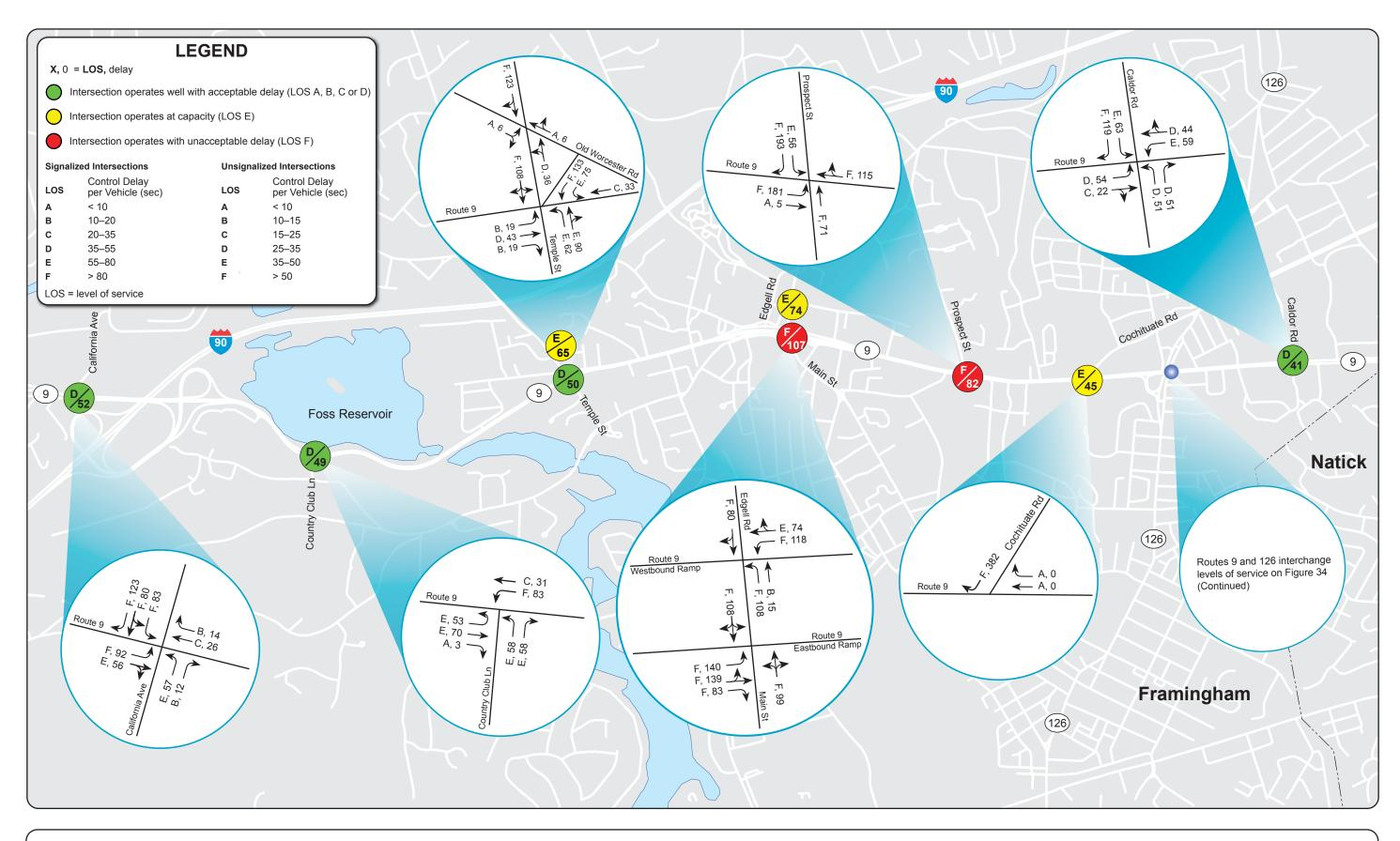




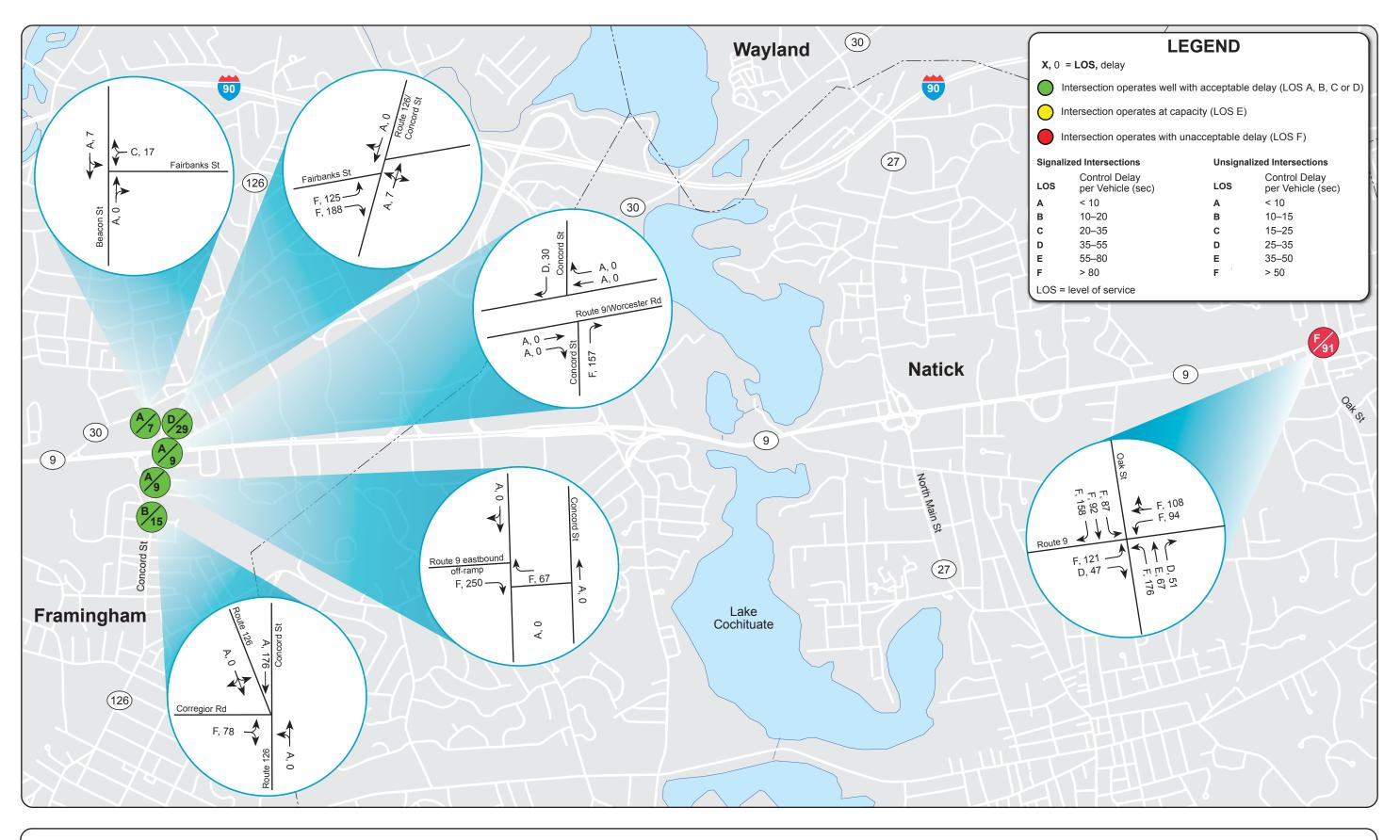
















6.6 SAFETY IMPACTS OF PROPOSED IMPROVEMENTS

Each of the proposed improvements was chosen to target specific safety and operational deficiencies present in the study area. Due to limited financial resources available to implement highway safety improvements, it is important that safety improvements return the highest level of benefits. A primary benefit of safety improvements is to reduce injury crashes and fatalities, so it is useful for road owners to understand how much a particular safety improvement, or set of safety improvements, can reduce crashes. A crash modification factor is a multiplicative factor used to compute the expected number of crashes after implementing a given countermeasure at a specific site. These estimates have been developed by comparing crashes before implementation of a safety improvement against crashes after implementation.

- Corridor and Intersection Lighting Upgrades. MPO staff recommends upgrading or replacing these facilities as part of any future project. Providing intersection and highway lighting could reduce nighttime crashes by approximately 18 percent to 38 percent.¹⁷
- Pedestrian Crossing Safety. Improving the ability of pedestrians to cross
 Route 9 safely was a major priority in this study. The recommendations
 include fitting all signalized intersections with high-visibility crosswalks.
 Upgrading crossings has been shown to reduce vehicle-pedestrian
 collisions by about 40 percent. Providing pedestrian-activated crossing
 signals could reduce vehicle-pedestrian crashes by as much as 55
 percent.
- Midblock Pedestrian Crossing Safety. Installing pedestrian hybrid beacon (PHB or HAWK) with advanced yield or stop markings and signs could reduce vehicle/pedestrian crashes by about 57 percent.
- Pedestrian Countdown Timer. Pedestrian countdown timers are lacking at signalized intersections in the corridor. The before-after studies show that installing them could significantly reduce vehicle/pedestrian crashes by 55–70 percent.
- Rectangular Rapid Flashing Beacon (RRFB). Installing RRFB have been found to be associated with reductions in pedestrian crash risk by as much as 47 percent.
- Bicycle Safety. The improvements in this study seek to provide people who bike with sidewalk-level or separated bicycle lanes. A 2014 analysis of bicycle crashes in Florida showed a 25 percent reduction in

¹⁷ US Department of Transportation Federal Highway Administration, Crash Modification Factors Clearinghouse, April 2022, Crash Modification Factors Clearinghouse (cmfclearinghouse.org)

- vehicle/bicycle collision totals after installing sidewalk-level or separated bicycle lanes.¹⁸
- Pavement Resurfacing. A corridor project like this includes pavement resurfacing. This change could improve safety by increasing pavement friction and replacing faded pavement markings. However, currently available studies cannot reliably correlate the magnitude of the effect, as it depends heavily on the characteristics of the site.
- Retiming and Coordinating Traffic Signals. Retiming and coordinating traffic signals could reduce crashes by as much as 20 percent.
- Advance Static Curve Warning Signs. Providing advance curve warning signs could reduce crashes by as much as 30 percent.
- Advance Street Name Signs. Suggested corridor improvements include installing advance street name signs to improve wayfinding. Such installation could reduce sideswipe crashes by as much as 11 percent.
- Chevron and Curve Warning Signs. The study area includes a couple of locations with horizontal curves, where warning signs were suggested.
 Adding chevron and curve waring sign could reduce crashes by 30 to 40 percent.
- **Edge Line Striping.** Striping edge lines could reduce crashes by 10 to 20 percent.
- Improve Signal Visibility. At several of the signalized intersections, the suggested improvements include signal visibility such as installation of new backplates, addition of yellow retroreflective sheeting to signal backplates, and installation of additional signal heads. Overall systematic signing and visibility improvements could reduce crashes by approximately 15 percent.
- Modify Change and Clearance Interval. At several signalized intersections, the recommendations included modifying the change and clearance intervals to MassDOT standards. This countermeasure reduces crashes by as much as 10 percent.

¹⁸ P. Alluri, A. Raihan, D. Saha, et al. "Statewide Analysis of Bicycle Crashes." Florida Department of Transportation (May 2017).

Chapter 7—Conclusion and Next Steps

The improvements developed in this study provide Massachusetts Department of Transportation (MassDOT), the City of Framingham, the Town of Natick, and other stakeholders an opportunity to review options for addressing deficiencies in the corridor before committing design and engineering funds to a roadway improvement project. If implemented, the improvements would support economic vitality, increase travel choices in the corridor, and make it safer for people who walk, bicycle, drive, and ride the bus.

Project development is the process that takes transportation improvements from planning concept to construction. Successful implementation of the improvements would require cooperation among MassDOT Highway Division, the City of Framingham, and the Town of Natick. The study provides the necessary information for the project proponents to initiate the project notification and review process. After completing these initial steps, the proponents can start preliminary design and engineering and begin working with the Metropolitan Planning Organization to program funding for the project in the Transportation Improvement Program. Appendix F contains an overview of the project development process.

Appendix A: Comments and Selection Process

- 1. Review Comments
- 2. Selection of Study Locations
- 3. Public Participation

Part 1: Review Comments

Summary of District 3 Comments on Route 9 REPORT CLIENT REVIEW.docx Author: Leary S. Text Date: 5/31/2022 2:15:13 PM

Page: 2

General: Please proof read the writing throughout the report for errors in grammar, wording, descriptions, etc.

Page: 65

Please note that some of these pedestrian improvements will be implemented in the park and ride project (Project # 611951)

Consider adding the following (paraphrased from the Route 9 RSA conducted on 2/1/2022):

- -Consider aligning signal heads better with their respective lanes
- -Refresh pavement markings as needed
- -Consider SWL's and "stay in lane" signage for WB receiving to discourage sudden/dangerous merging to get to the ramp
- -Consider installing flashing beacon in the ramp gore area to notify of median barriers at Crossing Blvd ramp

Page: 66

Consider adding the following (paraphrased from the Route 9 RSA conducted on 2/1/2022):

- -Evaluate speed regulations in relation to the reverse curves
- -Evaluate potential for use of curve/advisory speed warning signage
- -Consider using HFST (high friction surface treatment) to help drivers take the curves
- -Consider adding a green arrow for the EB right turn movement
- -Consider use of flashing signal/queue warning signs

Page: 67

Consider adding the following (paraphrased from the Route 9 RSA conducted on 2/1/2022):

- -Consider adding intersection warning signage on Temple St SB
- -Consider moving utility poles further back from the road, or putting utility pole protectors and reflective strips on them
- -Consider aligning signal heads better with their respective lanes
- -Consider installing a signal with a FYA to replace the 3-section signal head for Temple St NB
- -Consider use of flashing signal/queue warning signage

Page: 71

Consider adding the following (paraphrased from the Route 9 RSA conducted on 2/1/2022):

- -Consider replacing R1-1 (stop) with R1-2 (yield) for turning onto Route 9
- -Evaluate the effectiveness of the flashing intersection warning beacon for Route 9 approach
- -Consider the potential for ramp metering and "1 vehicle at a time" sign for the Cochituate Rd approach (and consider the potential to use this at other locations for consistency)
- -Consider potential use of merge warning signs (W4-1 for Route 9, W4-5 for Cochituate Rd, W4-5P)
- -Evaluate and update guide signage as needed

Page: 72

Consider adding the following (paraphrased from the Route 9 RSA conducted on 2/1/2022):

- -Consider possible ways to simplify the interchange by eliminating redundancy and excessive access
- -Consider potential for use of merge warning signs (W4-1 for Route 9, W4-5 for 126, W4-5P)
- -Evaluate and update guide signage as needed

Page: 73

Consider adding the following (paraphrased from the Route 9 RSA conducted on 2/11/2022):

- -Consider better aligning signal heads with their respective lanes
- -Consider adding advanced lane use warning signage for Caldor Rd SB

Natick Select Board

Paul R. Joseph, Chair Michael J. Hickey, Jr., Vice Chair Bruce T. Evans, Clerk Kathryn M. Coughlin PHONE 508-647-6410

PHONE 508-647-6410

EMAIL: selectboard@natickma.org



Town Hall

13 East Central Street
Natick, Massachusetts

01760

Town of Natick • Select Board Office

June 9, 2022

Seth Asante, Project Manager Central Transportation Planning Staff Boston Region Metropolitan Planning Organization 10 Park Plaza, Suite 2150 Boston, MA 02116

Dear Mr. Asante:

The Town of Natick appreciates the opportunity to comment on the Route 9 Priority Corridor Study ("Study") for Framingham and Natick. Copied on this letter is MassDOT's Office of Transportation Planning to demonstrate our support for District 3's request for a planning study of bicycle and pedestrian improvements on Route 9 and Speen Street.

The Town is grateful that the Route 9 corridor in Natick and Framingham was identified as a priority in *Destination 2040*, the MPO's Long-Range Transportation Plan.

We encourage the MPO and MassDOT to think proactively and sustainably when planning the future of Route 9. Historically, the development of the Worcester Turnpike reflected and accommodated the dominance of the automobile. In 2022, it is time to anticipate change by planning the next version of Route 9 as a future-ready corridor — one that supports multi-modal connections and non-automobile modes of transport within the communities it serves.

Route 9 is both a critical part of the region's transportation infrastructure as well as a significant barrier to the communities it serves. Indeed, this barrier is noted in the Town's Master Plan, Natick 2030+, which cites Natick's need for greater north-south access.

In addition to the at-grade intersection improvements cited in the Study, we encourage solutions that prioritize safe and efficient bicycle and pedestrian mobility to further connect neighborhoods, provide safer travel to schools and workplaces, and improve access to public transit. For example, there are several locations between intersections that are suitable for grade-separated, multi-modal crossings.

We also support fully separated and protected bicycle lanes (not unpleasant ones directly abutting high-speed travel lanes, which pose safety concerns and are unusable in the winter

Seth Asante, Project Manager June 9, 2022 Page 2

due to their use as snow storage areas) suggested in the Study. As e-bikes become more widespread, and people seek more sustainable mobility options, the need for separated bike lanes continues to increase. This will complement the multi-use paths contemplated by other MassDOT projects, such as Lake Cochituate Path and the replacement Route 9/27 interchange.

We urge the MPO and MassDOT to undertake stakeholder outreach in upcoming planning, including with the employers who are locating and expanding in the region, and whose workforce is seeking active, safe, and convenient public transportation options.

Finally, the Town is leading a Golden Triangle planning study to envision the future of this important area, and the transportation improvements that are the subject of the CTPS Corridor Study and the proposed MassDOT Planning Study are highly complementary.

Natick looks forward to participating with the MPO and MassDOT to support successful planning along and near Route 9. Thank you for your consideration.

Sincerely,

Natick Select Board

Paul R. Joseph, Chair

Cc: Barry Lorion, MassDOT District 3

Liz Williams, MassDOT Office of Transportation Planning Sarkis Sarkisian, Director of Planning & Community Development, City of Framingham



Route 9 Priority Corridor Study Framingham and Natick

January 18, 2022

Seth Asante

Boston Region Metropolitan Planning Organization

AGENDA

- 1. Introductions
- 2. Existing conditions
- 3. Suggested improvements
- 4. Feedback and other matters

Projects

MassDOT Project #	City/Town	Project Description	Status
608836	Framingham	Drainage Improvements and Related Work (Including Salt Shed Demolition) at the Intersection of Routes 9 and 126 (Worcester Road and Concord Street)	Construction
609247	Framingham	Framingham- Park N' Ride Reconstruction and Salt Shed Depot Site Work on Route 9	Design
609402	Framingham- Natick	Resurfacing and Related Work on Route 9	Design
605313	Natick	Bridge Replacement, N-03-020, Route 27 (North Main Street) Over Route 9 (Worcester Street) and Interchange Improvements	Design

We recommend including the Route 9 - Connected Corridor (SPaT Challenge) project (Project No. 609003), which is in construction now and should be completed this year. The project extends from Shrewsbury to I-95 and includes all of the signalized intersections in the study area.

Technical difficulties? Call Róisín Foley at 857.702.3704 or email rfoley@ctps.org.

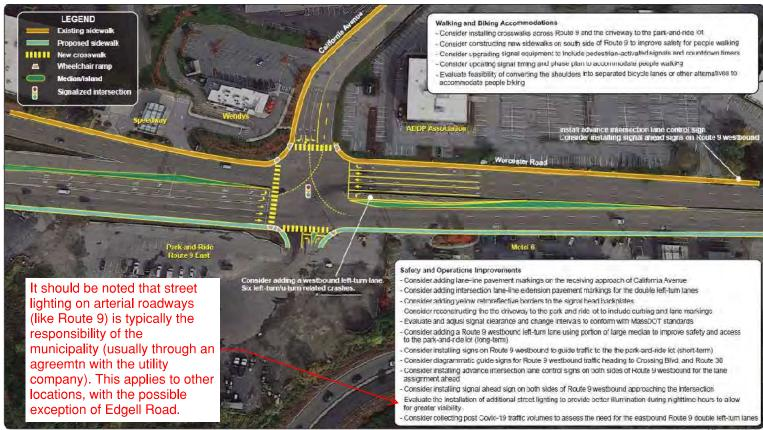


AGENDA

- 1. Introductions
- 2. Existing conditions
- Suggested improvements
- 4. Feedback and other matters

Technical difficulties? Call Róisín Foley at 857.702.3704 or email rfoley@ctps.org.

Route 9 at California Avenue



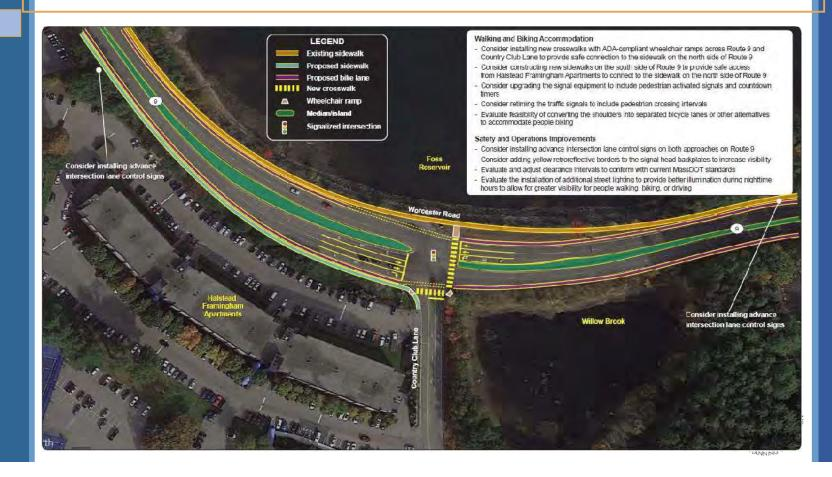
MANNING

AGENDA

- 1. Introductions
- 2. Existing conditions
- Suggested improvements
- 4. Feedback and other matters

Technical difficulties? Call Róisín Foley at 857.702.3704 or email rfoley@ctps.org.

Route 9 at Country Club Lane



AGENDA

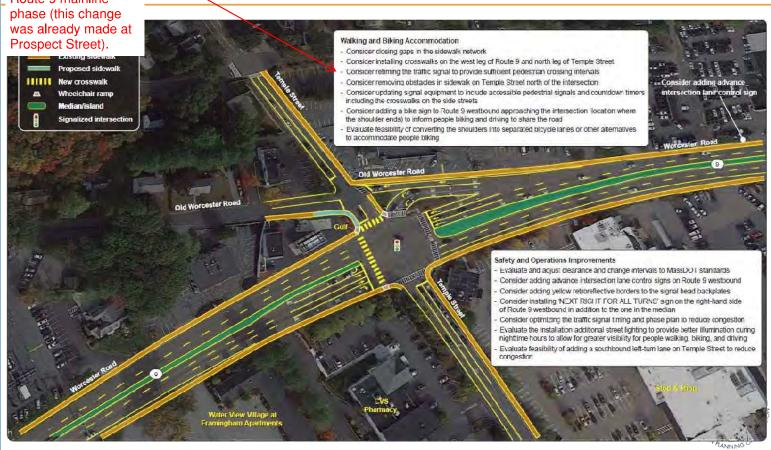
Another idea to

- 1. Introductions
- 2. Existing conditions
- Suggested improvements
- 4. Feedback and other matters

Technical difficulties? Call Róisín Foley at 857.702.3704 or email rfoley@ctps.org.

consider is moving the order of the pedestrian phase to not have it immediately after the Route 9 mainline

Route 9 mainline




AGENDA

- Introductions
- 2. Existing conditions
- Suggested improvements
- 4. Feedback and other matters

Technical difficulties? Call Róisín Foley at 857.702.3704 or email rfoley@ctps.org.

Route 9 at Edgell Road/Main Street



AGENDA

- Introductions
- 2. Existing conditions
- Suggested improvements
- 4. Feedback and other matters

Note that emergency pre-emption is typically owned and maintained by the municipality (through an agreement with DOT). Unless part of a MassDOT project, it is typically installed through our access permit process.

Technical difficulties? Call Róisín Foley at 857.702.3704 or email rfoley@ctps.org.

Route 9 at Prospect Street

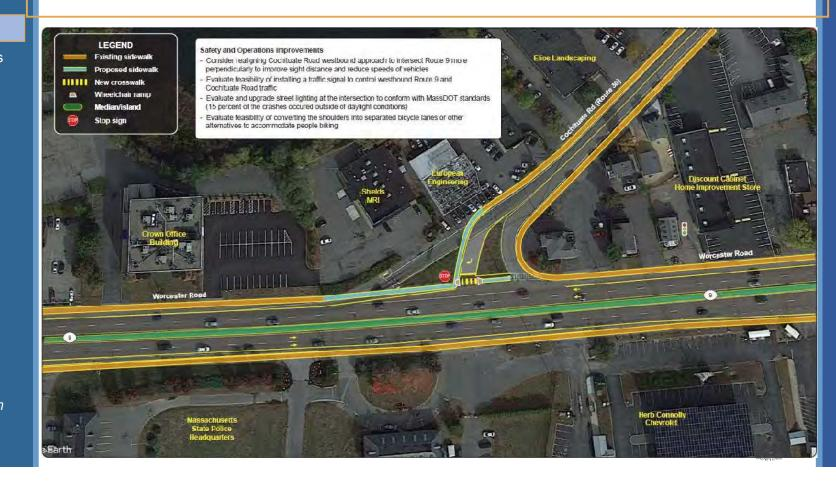


AGENDA

- 1. Introductions
- 2. Existing conditions
- Suggested improvements
- 4. Feedback and other matters

Technical difficulties? Call Róisín Foley at 857.702.3704 or email rfoley@ctps.org.

Route 9 at Cochituate Road



AGENDA

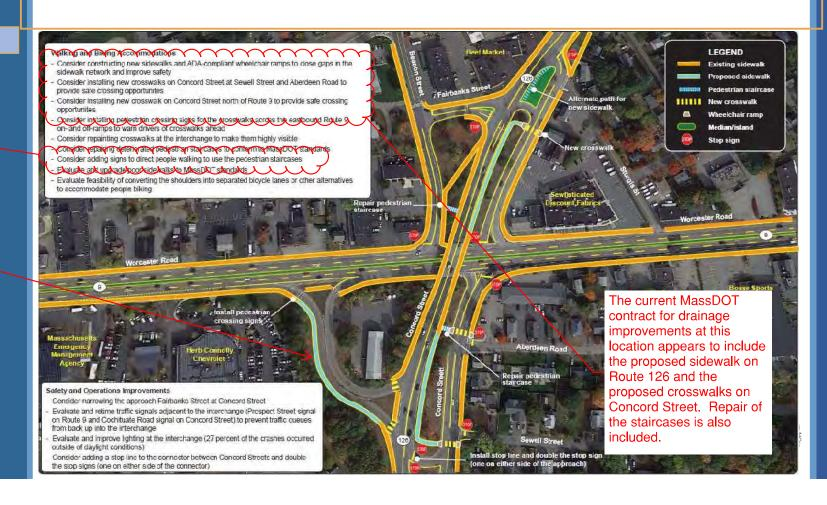
- Introductions
- 2. Existing conditions
- Suggested improvements
- 4. Feedback and other matters

Please provide more information on what is recommended. Signage may be difficult given that all users cannot use the staircase.

This section of proposed sidewalk is not included in the drainage improvement contract.

Technical difficulties? Call Róisín Foley at 857.702.3704 or email rfoley@ctps.org.

Route 9 at Route 126 (Concord Street)



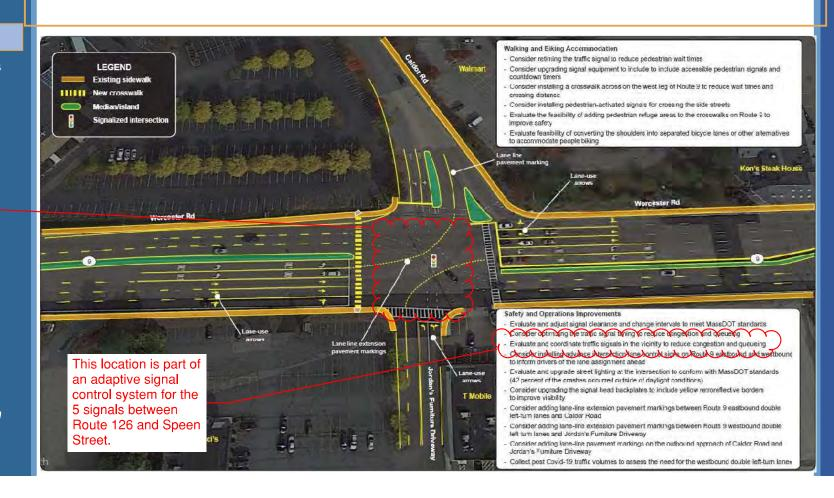
AGENDA

- Introductions
- 2. Existing conditions
- Suggested improvements
- 4. Feedback and other matters

One safety issue at this location (and the other signals in front of Shoppers World and Natick Mall) is that the side street phases operate concurrently, and no through movements were considered (the lane use markings typically do not include a through arrow). However, the through movement is not physically prohibited.

Technical difficulties? Call Róisín Foley at 857.702.3704 or email rfoley@ctps.org.

Route 9 at Caldor Road



AGENDA

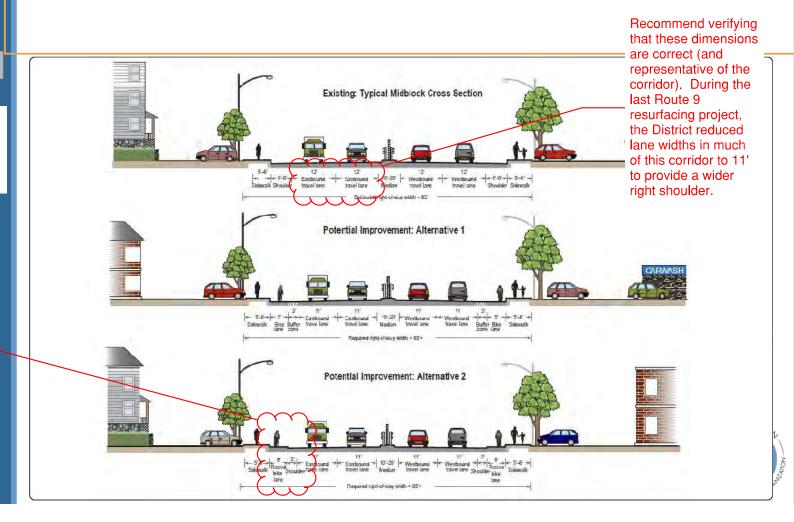
- 1. Introductions
- 2. Existing conditions
- Suggested improvements

4. Feedback and other matters

The discussion of improvements for bicyclists should include how the intersections (where the shoulders generally narrow today) and ramp conflict areas would be addressed.

Narrowing the roadway shoulder to 2 feet is concerning on a roadway like Route 9. It leaves our Maintenance forces with little space to perform routine work during the day (as any stopping on the roadway would require closing a lane).

Technical difficulties? Call Róisín Foley at 857.702.3704 or email rfoley@ctps.org.



AGENDA

- 1. Introductions
- 2. Existing conditions
- 3. Suggested improvements
- Feedback and other matters

Questions and Comments

Thank You!

Technical difficulties? Call Róisín Foley at 857.702.3704 or email rfoley@ctps.org.



Part 2: Selection of Study Locations



BOSTON REGION METROPOLITAN PLANNING ORGANIZATION

Stephanie Pollack, MassDOT Secretary and CEO and MPO Chair Tegin L. Teich, Executive Director, MPO Staff

TECHNICAL MEMORANDUM

DATE: December 17, 2020

TO: Boston Region Metropolitan Planning Organization

FROM: Seth Asante, MPO Staff

RE: Selection of FFY 2021 LRTP Priority Corridor Study Location

1 BACKGROUND

During the development of the Boston Region Metropolitan Planning Organization's (MPO) Long-Range Transportation Plan (LRTP), *Destination 2040*, the MPO staff identified the existing needs for all transportation modes in the region. The results were compiled in the LRTP Needs Assessment, which is used to guide the MPO's decision-making process for selecting transportation projects to fund in future Transportation Improvement Programs (TIP). The MPO goals that guided the development of the LRTP Needs Assessment include the following:

- Safety—make all modes safe
- Preservation—maintain and modernize the system
- Capacity Management and Mobility—use existing facility capacity more efficiently and increase healthy transportation capacity
- Clean Air/Clean Communities—create an environmentally friendly transportation system
- Transportation Equity—provide comparable transportation access and service quality among communities, regardless of income level or minority population
- Economic Vitality—ensure our transportation network serves as a strong foundation for economic vitality

Based on previous and ongoing transportation-planning work—including the MPO's Congestion Management Process (CMP) and planning studies—MPO staff identified several priority arterial roadway segments that require

Civil Rights, nondiscrimination, and accessibility information is on the last page.

¹ Destination 2040: The New Long-Range Transportation Plan of the Boston Region Metropolitan Planning Organization was adopted by the Boston Region MPO in August 2019.

maintenance, modernization, and safety and mobility improvements. These locations are documented in the LRTP Needs Assessment.

To address problems on some of these arterial segments, the *Addressing Priority Corridors from the Long-Range Transportation Plan Needs Assessment* study was included in the federal fiscal year (FFY) 2021 Unified Planning Work Program (UPWP).² This memorandum presents the results of the selection process and a recommendation for a location to study to the MPO board for discussion.

By focusing on arterial segments, planners can evaluate multimodal transportation needs comprehensively (with the goal of creating Complete Streets). A holistic approach to analyzing problems and forming recommendations ensures that the needs of all transportation users are considered. Ultimately, this approach will result in roadways where it is safe to cross the street and walk or bicycle to shops, schools, train stations, and recreational facilities, and where buses can run on time. Typically, the recommended improvements are within a roadway's right-of-way and the interests and support of stakeholders are also considered.

2 SELECTION PROCEDURE

The process for selecting study locations consisted of three steps:

- 1. MPO staff gathered and assembled data about the arterial segments from the LRTP Needs Assessment and used the data to identify and prioritize the segments in need of improvements.
- 2. Staff examined the arterial segments more closely by applying specific criteria.
- 3. Staff scored each arterial segment and assigned a priority of *low*, *medium*, or *high* to each segment.

Details about each step in the process are provided below.

2.1 Gathering Data and Identifying Potential Arterial Segments

MPO staff identified 43 arterial segments in 33 municipalities in the Boston region based on the following data sources:

 The Massachusetts Department of Transportation (MassDOT) Road Inventory File and 2013–17 crash database were used to assemble the following information for each arterial segment: roadway jurisdiction,

² The FFY 2021 UPWP was endorsed by the Boston Region MPO on June 16, 2020.

- National Highway System status, average daily traffic (ADT), high-crash locations, and crash rates.
- The MPO's CMP data on arterial congestion were used to determine average travel speeds, travel-time index (travel time in the peak period divided by travel time during free-flow conditions), and speed index (average travel speed divided by the speed limit) on each arterial segment.
- The MPO's data on gaps in the bike network and data on the location of MassDOT's bike facilities were used to identify bicyclists' needs, including locations where connectivity between bicycle facilities and bicyclists' accommodations could be improved.
- Data on Massachusetts Bay Transportation Authority (MBTA) bus service performance and passenger loads were used to determine the percentage of bus trips that do not adhere to the schedule (in other words, that provide late service) or do not adhere to passenger load standards (resulting in crowding).
- Data on MBTA bus routes, subway lines, and commuter rail lines were used to identify which arterial segments serve MBTA buses or stations.
- Data on the MPO's transportation equity analysis zones were used to identify areas of concern as relates to transportation equity.
- Data selected from MassDOT's project-information database, the MPO's FFY 2021–25 TIP project database, MPO planning studies and other studies, and municipal websites were used to obtain data on projects, studies, and TIP projects that are planned or programmed for each arterial segment.

Table 1 (attached) presents the data and information gathered about each of the arterial segments:

- Municipality
- Metropolitan Area Planning Council (MAPC) subregion
- Jurisdiction
- MassDOT district office
- Number of top-200 high-crash locations
- Number of crash clusters that are eligible for Highway Safety Improvement Program (HSIP) funding
- Travel-time index
- Transit service performance

- Proximity to a transportation equity analysis zone (within one-half mile distance)
- Relevant studies or projects within or near the segment

Table 1 also includes the score and priority rating that were determined by applying the selection criteria. The processes for scoring and assigning priority ratings to segments are described below.

2.2 Selection Criteria

MPO staff examined the arterial segments more closely by applying the following six criteria and assigning points based on the number of criteria that apply to each location.

- 1. Safety Conditions, 0–4 points (each of the four criteria is worth one point)
 - Location has a higher-than-average crash rate for its functional class
 - Location contains an HSIP-eligible crash cluster
 - Location is identified in the Massachusetts Top High-Crash Locations Report
 - Location has a significant number of pedestrian and bicycle crashes per year (two or more per mile) or contains one or more HSIP-eligible bike-pedestrian crash cluster
- 2. Congested Conditions, 0–2 points (each of the two criteria is worth one point)
 - Travel-time index is at least 1.3
 - Travel-time index is at least 2.0
- 3. Multimodal Significance, 0–3 points (each of the three criteria is worth one point)
 - Location currently supports transit, bicycle, or pedestrian activities
 - Location needs to have improved transit, bicycle, or pedestrian facilities
 - Location has a high volume of truck traffic serving regional commerce
- 4. Regional Significance, 0–4 points (each of the four criteria is worth one point)
 - Location is in the National Highway System
 - Location carries a significant portion of regional traffic (ADT is greater than 20,000)
 - Location lies within 0.5 miles of a transportation equity analysis zone
 - Location is essential for the region's economic, cultural, or recreational development

- 5. Regional Equity, 0–2 points (each of the two criteria is worth one point)
 - Location is in an MAPC subregion for which there has not been a Priority Corridors study
 - Location is in an MAPC subregion for which there has not been a Priority Corridors study in the previous three years
- 6. Implementation Potential, 0–3 points (each of the three criteria is worth one point)
 - Location is proposed or endorsed for study by the agency that administers the roadway
 - Location is proposed or endorsed by its MAPC subregional group and is a priority for that subregional group
 - Other stakeholders strongly support improvements for the location

2.3 Rating Potential Roadways

MPO staff rated arterial segments with a total score of 11 or fewer points as *low* priority; those with a score of 12 to 13 points as *medium* priority; and those with a total score of 14 or more points as *high* priority. Staff gave 6 arterial segments a high-priority rating based on safety and operational needs, multimodal and regional significance, regional equity, and support for improvements from agencies and municipalities. Staff then examined high-priority segments more closely and excluded arterials for which there were projects meeting any of the following criteria from further consideration for this cycle of the Priority Corridors study: recently completed, in construction, in design, under study, or programmed in the TIP with the 25 percent design completed.

Staff also evaluated the pedestrian accommodation and safety improvement needs for the segment with the highest score by applying the MPO's Pedestrian Report Card Assessment and Bicycle Level-of-Service Metric (Bicycle Report Card).³ These locations highly qualify based on pedestrian and bicycle accommodation or safety improvement requirements. Appendix A contains detailed results of the assessments for Route 9 in Framingham and Natick, the arterial segment with the highest score. Based on this evaluation, staff recommends studying the segment on Route 9 in Framingham and Natick. Figure 1 shows the study area with seven HSIP intersection crash clusters.

³ Ryan Hicks and Casey-Marie Claude, Boston Region Metropolitan Planning Organization, Pedestrian Level-of-Service Memorandum, January 19, 2017; Casey-Marie Claude, Boston Region Metropolitan Planning Organization, Development of a Scoring System for Bicycle Travel in the Boston Region, November 8, 2018.

3 ARTERIAL SEGMENT SELECTED FOR STUDY: ROUTE 9 IN FRAMINGHAM AND NATICK

The arterial segment on Route 9 in Framingham and Natick received a total score of 16, based on the selection criteria (safety, congestion, multimodal and regional significance, regional equity, and implementation potential). Route 9 runs east and west through Framingham and Natick and it serves residential, commercial, industrial, educational, and recreational areas. Within the selected corridor, there are several transportation equity zones that exceed the threshold of the MPO, including low-income households, minority, low English proficiency, and carless households.

Being a principal arterial, Route 9 carries local and commuter traffic to and from Boston and connects major north-south road Routes 27, 30, and 126, Main Street/Edgell Road, Speen Street, and Oak Street. Staff's evaluation indicates that there are safety and mobility problems in the segment. Seven locations along the segment contain HSIP-eligible crash clusters, two of which are in the top 200 of intersection crash clusters in Massachusetts. Also, accommodation for bicyclists is poor and better bicycle connections are needed in the corridor. Pedestrian accommodations need improvement as there are gaps in the sidewalk network.

MassDOT Highway District 3 has been fielding inquiries about improving the safety of pedestrian and bicycles along the corridor, pedestrian signal equipment, and phasing/timing changes. District 3, City of Framingham, and Town of Natick are looking for solutions to the problems (see Appendix B). MPO staff would focus on segments where safety and people who bike or walk would benefit the most. MPO staff would work with stakeholders to identify the problems and develop solutions that could be incorporated into MassDOT project number 609402. The recommended arterial segment meets the selection criteria of this study, especially by supporting the transportation improvement priorities of the MPO's LRTP.

4 NEXT STEPS

After the MPO board discusses this recommendation, staff will meet with officials from the City of Framingham, Town of Natick, and MassDOT and other stakeholders to discuss the study specifics, conduct field visits, collect data, identify needs, and develop solutions.

SA/sa

Table 1 Figure 1 Appendix A—Route 9 pedestrian and bicycle levels of service Appendix B—Letter of support

The Boston Region Metropolitan Planning Organization (MPO) operates its programs, services, and activities in compliance with federal nondiscrimination laws including Title VI of the Civil Rights Act of 1964 (Title VI), the Civil Rights Restoration Act of 1987, and related statutes and regulations. Title VI prohibits discrimination in federally assisted programs and requires that no person in the United States of America shall, on the grounds of race, color, or national origin (including limited English proficiency), be excluded from participation in, denied the benefits of, or be otherwise subjected to discrimination under any program or activity that receives federal assistance. Related federal nondiscrimination laws administered by the Federal Highway Administration, Federal Transit Administration, or both, prohibit discrimination on the basis of age, sex, and disability. The Boston Region MPO considers these protected populations in its Title VI Programs, consistent with federal interpretation and administration. In addition, the Boston Region MPO provides meaningful access to its programs, services, and activities to individuals with limited English proficiency, in compliance with U.S. Department of Transportation policy and guidance on federal Executive Order 13166.

The Boston Region MPO also complies with the Massachusetts Public Accommodation Law, M.G.L. c 272 sections 92a, 98, 98a, which prohibits making any distinction, discrimination, or restriction in admission to, or treatment in a place of public accommodation based on race, color, religious creed, national origin, sex, sexual orientation, disability, or ancestry. Likewise, the Boston Region MPO complies with the Governor's Executive Order 526, section 4, which requires that all programs, activities, and services provided, performed, licensed, chartered, funded, regulated, or contracted for by the state shall be conducted without unlawful discrimination based on race, color, age, gender, ethnicity, sexual orientation, gender identity or expression, religion, creed, ancestry, national origin, disability, veteran's status (including Vietnam-era veterans), or background.

A complaint form and additional information can be obtained by contacting the MPO or at http://www.bostonmpo.org/mpo non discrimination. To request this information in a different language or in an accessible format, please contact

Title VI Specialist
Boston Region MPO
10 Park Plaza, Suite 2150
Boston, MA 02116
civilrights@ctps.org
857.702.3700 (voice)
617.570.9193 (TTY)

TABLE 1
Arterial Segments Considered for Study: Priority Corridors for Long-Range Transportation Plan Needs Assessment Study

Arterial Segment	Community	MAPC Subregion	MassDOT District	Jurisdiction	National Highway System	Functional Class*	Number of Top- 200 High-Crash Locations 2015–17			Transit Service	Crowded or Late Bus	In or Near Transportation Equity Priority Area	Study, Project, or TIP Project	Safety Conditions***	Congested	Multimodal Significance***	Regional Significance***	Regional Equity***	Implementation Potential***	Score	Priority Rating	Summary of Comments
Route 9	Framingham and Natick		3	MassDOT	Yes	2	2	7	3.47	MWRTA Routes 1, 2 3, 7, and 9		Yes	MassDOT Project #609402, Framingham-Natick resurfacing and related work on Route 9; programmed FFY 2025. MassDOT Project #607732, Framingham-Natick Cochituate Rail Trail, the project involves construction of 2.4 miles of rail trail and includes a grade separated crossing at Routes 9 and 30; in construction. MassDOT Project #608006, Framingham Pedestrian Hybrid Beacon Installation at Route 9 and Maynard Road and the Framingham Fire Station; in design. MassDOT Project #608281, Installation of adaptive traffic control signal equipment, vehicle detection, and communication equipment at 5 traffic signals in Framingham and Natick on Route 9, in construction. MassDOT Project #608236, Drainage improvements on Route 9 at Route 126 interchange and salt shed relocation (Phase 1); in design.		2	3	4	1	3	16	High	This arterial segment was selected because staff's evaluation indicates that there are safety and mobility problems in the segment. Eight locations along the segment contain HSIP-eligible crash clusters, two of which are in the top 200 of intersection crash clusters in Massachusetts. Also, accommodation for people who bicycle is poor and better bicycle connections are needed in the corridor. Accommodations for people who walk need improvement as there are gaps in the sidewalk network. MassDOT Highway District 3 has been fielding inquiries about improving the safety of people who bicycle or walk along the corridor and better signal equipment and phasing/timing changes. Within the selected corridor, there are several transportation equity zones that exceed threshold of the MPO. Recommendations from the study could be incorporated into MassDOT project number 609402.
Route 37	Braintree	ssc	6	MassDOT	Yes	2	1	2	2.73	MBTA bus Routes 230 and 236 and travel on or across the segment.	Yes	Yes	MassDOT Project #608651, Adaptive traffic signal control on Route 37 (Granite Street). Installation of adaptive traffic control signal equipment, vehicle detection, communication equipment, and managing software at seven traffic signals on Route 37; in construction. MassDOT Project #607684, Bridge replacement, B-21-017, Washington Street (Route 37) over MBTA/CSX railroad; preliminary design.	3	2	2	4	2	2	15	High	The arterial segment has a 5- to 6-foot shoulder on either side of the roadway for most of the corridor. There are sidewalks on either side of the roadway throughout the corridor. In addition, MassDOT is installing adaptive traffic control signal equipment, vehicle detection, communication equipment, and managing software at seven traffic signals on Route 37, a project that is under construction.
Route 16	Medford	ICC	4	MassDOT	Yes	2, 3	1	7	3.04	MBTA bus Routes 90, 97, 99, 100, 106, 108, 110, 112, and 134 MBTA rapid transit on the Orange Line at Wellington and on the Red Line at Porter Square; MBTA commuter rail at West Medford and Porter Square		Yes	MassDOT Project #604660, Everett-Medford-Bridge Replacements, Revere Beach Parkway (Route 16), E-12-004=M- 12-018 over the Malden River (Woods Memorial Bridge) and M-12- 017 over MBTA and Rivers Edge Drive—The purpose of this project is to replace the existing non-operating draw bridge with a new fixed bridge. The project is under construction. MassDOT Project #605531, Structure maintenance, E-12-004=M- 12-018, Revere Beach Parkway (Route 16) over the Malden River (Woods Memorial Draw Bridge); in construction.	4	2	3	4	0	2	15	High	In FFY 2019, MPO staff studied Route 16 in Chelsea and Everett and suggested improvements to address safety, congestion, multimodal transportation, and pedestrian and bicycle accommodations. The section of Route 16 in Medford has five HSIP intersection clusters, including two pedestrian clusters. The roadway experiences congestion and high truck volumes. It also carries vehicular, pedestrian, and bicycle traffic to Wellington Station. Studying this segment in Medford will provide MassDOT with improvement concepts to comprehensively address safety, capacity management and mobility, and pedestrian and bicycle accommodations in the corridor.
Route 3A	Burlington	NSPC	4	MassDOT	Yes	3	0	2	1.67	MBTA bus Routes 350, 351, and 354 travel on or across the segment.	Yes	Yes	MassDOT Project #608068, will install an adaptive traffic control signal system on Cambridge Street, Middlessex Turnpike, and Burlington Mall Road. The project includes the installation of compatible traffic signal control equipment, video detection, communication devices and software to integrate 11 MassDOT and 16 Town-owned traffic signal locations into one adaptive signal system. The project is in construction.	3	1	3	4	2	1	14	High	On this segment, there are no accommodations for bicycles, gaps in sidewalk network, and travel lanes that are very wide (drivers form two lanes in each direction). Land use is mixed along the corridor. There are three MBTA bus routes operating in the corridor. Pedestrian and bicycle crashes have occurred in the corridor. The installation of an adaptive traffic control signal system is underway on Cambridge Street, Middlessex Turmpike, and Burlington Mall Road to integrate 11 MassDOT and 16 Town-owned traffic signal locations into one adaptive signal system.
Route 18	Weymouth	SSC	6	MassDOT	Yes	3	3	8	2.55	MBTA bus Route 225 MBTA commuter rail at South Weymouth	Voc	Yes	MassDOT Project #601630, Reconstruction and widening on Route 18 (Main Street) from Highland Place to Route 139 (4.0 miles) includes replacing W-32-013, Route 18 over the Old Colony Railroad (MBTA); in construction.	4	2	2	4	2	0	14	High	This arterial segment was not selected because a MassDOT project, currently in construction, would address problems in the entire segment and no study is needed at this time.
Routes 38/129	Wilmington	NSPC	4	MassDOT an Wilmington	d Yes	3	0	4	3.31	MBTA commuter rail at Wilmington, North Wilmington, Anderson/Woburn, and Reading		Yes	MassDOT Project #608051, Reconstruct Route 38 from Route 62 to the Woburn city line, add bike lanes, sidewalks, and turn lanes, and upgrade signals; programmed FFY 2024. MassDOT Project #609253, Intersection improvements at Lowell Street (Route 129) and Woburn Street; programmed FFY 2024. MassDOT Project #601732, Rehabilitation, Route 129 (Lowell Street) from Route 38 (Main Street) to Woburn Street; completed in 2009.	3	2	2	4	2	1	14	High	Several sections of the arterial have projects that are currently in design. These MassDOT projects would address problems in the corridor.
Route 2A/3	Arlington	ICC	4	Arlington	Yes	3	0	2	2.39	MBTA bus Routes 67, 77, 79, 80, 87, and 350 travel on or across the segment.	Yes	Yes	None	3	2	3	4	0	1	13	Medium	None
Route 203	Boston	ICC	6	MassDOT	Yes	3	5	13	2.94	MBTA bus Routes 14, 26, 201, 202, 215, and 217 travel on or across the segment.	Yes	Yes	MassDOT Project #606318, Intersection improvements at Gallivan Boulevard (Route 203) and Morton Street; in construction. MassDOT Project #6068755, Intersection improvements Morton Street (Route 203) at Blue Hill Ave, at Courtland Road/Havelock Street, and at Havard Street; programmed in the FFY 2019 TIP; in design. MassDOT Project #606896, Reconstruction on (Route 203) Gallivan Boulevard, from Neponset Circle to east of Morton Street intersection; in preliminary design. MassDOT Project #606897, Improvements on (Route 203) Morton Street, from west of Gallivan Boulevard to Shea Circle; in preliminary design.	4	2	2	4	0	1	13	Medium	The FFY 2012 Priority Corridors for LRTP Needs Assessment Study and several MassDOT projects in the corridor will address issues.
Route 2A	Cambridge	ICC	6	Cambridge and DCR	Yes	3	1	5	2.05	MBTA bus Routes 67, 77, 79, 80, 87, and 350 travel on or across the segment.	Yes	Yes	None	4	2	2	4	0	1	13	Medium	None

Arterial Segm	ent Community	MAPC y Subregion	MassDOT District	Jurisdictio	Nationa Highwa on System	y Functiona	Number of Top 200 High-Crash Locations 2015–17		Travel Time Index			In or Near Transportation Equity Priority Area	Study, Project, or TIP Project	Safety Conditions***	Congested Conditions***	Multimodal Significance***	Regional Significance***	Regional Equity***	Implementation Potential***	Score	Priority Rating	Summary of Comments
Route 135	Framinghan	m MWRC	3	Framingha	am Yes	3	1	2	1.63	MBTA commuter rail at Framingham. MWRTA Routes 4, 5, 6, and 11	No data	Yes	MassDOT Project #606109, Intersection improvements at Route 126/135/MBTA and CSX railroad.	4	1	2	4	1	1	13	Medium	MassDOT Project #606109: Intersection improvements at Route 126/135/MBTA and CSX railroad. Roadway has received improvements to address congestion and make it multimodal (accommodation for pedestrians and bicycles).
Route 107	Lynn	ICC	4	MassDOT Lynn	and Yes	3	4	11	1.87	MBTA bus Routes 424,426, 435, 436, 441, 442, 450, 455, 456, 459, 429, and 435 MBTA commuter rail at River Works, Lynn/Central Square, and Swampscott Ferry service	Yes	Yes	MassDOT Project #808817, Resurfacing of Route 107 and related improvements; programmed FFY 2021. MassDOT Project #808927, Reconstruction of Route 107 in Lynn and Salem; in preliminary design. MassDOT project #609246, Rehabilitation of Western Avenue (Route 107); in preliminary design. MassDOT Project #604952, Bridge Replacement, Route 107 over the Saugus River; programmed 2019. MassDOT Project #26710, Bridge Replacement, Route 107 over the Saugus River (Fox Hill Bridge); completed spring 2013.	4	1	3	4	0	1	13	Medium	This arterial segment was not selected for study because a Route 107 Corridor Study in Lynn and Salem has been completed by MassDOT recently and the proposed improvements would be addressed under project #608927, which is in design.
Route 16	Milford	SWAP	3	MassDOT Milford	and Yes	3	0	4	3.58	MWRTA Route 14	No data	Yes	MassDOT Project #607428, Resurfacing and intersection improvements on Route 16 (Main Street), from Water Street west to approximately 120 feet west of the Milford/Hopedale town line and the intersection of Route 140; programmed FFY 2019. MassDOT Project #606142, Signal and intersection improvements on Route 16 (Main Street and East Main Street) at six locations; completed in 2013.	3	2	2	4	1	1	13	Medium	This corridor is not recommended for study. The corridor received improvements in 2013 based on a CTPS study and currently a MassDOT resurfacing and intersection improvement project has been programmed for FFY 2019.
Route 3A	Quincy	ICC	6	MassDOT DCR, and Quincy		3	1	8	2.76	MBTA bus Routes 210, 211, 212, 214, 216, 217, 220, 221, 222, 225, 230, 236, 238, and 245 MBTA Red Line rapid transit at Quincy Center MBTA commuter rail at Quincy Center	Yes	Yes	MassDOT Project #608569, Intersection improvements at Route 3A (Southern Artery) and Broad Street; programmed FFY 2022 TIP. MassDOT Project #605729, Intersection and signal improvements at Hancock Street and East/West Squantum streets; completed in 2015. An FFY 2012 CTPS safety and operations study addressed problems at the Route 3A and Coddington Street intersection.		2	2	4	0	1	13	Medium	Route 3A (Hancock Street and Southern Artery) has received several improvement projects and was the focus of a CTPS study. The location was suggested in the 2017 MPO outreach program.
Route 28	Randolph	TRIC	6	MassDOT Randolph	and Yes	3	3	8	2.00	MBTA bus Routes 240 and 238 MBTA commuter rail at Holbrook/Randolph BAT Route 12	Yes	Yes	MassDOT Project #609399, Resurfacing and related work on Route 28; in preliminary design. Arterial Coordination Study, CTPS study (2010).	4	2	2	4	0	1	13		The location has received several MassDOT projects and CTPS studies and it is not recommended for study.
Route 114	Salem	NSTF	4	MassDOT Salem	and Yes	2, 3	0	3	2.06	MBTA bus Routes 450, 451, 455, 456, and 465 MBTA commuter rail at Salem and Beverly; Ferry service	Yes	Yes	MassDOT Project #608521, Bridge Maintenance, North Street (Route 114) over Bridge Street (Route 107) and MBTA, in construction. MassDOT Project #605332, Bridge Replacement (Route 114) North Street over North River; in design stage.	3	2	2	4	1	1	13	Medium	This roadway has Complete Streets improvements, including sidewalks and bicycle lanes on either side of the roadway. The section that requires improvements to improve safety, capacity management and mobility, and accommodate bicycles is between Bridge Street (Route 107) and Route 128.
Route 16	Wellesley	MWRC	6	MassDOT Wellesley	and Yes	3	0	0	2.57	MBTA commuter rail at Wellesley Square, Wellesley Hills, Wellesley Farms and Waltham	N/A	Yes	MassDOT Project #94762, Bridge Rehabilitation, Br# W-13-014 Route 16 (Washington Street) over Route 9 including relocation of retaining wall.	3	2	2	4	1	1	13	Medium	The location was suggested in 2014 LRTP outreach through verbal comments at a 495/MetroWest Partnership meeting.
Route 20	Weston	MWRC	6	MassDOT	Yes	3	0	2	3.06	MBTA bus Route 70 MBTA commuter rail at Waltham and Kendal Green	Yes	Yes	Intersection improvements on Boston Post Road (Route 20) at Wellesley Street; in design stage.	3	2	2	4	1	1	13	Medium	A congestion study was suggested through UPWP and LRTP outreach in 2012, 2013, and 2014 by MAGIC; a formal letter was submitted and verbal comments were made at an MWRC subregion meeting. A suggestion to study this location was resubmitted in a comment on the Draft FFY 2014 UPWP and during the 2017 MPO outreach program.
Route 3A	Weymouth	ssc	6	MassDOT	Yes	3	0	1	1.74	30 MBTA bus stops MBTA bus Routes 220, 221, and 222 MBTA commuter rail at Quincy Center, Weymouth Landing/East Braintree, and West Hingham Ferry service	Yes	Yes	MassDOT Project #608231, Reconstruction of Route 3A including pedestrian and traffic signal improvements; in design. MassDOT Project #604382, Route 3A (Washington Street) Bridge; in construction. MassDOT Project #608483, Work consists of resurfacing on Route 3A; in preliminary design.		2	2	4	2	1	13	Medium	A road safety audit was completed for Route 3A in Weymouth in September 2016. The audit identified the problems and needs on the roadway, and suggested short, medium-, and long-term improvements. MassDOT Project #608321, in design, will address problems and needs identified in the corridor.
Route 60	Arlington	ICC	4	Arlington	Yes	3	0	1	3.92	MBTA bus Routes 67, 77, 79, 80, 88, and 350 travel on or across the segment	Yes	Yes	CTPS and MAPC Community Transportation Technical Assistance Program evaluated the high-crash location at the intersection at Massachusetts Avenue in March 2010. MassDOT Project #606885 reconstructed the intersection of Route 3 and Route 60; the project was completed in 2017.	3	2	3	3	0	1	12	Medium	None

Arterial Segm	ent Community	MAPC y Subregion	MassDOT District	Jurisdiction	National Highway System	Functional Class*	Number of Top- 200 High-Crash Locations 2015–17			Transit Service		In or Near Transportation Equity Priority Area	Study, Project, or TIP Project	Safety Conditions***	Congested Conditions***	Multimodal Significance***	Regional Significance***	Regional Equity***	Implementation Potential***	Score	Priority Rating	Summary of Comments
Route 2/3/3A/1	6 Cambridge	ICC	6	DCR	Yes	2	3	5	4.80	MBTA bus Routes 75, 71, 72, 73, 74, and 78 MBTA Red Line rapi transit MBTA commuter rai at Porter Square		Yes	DCR announced that the agency will conduct a traffic study of several intersections along Mount Auburn Street and Fresh Pond Parkway, in partnership with the City of Cambridge and the MBTA The study will focus on safety measures, bus prioritization, and accessibility. MassDOT Project #608806, Multiuse Path Contruction (Phase II), will create a multiuse greenway on the former B&M railroad right-of-way extending from Concord Avenue in Cambridge through the Fresh Pond Reservation, under Huron Avenue and Mount Auburn Street and into Watertown; this project is in construction. MassDOT Project #609290, Intersection improvements at Fresh Pond Parkway/Gerrys Landing Road, from Brattle Road to Memorial Drive.	3	2	2	4	0	1	12	Medium	The Fresh Pond Residents Alliance identified Fresh Pond Parkway and Alewife Brook Parkway as locations in need of transportation improvements. Concerns include pedestrian safety, particularly for young students who walk to Shady Hill School, because of high traffic volumes, environmental issues, and lack of livability.
Route 16	Chelsea and Everett	^d ICC	4	MassDOT	Yes	2	7	8	1.99	MBTA bus Routes 97, 99, 106, 110, 112, 104, 105, and 109 MBTA Orange Line rapid transit at Wellington and MBTA commuter rai at Chelsea		Yes	FFY 2019 Priority Corridor for LRTP Needs Assessment Study (Chelsea and Everett)	3	1	3	4	0	1	12	Medium	FFY 2019 Priority Corridors for LRTP Needs Assessment Study (Concord and Lincoln)
Route 2	Concord	MAGIC	4	MassDOT	Yes	2	0	2	5.93	MBTA commuter rai at West Concord, Concord, and Lincol	N/A		MassDOT Project #602984, Crosby's Corner (Route 2 at Route 2A) Improvements; in construction. MassDOT Project #608015, Reconstruction and widening on Route 2, from Sandy Pond Road to Bridge over MBTA/B&M railroad. MassDOT Project #602091, Concord Rotary; in preliminary design MassDOT Project #604069, Bridge Replacement over Sudbury River; in preliminary design. MassDOT Project #606223: Bruce Freeman Rail Trail Construction (Phase II-B) in Acton and Concord, will connect the trail across Route 2; programmed in the FFY 2019 TIP; in design.		2	2	4	1	1	12	Medium	FFY 2013 Priority Corridors for LRTP Needs Assessment Study (Concord and Lincoln) Route 2 was suggested during MPO outreach as a route experiencing congestion that affects MAGIC communities as well as Cambridge. There are many projects and studies conducted for this corridor, including the Route 2 (Crosby's Corner) improvements and Concord Rotary upgrade and improvements.
Route 99	Everett	ICC	4	Everett	Yes	3	0	1	2.23	MBTA bus Routes 97, 99, 104, 105, 106, 109, 110, and 112 travel on or across the segment	res	Yes	MassDOT Project #602383 reconstructed Route 99 with a traffic signal upgrade, from Second Street to the Malden city line; completed in 2008. MassDOT Project #602382 reconstructed Route 99 from Sweetse Circle to the Alford Street Bridge in 2013; completed spring 2013.	2 r	2	3	4	0	1	12	Medium	This roadway is not recommended for study because MassDOT completely reconstructed Route 99 with signal improvements from Alford Street Bridge to the Malden city line. Route 99 (Lower Broadway) has also received improvements, including pedestrian and bicycle accommodation, as a result of the Encore Boston Harbor mitigation improvements.
Route 3A	Hingham	ssc	5	MassDOT	Yes	3	0	2	1.69	MBTA commuter rai at Cohasset, Nantasket Junction, West Hingham, and East Weymouth Ferry service MBTA bus Routes 220 and 221			MassDOT Project #605168, Improvements on Route 3A from Otis Street/Cole Road including Summer Street and rotary; Rockland Street to George Washington Boulevard; in preliminary design. MassDOT Project #603137, Intersection Improvements on Route 3A at Kirby Street. There has been local interest in installing a traffic signal at this intersection; in preliminary design.	2	1	2	4	2	1	12	Medium	In FFY 2015, a subregional priority roadway study was conducted for Route 3A in Hingham and Hull. The location received strong support from the Towns of Hingham and Hull, as well as the South Shore Coalition and the MassDOT Highway Division District 5 Office.
Route 16	Holliston	MWRC	3	MassDOT an Holliston	nd Yes	3	0	2	1.76	MWRTA Routes 6 and 14	No data	Voc	2011 CTPS study, Route 126 Corridor: Transportation Improvement Study. 2008 CTPS study, Washington Street (Route 16/126) at Hollis Street.	2	1	2	4	1	2	12		This location has MassDOT projects and CTPS studies, which have not been implemented. The 495/MetroWest Partnership expressed interest in a Route 16 study. The section that experiences the most crashes is the town center portion (under Holliston jurisdiction). A road safety audit
Route 28	Milton	ICC and TRIC	6	MassDOT ar Milton	nd Yes	3	1	4	2.48	MBTA bus Routes 240, 245, 24, 28, 29 30, and 31 MBTA Red Line rapi transit at Mattapan/Ashmont Station, BAT Route 12	id Yes	Voo	MassDOT Project #607342, Intersection and Signal Improvements at Route 28 (Randolph Avenue) and Chickatawbut Road; programmed FFY 2022. MassDOT Project #609396, Resurfacing and related work on Route 28; programmed FFY 2024. MassDOT Project # 106901, Reconstruction on Route 28 (Randolph Avenue) from Reedsdale Road to Quincy town line; completed in 2008.	4	2	3	3	0	0	12	Medium	This arterial segment was studied in FFY 2020. There are four HSIP intersection clusters in the segment. There is no accommodation for bicycles in the segment, which presents a significant connectivity problem because several of the side streets have bicycle lanes. There are peak period traffic congestion problems that create safety, operations, and mobility issues for the residents. The Town of Milton and MassDOT have expressed their support and will participate in the study. In addition, recommendations from the study could be incorporated into MassDOT Project #609396 or a new project.
Route 1	Norwood	TRIC	5	MassDOT	Yes	3	0	5	3.85	MBTA commuter rai at Islington, Dedham Corp. Center, Endicott, Norwood Depot, Norwood Central, Windsor Gardens, and Plimptonville	n	Yes	MassDOT's I-95 South Corridor Study, provided a comprehensive evaluation of the I-95 and Route 1 corridors south of Route 128 that included a recommended plan of short-term and long-term improvements; June 2010. MassDOT Project #609371, Median jersey barrier and fencing upgrade; programmed FFY 2019. MassDOT Project #608052, Route 1 at Morse Street (approved by PRC November 2014); programmed FFY 2023. MassDOT Project #605857, Route 1 at University Avenue and Everett Street; programmed FFY 2022. MassDOT Project #605321, Bridge Preservation, Route 1 over the Neponset River; in design stage. MassDOT Project #605645, Median jersey barrier and fencing upgrade; completed in 2012.	2	2	3	4	0	1	12	Medium	The location has MassDOT projects and studies and it is not recommended for study.

Arterial Segment	Community	MAPC Subregion	MassDOT District	Jurisdiction	National Highway System		Number of Top- 200 High-Crash Locations 2015–17			Transit Service	Crowded or Late Bus	In or Near Transportation Equity Priority Area	n V Study, Project, or TIP Project	Safety Conditions**	Congested Conditions***	Multimodal Significance***	Regional Significance***	Regional Equity***	Implementation Potential***	Score	Priority Rating	Summary of Comments
Route 114	Peabody	NSTF	4	MassDOT ar Peabody	nd Yes	3	0	1	3.60	MBTA bus Routes 435, 465	Yes	Yes	MassDOT Project # 608567, Improvements at Route 114 at Sylvan Street, Cross Street, Northshore Mall, Loris Road, Route 128 Interchange, and Esquire Drive; programmed FFY 2022.	3	2	2	3	1	1	12	Medium	Route 114 in Peabody was listed as a potential corridor in need of signal progression and improvements to accommodate pedestrians and bicyclists. However, the arterial segment was not selected because, according to MassDOT Highway District 4, a road safety audit was completed for the segment in August 2016 and a consultant has started design work as part of project #608567, which is programmed for FFY 2022.
Route 16 (Revere Beach Parkway)	Revere	ICC	4	MassDOT	Yes	2	0	1	2.93	MBTA bus Routes 110 and 116 travel on or across the segment MBTA rapid transit on Blue Line MBTA commuter rail at Chelsea	Yes	Yes	None	2	2	3	4	0	1	12	Medium	This location is not recommended for study because the Suffolk Downs Redevelopment project is evaluating several scenarios that would affect traffic on Route 16 and Route 1A.
Route 107	Salem	NSTF	4	MassDOT ar Salem	nd Yes	3	0	2	2.84	MBTA bus Routes 450, 456, 461, and 465 MBTA commuter rail at Salem and Beverly Ferry service		Yes	Route 107 Corridor Study in Salem and Lynn; completed in 2016. MassDOT Project #608059, Stormwater improvements along Route 107 (Salem Bypass Road); in construction. MassDOT Project #608650, Adaptive Signal Controls on Route 107 (Highland Avenue); in construction. MassDOT Project #608817, Resurfacing and related work on Route 107; programmed FFY 2022 TIP. MassDOT Project #608927, reconstruction of Route 107; in preliminary design.	3	2	2	4	1	0	12	Medium	This arterial segment is not recommended for study. The Route 107 corridor in Lynn and Salem was studied in 2016 and many of the recommendations have advanced into MassDOT projects. Also, there is a FFY 2022 TIP project programmed for the corridor.
Route 1A	Salem	NSTF	4	MassDOT ar Salem	nd Yes	2	0	0	1.59	16 MBTA bus stops MBTA bus Route 455 MBTA commuter rail at Salem Ferry service		Yes	MassDOT Project #605146, Reconstruction of Canal Street from Washington Street and Mill Street to Loring Avenue (Route 1A) and Jefferson Street; completed in 2018. MassDOT Project #601017, Reconstruction of Route 1A (Bridge Street) from the Beverly/Salem Bridge to Washington Street (6,000 feet); completed in 2013.	3	1	2	4	1	1	12	Medium	This arterial segment was not selected because the southern end of this arterial segment is included in the study of Route 1A at Vinnin Square in Marblehead and in Swampscott; this location was selected as the subject of the FFY 2016 Priority Corridors Study. The intersection of Route 1A and Jefferson Street and Canal Street was reconstructed in 2018.
Route 16	Sherborn	SWAP	3	Sherborn	Yes	3	0	2	3.20	None	N/A	Yes	None	2	2	1	4	1	2	12	Medium	This location was suggested during 2014 LRTP outreach at a 495/MetroWest Partnership meeting. The section that experiences the most crashes and congestion is in the town center, where Route 16 and Route 27 combine and split.
Route 20	Waltham	ICC	6	MassDOT ar Waltham	nd Yes	3	0	4	2.45	MBTA bus Routes 70, 170, and 505 travel on or across the segment.	Yes	Yes	City of Waltham Transportation Master Plan, January 2017.	3	2	2	4	0	1	12	Medium	This location is not recommended for study because this location had been studied and improvements proposed in the Waltham Transportation Master Plan.
Route 60	Medford	ICC	4	Medford	No	3	0	0	3.00	MBTA bus Routes 95, 101, 134, 326, and 710 MBTA commuter rail at West Medford and Porter Square		Yes	None	3	2	3	2	0	1	11	Low	None
Route 138	Milton	ICC and TRIC	6	MassDOT	Yes	2	0	2	2.41	MBTA bus Routes 245 and 716 MBTA commuter rail at Route 128 Station MBTA Red Line rapid transit at Mattapan Station	Yes	Yes	MassDOT Project #608484, Roadway Improvements on Route 138, is planned to be funded through the Boston Region Metropolitan Planning Organization's FFY 2020 Transportation Improvement Program; the project will also incorporate work planned originally for Project #607763 (described below); programmed FFY 2020. FFY 2018 LRTP Priority Corridor Study	2	2	2	4	0	1	11	Low	FFY 2018 Priority Corridors for LRTP Needs Assessment Study, MassDOT Project #608484, Roadway Improvements on Route 138, programmed for FFY 2020, will address problems and needs in the corridor.
Route 9	Newton	ICC	6	MassDOT	Yes	2	0	3	4.98	MWRTA Route 1 MBTA bus Routes 60, 51, 52, and 59 travel on or across the segment MBTA Green Line	Yes	Yes	MassDOT Project #608821, Resurfacing and related work on Route 9; in preliminary design. MassDOT Project #604327, Resurfacing and Related Work on Route 9 (Boylston Street) from the Wellesley/Newton city line to Newton/Brookline city line; completed in summer 2012. MassDOT Project #606635, Reconstruction of Highland Avenue, Needham Street, and Charles River Bridge, from Webster Street to Route 9; programmed FFY 2019.	2	2	2	4	0	1	11	Low	According to MassDOT District 6, improvements were recently made to accommodate new developments. An analysis of the new existing conditions would be helpful to compare with the future projected conditions.
Route 129	Reading	NSPC	4	MassDOT ar Reading	nd Yes	3	0	0	1.82	MBTA bus Route 136 MBTA commuter rail at Wakefield, Reading, and Woburn		Yes	No projects	3	1	2	2	2	1	11	Low	None

Arteria	Segment Co	ommunity	MAPC Subregion	MassDOT District	Jurisdict	Natio Highv	nway F		Number of Top- 200 High-Crash Locations 2015–17	Number of HSIP-Eligible Crash Clusters 2015–17**		Transit Service	Crowded or Late Bus	In or Near Transportation Equity Priority Area	Study, Project, or TIP Project	Safety Conditions***	Congested Conditions***	Multimodal Significance***	Regional Significance***	Regional Equity***		Score	Priority Rating	Summary of Comments
Route	w	'alpole	TRIC	5	MassDOT	T Yes		3	0	1	1.53	MBTA commuter rail at Sharon and Walpole	N/A	Yes	MassDOT's I-95 South Corridor Study presented a comprehensive evaluation of the I-95 and Route 1 corridors south of Route 128 and included a recommended plan of short-term and long-term improvements; June 2010. MassDOT Project #608480, Resurfacing and related work on Route 1; programmed FFY 2020. MassDOT Project #608599, Stormwater Improvements to treat discharges from Route 1, I-95, and Route 1A to the Neponset River and an Unnamed Tributary; programmed FFY 2022.	2	1	3	4	0	1	11	Low	The location has MassDOT projects and studies and was not recommended for study by MassDOT Highway District 5.
Route :	w	'ellesley	MWRC	6	MassDO1	T Yes		2	o	3	1.77	MBTA commuter rail at Wellesley Hills and Wellesley Farms MWRTA bus Route 1	No data	Yes	MassDOT Project #608180, Resurfacing on Route 9, from limit of add-a-lane to east of Overbrook intersection; in construction. MassDOT Project #606530, Drainage improvements along Route 9 Boulder Brook Culvert (design only); in design. MassDOT Project #607340, Resurfacing and related work on Route 9 from Dearborn Street to Natick town line; in preliminary design. MassDOT Project #609402, Resurfacing and related work on Route 9; in preliminary design. MassDOT Project #69402, Resurfacing and related work on Route 9; in preliminary design. MassDOT work of the project #609402, Resurfacing and related work on Route 9; in preliminary design. MassDOT work of the project #609402, Resurfacing and related work on Route 9; in cluding relocation of retaining wall; completed summer 2010. MAPC Land Use/Corridor Study (fall 2013).	2	1	2	4	1	1	11	Low	MassDOT has completed a preliminary assessment of this corridor that will develop into 25 percent design plans for roadway improvements.
Route	w	estwood	TRIC	6	MassDOT	T Yes		3	0	0	3.49	MBTA commuter rail at Islington	N/A		MassDOT's I-95 South Corridor Study provided a comprehensive evaluation of the I-95 and Route 1 corridors south of Route 128 and included a recommended plan of short-term and long-term improvements; June 2010. MassDOT Project #603162, Route 128 Add-a-Lane Bridges (Bridge III), Route 1 and 1A over I-95/128; completed in 2012.	2	2	2	4	0	1	11	Low	This segment is the subject of MassDOT projects and studies.
Route	17 Bo	olton	MAGIC	3	Bolton				0	1	1.70	None	N/A	Yes	None	2	1	2	3	1	1	10	Low	None
Route	2 Co	oncord	MAGIC	4	Concord	Yes		3	0	1	2.65	MBTA commuter rail at Concord and West Concord	t N/A	Yes	MassDOT Project #604646, Reconstruction of Main Street (Route 62) from Water Street to the Acton town line; completed 2010.	2	2	2	2	1	1	10	Low	None
Route	35 Na	atick	MWRC	3	MassDO1 Natick	T and Yes		3	0	2	1.97	MWRTA bus Routes 10 and 11 MBTA commuter rail at Natick and West Natick	No data	Yes	MassDOT Project #600573 reconstructed Route 135 in Natick in 2008. More extensive improvements were proposed in the downtown area, on East Central Street between North Main Street and Union Street, including signal upgrades, new sidewalks, pavement rehabilitation, and shoulders; Contract #32302 was completed; all construction operations were suspended (as of June 30, 2007). 2010 CTPS study, West Central Street (Route 135) at Speen Street.	3	1	2	2	1	1	10	Low	There is congestion in the downtown area. The likely focus area would be on the intersection of Route 135 at Route 27 and the intersection of Route 135 at Speen Street because of the crash history of those locations.

Notes:

2 = principal arterial. 3 = principal arterial other (rural minor arterial or urban principal arterial). 5 = minor arterial (urban minor arterial or rural major collector).

**Number of HSIP-eligible crash clusters
HSIP-eligible crash clusters are defined by MassDOT as crash clusters that rank within the top five percent of crash clusters for each regional planning agency, based on the Equivalent Property Damage Only (EDPO) index. In the EDPO index, property damage only crashes are awarded one point each, crashes involving injuries are given five points each, and fatal crashes are given 10 points each. In the Boston region, the 896 intersections in the top five percent have crash clusters with a minimum EDPO value of 42.

***Selection Criteria
Safety Conditions: Segment has a high crash rate for its functional class, contains an HSIP-eligible crash location, a top-200 high-crash location, and/or a significant number or HSIP-eligible clusters of pedestrian or bicycle crashes.

Congested Conditions: Segment has a Travel Time Index of at least 1.3 and/or of at least 2.0, that is, which signify that it experiences delays during peak periods.

Multimodal Significance: Segment supports transit or bicycle or pedestrian activities, has a need to improve these activities, and/or has a high volume of truck traffic serving regional commerce.

Regional Significance: Segment is in the National Highway System, carries a significant provision of regional atraffic, lies within 0.5 miles of environmental justice transportation analysis zones, and/or is essential for regional economic, cultural, or recreational development in the area.

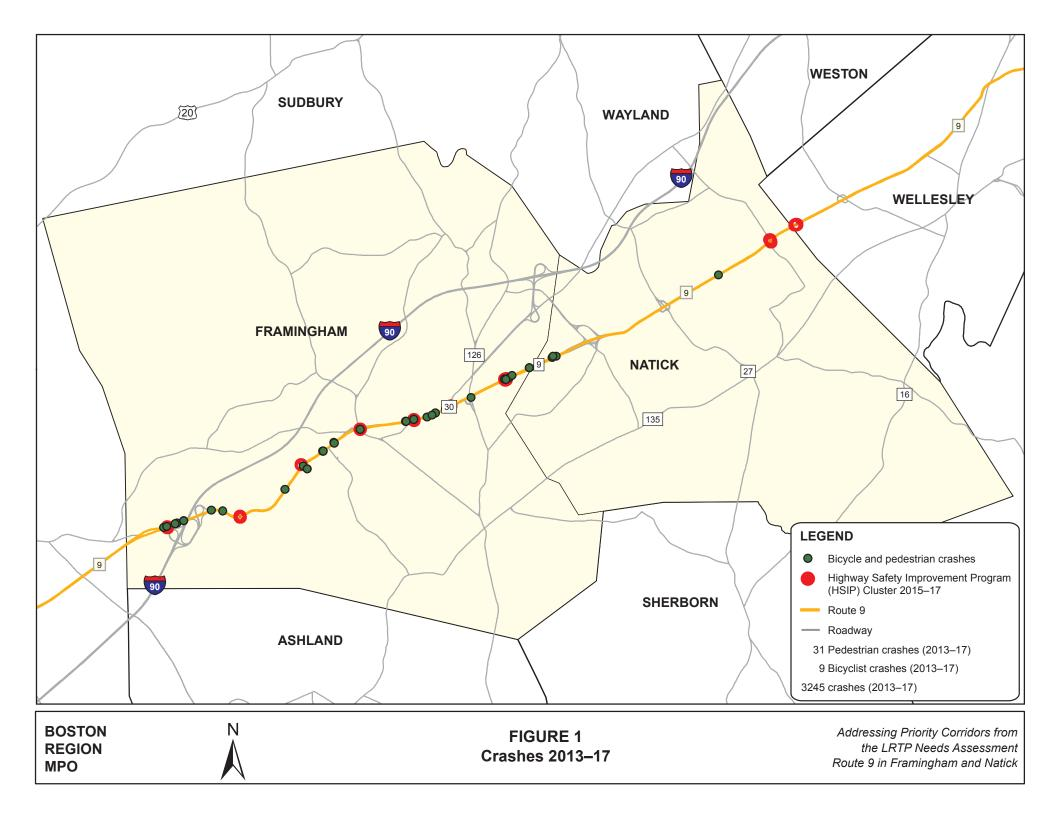
Regional Equity: Location is in a subregion that has not had a priority corridor study before, or location is in a subregion that has not had a priority corridor study in the last three years.

Implementation Potential: Improvements to the segment are proposed or endorsed by the roadway administrative agency (agencies), proposed or endorsed by the subregion and are a priority for the subregion, and/or have strong support from other stakeholders.

Acronyms

ADA = Americans with Disabilities Act. BAT = Brockton Area Transit Authority. CTPS = Central Transportation Planning Staff, DCR = Department of Conservation and Recreation. FFY = federal fiscal year. HSIP = Highway Safety Improvement Program. ICC = Inner Core Committee. LRTP = Long-Range Transportation Plan. MAGIC = Minuteman Advisory Group on Interlocal Coordination. MAPC = Metropolitan Area Planning Council. MassDOT = Massachusetts Department of Transportation. MBTA = Massachusetts Bay Transportation Authority. MPO = Boston Region Metropolitan Planning Organization. MWRC = MetroWest Regional Collaborative. MWRTA = MetroWest Regional Transit Authority. NSPC = North Suburban Planning Council. NSTF = North Shore Task Force. PRC = MassDOT Project Review Committee. SSC = South Shore Coalition. SWAP = South West Advisory Planning Committee. TIP = Transportation Improvement Program. TRIC = Three Rivers Interlocal Council. UPWP = Unified Planning Work Program.

Source: Central Transportation Planning Staff.



From: Frawley, Joseph R. (DOT)

To: Chen-Yuan Wang

Cc: Mark Abbott; Seth Asante; Kinahan, Erin (DOT); Sullivan, Ann E. (DOT); Frost, Arthur A. (DOT)

Subject: RE: Suggestions for FFY 2021 MPO Corridor Study Locations

Date: Tuesday, August 4, 2020 8:21:00 PM

image001.png image002.png

Hi Chen-Yuan,

Attachments:

I hope all is well with you also during this time. A corridor that the District would recommend studying further is Route 9 in the City of Framingham and Town of Natick. The District has fielding inquiries about improving the safety of pedestrian and bicycles along the corridor with lower-cost fixes such as pavement marking modifications (for bikes), pedestrian signal equipment and phasing / timing changes. There are also several locations along the corridor that are high crash locations and usually on MassDOT's Top 200 Intersection Crash Cluster list, so it would help us if the study could include safety-based recommendations, particularly at the high crash locations. In addition, the District was recently asked to look closer at potential short to mid-term improvements at the Route 9 / Route 126 interchange in Framingham.

If CTPS decides to include this on the potential locations to study list, we would be happy to provide more background about efforts that are already underway and which locations along the corridor might need more focus.

Thanks, Joe Ten Park Plaza, Suite 2150 | Boston, MA 02116-3968 Main 857.702.3700 | Fax 617.570.9192 | TTY 617.570.9193





From: Chen-Yuan Wang <<u>cwang@ctps.org</u>>

Sent: Monday, July 13, 2020 9:31 AM

To: 'Frawley, Joseph (DOT)' < joseph.frawley@state.ma.us>

Cc: 'Mark Abbott' < mabbott@ctps.org>; 'Seth Asante' < sasante@ctps.org>;

'erin.kinahan@state.ma.us' <erin.kinahan@state.ma.us>

Subject: Suggestions for FFY 2021 MPO Corridor Study Locations

Hi Joe,

Hope everything goes well during this usual period. We are now collecting potential locations for both of the MPO FFY 2021 Priority Corridor and Subregional Roadway studies (FFY21 MPO programs attached). As in the past years, we appreciate your suggestion of any locations that the District is interested in exploring potential improvements. If convenient, please get back to us in a couple of weeks. Meanwhile, we will discuss with you once we compile a short list of the potential locations.

Best regards. Chen-Yuan

Chen-Yuan Wang | Chief Transportation Planner CENTRAL TRANSPORTATION PLANNING STAFF

857.702.3698 | cwang@ctps.org

www.ctps.org/bostonmpo

Ten Park Plaza, Suite 2150 | Boston, MA 02116-3968 Main 857.702.3700 | Fax 617.570.9192 | TTY 617.570.9193





Please be advised that the Massachusetts Secretary of State considers e-mail to be a public record, and therefore subject to the Massachusetts Public Records Law, M.G.L. c. 66 § 10.

Part 3: Public Participation

Route 9 Priority Corridor Study in Framingham and Natick

Virtual Meeting

January 18, 2022

Name	Affiliation	<u>Email</u>
Ann Sullivan	MassDOT District 3	
Lori Shattuck	MassDOT District 3	
Alolade Campbell	MassDOT District 3	
Shane Leary	MassDOT District 3	
Joseph Frawley	MassDOT District 3	
Makaela Niles	MassDOT Planning	
Erica Jerram	City of Framingham	
Simon Alexandrovich	City of Framingham	
William Sedewitz	City of Framingham	
Adam Kiel	City of Framingham	
Matthew Hayes	City of Framingham	
Shane O'Brien	City of Framingham	
Amanda Loomis	Town of Natick	
Jeremy Marsette	Town of Natick	
Emily V	MetroWest Regional Transit Authority	
Jonathan Kapust	HNTB	
Alexandra Siu	HNTB	
Jason Chin	HNTB	
Mark Abbott	CTPS/Boston Region MPO	
Seth Asante	CTPS/Boston Region MPO	

Route 9 Priority Corridor Study MEETING SUMMARY January 18, 2022

Introduction

The meeting was held virtually and began with introductions. Mark Abbott, MPO staff, introduced the study. Mr. Abbott said that the MPO have been conducting these corridor studies to address goal areas such as safety, capacity management and mobility, system preservation, and economic vitality. Mr. Abbott added that the municipalities and MassDOT like these studies because they provide them with what would be required to address deficiencies in the corridors before committing to design and engineering.

Data Collection

Seth Asante, MPO staff, presented summaries of data collected for the Route 9 Priority Corridor study, which included volumes of vehicles and people walking and biking, spot speed data, speed regulations, crashes, and planned projects.

Existing Conditions

Mr. Asante presented the existing conditions, including the problems and corridor needs. Mr. Asante said that there were seven intersections in corridor classified as Highway Safety Improvement Program crash clusters. In addition, he mentioned lack of accommodation for people biking, poor sidewalk conditions, gaps in the sidewalk network, and lack of safe crossing opportunities for people walking and biking. Additional problems in the corridor include insufficient wayfinding signs, street lighting, and advance notifications, pavement surface friction and marking issues, traffic signal equipment and timing issues, and traffic congestion and queueing.

Improvements and Concepts

Mr. Asante presented the improvements and concepts for the corridor. Participants and stakeholders provided feedback after the presentation. The presentation was sent to participants, who were given two weeks to provide any further comments. The proposed improvements included:

- improving curb ramps at intersections and driveways to MassDOT/Americans with Disabilities Act standards
- constructing of new sidewalk-level separated bike lanes to increase safety and security for people biking.
- moving pedestrian signal phases to occur before Route 9 through traffic
- adding median refuge areas in the long crosswalks across Route 9
- installing new crosswalks across Route 9 to facilitate safe crossing opportunities
- adding pedestrian signal heads and pushbuttons on the side streets to improve safety for people walking.
- improving roadway lighting to reduce crashes under dark conditions
- retiming traffic signals to increase safety and traffic operations
- improving advance warning devices, wayfinding signs, and notification signs to reduce crashes
- upgrading emergency vehicle preemption systems

- supplementing intersection pavement markings with appropriate advance intersection lane control signs to reduce crashes.
- introducing measures to calm traffic and reduce speeding, such as uniform speed regulations and enforcement
- installing backplates with yellow retroreflective borders to increase signal visibility,
- installing overhead signals with mast-arm mounts or aligning signal heads better with their respective lanes.
- lengthening acceleration/deceleration lanes for traffic entering/exiting Route 9 at the interchange
- installing delineation to reduce crashes during dark conditions and on horizontal curves.

Follow-Up Task

Route 9 and Cochituate Road: Use the shoulder to create an auxiliary lane for traffic entering Route 9 from Cochituate Road.

Route 9 at Temple Street: Intersection needs to be reconstructed to improve safety, simplify traffic movements, and improve walking and biking accommodations

Route 9 at Edgell Road and Main Street: Consider the building the Framingham Deck Park to enhance the bond between the historical, commercial, recreational, and institutional land use of the area (source: UMass LARP Green Infrastructure for Framingham, Massachusetts: Greenway Planning and Cultural Landscape Design)

Walking and Biking Accommodations: Provide street-level or sidewalk-level separated bike accommodations

Safe Crossing Opportunities: Consider add new safe crossing opportunities (at-grade crossings and bridges) to improve connectivity between neighborhoods and business located north and south of Route 9

Appendix B: Pedestrian and Bicycle Levels of Service





Ryan Hicks, Congestion Management Process Manager:

www.ctps.org/cmp | 857.702.3661 | rhicks@ctps.org

Casey Claude, Bicycle and Pedestrian Program Manager: www.ctps.org/bicycle-pedestrian-activities | 857.702.3707 | cclaude@ctps.org

Pedestrian Report Card Assessment (PRCA):

Roadway Segment

Roadway Segment Location

Route 9 in Framingham without improvements

Grading Categories ^[1]	Score	Rating
Safety	1.1	Poor
System Preservation	2.0	Fair
Capacity Management and Mobility	2.1	Fair
Economic Vitality	2.0	Fair

Transportation	Equity ^[2]
High Priority Area	Yes
Moderate Priority Area	
Low Priority Area	

^[1] Poor = 0 to 1.7; Fair = 1.7 < 2.3; Good = 2.3 to 3.0

^[2] Low = 0 or 1 Factor; Moderate = 2 or 3 Factors; High = 4 or 5 Factors

Grading Categories: Scoring Breakdown Roadway Segment

Capacity Management and Mobility												
Performance Measure ^[1]	Percentage	Score (out of 3.0)	Rating									
Sidewalk Presence	50%	2.5	Good									
Crosswalk Presence	33%	1.0	Poor									
Walkway Width	17%	3.0	Good									
GRADING CATEGORY TOTAL ^[2] (Sidewalk Presence Score * 0.5) + (Crosswalk Presence Score * 0.33) + (Walkway Width Score * 0.17)	100%	2.1	Fair									

Economic	Economic Vitality													
Performance Measure ^[1]	Percentage	Score (out of 3.0)	Rating											
Pedestrian Volumes	50%	2.0	Fair											
Adjacent Bicycle Accommodations	50%	2.0	Fair											
GRADING CATEGORY TOTAL ^[2] (Pedestrian Volumes Score * 0.5) + (Adjacent Bicycle Accommodations Score * 0.5)	100%	2.0	Fair											

- [1] Poor = 1.0; Fair = 2.0; Good = 3.0
- [2] Poor = 0 to 1.7; Fair = 1.7 < 2.3; Good = 2.3 to 3.0
- [3] Use these factors to determine Transportation Equity priority level (front)

Safety												
Performance Measure ^[1]	Percentage	Score (out of 3.0)	Rating									
Pedestrian Crashes	60%	1.0	Poor									
Pedestrian-Vehicle Buffer	20%	1.5	Poor									
Vehicle Travel Speed	20%	1.0	Poor									
GRADING CATEGORY TOTAL ^[2] (Pedestrian Crashes Score * 0.6) + (Pedestrian-Vehicle Buffer Score * 0.2) + (Vehicle Travel Speed Score * 0.2)	100%	1.1	Poor									

System Preservation				
Performance Measure ^[1] Percentage Score (out of 3.0) Rating				
Sidewalk Condition	100%	2.0	Fair	

Transportation Equity Factors ^[3]		
Area Condition	Yes/No	
Low-Income Population ≥ 32.32%	No	
Minority Population ≥ 28.19%	Yes	
More than 6.69% of Population > 75 Years of Age	Yes	
More than 16.15% of Households w/o Vehicle	Yes	
Within ¼ Mile of School/College	Yes	





Ryan Hicks, Congestion Management Process Manager:

www.ctps.org/cmp | 857.702.3661 | rhicks@ctps.org

Casey Claude, Bicycle and Pedestrian Program Manager:

www.ctps.org/bicycle-pedestrian-activities | 857.702.3707 | cclaude@ctps.org

Pedestrian Report Card Assessment (PRCA):

Roadway Segment

Roadway Segment Location

Route 9 in Natick without improvements

Grading Categories ^[1]	Score	Rating
Safety	1.1	Poor
System Preservation	2.0	Fair
Capacity Management and Mobility	2.1	Fair
Economic Vitality	2.0	Fair

Transportation Equity ^[2]		
High Priority Area	Yes	
Moderate Priority Area		
Low Priority Area		

^[1] Poor = 0 to 1.7; Fair = 1.7 < 2.3; Good = 2.3 to 3.0

^[2] Low = 0 or 1 Factor; Moderate = 2 or 3 Factors; High = 4 or 5 Factors

Grading Categories: Scoring Breakdown Roadway Segment

Capacity Management and Mobility			
Performance Measure ^[1]	Percentage	Score (out of 3.0)	Rating
Sidewalk Presence	50%	2.5	Fair
Crosswalk Presence	33%	1.0	Poor
Walkway Width	17%	3.0	Good
GRADING CATEGORY TOTAL [2] (Sidewalk Presence Score * 0.5) + (Crosswalk Presence Score * 0.33) + (Walkway Width Score * 0.17)	100%	2.1	Good

Economic Vitality			
Performance Measure ^[1]	Percentage	Score (out of 3.0)	Rating
Pedestrian Volumes	50%	2.0	Fair
Adjacent Bicycle Accommodations	50%	2.0	Fair
GRADING CATEGORY TOTAL ^[2] (Pedestrian Volumes Score * 0.5) + (Adjacent Bicycle Accommodations Score * 0.5)	100%	2.0	Fair

- [1] Poor = 1.0; Fair = 2.0; Good = 3.0
- [2] Poor = 0 to 1.7; Fair = 1.7 < 2.3; Good = 2.3 to 3.0
- [3] Use these factors to determine Transportation Equity priority level (front)

Safety			
Performance Measure ^[1]	Percentage	Score (out of 3.0)	Rating
Pedestrian Crashes	60%	1.0	Good
Pedestrian-Vehicle Buffer	20%	1.5	Fair
Vehicle Travel Speed	20%	1.0	Poor
GRADING CATEGORY TOTAL ^[2] (Pedestrian Crashes Score * 0.6) + (Pedestrian-Vehicle Buffer Score * 0.2) + (Vehicle Travel Speed Score * 0.2)	100%	1.1	Good

System Preservation			
Performance Measure ^[1]	Percentage	Score (out of 3.0)	Rating
Sidewalk Condition	100%	2.0	Good

Transportation Equity Factors ^[3]		
Area Condition	Yes/No	
Low-Income Population ≥ 32.32%	No	
Minority Population ≥ 28.19%	Yes	
More than 6.69% of Population > 75 Years of Age	Yes	
More than 16.15% of Households w/o Vehicle	Yes	
Within ¼ Mile of School/College	Yes	





Casey Claude, Bicycle and Pedestrian Program Manager:

www.ctps.org/bicycle-pedestrian-activities | 857.702.3707 | cclaude@ctps.org

Bicycle Report Card

Roadway Segment Location

Route 9 in Framingham without Improvements

Grading Categories	Score	Grade
Safety	8.5	F
System Preservation	0	F
Capacity Management and Mobility	50	F
Economic Vitality	50	F

Transportation Equity		
High Priority Area	Yes	
Moderate Priority Area		
Low Priority Area		

<u>Grading</u>

D: 60–69 Needs Improvement

F: 59–0 Not recommended for bicycle travel

Transportation Equity Priority

High: Four (4) or Five (5) Factors **Moderate**: Two (2) or Three (3) Factors

Grading Categories: Scoring Breakdown

Capacity Management and Mobility			
Performance Measure	Percentage	Points	Grade
Bicycle Facility Presence	50%	0	F
Proximity to Bike Network	33%	100	Α
Proximity to Transit	17%	100	Α
Total	100%	50	F

Economic Vitality			
Performance Measure	Percentage	Points	Grade
Bike Rack Presence	50%	0	F
Land Use	50%	100	Α
Total	100%	50	F

Grading

D: 60–69 Needs Improvement

F: 59–0 Not recommended for bicycle travel

Transportation Equity Priority

High: Four (4) or Five (5) Factors **Moderate**: Two (2) or Three (3) Factors **Low**: Zero (0) or One (1) Factor

Safety			
Performance Measure	Percentage	Points	Grade
Bicycle Facility Presence	33%	0	F
Absence of Bicycle Crashes	33%	0	F
Bicyclist Operating Space	17%	0	F
Number of Travel Lanes	17%	50	F
Total	100%	8.5	F

System Preservation					
Performance Measure Percentage Points Grade					
Bicycle Facility Continuity	50%	0	F		
Bicycle Facility Condition	50%	0	F		
Total 100% 0 A					

Transportation Equity Priority		
Area Condition	Yes/No	
Low Income Population =/> 32.32%	No	
Minority Population =/> 28.19%	Yes	
18.2%+ of Population < 16 Years Old	Yes	
16.15%+ of Households w/o Vehicle	Yes	
Within 1/4 Mile of School/College	Yes	





Casey Claude, Bicycle and Pedestrian Program Manager:

www.ctps.org/bicycle-pedestrian-activities | 857.702.3707 | cclaude@ctps.org

Bicycle Report Card

Roadway Segment Location

Route 9 in Natick without Improvements

Grading Categories	Score	Grade
Safety	8.5	F
System Preservation	0	F
Capacity Management and Mobility	50	F
Economic Vitality	50	F

Transportation Equity		
High Priority Area	Yes	
Moderate Priority Area		
Low Priority Area		

Grading

A: 90–100 Excellent B: 80–89 Satisfactory C: 70–79 Acceptable

D: 60-69 Needs Improvement

F: 59–0 Not recommended for bicycle travel

Transportation Equity Priority

High: Four (4) or Five (5) Factors **Moderate**: Two (2) or Three (3) Factors

Grading Categories: Scoring Breakdown

Capacity Management and Mobility					
Performance Measure Percentage Points Grade					
Bicycle Facility Presence	50%	0	F		
Proximity to Bike Network	33%	100	Α		
Proximity to Transit 17% 100 A					
Total 100% 50 F					

Economic Vitality			
Performance Measure	Percentage	Points	Grade
Bike Rack Presence	50%	0	F
Land Use	50%	100	Α
Total	100%	50	F

Grading

D: 60–69 Needs Improvement

F: 59–0 Not recommended for bicycle travel

Transportation Equity Priority

High: Four (4) or Five (5) Factors **Moderate**: Two (2) or Three (3) Factors **Low**: Zero (0) or One (1) Factor

Safety			
Performance Measure	Percentage	Points	Grade
Bicycle Facility Presence	33%	0	F
Absence of Bicycle Crashes	33%	0	F
Bicyclist Operating Space	17%	0	F
Number of Travel Lanes	17%	50	F
Total	100%	8.5	F

System Preservation					
Performance Measure Percentage Points Grade					
Bicycle Facility Continuity	50%	0	F		
Bicycle Facility Condition	50%	0	F		
Total 100% 0 A					

Transportation Equity Priority		
Area Condition	Yes/No	
Low Income Population =/> 32.32%	No	
Minority Population =/> 28.19%	Yes	
18.2%+ of Population < 16 Years Old	Yes	
16.15%+ of Households w/o Vehicle	Yes	
Within 1/4 Mile of School/College	Yes	





Ryan Hicks, Congestion Management Process Manager: www.ctps.org/cmp | 857.702.3661 | rhicks@ctps.org

Casey Claude, Bicycle and Pedestrian Program Manager: www.ctps.org/bicycle-pedestrian-activities | 857.702.3707 | cclaude@ctps.org

Pedestrian Report Card Assessment (PRCA):

Roadway Segment

Roadway Segment Location

Route 9 in Framingham with improvements

Grading Categories ^[1]	Score	Rating
Safety	2.4	Good
System Preservation	3.0	Good
Capacity Management and Mobility	2.3	Good
Economic Vitality	2.0	Fair

Transportation Equity ^[2]		
High Priority Area	Yes	
Moderate Priority Area		
Low Priority Area		

^[1] Poor = 0 to 1.7; Fair = 1.7 < 2.3; Good = 2.3 to 3.0

^[2] Low = 0 or 1 Factor; Moderate = 2 or 3 Factors; High = 4 or 5 Factors

Grading Categories: Scoring Breakdown Roadway Segment

Capacity Management and Mobility					
Performance Measure ^[1] Percentage Score (out of 3.0) Rating					
Sidewalk Presence	50%	3	Good		
Crosswalk Presence	33%	1	Poor		
Walkway Width	17%	3	Good		
GRADING CATEGORY TOTAL ^[2] (Sidewalk Presence Score * 0.5) + (Crosswalk Presence Score * 0.33) + (Walkway Width Score * 0.17) GOOD 2.3 Good					

Economic Vitality			
Performance Measure ^[1]	Percentage	Score (out of 3.0)	Rating
Pedestrian Volumes	50%	2	Fair
Adjacent Bicycle Accommodations	50%	2	Fair
GRADING CATEGORY TOTAL ^[2] (Pedestrian Volumes Score * 0.5) + (Adjacent Bicycle Accommodations Score * 0.5)	100%	2.0	Fair

- [1] Poor = 1.0; Fair = 2.0; Good = 3.0
- [2] Poor = 0 to 1.7; Fair = 1.7 < 2.3; Good = 2.3 to 3.0
- [3] Use these factors to determine Transportation Equity priority level (front)

Safety			
Performance Measure ^[1]	Percentage	Score (out of 3.0)	Rating
Pedestrian Crashes	60%	3	Good
Pedestrian-Vehicle Buffer	20%	2	Fair
Vehicle Travel Speed	20%	1	Poor
GRADING CATEGORY TOTAL ^[2] (Pedestrian Crashes Score * 0.6) + (Pedestrian-Vehicle Buffer Score * 0.2) + (Vehicle Travel Speed Score * 0.2)	100%	2.4	Good

System Preservation				
Performance Measure ^[1] Percentage Score (out of 3.0) Rating				
Sidewalk Condition	100%	3.0	Good	

Transportation Equity Factors ^[3]		
Area Condition	Yes/No	
Low-Income Population ≥ 32.32%	No	
Minority Population ≥ 28.19%	Yes	
More than 6.69% of Population > 75 Years of Age	Yes	
More than 16.15% of Households w/o Vehicle	Yes	
Within ¼ Mile of School/College	Yes	





Ryan Hicks, Congestion Management Process Manager: www.ctps.org/cmp | 857.702.3661 | rhicks@ctps.org

www.otpo.org/ornp | corr.roz.ocor | mioko@otpo.org

Casey Claude, Bicycle and Pedestrian Program Manager: www.ctps.org/bicycle-pedestrian-activities | 857.702.3707 | cclaude@ctps.org

Pedestrian Report Card Assessment (PRCA):

Roadway Segment

Roadway Segment Location

Route 9 in Natick with improvements

Grading Categories ^[1]	Score	Rating
Safety	2.4	Good
System Preservation	3.0	Good
Capacity Management and Mobility	2.3	Good
Economic Vitality	2.0	Fair

Transportation Equity ^[2]		
High Priority Area	Yes	
Moderate Priority Area		
Low Priority Area		

^[1] Poor = 0 to 1.7; Fair = 1.7 < 2.3; Good = 2.3 to 3.0

^[2] Low = 0 or 1 Factor; Moderate = 2 or 3 Factors; High = 4 or 5 Factors

Grading Categories: Scoring Breakdown Roadway Segment

Capacity Management and Mobility					
Performance Measure ^[1] Percentage Score (out of 3.0) Rating					
Sidewalk Presence	50%	3	Good		
Crosswalk Presence	33%	1	Poor		
Walkway Width	17%	3	Good		
GRADING CATEGORY TOTAL [2] (Sidewalk Presence Score * 0.5) + (Crosswalk Presence Score * 0.33) + (Walkway Width Score * 0.17) 2.3 Good					

Economic Vitality			
Performance Measure ^[1]	Percentage	Score (out of 3.0)	Rating
Pedestrian Volumes	50%	2	Fair
Adjacent Bicycle Accommodations	50%	2	Fair
GRADING CATEGORY TOTAL [2] (Pedestrian Volumes Score * 0.5) + (Adjacent Bicycle Accommodations Score * 0.5)	100%	2.0	Fair

- [1] Poor = 1.0; Fair = 2.0; Good = 3.0
- [2] Poor = 0 to 1.7; Fair = 1.7 < 2.3; Good = 2.3 to 3.0
- [3] Use these factors to determine Transportation Equity priority level (front)

Safety			
Performance Measure ^[1]	Percentage	Score (out of 3.0)	Rating
Pedestrian Crashes	60%	3	Good
Pedestrian-Vehicle Buffer	20%	2	Fair
Vehicle Travel Speed	20%	1	Poor
GRADING CATEGORY TOTAL ^[2] (Pedestrian Crashes Score * 0.6) + (Pedestrian-Vehicle Buffer Score * 0.2) + (Vehicle Travel Speed Score * 0.2)	100%	2.4	Good

System Preservation				
Performance Measure ^[1] Percentage Score (out of 3.0) Rating				
Sidewalk Condition 100% 3.0 Good				

Transportation Equity Factors ^[3]			
Area Condition	Yes/No		
Low-Income Population ≥ 32.32%	No		
Minority Population ≥ 28.19%	Yes		
More than 6.69% of Population > 75 Years of Age	Yes		
More than 16.15% of Households w/o Vehicle	Yes		
Within ¼ Mile of School/College	Yes		





Casey Claude, Bicycle and Pedestrian Program Manager:

www.ctps.org/bicycle-pedestrian-activities | 857.702.3707 | cclaude@ctps.org

Bicycle Report Card

Roadway Segment Location

Route 9 in Framingham with Improvements

Grading Categories	Score	Grade
Safety	79	С
System Preservation	100	Α
Capacity Management and Mobility	92	Α
Economic Vitality	75	С

Transportation Equity		
High Priority Area	Yes	
Moderate Priority Area		
Low Priority Area		

Grading

A: 90–100 Excellent B: 80–89 Satisfactory C: 70–79 Acceptable

D: 60-69 Needs Improvement

F: 59–0 Not recommended for bicycle travel

Transportation Equity Priority

High: Four (4) or Five (5) Factors **Moderate**: Two (2) or Three (3) Factors

Grading Categories: Scoring Breakdown

Capacity Management and Mobility			
Performance Measure	Percentage	Points	Grade
Bicycle Facility Presence	50%	90	Α
Proximity to Bike Network	33%	90	Α
Proximity to Transit	17%	100	Α
Total	100%	92	Α

Economic Vitality			
Performance Measure	Percentage	Points	Grade
Bike Rack Presence	50%	50	F
Land Use	50%	100	Α
Total	100%	75	С

Grading

A: 90-100 Excellent B: 80-89 Satisfactory C: 70-79 Acceptable

D: 60–69 Needs Improvement

F: 59–0 Not recommended for bicycle travel

Transportation Equity Priority

High: Four (4) or Five (5) Factors Moderate: Two (2) or Three (3) Factors

Safety			
Performance Measure	Percentage	Points	Grade
Bicycle Facility Presence	33%	90	Α
Absence of Bicycle Crashes	33%	60	D
Bicyclist Operating Space	17%	100	Α
Number of Travel Lanes	17%	75	С
Total	100%	79	С

System Preservation				
Performance Measure Percentage Points Grade				
Bicycle Facility Continuity	50%	75	Α	
Bicycle Facility Condition	50%	75	Α	
Total	100%	75	Α	

Transportation Equity Priority			
Area Condition	Yes/No		
Low Income Population =/> 32.32%	No		
Minority Population =/> 28.19%	Yes		
18.2%+ of Population < 16 Years Old	Yes		
16.15%+ of Households w/o Vehicle	Yes		
Within 1/4 Mile of School/College	Yes		





Casey Claude, Bicycle and Pedestrian Program Manager:

www.ctps.org/bicycle-pedestrian-activities | 857.702.3707 | cclaude@ctps.org

Bicycle Report Card

Roadway Segment Location

Route 9 in Natick with Improvements

Grading Categories	Score	Grade
Safety	79	С
System Preservation	100	Α
Capacity Management and Mobility	92	А
Economic Vitality	75	С

Transportation Equity		
High Priority Area	Yes	
Moderate Priority Area		
Low Priority Area		

<u>Grading</u>

D: 60-69 Needs Improvement

F: 59–0 Not recommended for bicycle travel

Transportation Equity Priority

High: Four (4) or Five (5) Factors **Moderate**: Two (2) or Three (3) Factors

Grading Categories: Scoring Breakdown

Capacity Management and Mobility			
Performance Measure	Percentage	Points	Grade
Bicycle Facility Presence	50%	90	Α
Proximity to Bike Network	33%	90	Α
Proximity to Transit	17%	100	Α
Total	100%	92	Α

Economic Vitality			
Performance Measure	Percentage	Points	Grade
Bike Rack Presence	50%	50	F
Land Use	50%	100	Α
Total	100%	75	С

Grading

D: 60–69 Needs Improvement

F: 59–0 Not recommended for bicycle travel

Transportation Equity Priority

High: Four (4) or Five (5) Factors **Moderate**: Two (2) or Three (3) Factors

Safety				
Performance Measure	Percentage	Points	Grade	
Bicycle Facility Presence	33%	90	А	
Absence of Bicycle Crashes	33%	60	D	
Bicyclist Operating Space	17%	100	Α	
Number of Travel Lanes	17%	75	С	
Total	100%	79	С	

System Preservation					
Performance Measure	Percentage	Points	Grade		
Bicycle Facility Continuity	50%	75	Α		
Bicycle Facility Condition	50%	75	Α		
Total	100%	75	Α		

Transportation Equity Priority				
Area Condition	Yes/No			
Low Income Population =/> 32.32%	No			
Minority Population =/> 28.19%	Yes			
18.2%+ of Population < 16 Years Old	Yes			
16.15%+ of Households w/o Vehicle	Yes			
Within 1/4 Mile of School/College	Yes			

Appendix C: Traffic and Signal Timing Data

- 1. Automatic Traffic Recorder (ATR)
- 2. Turning Movement Count (TMC) Data
- 3. Traffic Signal Data

Part 1: Automatic Traffic Recorder (ATR) Data

WEEKLY SUMMARY FOR LANE 1 Starting: 5/3/2021

Starting: 5/3/2021

Station #: 210050000027 Site ID: 000000000103 STA.IEB

File: D0503001.prn City: Framingham

Page: 1

Location: Rte.9 EB, Btwn. County Club Ln.& Temple St

County:

Direction: EAST

TIME	MON 3	TUE 4	WED 5	THU 6	FRI 7	WKDAY AVG	SAT	SUN	WEEK AVG	TOTAL
01:00		82	99	102	113	99			99	396
02:00		85	68	66	65	71			71	284
03:00		40	44	38	51	43			43	173
04:00		55	51	75	57	60			60	238
05:00		154	137	139	175	151			151	605
06:00		546	511	587	567	553			553	2211
07:00		1395	1335	1466	1351	1387			1387	5547
08:00		1583	1610	1704	1742	1660			1660	6639
09:00		1628	1471	1569	1543	1553			1553	6211
10:00		1380	1295	1351		1342			1342	4026
11:00	1227	1256	1135	1220		1210			1210	4838
12:00	1209	1155	1228	1268		1215			1215	4860
13:00	1198	1218	1248	1227		1223			1223	4891
14:00	1235	1228	1217	1268		1237			1237	4948
15:00	1235	1262	1345	1336		1294			1294	5178
16:00	1347	1331	1337	1340		1339			1339	5355
17:00	1356	1349	1326	1364		1349			1349	5395
18:00	1271	1339	1334	1392		1334			1334	5336
19:00	1073	1071	1002	1203		1087			1087	4349
20:00	790	809	792	872		816			816	3263
21:00	537	585	536	700		590			590	2358
22:00	449	449	447	511		464			464	1856
23:00	332	345	342	394		353			353	1413
24:00	187	211	206	239		211			211	843
TOTALS	13446	20556	20116	21431	5664	20641			20641	81213
% AVG WKDY	65.1	99.6	97.5	103.8	27.4					
% AVG WEEK	65.1	99.6	97.5	103.8	27.4					
AM Times	11:00	09:00	08:00	08:00	08:00	08:00			08:00	
AM Peaks	1227	1628	1610	1704	1742	1660			1660	
PM Times	17:00	17:00	15:00	18:00		17:00			17:00	
		1349	1345	1392		1349			1349	

U3

EB 20641 WB 19831 COMB AWD 40472 FAC .93(.98) COMB ADT 36,900

Mass Highway Department

WEEKLY SUMMARY FOR LANE 1 Starting: 5/3/2021

STA.IWB

File: D0503002.prn City: Framingham County:

Page: 1

Site ID: 00000000104 Location: Rte.9 WB, Btwn. County Club Ln.& Temple St

Direction: WEST

Station #: 210050000061

DILCOULON, "	101									
TIME	MON	TUE	WED	THU	FRI	WKDAY	SAT	SUN	WEEK	TOTAL
	3	4	5	6	7	AVG			AVG	
		55.4	2.52		7.15	200			5.60	75.00
01:00		116	127	137	147	132			132	527
02:00		60	64	63	77	66			66	264
03:00		44	50	40	43	44			44	177
04:00		42	37	52	57	47			47	188
05:00		80	87	102	106	94			94	375
06:00		258	241	268		256			256	767
07:00		676	658	718		684			684	2052
08:00		1071	1015	1110		1065			1065	3196
09:00		1076	1079	1048		1068			1068	3203
10:00		930	945	1029		968			968	2904
11:00	972	1042	945	933		973			973	3892
12:00	983	1070	1012	1091		1039			1039	4156
13:00	1194	1198	1104	1227		1181			1181	4723
14:00	1239	1245	1258	1281		1256			1256	5023
15:00	1446	1432	1410	1535		1456			1456	5823
16:00	1578	1558	1574	1587		1574			1574	6297
17:00	1636	1696	1585	1628		1636			1636	6545
18:00	1557	1547	1549	1605		1564			1564	6258
19:00	1310	1423	1287	1459		1370			1370	5479
20:00	1119	1128	1050	1271		1142			1142	4568
21:00	855	826	800	1005		872			872	3486
22:00	516	663	640	671		622			622	2490
23:00	390	417	406	481		424			424	1694
24:00	257	308	315	310		298			298	1190
TOTALS	15052	19906	19238	20651	430	19831			19831	75277
% AVG WKDY	75.9	100.4	97.0	104.1	2.2					
% AVG WEEK	75.9	100.4	97.0	104.1	2.2					
AM Times	12:00	09:00	09:00	08:00	01:00	09:00			09:00	
AM Peaks	983	1076	1079	1110	147	1068			1068	
PM Times	17:00	17:00	17:00	17:00		17:00			17:00	
PM Peaks	1636	1696	1585	1628		1636			1636	

Mass Highway Department

WEEKLY SUMMARY FOR LANE 1 Starting: 5/3/2021

Page: 1

Station #: 210050000041

STA. 2 EB

File: D0503003.prn

Site ID: 000000000203

City: Natick County:

Location: Rte.9 EB, Btwn. Speen St. & Rte.27

Direction: EAST

TIME	MON	TUE	WED	THU	FRI	WKDAY	SAT	SUN	WEEK	TOTAL
	3	4	5	6	7	AVG			AVG	
				52.0	2.3	2.5			- 5.	311
01:00		57	63	80	98	74			74	298
02:00		46	54	51	44	49			49	195
03:00		29	31	42	43	36			36	145
04:00		51	42	43	47	46			46	183
05:00		142	135	154	158	147			147	589
06:00		572	554	611	561	574			574	2298
07:00		1501	1459	1625	1513	1524			1524	6098
08:00		1919	1976	2027	2075	1999			1999	7997
09:00		1924	1918	1957		1933			1933	5799
10:00	1282	1633	1509	1644		1517			1517	6068
11:00	1515	1477	1522	1521		1509			1509	6035
12:00	1527	1573	1650	1662		1603			1603	6412
13:00	1760	1703	1667	1729		1715			1715	6859
14:00	1699	1695	1758	1757		1727			1727	6909
15:00	1780	1709	1757	1829		1769			1769	7075
16:00	1707	1678	1750	1735		1718			1718	6870
17:00	1805	1794	1807	1879		1821			1821	7285
18:00	1694	1772	1764	1825		1764			1764	7055
19:00	1486	1370	1391	1524		1443			1443	5771
20:00	1095	989	1119	1322		1131			1131	4525
21:00	701	688	760	889		760			760	3038
22:00	476	437	470	575		490			490	1958
23:00	295	288	310	381		318			318	1274
24:00	121	150	165	170		152			152	606
TOTALS	18943	25197	25631	27032	4539	25819			25819	101342
% AVG WKDY	73.4	97.6	99.3	104.7	17.6					
% AVG WEEK	73.4	97.6	99.3	104.7	17.6					
AM Times	12:00	09:00	08:00	08:00	08:00	08:00			08:00	
AM Peaks	1527	1924	1976	2027	2075	1999			1999	
PM Times	17:00	17:00	17:00	17:00		17:00			17:00	
PM Peaks	1805	1794	1807	1879		1821			1821	

43

FB 25819
WB 25248
COMBAND 51067
FAC 193(.98)
COMB ADT 46,500

Mass Highway Department

WEEKLY SUMMARY FOR LANE 1 Starting: 5/3/2021

STA.ZNB

File: D0503004.prn City: Natick County:

Page: 1

Station #: 210050000063

Site ID: 00000000204 Location: Rte.9 WB, Btwn. Speen St. & Rte.27

Direction: WEST

TIME	MON 3	TUE 4	WED 5	THU 6	FRI 7	WKDAY AVG	SAT	SUN WEEK AVG	TOTA
01:00		95	120	128	144	122		122	487
02:00		49	57	67	66	60		60	239
03:00		42	34	48	52	44		44	176
04:00		26	30	53	24	33		33	133
05:00		70	83	70	83	76		76	306
06:00		288	268	295	281	283		283	1132
07:00		596	647	682	657	646		646	2582
08:00		1126	1134	1188	1151	1150		1150	4599
09:00		1375	1377	1394	1403	1387		1387	5549
10:00		1312	1274	1412		1333		1333	3998
11:00	1446	1526	1453	1550		1494		1494	5975
12:00	1608	1619	1624	1721		1643		1643	6572
13:00	1721	1745	1705	1784		1739		1739	6955
14:00	1692	1733	1830	1871		1782		1782	7126
15:00	2018	1904	1959	1960		1960		1960	7841
16:00	2172	2275	2147	2308		2226		2226	8902
17:00	2058	2177	2110	2163		2127		2127	8508
18:00	2144	2093	2113	2221		2143		2143	8571
19:00	1793	1691	1603	1977		1766		1766	7064
20:00	1254	1181	1149	1483		1267		1267	5067
21:00	871	870	795	929		866		866	3465
22:00	493	476	525	598		523		523	2092
23:00	310	308	356	394		342		342	1368
24:00	215	249	235	247		236		236	946
TOTALS	19795	24826	24628	26543	3861	25248		25248	99653
% AVG WKDY	78.4	98.3	97.5	105.1	15.3				
% AVG WEEK	78.4	98.3	97.5	105.1	15.3				
AM Times	12:00	12:00	12:00	12:00	09:00	12:00		12:00	
AM Peaks	1608	1619	1624	1721	1403	1643		1643	
PM Times	16:00	16:00	16:00	16:00		16:00		16:00	
PM Peaks	2172	2275	2147	2308		2226		2226	

Part 2: Turning Movement Count (TMC) Data

217891 (1) Route 9 @ California Avenue TMC - TMC

Tue May 4, 2021
Full Length (6 AM-9 AM, 3 PM-6 PM)
All Classes (Motorcycles, Lights, Single-Unit Trucks, Articulated Trucks, Buses, Pedestrians, Bicycles on Road, Bicycles on Crosswalk)

All Movements

ID: 833233, Location: 42.296951, -71.48348

Provided by: Precision Data Industries, LLC

Leg	Californ	ia Aven	ue				Worceste	er Street	(Rou	te 9)			Parking I	Lot					Worcesto	er Street	(Route 9	9)			
Direction	Southbo	ound					Westbou	nd					Northbou	ınd					Eastbour	nd				ļ	I
Time	R	T	L	U	App	Ped*	R	T	L	U	App	Ped*	R	T	L	U	Арр	Ped*	R	T	L	U	App	Ped*	Int
2021-05-04 6:00AM	23	8	54	0	85	0	159	830	0	0	989	0	6	1	6	0	13	0	6	1694	127	0	1827	0	2914
7:00AM	46	5	82	0	133	0	166	1337	0	0	1503	1	10	1	6	0	17	1	10	2005	94	5	2114	0	3767
8:00AM	38	5	107	0	150	0	184	1430	0	1	1615	0	5	0	5	0	10	0	7	1729	104	0	1840	0	3615
3:00PM	137	7	182	0	326	0	121	1938	0	0	2059	0	2	1	8	0	11	0	1	1485	31	5	1522	0	3918
4:00PM	123	3	193	0	319	3	110	2086	0	3	2199	1	6	2	5	0	13	0	6	1548	47	7	1608	0	4139
5:00PM	119	4	185	0	308	0	91	1995	0	0	2086	0	2	0	7	0	9	1	3	1605	46	5	1659	1	4062
Total	486	32	803	0	1321	3	831	9616	0	4	10451	2	31	5	37	0	73	2	33	10066	449	22	10570	1	22415
% Approach	36.8%	2.4%	60.8%	0%	_	-	8.0%	92.0%	0%	0%	-	-	42.5%	6.8%	50.7%	0%	-	-	0.3%	95.2%	4.2%	0.2%	-	_	ī -
% Total	2.2%	0.1%	3.6%	0%	5.9%	-	3.7%	42.9%	0%	0%	46.6%	-	0.1%	0%	0.2%	0%	0.3%	-	0.1%	44.9%	2.0%	0.1%	47.2%	_	_
Motorcycles	0	0	0	0	0	-	0	0	0	0	0	-	0	0	0	0	0	-	0	2	0	0	2	_	2
% Motorcycles	0%	0%	0%	0%	0%	-	0%	0%	0%	0%	0%	-	0%	0%	0% (0%	0%	-	0%	0%	0%	0%	0%		0%
Lights	439	16	764	0	1219	-	791	9351	0	4	10146	-	17	4	30	0	51	-	26	9806	409	22	10263		21679
% Lights	90.3%	50.0%	95.1%	0%	92.3%	-	95.2%	97.2%	0%	100%	97.1%	-	54.8%	80.0%	81.1%	0% (69.9%	-	78.8%	97.4%	91.1%	100%	97.1%		96.7%
Single-Unit Trucks	21	3	36	0	60	-	27	181	0	0	208	-	5	0	1	0	6	-	5	185	13	0	203		477
% Single-Unit Trucks	4.3%	9.4%	4.5%	0%	4.5%	-	3.2%	1.9%	0%	0%	2.0%	-	16.1%	0%	2.7%	0%	8.2%	-	15.2%	1.8%	2.9%	0%	1.9%		2.1%
Articulated Trucks	26	0	3	0	29	-	13	49	0	0	62	-	0	1	1	0	2	-	2	56	26	0	84		177
% Articulated Trucks	5.3%	0%	0.4%	0%	2.2%	-	1.6%	0.5%	0%	0%	0.6%	-	0%	20.0%	2.7%	0%	2.7%	-	6.1%	0.6%	5.8%	0%	0.8%		0.8%
Buses	0	13	0	0	13	-	0	35	0	0	35	-	9	0	5	0	14	-	0	17	1	0	18	-	80
% Buses	0%	40.6%	0%	0%	1.0%	-	0%	0.4%	0%	0%	0.3%	-	29.0%	0%	13.5%	0% :	19.2%	-	0%	0.2%	0.2%	0%	0.2%	-	0.4%
Bicycles on Road	0	0	0	0	0	-	0	0	0	0	0	-	0	0	0	0	0	-	0	0	0	0	0	-	0
% Bicycles on Road	0%	0%	0%	0%	0%	-	0%	0%	0%	0%	0%	-	0%	0%	0% (0%	0%	-	0%	0%	0%	0%	0%	-	0%
Pedestrians	-	-	-	-	-	3	-	-	-	-	-	2	-	-	-	-	-	2	-	-	-	-	-	1	
% Pedestrians	-	-	-	-	-	100%	-	-	-	-	-	100%	-	-	-	-	-	100%	-	-	-	-	-	100%	-
Bicycles on Crosswalk	-	-	-	-	-	0	-	-	-	-	-	0	-	-	-	-	-	0	-	-	-	-	-	0	
% Bicycles on Crosswalk	-	-	-	-	-	0%	-	-	-	-	-	0%	-	-	-	-	-	0%	-	-	-	-	-	0%	_

^{*}Pedestrians and Bicycles on Crosswalk. L: Left, R: Right, T: Thru, U: U-Turn

217891 (1) Route 9 @ California Avenue TMC - TMC

Tue May 4, 2021

AM Peak (7:15 AM - 8:15 AM)

All Classes (Motorcycles, Lights, Single-Unit Trucks, Articulated Trucks, Buses, Pedestrians, Bicycles on Road, Bicycles

on Crosswalk) All Movements

ID: 833233, Location: 42.296951, -71.48348

Provided by: Precision Data Industries, LLC (PDI)

Leg	Californi	a Avenu	e				Worceste	er Street	(Rout	e 9)			Parking l	Lot					Worceste	r Street (Route 9)				
Direction	Southbou	und					Westbou	nd					Northbou	ınd					Eastboun	d					
Time	R	T	L	U	Арр	Ped*	R	T	L	U	App	Ped*	R	T	L	U	App	Ped*	R	T	L	U	App	Ped*	Int
2021-05-04 7:15AM	1 6	2	21	0	29	0	42	325	0	0	367	0	2	0	3	0	5	0	2	509	23	2	536	0	937
7:30AM	1 6	0	15	0	21	0	33	423	0	0	456	0	3	0	1	0	4	0	2	549	30	0	581	0	1062
7:45AM	1 15	2	25	0	42	0	41	339	0	0	380	1	2	0	1	0	3	0	2	504	23	3	532	0	957
8:00AM	1 2	1	24	0	27	0	31	374	0	0	405	0	2	0	1	0	3	0	1	432	18	0	451	0	886
Tota	1 29	5	85	0	119	0	147	1461	0	0	1608	1	9	0	6	0	15	0	7	1994	94	5	2100	0	3842
% Approach	24.4%	4.2%	71.4%	0%	-	-	9.1%	90.9%	0%	0%	-	-	60.0%	0%	40.0%	0%	-	-	0.3%	95.0%	4.5%	0.2%	-	-	-
% Tota	0.8%	0.1%	2.2%	0%	3.1%	-	3.8%	38.0%	0%	0%	41.9%	-	0.2%	0%	0.2%	0%	0.4%	-	0.2%	51.9%	2.4%	0.1%	54.7%	-	
PHI	0.483	0.625	0.850	-	0.708	-	0.875	0.863	-	-	0.882	-	0.750	-	0.500	-	0.750	-	0.875	0.908	0.783	0.417	0.904	-	0.904
Motorcycles	s 0	0	0	0	0	-	0	0	0	0	0	-	0	0	0	0	0	-	0	0	0	0	0	-	0
% Motorcycles	s 0%	0%	0%	0%	0%	-	0%	0%	0%	0%	0%	-	0%	0%	0%	0%	0%	-	0%	0%	0%	0%	0%	-	0%
Lights	s 20	2	74	0	96	-	142	1403	0	0	1545	-	5	0	5	0	10	-	6	1930	86	5	2027	-	3678
% Lights	69.0%	40.0%	87.1%	0%	80.7%	-	96.6%	96.0%	0%	0%	96.1%	-	55.6%	0%	83.3%	0%	66.7%	-	85.7%	96.8%	91.5%	100%	96.5%	-	95.7%
Single-Unit Trucks	1	1	10	0	12	-	3	46	0	0	49	-	2	0	1	0	3	-	0	51	2	0	53	-	117
% Single-Unit Trucks	3.4%	20.0%	11.8%	0%	10.1%	-	2.0%	3.1%	0%	0%	3.0%	-	22.2%	0%	16.7%	0%	20.0%	-	0%	2.6%	2.1%	0%	2.5%	-	3.0%
Articulated Trucks	8	0	1	0	9	-	2	5	0	0	7	-	0	0	0	0	0	-	1	13	6	0	20	-	36
% Articulated Trucks	27.6%	0%	1.2%	0%	7.6%	-	1.4%	0.3%	0%	0%	0.4%	-	0%	0%	0%	0%	0%	-	14.3%	0.7%	6.4%	0%	1.0%	-	0.9%
Buse	s 0	2	0	0	2	-	0	7	0	0	7	-	2	0	0	0	2	-	0	0	0	0	0	-	11
% Buses	s 0%	40.0%	0%	0%	1.7%	-	0%	0.5%	0%	0%	0.4%	-	22.2%	0%	0%	0%	13.3%	-	0%	0%	0%	0%	0%	-	0.3%
Bicycles on Road	i 0	0	0	0	0	-	0	0	0	0	0	-	0	0	0	0	0	-	0	0	0	0	0	-	0
% Bicycles on Road	i 0%	0%	0%	0%	0%	-	0%	0%	0%	0%	0%	-	0%	0%	0%	0%	0%	-	0%	0%	0%	0%	0%	-	0%
Pedestrians	s -	-	-	-	-	0	-	-	-	-	-	1	-	-	-	-	-	0	-	-	-	-	-	0	
% Pedestrians	s -	-	-	-	-	-	-	-	-	-	-	100%	-	-	-	-	-	-	-	-	-	-	-	-	-
Bicycles on Crosswall	· -	-	-	-	-	0	-	-	-	-	-	0	-	-	-	-	-	0	-	-	-	-	-	0	
% Bicycles on Crosswall	-	-	-	-	-	-	-	-	-	-	-	0%	-	-	-	-	-	-	-	-	-	-	-	-	

^{*}Pedestrians and Bicycles on Crosswalk. L: Left, R: Right, T: Thru, U: U-Turn

217891 (1) Route 9 @ California Avenue TMC - TMC

Tue May 4, 2021

PM Peak (4:15 PM - 5:15 PM) - Overall Peak Hour

All Classes (Motorcycles, Lights, Single-Unit Trucks, Articulated Trucks, Buses, Pedestrians, Bicycles on Road, Bicycles

on Crosswalk)

All Movements

ID: 833233, Location: 42.296951, -71.48348

Provided by: Precision Data Industries, LLC (PDI)

																					iiiiigiid		,	,	
Leg		Californi	a Avenu	e				Worceste	r Street	(Rout	e 9)		Parking	Lot					Worcest	er Street	(Route 9)			
Direction		Southbou	ınd					Westbou	nd				Northbo	ınd					Eastbou	nd					
Time		R	T	L	U	App	Ped*	R	T	L	U	App Ped*	R	T	L	U	App	Ped*	R	T	L	U	App	Ped*	Int
202	21-05-04 4:15PM	36	0	44	0	80	0	31	551	0	0	582	2	1	2	0	5	0	3	370	16	0	389	0	1056
	4:30PM	30	0	44	0	74	1	25	523	0	0	548	2	0	2	0	4	0	3	425	9	4	441	0	1067
	4:45PM	18	3	39	0	60	1	31	513	0	0	544 (2	0	1	0	3	0	0	387	17	2	406	0	1013
	5:00PM	42	0	55	0	97	0	23	482	0	0	505 (0	0	0	0	0	0	1	424	11	0	436	0	1038
	Total	126	3	182	0	311	2	110	2069	0	0	2179	6	1	5	0	12	0	7	1606	53	6	1672	0	4174
	% Approach	40.5%	1.0%	58.5%	0%	-	-	5.0%	95.0%	0%	0%	-	50.0%	8.3%	41.7%	0%	-	-	0.4%	96.1%	3.2%	0.4%	-	-	
	% Total	3.0%	0.1%	4.4%	0%	7.5%	-	2.6%	49.6%	0%	0%	52.2%	0.1%	0%	0.1%	0%	0.3%	-	0.2%	38.5%	1.3%	0.1%	40.1%	-	
	PHF	0.750	0.250	0.827	-	0.802	-	0.887	0.939	-	-	0.936	0.750	0.250	0.625	-	0.600	-	0.583	0.945	0.779	0.375	0.948	-	0.978
	Motorcycles	0	0	0	0	0	-	0	0	0	0	0	. 0	0	0	0	0	-	0	1	0	0	1	-	1
	% Motorcycles	0%	0%	0%	0%	0%	-	0%	0%	0%	0%	0%	- 0%	0%	0%	0%	0%	-	0%	0.1%	0%	0%	0.1%	-	0%
	Lights	120	1	180	0	301	-	104	2029	0	0	2133	- 4	1	4	0	9	-	7	1582	49	6	1644		4087
	% Lights	95.2%	33.3%	98.9%	0%	96.8%	-	94.5%	98.1%	0%	0%	97.9%	66.7%	100%	80.0%	0%	75.0%	-	100%	98.5%	92.5%	100%	98.3%		97.9%
Si	ingle-Unit Trucks	2	0	1	0	3	-	4	25	0	0	29	. 0	0	0	0	0	-	0	14	0	0	14		46
% Si	ingle-Unit Trucks	1.6%	0%	0.5%	0%	1.0%	-	3.6%	1.2%	0%	0%	1.3%	- 0%	0%	0%	0%	0%	-	0%	0.9%	0%	0%	0.8%		1.1%
A	articulated Trucks	4	0	1	0	5	-	2	11	0	0	13	. 0	0	0	0	0	-	0	7	4	0	11		29
% A	articulated Trucks	3.2%	0%	0.5%	0%	1.6%	-	1.8%	0.5%	0%	0%	0.6%	- 0%	0%	0%	0%	0%	-	0%	0.4%	7.5%	0%	0.7%		0.7%
	Buses	0	2	0	0	2	-	0	4	0	0	4	- 2	0	1	0	3	-	0	2	0	0	2	-	11
	% Buses	0%	66.7%	0%	0%	0.6%	-	0%	0.2%	0%	0%	0.2%	33.3%	0%	20.0%	0%	25.0%	-	0%	0.1%	0%	0%	0.1%	-	0.3%
]	Bicycles on Road	0	0	0	0	0	-	0	0	0	0	0 -	0	0	0	0	0	-	0	0	0	0	0	-	0
% I	Bicycles on Road	0%	0%	0%	0%	0%	-	0%	0%	0%	0%	0%	0%	0%	0%	0%	0%	-	0%	0%	0%	0%	0%	-	0%
	Pedestrians	-	-	-	-	-	2	-	-	-	-	- (-	-	-	-	-	0	-	-	-	-	-	0	
	% Pedestrians	-	-	-	-	-	100%	-	-	-	-	-	-	-	-	-	-	-	-	-	-	-	-	-	-
Bicyc	cles on Crosswalk	-	-	-	-	-	0	-	-	-	-	- (-	-	-	-	-	0	-	-	-	-	-	0	
% Bicyc	cles on Crosswalk	-	-	-	-	-	0%	-	-	-	-	-		-	-	-	-	-	-	-	-	-	-	-	

^{*}Pedestrians and Bicycles on Crosswalk. L: Left, R: Right, T: Thru, U: U-Turn

217891 (2) Route 9 @ Country Club Lane TMC - TMC

Tue May 4, 2021
Full Length (6 AM-9 AM, 3 PM-6 PM)
All Classes (Motorcycles, Lights, Single-Unit Trucks, Articulated Trucks, Buses, Pedestrians, Bicycles on Road, Bicycles on Crosswalk)

All Movements

ID: 833236, Location: 42.293977, -71.46724

Provided by: Precision Data Industries, LLC

Leg	Worcester Ro	ad (Route 9)			Country Club	Lane				Worcester Ro	ad (Route 9)	1			
Direction	Westbound					Northbound					Eastbound					
Time	T	L	U	Арр	Ped*	R	L	U	Арр	Ped*	R	T	U	Арр	Ped*	Int
2021-05-04 6:00AM	602	30	4	636	0	54	207	0	261	0	144	1285	20	1449	0	2346
7:00AM	1041	41	16	1098	0	90	326	0	416	0	284	1544	26	1854	0	3368
8:00AM	960	47	19	1026	0	67	275	0	342	0	388	1399	35	1822	0	3190
3:00PM	1353	92	40	1485	0	68	311	0	379	0	316	1258	34	1608	0	3472
4:00PM	1578	104	53	1735	0	87	338	0	425	0	292	1292	31	1615	0	3775
5:00PM	1412	118	59	1589	0	99	325	2	426	0	331	1268	42	1641	0	3656
Total	6946	432	191	7569	0	465	1782	2	2249	0	1755	8046	188	9989	0	19807
% Approach	91.8%	5.7%	2.5%	-	-	20.7%	79.2%	0.1%	-		17.6%	80.5%	1.9%	-	-	-
% Total	35.1%	2.2%	1.0%	38.2%	-	2.3%	9.0%	0%	11.4%		8.9%	40.6%	0.9%	50.4%	-	
Motorcycles	0	0	0	0	-	0	1	0	1		0	3	0	3	-	4
% Motorcycles	0%	0%	0%	0%	-	0%	0.1%	0%	0%		0%	0%	0%	0%	-	0%
Lights	6752	408	190	7350	-	425	1738	2	2165		1719	7775	182	9676	-	19191
% Lights	97.2%	94.4%	99.5%	97.1%	-	91.4%	97.5%	100%	96.3%		97.9%	96.6%	96.8%	96.9%	-	96.9%
Single-Unit Trucks	133	9	1	143	-	8	31	0	39		25	196	4	225	-	407
% Single-Unit Trucks	1.9%	2.1%	0.5%	1.9%	-	1.7%	1.7%	0%	1.7%		1.4%	2.4%	2.1%	2.3%	-	2.1%
Articulated Trucks	47	0	0	47	-	0	0	0	0		2	53	2	57	-	104
% Articulated Trucks	0.7%	0%	0%	0.6%	-	0%	0%	0%	0%		0.1%	0.7%	1.1%	0.6%	-	0.5%
Buses	14	15	0	29	-	32	12	0	44		. 9	19	0	28	-	101
% Buses	0.2%	3.5%	0%	0.4%	-	6.9%	0.7%	0%	2.0%		0.5%	0.2%	0%	0.3%	-	0.5%
Bicycles on Road	. 0	0	0	0	-	0	0	0	0		0	0	0	0	-	0
% Bicycles on Road	0%	0%	0%	0%	-	0%	0%	0%	0%		0%	0%	0%	0%	-	0%
Pedestrians	-	-	-	-	0	-	-	-	-	0	-	-	-	-	0	
% Pedestrians	-	-	-	-	-	-	-	-	-		-	-	-	-	-	
Bicycles on Crosswalk	-	-	-	-	0	-	-	-	-	0	-	-	-	-	0	
% Bicycles on Crosswalk	-	-	-	-	_	-	-	-	-		-	-	-	-	-	-

^{*}Pedestrians and Bicycles on Crosswalk. L: Left, R: Right, T: Thru, U: U-Turn

217891 (2) Route 9 @ Country Club Lane TMC - TMC

Tue May 4, 2021

AM Peak (7:30 AM - 8:30 AM)
All Classes (Motorcycles, Lights, Single-Unit Trucks, Articulated Trucks, Buses, Pedestrians, Bicycles on Road, Bicycles

on Crosswalk)

All Movements

ID: 833236, Location: 42.293977, -71.46724

Provided by: Precision Data Industries, LLC (PDI)

	N.7 . D	1.00 . 0				lo . 61.1	·				k., p					1702, 03
Leg	Worcester Ro	ad (Route 9)				Country Club	Lane				Worcester Ro	ad (Route 9)				
Direction	Westbound					Northbound					Eastbound					
Гіте	T	L	U	Арр	Ped*		L	U	Арр	Ped*	R	T	U	App	Ped*	
2021-05-04 7:30AM	297	5	7	309	0	26	96	0	122	0	63	424	6	493	0	924
7:45AM	251	12	2	265	0	20	84	0	104	0	104	386	5	495	0	864
8:00AM	262	14	6	282	0	14	66	0	80	0	97	318	2	417	0	779
8:15AM	260	14	8	282	0	21	66	0	87	0	70	380	6	456	0	825
Total	1070	45	23	1138	0	81	312	0	393	0	334	1508	19	1861	0	3392
% Approach	94.0%	4.0%	2.0%	-	-	20.6%	79.4%	0%	-	-	17.9%	81.0%	1.0%	-	-	-
% Total	31.5%	1.3%	0.7%	33.5%	-	2.4%	9.2%	0%	11.6%	-	9.8%	44.5%	0.6%	54.9%	-	-
PHF	0.901	0.804	0.719	0.921	-	0.779	0.813	-	0.805	-	0.803	0.889	0.792	0.940	-	0.918
Motorcycles	0	0	0	0	-	0	0	0	0	-	0	0	0	0	-	0
% Motorcycles	0%	0%	0%	0%	-	0%	0%	0%	0%	-	0%	0%	0%	0%	-	0%
Lights	1036	40	22	1098	-	75	304	0	379	-	329	1444	19	1792	-	3269
% Lights	96.8%	88.9%	95.7%	96.5%	-	92.6%	97.4%	0%	96.4%	-	98.5%	95.8%	100%	96.3%	-	96.4%
Single-Unit Trucks	25	1	1	27	-	0	6	0	6	-	3	52	0	55	-	88
% Single-Unit Trucks	2.3%	2.2%	4.3%	2.4%	-	0%	1.9%	0%	1.5%	-	0.9%	3.4%	0%	3.0%	-	2.6%
Articulated Trucks	3	0	0	3	-	0	0	0	0	-	0	10	0	10	-	13
% Articulated Trucks	0.3%	0%	0%	0.3%	-	0%	0%	0%	0%	-	0%	0.7%	0%	0.5%	-	0.4%
Buses	6	4	0	10	-	6	2	0	8	-	2	2	0	4	-	22
% Buses	0.6%	8.9%	0%	0.9%	-	7.4%	0.6%	0%	2.0%	-	0.6%	0.1%	0%	0.2%	-	0.6%
Bicycles on Road	0	0	0	0	-	0	0	0	0	-	0	0	0	0	-	0
% Bicycles on Road	0%	0%	0%	0%	-	0%	0%	0%	0%	-	0%	0%	0%	0%	-	0%
Pedestrians	-	-	-	-	0	-	-	-	-	0	-	-	-	-	0	
% Pedestrians	-	-	-	-	-	-	-	-	-	-	-	-	-	-	-	-
Bicycles on Crosswalk	-	-	-	-	0	-	-	-	-	0	-	-	-	-	0	
% Bicycles on Crosswalk	-	-	-	-		-	-	-	-		-	-	-	-	-	

^{*}Pedestrians and Bicycles on Crosswalk. L: Left, R: Right, T: Thru, U: U-Turn

217891 (2) Route 9 @ Country Club Lane TMC - TMC

Tue May 4, 2021

PM Peak (4:15 PM - 5:15 PM) - Overall Peak Hour

All Classes (Motorcycles, Lights, Single-Unit Trucks, Articulated Trucks, Buses, Pedestrians, Bicycles on Road, Bicycles

on Crosswalk)

All Movements

ID: 833236, Location: 42.293977, -71.46724

Provided by: Precision Data Industries, LLC (PDI)

						1									, -	1702, 03
-	Worcester Ro	ad (Route 9)			Country Club	Lane				Worcester Ro	ad (Route 9))			1
rirection	Westbound					Northbound					Eastbound					
ime	T	L	U	App	Ped*	R	L	U	App	Ped*	R	T	U	App	Ped*	
2021-05-04 4:15PM	429	24	15	468	0	17	81	0	98	0	69	324	8	401	0	967
4:30PM	411	21	12	444	0	24	70	0	94	0	95	318	5	418	0	956
4:45PM	363	29	12	404	0	23	81	0	104	0	72	347	9	428	0	936
5:00PM	362	24	14	400	0	33	90	1	124	0	82	313	10	405	0	929
Total	1565	98	53	1716	0	97	322	1	420	0	318	1302	32	1652	0	3788
% Approach	91.2%	5.7%	3.1%	-	-	23.1%	76.7%	0.2%	-	-	19.2%	78.8%	1.9%	-	-	_
% Total	41.3%	2.6%	1.4%	45.3%	-	2.6%	8.5%	0%	11.1%	-	8.4%	34.4%	0.8%	43.6%	-	-
PHF	0.912	0.845	0.883	0.917	-	0.735	0.894	0.250	0.847	-	0.837	0.938	0.800	0.965	-	0.979
Motorcycles	0	0	0	0	-	0	1	0	1	-	0	1	0	1	-	2
% Motorcycles	0%	0%	0%	0%	-	0%	0.3%	0%	0.2%	-	0%	0.1%	0%	0.1%	-	0.1%
Lights	1538	94	53	1685	-	93	311	1	405	-	311	1274	32	1617	-	3707
% Lights	98.3%	95.9%	100%	98.2%	-	95.9%	96.6%	100%	96.4%	-	97.8%	97.8%	100%	97.9%	-	97.9%
Single-Unit Trucks	18	3	0	21	-	2	8	0	10	-	4	18	0	22	-	53
% Single-Unit Trucks	1.2%	3.1%	0%	1.2%	-	2.1%	2.5%	0%	2.4%	-	1.3%	1.4%	0%	1.3%	-	1.4%
Articulated Trucks	8	0	0	8	-	0	0	0	0	-	1	7	0	8	-	16
% Articulated Trucks	0.5%	0%	0%	0.5%	-	0%	0%	0%	0%	-	0.3%	0.5%	0%	0.5%	-	0.4%
Buses	1	1	0	2	-	2	2	0	4	-	2	2	0	4	-	10
% Buses	0.1%	1.0%	0%	0.1%	-	2.1%	0.6%	0%	1.0%	-	0.6%	0.2%	0%	0.2%	-	0.3%
Bicycles on Road	0	0	0	0	-	0	0	0	0	-	0	0	0	0	-	0
% Bicycles on Road	0%	0%	0%	0%	-	0%	0%	0%	0%	-	0%	0%	0%	0%	-	0%
Pedestrians	-	-	-	-	0	-	-	-	-	0	-	-	-	-	0	
% Pedestrians	-	-	-	-	-	-	-	-	-	-	-	-	-	-	-	-
Bicycles on Crosswalk	-	-	-	-	0	-	-	-	-	0	-	-	-	-	0	
% Bicycles on Crosswalk	-	-	-	-	-	-	-	-	-	-	-	-	-	-	-	-

^{*}Pedestrians and Bicycles on Crosswalk. L: Left, R: Right, T: Thru, U: U-Turn

Tue May 4, 2021

Full Length (6 AM-9 AM, 3 PM-6 PM)

All Classes (Motorcycles, Lights, Single-Unit Trucks, Articulated Trucks, Buses, Pedestrians, Bicycles on Road, Bicycles on Crosswalk)

All Movements

ID: 833240, Location: 42.298112, -71.449742

Provided by: Precision Data Industries, LLC (PDI) 46 Morton Street,

Framingham, MA, MA, 01702, US

Leg	Temple S	treet							Old Word	ester Roa	d						Word	ester	Road	(Route 9)			
Direction	Southbou	nd							Southwest	bound							West	bound	I					
Time	HR	R	T	L	HL	U	App	Ped*	HR	R	BR	BL	HL	U	App	Ped*	HR	R	BR	T	L	U	App	Ped*
2021-05-04 6:00AN	1 0	7	38	94	0	0	139	0	18	2	0	30	25	0	75	0	0	0	0	574	0	0	574	0
7:00AN	1 4	16	72	165	0	0	257	2	37	15	0	56	53	0	161	1	0	0	0	956	0	0	956	3
8:00AN	1 4	17	88	184	0	0	293	0	65	15	0	87	62	0	229	0	0	0	0	980	0	0	980	4
3:00PM	1 7	21	111	138	0	0	277	0	116	26	0	195	115	0	452	7	0	0	0	1426	0	0	1426	7
4:00PN	1 8	33	92	111	0	0	244	0	96	33	0	177	117	0	423	4	0	0	0	1549	0	0	1549	5
5:00PN	1 8	25	116	141	0	0	290	0	98	24	1	225	123	0	471	1	0	0	0	1436	0	0	1436	6
Tota	l 31	119	517	833	0	0	1500	2	430	115	1	770	495	0	1811	13	0	0	0	6921	0	0	6921	25
% Approac	2.1%	7.9%	34.5%	55.5%	0%	0%	-	-	23.7%	6.4%	0.1%	42.5%	27.3%	0%	-	-	0%	0%	0%	100%	0%	0%	-	-
% Tota	0.2%	0.6%	2.5%	4.0%	0%	0%	7.3%	-	2.1%	0.6%	0%	3.7%	2.4%	0%	8.8%	-	0%	0%	0%	33.5%	0%	0%	33.5%	-
Motorcycle	s 0	0	0	0	0	0	0	-	0	0	0	0	0	0	0	-	0	0	0	0	0	0	0	-
% Motorcycle	s 0%	0%	0%	0%	0%	0%	0%	-	0%	0%	0%	0%	0%	0%	0%	-	0%	0%	0%	0%	0%	0%	0%	-
Light	30	119	500	823	0	0	1472	-	422	110	1	755	474	0	1762	-	0	0	0	6715	0	0	6715	-
% Light	96.8%	100%	96.7%	98.8%	0%	0%	98.1%	-	98.1%	95.7%	100%	98.1%	95.8%	0%	97.3%	-	0%	0%	0%	97.0%	0%	0%	97.0%	-
Single-Unit Truck	0	0	9	9	0	0	18	-	4	1	0	9	15	0	29	-	0	0	0	138	0	0	138	-
% Single-Unit Trucks	0%	0%	1.7%	1.1%	0%	0%	1.2%	-	0.9%	0.9%	0%	1.2%	3.0%	0%	1.6%	-	0%	0%	0%	2.0%	0%	0%	2.0%	-
Articulated Truck	0	0	1	0	0	0	1	-	1	0	0	2	3	0	6	-	0	0	0	47	0	0	47	-
% Articulated Truck	0%	0%	0.2%	0%	0%	0%	0.1%	-	0.2%	0%	0%	0.3%	0.6%	0%	0.3%	-	0%	0%	0%	0.7%	0%	0%	0.7%	-
Buse	s 1	0	7	1	0	0	9	-	3	3	0	4	3	0	13	-	0	0	0	21	0	0	21	-
% Buse	3.2%	0%	1.4%	0.1%	0%	0%	0.6%	-	0.7%	2.6%	0%	0.5%	0.6%	0%	0.7%	-	0%	0%	0%	0.3%	0%	0%	0.3%	-
Bicycles on Road	i 0	0	0	0	0	0	0	-	0	1	0	0	0	0	1	-	0	0	0	0	0	0	0	-
% Bicycles on Road	i 0%	0%	0%	0%	0%	0%	0%	-	0%	0.9%	0%	0%	0%	0%	0.1%	-	0%	0%	0%	0%	0%	0%	0%	-
Pedestrian		-	-	-	-	-	-	2	-	-	-	-	-	-	-	12	-	-	-	-	-	-	-	24
% Pedestrian	-	-	-	-	-	-	- 1	100%	-	-	-	-	-	-	-	92.3%	-	-	-	-	-	-	-	96.0%
Bicycles on Crosswall	-	-	-	-	-	-	-	0	-	-	-	-	-	-	-	1	-	-	-	-	-	-	-	1
% Bicycles on Crosswall	-	-	-	-	-	-	-	0%	-	-	-	-	-	-	-	7.7%	-	-	-	-	-	-	-	4.0%

^{*}Pedestrians and Bicycles on Crosswalk. BL: Bear left, BR: Bear right, HL: Hard left, HR: Hard right, L: Left, R: Right, T: Thru, U: U-Turn

Tue May 4, 2021

Full Length (6 AM-9 AM, 3 PM-6 PM)

All Classes (Motorcycles, Lights, Single-Unit Trucks, Articulated Trucks, Buses, Pedestrians, Bicycles on Road, Bicycles

on Crosswalk)

All Movements

ID: 833240, Location: 42.298112, -71.449742

Provided by: Precision Data Industries, LLC (PDI)

Leg	Temple Stre	oot						Worceste	ar Doad (Pout	a 0)					Old Wor	castar Do	nad.						
Direction	Northbound							Eastbour	,	Roun	<i>C 3)</i>					Southeas		du						ı
Time	R Bl		T I	BL	L U	Арр	Ped*	R		BL	L	HL	U	App	Ped*	HR	BR	BL	L	HL	U	Арр	Ped*	Int
2021-05-04 6:00AM	54	0	29	0 :	5 0	158	0	71	1270	0	14	3	16	1374	0	0	3	19	0	6	0	28	0	2348
7:00AM	65	0	90	2 9	9 0	256	0	62	1417	0	35	3	17	1534	0	1	8	27	0	12	0	48	1	3212
8:00AM	67	0 1	20	6 9	1 0	284	3	78	1335	0	34	5	20	1472	0	3	12	27	0	4	0	46	0	3304
3:00PM	66	0 1	30	12 12	3 0	331	1	88	1145	0	48	5	32	1318	0	2	9	15	0	13	0	39	0	3843
4:00PM	62	0 1	40	7 15	0 0	359	1	104	1214	0	36	8	15	1377	0	2	7	24	0	7	0	40	0	3992
5:00PM	63	0 1	56	11 14	0 0	370	2	113	1174	0	46	7	8	1348	0	1	14	17	0	4	0	36	1	3951
Total	377	0 6	65	38 6	'8 O	1758	7	516	7555	0	213	31	108	8423	0	9	53	129	0	46	0	237	2	20650
% Approach	21.4% 09	6 37.8	3% 2.2	% 38.6	% 0%	-	-	6.1%	89.7%	0%	2.5%	0.4%	1.3%	-	-	3.8%	22.4%	54.4% ()%	19.4% (0%	-	-	
% Total	1.8% 09	6 3.2	% 0.2	% 3.3	% 0%	8.5%	-	2.5%	36.6%	0%	1.0%	0.2%	0.5%	40.8%	-	0%	0.3%	0.6% ()%	0.2% (0%	1.1%	-	
Motorcycles	0	0	0	0	0 0	0	-	0	3	0	0	0	0	3	-	0	0	0	0	0	0	0	-	3
% Motorcycles	0% 09	6 ()% ()% 0	% 0%	0%	-	0%	0%	0%	0%	0%	0%	0%	-	0%	0%	0% ()%	0% (0%	0%	-	0%
Lights	372	0 6	46	35 69	5 0	1708	-	496	7295	0	202	29	108	8130	-	7	49	129	0	43	0	228	-	20015
% Lights	98.7% 09	6 97.1	% 92.1	% 96.6	% 0%	97.2%	-	96.1%	96.6%	0%	94.8%	93.5%	100%	96.5%	-	77.8%	92.5%	100% ()%	93.5% (0%	96.2%	-	96.9%
Single-Unit Trucks	4	0	9	1 :	1 0	25	-	9	182	0	4	0	0	195	-	0	1	0	0	1	0	2	-	407
% Single-Unit Trucks	1.1% 09	6 1.4	% 2.6	% 1.6	% 0%	1.4%	-	1.7%	2.4%	0%	1.9%	0%	0%	2.3%	-	0%	1.9%	0% ()%	2.2% (0%	0.8%	-	2.0%
Articulated Trucks	0	0	1	0	0 0	1	-	0	45	0	0	0	0	45	-	0	0	0	0	0	0	0	-	100
% Articulated Trucks	0% 09	6 0.2	!% (0% 0	% 0%	0.1%	-	0%	0.6%	0%	0%	0%	0%	0.5%	-	0%	0%	0% ()%	0% (0%	0%	-	0.5%
Buses	1	0	9	2	.2 0	24	-	11	30	0	7	2	0	50	-	2	3	0	0	1	0	6	-	123
% Buses	0.3% 09	6 1.4	% 5.3	% 1.8	% 0%	1.4%	-	2.1%	0.4%	0%	3.3%	6.5%	0%	0.6%	-	22.2%	5.7%	0% ()%	2.2% (0%	2.5%	-	0.6%
Bicycles on Road	0	0	0	0	0 0	0	-	0	0	0	0	0	0	0	-	0	0	0	0	1	0	1	-	2
% Bicycles on Road	0% 09	6 ()% ()% 0	% 0%	0%	-	0%	0%	0%	0%	0%	0%	0%	-	0%	0%	0% ()%	2.2% (0%	0.4%	-	0%
Pedestrians	-	-	-	-		-	7	-	-	-	-	-	-	-	0	-	-	-	-	-	-	-	2	
% Pedestrians	-	-	-	-		-	100%	-	-	-	-	-	-	-	-	-	-	-	-	-	-	-	100%	
Bicycles on Crosswalk	-	-	-	-		-	0	-	-	-	-	-	-	-	0	-	-	-	-	-	-	-	0	
% Bicycles on Crosswalk	-	-	-	-		-	0%	-	-	-	-	-	-	-	-	-	-	-	-	-	-	-	0%	

^{*}Pedestrians and Bicycles on Crosswalk. BL: Bear left, BR: Bear right, HL: Hard left, HR: Hard right, L: Left, R: Right, T: Thru, U: U-Turn

Tue May 4, 2021

AM Peak (7:30 AM - 8:30 AM)
All Classes (Motorcycles, Lights, Single-Unit Trucks, Articulated Trucks, Buses, Pedestrians, Bicycles on Road, Bicycles

on Crosswalk)

All Movements

ID: 833240, Location: 42.298112, -71.449742

Provided by: Precision Data Industries, LLC (PDI)

Leg	Temple S	treet						Old Worce	ester Road	1						Word	ester	Road	(Route 9)				
Direction	Southbou							Southwest								Westl			, ,,,,				
Time	HR	R	T	L	HL U	Арр	Ped*	HR	R	BR	BL	HL	U	Арр	Ped*	HR	R	BR	T	L	U	App	Ped*
2021-05-04 7:30AN	A 2	4	18	46	0 0	70	1	11	8	0	15	19	0	53	0	0	0	0	251	0	0	251	0
7:45AN	A 2	1	24	44	0 0	71	0	14	3	0	17	18	0	52	1	0	0	0	259	0	0	259	2
8:00AN	<i>I</i> 0	4	16	47	0 0	67	0	9	7	0	25	15	0	56	0	0	0	0	288	0	0	288	0
8:15AN	<i>I</i> 0	7	23	58	0 0	88	0	17	6	0	23	16	0	62	0	0	0	0	229	0	0	229	0
Tota	ıl 4	16	81	195	0 0	296	1	51	24	0	80	68	0	223	1	0	0	0	1027	0	0	1027	2
% Approac	h 1.4%	5.4%	27.4%	65.9%	0% 0%	-	-	22.9%	10.8%	0%	35.9%	30.5%	0%	-	-	0%	0%	0%	100%	0%	0%	-	-
% Tota	d 0.1%	0.5%	2.4%	5.7%	0% 0%	8.7%	-	1.5%	0.7%	0%	2.4%	2.0%	0%	6.6%	-	0%	0%	0%	30.2%	0%	0%	30.2%	-
PH	F 0.500	0.571	0.844	0.841		0.841	-	0.750	0.750	-	0.800	0.895	-	0.899	-	-	-	-	0.891	-	-	0.891	-
Motorcycle	s 0	0	0	0	0 0	0	-	0	0	0	0	0	0	0	-	0	0	0	0	0	0	0	-
% Motorcycle	s 0%	0%	0%	0%	0% 0%	0%	-	0%	0%	0%	0%	0%	0%	0%	-	0%	0%	0%	0%	0%	0%	0%	-
Light	s 3	16	79	192	0 0	290	-	50	22	0	75	61	0	208	-	0	0	0	988	0	0	988	-
% Light	s 75.0%	100%	97.5%	98.5%	0% 0%	98.0%	-	98.0%	91.7%	0%	93.8%	89.7%	0%	93.3%	-	0%	0%	0%	96.2%	0%	0%	96.2%	-
Single-Unit Truck	s 0	0	0	3	0 0	3	-	0	0	0	3	4	0	7	-	0	0	0	29	0	0	29	-
% Single-Unit Truck	s 0%	0%	0%	1.5%	0% 0%	1.0%	-	0%	0%	0%	3.8%	5.9%	0%	3.1%	-	0%	0%	0%	2.8%	0%	0%	2.8%	-
Articulated Truck	s 0	0	0	0	0 0	0	-	0	0	0	0	1	0	1	-	0	0	0	4	0	0	4	-
% Articulated Truck	s 0%	0%	0%	0%	0% 0%	0%	-	0%	0%	0%	0%	1.5%	0%	0.4%	-	0%	0%	0%	0.4%	0%	0%	0.4%	-
Buse	s 1	0	2	0	0 0	3	-	1	2	0	2	2	0	7	-	0	0	0	6	0	0	6	
% Buse	s 25.0%	0%	2.5%	0%	0% 0%	1.0%	-	2.0%	8.3%	0%	2.5%	2.9%	0%	3.1%	-	0%	0%	0%	0.6%	0%	0%	0.6%	
Bicycles on Roa			0	0	0 0	0	-	0	0	0	0	0	0	0	-	0	0	0	0	0	0	0	
% Bicycles on Roa	d 0%	0%	0%	0%	0% 0%	0%	-	0%	0%	0%	0%	0%	0%	0%	-	0%	0%	0%	0%	0%	0%	0%	
Pedestrian	s -	-	-	-		-	1	-	-	-	-	-	-	-	1	-	-	-	-	-	-	-	2
% Pedestrian	s -	-	-	-		-	100%	-	-	-	-	-	-	-	100%	-	-	-	-	-	-	-	100%
Bicycles on Crosswal	k -	-	-	-		-	0	-	-	-	-	-	-	-	0	-	-	-	-	-	-	-	0
% Bicycles on Crosswal	k -	-	-	-		-	0%	-	-	-	-	-	-	-	0%	-	-	-	-	-	-	-	0%

^{*}Pedestrians and Bicycles on Crosswalk. BL: Bear left, BR: Bear right, HL: Hard left, HR: Hard right, L: Left, R: Right, T: Thru, U: U-Turn

Tue May 4, 2021

AM Peak (7:30 AM - 8:30 AM)

All Classes (Motorcycles, Lights, Single-Unit Trucks, Articulated Trucks, Buses, Pedestrians, Bicycles on Road, Bicycles

on Crosswalk)

All Movements

ID: 833240, Location: 42.298112, -71.449742

Provided by: Precision Data Industries, LLC (PDI)

L									l														-		
0	Temple St								Worceste	,	Rout	e 9)					Old Wor		oad						
	Northbour								Eastbour								Southeas							\longrightarrow	
Time	RI	BR	T	BL	L	U		Ped*	R		BL	L	HL	U		Ped*		BR	BL		HL	U	App	Ped*	
2021-05-04 7:30AM	16	0	20	0	35	0	71	0	15	364	0	8	3	5	395	0	0	1	7	0	2	0	10	1	850
7:45AM	24	0	34	0	16	0	74	0	17	347	0	11	0	3	378	0	1	5	9	0	5	0	20	0	854
8:00AM	14	0	19	1	20	0	54	0	21	372	0	12	0	5	410	0	1	4	4	0	1	0	10	0	885
8:15AM	19	0	23	3	25	0	70	0	20	315	0	8	2	7	352	0	2	3	9	0	0	0	14	0	815
Total	73	0	96	4	96	0	269	0	73	1398	0	39	5	20	1535	0	4	13	29	0	8	0	54	1	3404
% Approach	27.1% (0%	35.7%	1.5%	35.7%	0%	-	-	4.8%	91.1%	0%	2.5%	0.3%	1.3%	-	-	7.4%	24.1%	53.7%	0%	14.8%	0%	-	-	-
% Total	2.1% (0%	2.8%	0.1%	2.8%	0%	7.9%	-	2.1%	41.1%	0%	1.1%	0.1%	0.6%	45.1%	-	0.1%	0.4%	0.9%	0%	0.2%	0%	1.6%	-	
PHF	0.760	-	0.706	0.333	0.686	-	0.909	-	0.869	0.940	-	0.813	0.417	0.714	0.936	-	0.500	0.650	0.806	-	0.400	-	0.675	-	0.962
Motorcycles	0	0	0	0	0	0	0	-	0	0	0	0	0	0	0	-	0	0	0	0	0	0	0	-	0
% Motorcycles	0% (0%	0%	0%	0%	0%	0%	-	0%	0%	0%	0%	0%	0%	0%	-	0%	0%	0%	0%	0% (0%	0%	-	0%
Lights	71	0	94	3	90	0	258	-	70	1337	0	37	4	20	1468	-	3	12	29	0	8	0	52	-	3264
% Lights	97.3% (0%	97.9%	75.0%	93.8%	0%	95.9%	-	95.9%	95.6%	0%	94.9%	80.0%	100%	95.6%	-	75.0%	92.3%	100%	0%	100%	0%	96.3%	-	95.9%
Single-Unit Trucks	1	0	1	1	2	0	5	-	2	49	0	1	0	0	52	-	0	0	0	0	0	0	0	-	96
% Single-Unit Trucks	1.4% (0%	1.0%	25.0%	2.1%	0%	1.9%	-	2.7%	3.5%	0%	2.6%	0%	0%	3.4%	-	0%	0%	0%	0%	0% (0%	0%	-	2.8%
Articulated Trucks	0	0	0	0	0	0	0	-	0	8	0	0	0	0	8	-	0	0	0	0	0	0	0	-	13
% Articulated Trucks	0% (0%	0%	0%	0%	0%	0%	-	0%	0.6%	0%	0%	0%	0%	0.5%	-	0%	0%	0%	0%	0% (0%	0%	-	0.4%
Buses	1	0	1	0	4	0	6	-	1	4	0	1	1	0	7	-	1	1	0	0	0	0	2	-	31
% Buses	1.4% (0%	1.0%	0%	4.2%	0%	2.2%	-	1.4%	0.3%	0%	2.6%	20.0%	0%	0.5%	-	25.0%	7.7%	0%	0%	0% (0%	3.7%	-	0.9%
Bicycles on Road	0	0	0	0	0	0	0	-	0	0	0	0	0	0	0	-	0	0	0	0	0	0	0	-	0
% Bicycles on Road	0% (0%	0%	0%	0%	0%	0%	-	0%	0%	0%	0%	0%	0%	0%	-	0%	0%	0%	0%	0% (0%	0%	-	0%
Pedestrians	-	-	-	-	-	-	-	0	-	-	-	-	-	-	-	0	-	-	-	-	-	-	-	1	
% Pedestrians	-	-	-	-	-	-	-	-	-	-	-	-	-	-	-	-	-	-	-	-	-	-	-	100%	-
Bicycles on Crosswalk	-	-	-	-	-	-	-	0	-	-	-	-	-	-	-	0	-	-	-	-	-	-	-	0	
% Bicycles on Crosswalk	-	-	-	-	-	-	-	-	-	-	-	-	-	-	-	-	-	-	-	-	-	-	-	0%	

^{*}Pedestrians and Bicycles on Crosswalk. BL: Bear left, BR: Bear right, HL: Hard left, HR: Hard right, L: Left, R: Right, T: Thru, U: U-Turn

Tue May 4, 2021

PM Peak (4:45 PM - 5:45 PM) - Overall Peak Hour All Classes (Motorcycles, Lights, Single-Unit Trucks, Articulated Trucks, Buses, Pedestrians, Bicycles on Road, Bicycles on Crosswalk)

All Movements

ID: 833240, Location: 42.298112, -71.449742

Provided by: Precision Data Industries, LLC (PDI) 46 Morton Street,

Framingham, MA, MA, 01702, US

l.	len 1								0117.7								v . v							
Leg	Temple S								Old Worc		1									(Route 9)				
Direction	Southbou								Southwest								Westl							
Time	HR	R	T	L	HL	U	App	Ped*	HR	R	BR	BL	HL	U	App	Ped*	HR	R	BR	T	L	U	App	Ped*
2021-05-04 4:45PM	1 3	7	24	35	0	0	69	0	23	8	0	37	38	0	106	0	0	0	0	390	0	0	390	1
5:00PM	1 2	4	30	44	0	0	80	0	25	3	1	44	32	0	105	1	0	0	0	341	0	0	341	2
5:15PM	5	4	35	33	0	0	77	0	24	7	0	70	41	0	142	0	0	0	0	363	0	0	363	0
5:30PM	0	10	31	28	0	0	69	0	28	8	0	58	23	0	117	0	0	0	0	382	0	0	382	1
Total	10	25	120	140	0	0	295	0	100	26	1	209	134	0	470	1	0	0	0	1476	0	0	1476	4
% Approach	3.4%	8.5%	40.7%	47.5%	0%	0%	-	-	21.3%	5.5%	0.2%	44.5%	28.5%	0%	-	-	0%	0%	0%	100%	0%	0%	-	-
% Total	0.2%	0.6%	3.0%	3.5%	0%	0%	7.3%	-	2.5%	0.6%	0%	5.2%	3.3%	0%	11.7%	-	0%	0%	0%	36.7%	0%	0%	36.7%	-
PHF	0.500	0.625	0.857	0.795	-	-	0.922	-	0.893	0.781	0.250	0.746	0.817	-	0.832	-	-	-	-	0.946	-	-	0.946	-
Motorcycles	0	0	0	0	0	0	0	-	0	0	0	0	0	0	0	-	0	0	0	0	0	0	0	-
% Motorcycles	0%	0%	0%	0%	0%	0%	0%	-	0%	0%	0%	0%	0%	0%	0%	-	0%	0%	0%	0%	0%	0%	0%	-
Lights	10	25	117	139	0	0	291	-	100	25	1	208	130	0	464	-	0	0	0	1452	0	0	1452	-
% Lights	100%	100%	97.5%	99.3%	0%	0%	98.6%	-	100%	96.2%	100%	99.5%	97.0%	0%	98.7%	-	0%	0%	0%	98.4%	0%	0%	98.4%	-
Single-Unit Trucks	0	0	2	1	0	0	3	-	0	0	0	1	3	0	4	-	0	0	0	16	0	0	16	-
% Single-Unit Trucks	0%	0%	1.7%	0.7%	0%	0%	1.0%	-	0%	0%	0%	0.5%	2.2%	0%	0.9%	-	0%	0%	0%	1.1%	0%	0%	1.1%	-
Articulated Trucks	0	0	1	0	0	0	1	-	0	0	0	0	1	0	1	-	0	0	0	7	0	0	7	-
% Articulated Trucks	0%	0%	0.8%	0%	0%	0%	0.3%	-	0%	0%	0%	0%	0.7%	0%	0.2%	-	0%	0%	0%	0.5%	0%	0%	0.5%	-
Buses	0	0	0	0	0	0	0	-	0	0	0	0	0	0	0	-	0	0	0	1	0	0	1	-
% Buses	0%	0%	0%	0%	0%	0%	0%	-	0%	0%	0%	0%	0%	0%	0%	-	0%	0%	0%	0.1%	0%	0%	0.1%	-
Bicycles on Road	0	0	0	0	0	0	0	-	0	1	0	0	0	0	1	-	0	0	0	0	0	0	0	-
% Bicycles on Road	0%	0%	0%	0%	0%	0%	0%	-	0%	3.8%	0%	0%	0%	0%	0.2%	-	0%	0%	0%	0%	0%	0%	0%	-
Pedestrians	-	-	-	-	-	-	-	0	-	-	-	-	-	-	-	0	-	-	-	-	-	-	-	4
% Pedestrians	-	-	-	-	-	-	-	-	-	-	-	-	-	-	-	0%	-	-	-	-	-	-	-	100%
Bicycles on Crosswalk	-	-	-	-	-	-	-	0	-	-	-	-	-	-	-	1	-	-	-	-	-	-	-	0
% Bicycles on Crosswalk	-	-	-	-	-	-	-	-	-	-	-	-	-	-	-	100%	-	-	-	-	-	-	-	0%

^{*}Pedestrians and Bicycles on Crosswalk. BL: Bear left, BR: Bear right, HL: Hard left, HR: Hard right, L: Left, R: Right, T: Thru, U: U-Turn

Tue May 4, 2021

PM Peak (4:45 PM - 5:45 PM) - Overall Peak Hour

All Classes (Motorcycles, Lights, Single-Unit Trucks, Articulated Trucks, Buses, Pedestrians, Bicycles on Road, Bicycles

on Crosswalk) All Movements

ID: 833240, Location: 42.298112, -71.449742

Provided by: Precision Data Industries, LLC (PDI)

																					ı	mgman	1, 111	,	1, 017	02, 03
Leg		Temple S	Street	ı						Worceste	r Road (F	Route	e 9)					Old Wo	rcester R	oad						
Direction	ı	Northbou	and							Eastboun	d							Southea	stbound							1
Time		R	BR	T	BL	L	U	App	Ped*	R	T	BL	L	HL	U	App	Ped*	HR	BR	BL	L	HL	U	App	Ped*	Int
	2021-05-04 4:45PM	12	0	32	0	28	0	72	0	23	335	0	11	0	7	376	0	0	1	8	0	3	0	12	0	1025
	5:00PM	13	0	48	3	48	0	112	0	28	262	0	13	3	4	310	0	0	2	0	0	2	0	4	1	952
	5:15PM	14	0	37	2	32	0	85	1	30	314	0	11	1	1	357	0	1	2	11	0	1	0	15	0	1039
	5:30PM	16	0	40	0	29	0	85	1	24	309	0	10	0	1	344	0	0	3	4	0	1	0	8	0	1005
	Total	55	0	157	5	137	0	354	2	105	1220	0	45	4	13	1387	0	1	8	23	0	7	0	39	1	4021
	% Approach	15.5%	0%	44.4%	1.4%	38.7%	0%	-	-	7.6%	88.0%	0%	3.2%	0.3%	0.9%	-	-	2.6%	20.5%	59.0%	0%	17.9%	0%	-	-	-
	% Total	1.4%	0%	3.9%	0.1%	3.4%	0%	8.8%	-	2.6%	30.3%	0%	1.1%	0.1%	0.3%	34.5%	-	0%	0.2%	0.6%	0%	0.2%	0%	1.0%	-	-
	PHF	0.859	-	0.818	0.417	0.714	-	0.790	-	0.875	0.910	-	0.865	0.333	0.464	0.922	-	0.250	0.667	0.523	-	0.583	-	0.650	-	0.968
	Motorcycles	0	0	0	0	0	0	0	-	0	1	0	0	0	0	1	-	0	0	0	0	0	0	0	-	1
	% Motorcycles	0%	0%	0%	0%	0%	0%	0%	-	0%	0.1%	0%	0%	0%	0%	0.1%	-	0%	0%	0%	0%	0%	0%	0%	-	0%
	Lights	55	0	156	5	136	0	352	-	103	1204	0	45	4	13	1369	-	1	8	23	0	7	0	39	-	3967
	% Lights	100%	0%	99.4%	100%	99.3%	0%	99.4%	-	98.1%	98.7%	0%	100%	100%	100%	98.7%	-	100%	100%	100%	0%	100%	0%	100%	-	98.7%
	Single-Unit Trucks	0	0	1	0	1	0	2	-	1	8	0	0	0	0	9	-	0	0	0	0	0	0	0	-	34
	% Single-Unit Trucks	0%	0%	0.6%	0%	0.7%	0%	0.6%	-	1.0%	0.7%	0%	0%	0%	0%	0.6%	-	0%	0%	0%	0%	0%	0%	0%	-	0.8%
	Articulated Trucks	0	0	0	0	0	0	0	-	0	4	0	0	0	0	4	-	0	0	0	0	0	0	0	-	13
	% Articulated Trucks	0%	0%	0%	0%	0%	0%	0%	-	0%	0.3%	0%	0%	0%	0%	0.3%	-	0%	0%	0%	0%	0%	0%	0%	-	0.3%
	Buses	0	0	0	0	0	0	0	-	1	3	0	0	0	0	4	-	0	0	0	0	0	0	0	-	5
	% Buses	0%	0%	0%	0%	0%	0%	0%	-	1.0%	0.2%	0%	0%	0%	0%	0.3%	-	0%	0%	0%	0%	0%	0%	0%	-	0.1%
	Bicycles on Road	0	0	0	0	0	0	0	-	0	0	0	0	0	0	0	-	0	0	0	0	0	0	0	-	1
	% Bicycles on Road	0%	0%	0%	0%	0%	0%	0%	-	0%	0%	0%	0%	0%	0%	0%	-	0%	0%	0%	0%	0%	0%	0%	-	0%
	Pedestrians	-	-	-	-	-	-	-	2	-	-	-	-	-	-	-	0	-	-	-	-	-	-	-	1	
	% Pedestrians	-	-	-	-	-	-	-	100%	-	-	-	-	-	-	-	-	-	-	-	-	-	-	-	100%	-
I	Bicycles on Crosswalk	-	-	-	-	-	-	-	0	-	-	-	-	-	-	-	0	-	-	-	-	-	-	-	0	
% E	Bicycles on Crosswalk	-	-	-	-	-	-	-	0%	-	-	-	-	-		_	-	-	-	-	-	-	-		0%	

^{*}Pedestrians and Bicycles on Crosswalk. BL: Bear left, BR: Bear right, HL: Hard left, HR: Hard right, L: Left, R: Right, T: Thru, U: U-Turn

Tue May 4, 2021

Full Length (6 AM-9 AM, 3 PM-6 PM)
All Classes (Motorcycles, Lights, Single-Unit Trucks, Articulated Trucks, Buses, Pedestrians, Bicycles on Road, Bicycles on Crosswalk)

All Movements

ID: 833248, Location: 42.300447, -71.434495

Provided by: Precision Data Industries, LLC (PDI)

Leg	Edgell Road						Worcester Road	WB Offramp					
Direction	Southbound						Westbound						
Time	R	T	L	U	Арр	Ped*	R	T	BL	L	U	Арр	Ped*
2021-05-04 6:00A	.M 33	305	0	0	338	0	24	16	29	63	0	132	0
7:00A	.M 44	524	0	0	568	0	42	42	82	173	0	339	1
8:00A	.M 37	523	0	0	560	0	73	71	90	244	0	478	0
3:00F	PM 40	585	0	0	625	1	111	132	121	364	0	728	0
4:00F	PM 43	571	0	0	614	2	84	125	124	375	0	708	0
5:00F	PM 32	525	0	0	557	2	70	133	124	304	0	631	1
To	tal 229	3033	0	0	3262	5	404	519	570	1523	0	3016	2
% Approa	ch 7.0%	93.0%	0%	0%	-	-	13.4%	17.2%	18.9%	50.5%	0%	-	-
% To	tal 1.9%	25.2%	0%	0%	27.1%	-	3.4%	4.3%	4.7%	12.6%	0%	25.0%	-
Motorcyc	les 0	1	0	0	1	-	0	0	0	0	0	0	-
% Motorcyc	les 0%	0%	0%	0%	0%	-	0%	0%	0%	0%	0%	0%	-
Ligl	nts 209	2899	0	0	3108	-	395	505	558	1475	0	2933	-
% Ligi	nts 91.3%	95.6%	0%	0%	95.3%	-	97.8%	97.3%	97.9%	96.8%	0%	97.2%	-
Single-Unit Truc	ks 12	65	0	0	77	-	5	6	9	32	0	52	-
% Single-Unit Truc	ks 5.2%	2.1%	0%	0%	2.4%	-	1.2%	1.2%	1.6%	2.1%	0%	1.7%	-
Articulated Truc	ks 8	6	0	0	14	-	1	1	1	2	0	5	-
% Articulated Truc	ks 3.5%	0.2%	0%	0%	0.4%	-	0.2%	0.2%	0.2%	0.1%	0%	0.2%	-
Bus	ses 0	62	0	0	62	-	3	7	2	14	0	26	-
% Bus	ses 0%	2.0%	0%	0%	1.9%	-	0.7%	1.3%	0.4%	0.9%	0%	0.9%	-
Bicycles on Ro	ad 0	0	0	0	0	-	0	0	0	0	0	0	-
% Bicycles on Ro	ad 0%	0%	0%	0%	0%	-	0%	0%	0%	0%	0%	0%	-
Pedestria	ns -	-	-	-	-	5	-	-	-	-	-	-	2
% Pedestria	ns -	-	-	-	-	100%	-	-	-	-	-	-	100%
Bicycles on Crosswa	alk -	-	-	-	-	0	-	-	-	-	-	-	0
% Bicycles on Crosswa	ılk -	-	-	-	-	0%	-	-	-	-	-	-	0%

^{*}Pedestrians and Bicycles on Crosswalk. BL: Bear left, L: Left, R: Right, T: Thru, U: U-Turn

Tue May 4, 2021

Full Length (6 AM-9 AM, 3 PM-6 PM)

All Classes (Motorcycles, Lights, Single-Unit Trucks, Articulated Trucks, Buses, Pedestrians, Bicycles on Road, Bicycles

on Crosswalk)

All Movements

ID: 833248, Location: 42.300447, -71.434495

Provided by: Precision Data Industries, LLC (PDI)

Leg		Edgell Road						Worcester F	load WB (Onramp				
Direction		Northbound						Eastbound						
Time		R	T	L	U	Арр	Ped*	R	T	L	U	Арр	Ped*	nt
	2021-05-04 6:00AM	0	433	199	0	632	0	0	0	0	0	0	0	1102
	7:00AM	0	677	282	0	959	0	0	0	0	0	0	0	1866
	8:00AM	0	656	337	0	993	0	0	0	0	0	0	1	2031
	3:00PM	0	731	372	0	1103	0	0	0	0	0	0	5	2456
	4:00PM	0	670	446	0	1116	0	0	0	0	0	0	2	2438
	5:00PM	0	588	373	0	961	0	0	0	0	0	0	0	2149
	Total	0	3755	2009	0	5764	0	0	0	0	0	0	8	12042
	% Approach	0%	65.1%	34.9%	0%	-	-	0%	0%	0%	0%	-	-	-
	% Total	0%	31.2%	16.7%	0%	47.9%	-	0%	0%	0%	0%	0%	-	-
	Motorcycles	0	1	0	0	1	-	0	0	0	0	0	-	2
	% Motorcycles	0%	0%	0%	0%	0%	-	0%	0%	0%	0%	-	-	0%
	Lights	0	3588	1920	0	5508	-	0	0	0	0	0	-	11549
	% Lights	0%	95.6%	95.6%	0%	95.6%	-	0%	0%	0%	0%	-	-	95.9%
	Single-Unit Trucks	0	85	53	0	138	-	0	0	0	0	0	-	267
	% Single-Unit Trucks	0%	2.3%	2.6%	0%	2.4%	-	0%	0%	0%	0%	-	-	2.2%
	Articulated Trucks	0	12	18	0	30	-	0	0	0	0	0	-	49
	% Articulated Trucks	0%	0.3%	0.9%	0%	0.5%	-	0%	0%	0%	0%	-	-	0.4%
	Buses	0	69	18	0	87	-	0	0	0	0	0	-	175
	% Buses	0%	1.8%	0.9%	0%	1.5%	-	0%	0%	0%	0%	-	-	1.5%
	Bicycles on Road	0	0	0	0	0	-	0	0	0	0	0	-	0
<u>.</u>	% Bicycles on Road	0%	0%	0%	0%	0%	-	0%	0%	0%	0%	-	-	0%
<u>.</u>	Pedestrians	-	-	-	-	-	0	-	-	-	-	-	8	
	% Pedestrians	-	-	-	-	-	-	-	-	-	-	-	100%	-
	Bicycles on Crosswalk	-	-	-	-	-	0	-	-	-	-	-	0	
	% Bicycles on Crosswalk	-	-	-	-	-	-	-	-	-	-	-	0%	

^{*}Pedestrians and Bicycles on Crosswalk. BL: Bear left, L: Left, R: Right, T: Thru, U: U-Turn

Tue May 4, 2021

AM Peak (7:45 AM - 8:45 AM)
All Classes (Motorcycles, Lights, Single-Unit Trucks, Articulated Trucks, Buses, Pedestrians, Bicycles on Road, Bicycles on Crosswalk)

All Movements

ID: 833248, Location: 42.300447, -71.434495

Provided by: Precision Data Industries, LLC (PDI)

Leg		Edgell Road						Worcester Road W	B Offramp					
Direction		Southbound						Westbound						
Time		R	T	L	U	Арр	Ped*	R	T	BL	L	U	App	Ped*
2021-05	5-04 7:45AM	8	165	0	0	173	0	13	15	27	48	0	103	C
	8:00AM	9	135	0	0	144	0	16	15	19	58	0	108	0
	8:15AM	11	146	0	0	157	0	12	15	21	66	0	114	(
	8:30AM	7	115	0	0	122	0	24	22	26	54	0	126	(
	Total	35	561	0	0	596	0	65	67	93	226	0	451	(
	% Approach	5.9%	94.1%	0%	0%	-	-	14.4%	14.9%	20.6%	50.1%	0%	-	
	% Total	1.7%	27.2%	0%	0%	28.9%	-	3.2%	3.2%	4.5%	11.0%	0%	21.9%	
	PHF	0.795	0.850	-	-	0.861	-	0.677	0.761	0.861	0.856	-	0.895	-
	Motorcycles	0	0	0	0	0	-	0	0	0	0	0	0	-
%	Motorcycles	0%	0%	0%	0%	0%	-	0%	0%	0%	0%	0%	0%	-
	Lights	32	531	0	0	563	-	62	64	90	218	0	434	-
	% Lights	91.4%	94.7%	0%	0%	94.5%	-	95.4%	95.5%	96.8%	96.5%	0%	96.2%	-
Single-	-Unit Trucks	1	15	0	0	16	-	3	2	2	5	0	12	-
% Single-	-Unit Trucks	2.9%	2.7%	0%	0%	2.7%	-	4.6%	3.0%	2.2%	2.2%	0%	2.7%	-
Articu	lated Trucks	2	2	0	0	4	-	0	0	0	0	0	0	-
% Articu	llated Trucks	5.7%	0.4%	0%	0%	0.7%	-	0%	0%	0%	0%	0%	0%	-
	Buses	0	13	0	0	13	-	0	1	1	3	0	5	-
	% Buses	0%	2.3%	0%	0%	2.2%	-	0%	1.5%	1.1%	1.3%	0%	1.1%	-
Bicyc	cles on Road	0	0	0	0	0	-	0	0	0	0	0	0	-
% Bicyc	cles on Road	0%	0%	0%	0%	0%	-	0%	0%	0%	0%	0%	0%	-
	Pedestrians	-	-	-	-	-	0	-	-	-	-	-	-	0
9/	6 Pedestrians	-	-	-	-	-	-	-	-	-	-	-	-	-
Bicycles o	on Crosswalk	-	-	-	-	-	0	-	-	-	-	-	-	0
% Bicycles o	on Crosswalk	-	-	-	-	-	-	-	-	-	-	-	-	

^{*}Pedestrians and Bicycles on Crosswalk. BL: Bear left, L: Left, R: Right, T: Thru, U: U-Turn

Tue May 4, 2021

AM Peak (7:45 AM - 8:45 AM)
All Classes (Motorcycles, Lights, Single-Unit Trucks, Articulated Trucks, Buses, Pedestrians, Bicycles on Road, Bicycles on Crosswalk)

All Movements

ID: 833248, Location: 42.300447, -71.434495

Provided by: Precision Data Industries, LLC (PDI)

				Onramp	oad WB C	Worcester R						Edgell Road	
						Eastbound						Northbound	Direction
int	Ped*	Арр	U	L	T	R	Ped*	Арр	U	L	T	R	Гіте
567	0	0	0	0	0	0	0	291	0	83	208	0	2021-05-04 7:45AM
529	0	0	0	0	0	0	0	277	0	100	177	0	8:00AM
480	1	0	0	0	0	0	0	215	0	71	144	0	8:15AM
480	0	0	0	0	0	0	0	232	0	87	145	0	8:30AM
2062	1	0	0	0	0	0	0	1015	0	341	674	0	Total
	-	-	0%	0%	0%	0%	-	-	0%	33.6%	66.4%	0%	% Approach
	-	0%	0%	0%	0%	0%	-	49.2%	0%	16.5%	32.7%	0%	% Total
0.909	-	-	-	-	-	-	-	0.872	-	0.853	0.810	-	PHF
(-	0	0	0	0	0	-	0	0	0	0	0	Motorcycles
0%	-	-	0%	0%	0%	0%	-	0%	0%	0%	0%	0%	% Motorcycles
1947	-	0	0	0	0	0	-	950	0	321	629	0	Lights
94.4%	-	-	0%	0%	0%	0%	-	93.6%	0%	94.1%	93.3%	0%	% Lights
67	-	0	0	0	0	0	-	39	0	13	26	0	Single-Unit Trucks
3.2%	-	-	0%	0%	0%	0%	-	3.8%	0%	3.8%	3.9%	0%	% Single-Unit Trucks
9	-	0	0	0	0	0	-	5	0	3	2	0	Articulated Trucks
0.4%	-	-	0%	0%	0%	0%	-	0.5%	0%	0.9%	0.3%	0%	% Articulated Trucks
39	-	0	0	0	0	0	-	21	0	4	17	0	Buses
1.9%	-	-	0%	0%	0%	0%	-	2.1%	0%	1.2%	2.5%	0%	% Buses
C	-	0	0	0	0	0	-	0	0	0	0	0	Bicycles on Road
0%	-	-	0%	0%	0%	0%	-	0%	0%	0%	0%	0%	% Bicycles on Road
	1	-	-	-	-	-	0	-	-	-	-	-	Pedestrians
	100%	-	-	-	-	-	-	-	-	-	-	-	% Pedestrians
	0	-	-	-	-	-	0	-	-	-	-	-	Bicycles on Crosswalk
	0%	-	-	-	-	-	-	-	-	-	-	-	% Bicycles on Crosswalk

^{*}Pedestrians and Bicycles on Crosswalk. BL: Bear left, L: Left, R: Right, T: Thru, U: U-Turn

Tue May 4, 2021

PM Peak (3:45 PM - 4:45 PM) - Overall Peak Hour

All Classes (Motorcycles, Lights, Single-Unit Trucks, Articulated Trucks, Buses, Pedestrians, Bicycles on Road, Bicycles on Crosswalk)

All Movements

ID: 833248, Location: 42.300447, -71.434495

Provided by: Precision Data Industries, LLC (PDI)

Leg	Edgell Road						Worcester Road W	/B Offramp					
Direction	Southbound						Westbound						
Time	R	T	L	U	Арр	Ped*	R	T	BL	L	U	Арр	Ped³
2021-05-04 3:45PM	13	133	0	0	146	0	28	37	32	107	0	204	(
4:00PM	12	131	0	0	143	1	19	23	32	85	0	159	(
4:15PM	7	150	0	0	157	1	14	41	32	102	0	189	(
4:30PM	15	155	0	0	170	0	26	31	29	97	0	183	(
Tota	47	569	0	0	616	2	87	132	125	391	0	735	(
% Approach	7.6%	92.4%	0%	0%	-	-	11.8%	18.0%	17.0%	53.2%	0%	-	
% Tota	1.9%	23.0%	0%	0%	24.9%	-	3.5%	5.3%	5.1%	15.8%	0%	29.7%	
PHI	0.783	0.918	-	-	0.906	-	0.777	0.805	0.977	0.914	-	0.901	
Motorcycles	0	0	0	0	0	-	0	0	0	0	0	0	
% Motorcycles	0%	0%	0%	0%	0%	-	0%	0%	0%	0%	0%	0%	
Lights	43	536	0	0	579	-	85	131	121	382	0	719	-
% Lights	91.5%	94.2%	0%	0%	94.0%	-	97.7%	99.2%	96.8%	97.7%	0%	97.8%	
Single-Unit Trucks	3	11	0	0	14	-	0	0	3	4	0	7	
% Single-Unit Trucks	6.4%	1.9%	0%	0%	2.3%	-	0%	0%	2.4%	1.0%	0%	1.0%	
Articulated Trucks	1	0	0	0	1	-	0	0	0	1	0	1	
% Articulated Trucks	2.1%	0%	0%	0%	0.2%	-	0%	0%	0%	0.3%	0%	0.1%	
Buses	0	22	0	0	22	-	2	1	1	4	0	8	-
% Buses	0%	3.9%	0%	0%	3.6%	-	2.3%	0.8%	0.8%	1.0%	0%	1.1%	
Bicycles on Road	0	0	0	0	0	-	0	0	0	0	0	0	
% Bicycles on Road	0%	0%	0%	0%	0%	-	0%	0%	0%	0%	0%	0%	
Pedestrians	-	-	-	-	-	2	-	-	-	-	-	-	0
% Pedestrians	-	-	-	-	-	100%	-	-	-	-	-	-	
Bicycles on Crosswall	-	-	-	-	-	0	-	-	-	-	-	-	0
% Bicycles on Crosswall	-	-	-	-	-	0%	-	-	-	-	-	-	

^{*}Pedestrians and Bicycles on Crosswalk. BL: Bear left, L: Left, R: Right, T: Thru, U: U-Turn

Tue May 4, 2021

PM Peak (3:45 PM - 4:45 PM) - Overall Peak Hour

All Classes (Motorcycles, Lights, Single-Unit Trucks, Articulated Trucks, Buses, Pedestrians, Bicycles on Road, Bicycles

on Crosswalk) All Movements

ID: 833248, Location: 42.300447, -71.434495

Provided by: Precision Data Industries, LLC (PDI)

46 Morton Street, Framingham, MA, MA, 01702, US

0%

Worcester Road WB Onramp Edgell Road Leg Northbound Direction Eastbound Time R T L U App Ped* R U App Ped* Int 2021-05-04 3:45PM 0 181 103 0 284 0 0 634 0 0 0 4:00PM 0 159 108 0 267 0 0 0 0 0 0 569 4:15PM 0 196 116 312 0 658 0 0 0 0 0 4:30PM 0 151 110 0 261 0 0 0 0 0 0 614 2475 437 1124 0 Total 0 687 0 0 0 0 0 0 % Approach 0% 61.1% 38.9% 0% 0% 0% 0% 17.7% 45.4% 0% 0% 27.8% 0% 0% 0% 0% % Total 0% PHF 0.876 0.942 0.901 0.940 0 0 0 Motorcycles 0 0 0 0 0 0 0 0 % Motorcycles 0% 0% 0% 0% 0% 0% 0% 0% 0% 0% Lights 0 672 421 0 1093 0 0 0 0 0 2391 96.6% % Lights 0% 97.8% 96.3% 0% 97.2% 0% 0% 0% 0% Single-Unit Trucks 0 11 0 17 0 38 % Single-Unit Trucks 0% 0.9% 2.5% 0% 1.5% 0% 0% 0% 0% 1.5% Articulated Trucks 0 1 3 0 4 0 0 0 0 0 6 % Articulated Trucks 0% 0.1% 0.7% 0% 0.4% 0% 0% 0% 0% 0.2% 0 0 0 0 40 Buses 8 2 10 0 0 0 % Buses 0% 1.2% 0.5% 0% 0.9% 0% 0% 0% 0% 1.6% Bicycles on Road 0 0 0 0 0 0 0 0 0 0 0 % Bicycles on Road 0% 0% 0% 0% 0% 0% 0% 0% 0% 0% Pedestrians % Pedestrians 100% Bicycles on Crosswalk

% Bicycles on Crosswalk

^{*}Pedestrians and Bicycles on Crosswalk. BL: Bear left, L: Left, R: Right, T: Thru, U: U-Turn

217891 (4B) Worcester Road EB Onramp @ Edgel... - TMC

Tue May 4, 2021
Full Length (6 AM-9 AM, 3 PM-6 PM)
All Classes (Motorcycles, Lights, Single-Unit Trucks, Articulated Trucks, Buses, Pedestrians, Bicycles on Road, Bicycles

on Crosswalk) All Movements

ID: 833252, Location: 42.299831, -71.434404

Provided by: Precision Data Industries, LLC

Leg	Edgell F	Road					Wor	cester	Roa	d EB Oı	ıramp		Main Str	eet					High Str	eet					
Direction	Southbo	und					Wes	boun	d		_		Northbo	und					Eastbour	ıd					
Time	R	T	L	U	App	Ped*	R	T	L	U	Арр	Ped*	R	T	L	U	Арр	Ped*	R	T	L	U	App	Ped*	Int
2021-05-04 6:00AM	63	227	78	0	368	0	0	0	0	31	31	0	10	387	4	0	401	0	224	12	238	0	474	0	127
7:00AM	149	398	159	0	706	0	0	0	0	87	87	1	6	662	17	0	685	1	256	11	285	0	552	0	203
8:00AM	179	456	132	0	767	0	0	0	0	94	94	0	14	689	18	1	722	1	215	26	291	0	532	1	21
3:00PM	321	500	114	0	935	0	0	0	0	121	121	0	28	770	20	0	818	1	180	32	328	0	540	2	24
4:00PM	302	524	116	0	942	0	0	0	0	124	124	0	29	806	28	0	863	6	223	28	274	0	525	8	245
5:00PM	278	459	101	0	838	0	0	0	0	135	135	1	30	733	13	1	777	0	192	26	210	10	438	5	218
Total	1292	2564	700	0	4556	0	0	0	0	592	592	2	117	4047	100	2	4266	9	1290	135	1626	10	3061	16	124
% Approach	28.4%	56.3%	15.4%	0%	-	-	0%	0%	0%	100%	_	-	2.7%	94.9%	2.3%	0%	_	-	42.1%	4.4%	53.1%	0.3%		-	
% Total	10.4%	20.6%	5.6%	0%	36.5%	-	0%	0%	0%	4.7%	4.7%	-	0.9%	32.4%	0.8%	0%	34.2%	-	10.3%	1.1%	13.0%	0.1%	24.5%	-	
Motorcycles	0	0	0	0	0	-	0	0	0	0	0	-	0	1	0	0	1	-	0	0	0	0	0	-	
% Motorcycles	0%	0%	0%	0%	0%	-	0%	0%	0%	0%	0%	-	0%	0%	0%	0%	0%	-	0%	0%	0%	0%	0%	-	0
Lights	1257	2433	682	0	4372	-	0	0	0	578	578	-	110	3842	99	2	4053	-	1234	127	1570	10	2941	-	1194
% Lights	97.3%	94.9%	97.4%	0%	96.0%	-	0%	0%	0%	97.6%	97.6%	-	94.0%	94.9%	99.0%	100%	95.0%	-	95.7%	94.1%	96.6%	100%	96.1%	-	95.7
Single-Unit Trucks	22	69	11	0	102	-	0	0	0	11	11	-	2	112	0	0	114	-	40	3	26	0	69	-	29
% Single-Unit Trucks	1.7%	2.7%	1.6%	0%	2.2%	-	0%	0%	0%	1.9%	1.9%	-	1.7%	2.8%	0%	0%	2.7%	-	3.1%	2.2%	1.6%	0%	2.3%	-	2.4
Articulated Trucks	1	7	0	0	8	-	0	0	0	1	1	-	5	27	0	0	32	-	14	0	10	0	24	-	(
% Articulated Trucks	0.1%	0.3%	0%	0%	0.2%	-	0%	0%	0%	0.2%	0.2%	-	4.3%	0.7%	0%	0%	0.8%	-	1.1%	0%	0.6%	0%	0.8%	-	0.5
Buses	12	55	7	0	74	-	0	0	0	2	2	-	0	65	1	0	66	-	2	5	20	0	27	-	16
% Buses	0.9%	2.1%	1.0%	0%	1.6%	-	0%	0%	0%	0.3%	0.3%	-	0%	1.6%	1.0%	0%	1.5%	-	0.2%	3.7%	1.2%	0%	0.9%	-	1.49
Bicycles on Road	0	0	0	0	0	-	0	0	0	0	0	-	0	0	0	0	0	-	0	0	0	0	0	-	
% Bicycles on Road	0%	0%	0%	0%	0%	-	0%	0%	0%	0%	0%	-	0%	0%	0%	0%	0%	-	0%	0%	0%	0%	0%	-	0'
Pedestrians	-	-	-	-	-	0	-	-	-	-	-	2	-	-	-	-	-	9	-	-	-	-	-	15	
% Pedestrians	-	-	-	-	-	-	-	-	-	-	-	100%	-	-	-	-	-	100%	-	-	-	-	-	93.8%	
Bicycles on Crosswalk	-	-	-	-	-	0	-	-	-	-	-	0	-	-	-	-	-	0	-	-	-	-	-	1	
% Bicycles on Crosswalk	-	-	-	-	-	-	-	-	-	-	-	0%	-	-	-	-	-	0%	-	-	-		-	6.3%	

^{*}Pedestrians and Bicycles on Crosswalk. L: Left, R: Right, T: Thru, U: U-Turn

217891 (4B) Worcester Road EB Onramp @ Edgel... - TMC

Tue May 4, 2021

AM Peak (7:30 AM - 8:30 AM)

All Classes (Motorcycles, Lights, Single-Unit Trucks, Articulated Trucks, Buses, Pedestrians, Bicycles on Road, Bicycles

on Crosswalk)

All Movements

ID: 833252, Location: 42.299831, -71.434404

Provided by: Precision Data Industries, LLC (PDI)

																				1.1011	iiiigiiai	,	111, 1111	1, 017	02, 00
Leg	Edgell F	Road					Wor	ceste	r Roa	d EB Or	ramp		Main St	reet					High Stre	eet					
Direction	Southbo	und					Wes	tbour	ıd				Northbo	und					Eastboun	ıd					
Time	R	T	L	U	App	Ped*	R	T	L	U	Арр	Ped*	R	T	L	U	App	Ped*	R	T	L	U	App	Ped*	Int
2021-05-04 7:30/	M 30	90	39	0	159	0	0	0	0	31	31	0	1	169	2	0	172	0	62	3	74	0	139	0	50
7:45	M 35	128	57	0	220	0	0	0	0	32	32	0	1	213	10	0	224	1	59	3	69	0	131	0	603
8:00.8	M 47	108	45	0	200	0	0	0	0	20	20	0	1	199	6	1	207	0	76	7	70	0	153	0	580
8:15/	M 49	127	32	0	208	0	0	0	0	22	22	0	0	145	5	0	150	1	48	7	71	0	126	1	500
To	tal 161	453	173	0	787	0	0	0	0	105	105	0	3	726	23	1	753	2	245	20	284	0	549	1	219
% Appro	ch 20.5%	57.6%	22.0%	0%	-	-	0%	0%	0%	100%	-	-	0.4%	96.4%	3.1%	0.1%	-	-	44.6%	3.6%	51.7%	0%	-	-	
% To	tal 7.3%	20.6%	7.9%	0%	35.9%	-	0%	0%	0%	4.8%	4.8%	-	0.1%	33.1%	1.0%	0%	34.3%	-	11.2%	0.9%	12.9%	0%	25.0%	-	
P	HF 0.821	0.885	0.759	-	0.894	-	-	-	-	0.820	0.820	-	0.750	0.852	0.575	0.250	0.840	-	0.806	0.714	0.959	-	0.897	-	0.904
Motorcyc	les 0	0	0	0	0	-	0	0	0	0	0	-	0	0	0	0	0	-	0	0	0	0	0	-	
% Motorcyc	les 0%	0%	0%	0%	0%	-	0%	0%	0%	0%	0%	-	0%	0%	0%	0%	0%	-	0%	0%	0%	0%	0%	-	09
Lig	hts 152	428	164	0	744	-	0	0	0	104	104	-	3	678	23	1	705	-	233	18	273	0	524	-	207
% Lig	nts 94.4%	94.5%	94.8%	0%	94.5%	-	0%	0%	0%	99.0%	99.0%	-	100%	93.4%	100%	100%	93.6%	-	95.1%	90.0%	96.1%	0%	95.4%	-	94.7%
Single-Unit True	ks 5	18	4	0	27	-	0	0	0	1	1	-	0	32	0	0	32	-	8	2	6	0	16	-	70
% Single-Unit True	ks 3.1%	4.0%	2.3%	0%	3.4%	-	0%	0%	0%	1.0%	1.0%	-	0%	4.4%	0%	0%	4.2%	-	3.3%	10.0%	2.1%	0%	2.9%	-	3.5%
Articulated True	ks 1	1	0	0	2	-	0	0	0	0	0	-	0	3	0	0	3	-	4	0	3	0	7	-	12
% Articulated True	ks 0.6%	0.2%	0%	0%	0.3%	-	0%	0%	0%	0%	0%	-	0%	0.4%	0%	0%	0.4%	-	1.6%	0%	1.1%	0%	1.3%	-	0.5%
Bu	ses 3	6	5	0	14	-	0	0	0	0	0	-	0	13	0	0	13	-	0	0	2	0	2	-	29
% Bu	ses 1.9%	1.3%	2.9%	0%	1.8%	-	0%	0%	0%	0%	0%	-	0%	1.8%	0%	0%	1.7%	-	0%	0%	0.7%	0%	0.4%	-	1.3%
Bicycles on Ro	ad 0	0	0	0	0	-	0	0	0	0	0	-	0	0	0	0	0	-	0	0	0	0	0	-	(
% Bicycles on Ro	ad 0%	0%	0%	0%	0%	-	0%	0%	0%	0%	0%	-	0%	0%	0%	0%	0%	-	0%	0%	0%	0%	0%	-	0%
Pedestri	ins -	-	-	-	-	0	-	-	-	-	-	0	-	-	-	-	-	2	-	-	-	-	-	1	
% Pedestri	ins -	-	-	-	-	-	-	-	-	-	-	-	-	-	-	-	-	100%	-	-	-	-	-	100%	
Bicycles on Crossw	alk -	-	-	-	-	0	-	-	-	-	-	0	-	-	-	-	-	0	-	-	-	-	-	0	
0/ Dievelee on Crossw	,11 _c																	00/						00/-	

^{*}Pedestrians and Bicycles on Crosswalk. L: Left, R: Right, T: Thru, U: U-Turn

217891 (4B) Worcester Road EB Onramp @ Edgel... - TMC

Tue May 4, 2021

PM Peak (3:45 PM - 4:45 PM) - Overall Peak Hour

All Classes (Motorcycles, Lights, Single-Unit Trucks, Articulated Trucks, Buses, Pedestrians, Bicycles on Road, Bicycles on Crosswalk)

All Movements

ID: 833252, Location: 42.299831, -71.434404

Provided by: Precision Data Industries, LLC (PDI)

46 Morton Street,

Framingham, MA, MA, 01702, US

Leg	Edgell R						Word	ester l	Road	EB On	ramp		Main Stre						High Stre						
Direction	Southbou	ınd					West	bound	l				Northbou	ınd					Eastboun	d					
Time	R	T	L	U	App	Ped*	R	T	L	U	App	Ped*	R	T	L	U	App	Ped*	R	T	L	U	App	Ped*	int
2021-05-04 3:45PM	1 81	126	29	0	236	0	0	0	0	32	32	0	5	186	7	0	198	1	42	8	95	0	145	0	611
4:00PM	1 69	129	22	0	220	0	0	0	0	33	33	0	5	197	4	0	206	6	50	7	67	0	124	5	583
4:15PM	1 74	144	35	0	253	0	0	0	0	32	32	0	8	224	6	0	238	0	66	6	71	0	143	2	666
4:30PM	1 79	136	30	0	245	0	0	0	0	29	29	0	11	180	8	0	199	0	58	6	77	0	141	1	614
Total	l 303	535	116	0	954	0	0	0	0	126	126	0	29	787	25	0	841	7	216	27	310	0	553	8	2474
% Approach	31.8%	56.1%	12.2%	0%	-	-	0%	0% 0)%	100%	-	-	3.4%	93.6%	3.0%	0%	-	-	39.1%	4.9%	56.1%	0%	-	-	-
% Total	12.2%	21.6%	4.7%	0%	38.6%	-	0%	0% 0)%	5.1%	5.1%	-	1.2%	31.8%	1.0%	0%	34.0%	-	8.7%	1.1%	12.5%	0%	22.4%	-	-
PHF	0.935	0.929	0.829	-	0.943	-	-	-	-	0.955	0.955	-	0.659	0.878	0.781	-	0.883	-	0.818	0.844	0.816	-	0.953	-	0.929
Motorcycles	s 0	0	0	0	0	-	0	0	0	0	0	-	0	0	0	0	0	-	0	0	0	0	0	-	0
% Motorcycles	0%	0%	0%	0%	0%	-	0%	0% 0)%	0%	0%	-	0%	0%	0%	0%	0%	-	0%	0%	0%	0%	0%	-	0%
Lights	300	502	114	0	916	-	0	0	0	121	121	-	28	762	25	0	815	-	201	26	301	0	528	-	2380
% Lights	99.0%	93.8%	98.3%	0%	96.0%	-	0%	0% 0)% 9	96.0%	96.0%	-	96.6%	96.8%	100%	0%	96.9%	-	93.1%	96.3%	97.1%	0%	95.5%	-	96.2%
Single-Unit Trucks	1	10	1	0	12	-	0	0	0	4	4	-	0	17	0	0	17	-	11	0	3	0	14	-	47
% Single-Unit Trucks	0.3%	1.9%	0.9%	0%	1.3%	-	0%	0% 0)%	3.2%	3.2%	-	0%	2.2%	0%	0%	2.0%	-	5.1%	0%	1.0%	0%	2.5%	-	1.9%
Articulated Trucks	0	2	0	0	2	-	0	0	0	0	0	-	1	4	0	0	5	-	3	0	1	0	4	-	11
% Articulated Trucks	0%	0.4%	0%	0%	0.2%	-	0%	0% 0)%	0%	0%	-	3.4%	0.5%	0%	0%	0.6%	-	1.4%	0%	0.3%	0%	0.7%	-	0.4%
Buses	s 2	21	1	0	24	-	0	0	0	1	1	-	0	4	0	0	4	-	1	1	5	0	7	-	36
% Buses	0.7%	3.9%	0.9%	0%	2.5%	-	0%	0% 0)%	0.8%	0.8%	-	0%	0.5%	0%	0%	0.5%	-	0.5%	3.7%	1.6%	0%	1.3%	-	1.5%
Bicycles on Road	0	0	0	0	0	-	0	0	0	0	0	-	0	0	0	0	0	-	0	0	0	0	0	-	0
% Bicycles on Road	0%	0%	0%	0%	0%		0%	0% 0)%	0%	0%		0%	0%	0%	0%	0%	-	0%	0%	0%	0%	0%	-	0%
Pedestrians	-	-	-	-	-	0	-	-	-	-	-	0	-	-	-	-	-	7	-	-	-	-	-	7	
% Pedestrians	-	-	-	_	-	-		-	-	-	-	-	-	-	-	-	-	100%	-	-	-	-	-	87.5%	-
Bicycles on Crosswalk	-	-	-	-	-	0		-	-	-	-	0	-	-	-	-	-	0	-	-	-	-	-	1	
% Bicycles on Crosswalk	-	-	-	-	-	-	-	-	-	-	-	-	-	-		-	-	0%	-		-	-	-	12.5%	-

^{*}Pedestrians and Bicycles on Crosswalk. L: Left, R: Right, T: Thru, U: U-Turn

217891 (5) Route 9 @ Prospect Street TMC - TMC

Tue May 4, 2021
Full Length (6 AM-9 AM, 3 PM-6 PM)
All Classes (Motorcycles, Lights, Single-Unit Trucks, Articulated Trucks, Buses, Pedestrians, Bicycles on Road, Bicycles on Crosswalk)

All Movements

ID: 833255, Location: 42.298189, -71.422405

Provided by: Precision Data Industries, LLC (PDI)

Leg Direction	Prospect Southbou		et .				Worceste Westbou	,	Route	9)			Driveway Northbou						Worcese Eastbou	eter Road	l (Route !	9)			
Time	R		L	U	Арр	Ped*	R	Т	L	U	Арр	Ped*	R	Т	L	U	Арр	Ped*	R	Т	L	U	Арр	Ped*	Int
2021-05-04 6:00AM	33	0	77	0	110	0	65	491	0	0	556	1	0	0	0	_	0	2	0	1380	71	10	1461	0	2127
7:00AM	129	0	181	0	310	0	147	999	0	0	1146	1	0	0	0	0	0	1	0	1787	170	45	2002	0	3458
8:00AM	159	0	233	0	392	0	175	1152	0	0	1327	1	0	0	0	0	0	1	0	1927	136	80	2143	0	3862
3:00PM	210	0	249	0	459	4	179	1754	0	0	1933	4	0	1	0	0	1	5	0	1436	147	127	1710	0	4103
4:00PM	189	0	201	0	390	2	126	1699	0	0	1825	6	1	1	3	0	5	9	2	1472	121	121	1716	0	3936
5:00PM	178	0	182	0	360	3	139	1692	0	0	1831	4	0	0	0	0	0	7	0	1493	180	107	1780	2	3971
Total	898	0	1123	0	2021	0	831	7787	0	0	8618	17	1	2	3	0	6	25	2	9495	825	490		2	21457
% Approach		-	55.6%	-	2021	3	9.6%	90.4%		-	0010	1/	16.7%	33.3%	50.0%	-	-	23	0%	87.8%	7.6%	4.5%	10012		2143/
% Approach	4.2%		5.2%		9.4%		3.9%	36.3%			40.2%		0%	0%	0%		0%		0%	44.3%	3.8%		50.4%	-	
Motorcycles			0.270		0.470		0.570	0.570	0.0	0	0.270		0.0	0.0	0.0		0.0		0 / 0	2	0	2.570	2	\dashv	
% Motorcycles	_	-	0%		0%		0%		0% (-	0%		0%	0%	0%	-	0%		0%	0%	0%	0%	0%	\dashv	0%
Lights	875	0.0	1099	0.0	1974	_	818	7595	0	0	8413		1	2	3		6		2	9265	808	485	10560		20953
% Lights		-	97.9%		97.7%	_	98.4%	97.5%					100%	100%	100%				100%	97.6%	97.9%	99.0%	97.7%		97.7%
Single-Unit Trucks	15	0	15	0	30	-	10	140	0	0	150		0	0		0	0		0	178	8	3	189	_	369
% Single-Unit Trucks	1.7%	-	1.3%	-	1.5%	-	1.2%	1.8%	-	-	1.7%	_	0%	0%	0%		0%	_	0%	1.9%	1.0%	0.6%	1.7%	_	1.7%
Articulated Trucks	1		1		2	-	0	27	0	0	27	-	0	0	0		0	_	0	24	0	2	26	_	55
% Articulated Trucks	0.1%	0%	0.1%	0%	0.1%	-	0%	0.3%	0% ()%	0.3%	-	0%	0%	0%	0%	0%	-	0%	0.3%	0%	0.4%	0.2%	_	0.3%
Buses	7	0	8	0	15	-	3	25	0	0	28	-	0	0	0	0	0	-	0	25	9	0	34	_	77
% Buses	0.8%	0%	0.7%	0%	0.7%	-	0.4%	0.3%	0% ()%	0.3%	-	0%	0%	0%	0%	0%	-	0%	0.3%	1.1%	0%	0.3%		0.4%
Bicycles on Road	. 0	0	0	0	0	-	0	0	0	0	0	-	0	0	0	0	0	-	0	1	0	0	1	-	1
% Bicycles on Road	0%	0%	0%	0%	0%	-	0%	0%	0% ()%	0%	-	0%	0%	0%	0%	0%	-	0%	0%	0%	0%	0%	-	0%
Pedestrians	-	-	-	-	-	9	-	-	-	-	-	13	-	-	-	-	-	18	-	-	-	-		2	
% Pedestrians	-	-	-	-	-	100%	-	-	-	-	-	76.5%	-	-	-	-	-	72.0%	-	-	-	-	-	100%	-
Bicycles on Crosswalk	-	-	-	-	-	0	-	-	-	-	-	4	-	-	-	-	-	7	-	-	-	-	-	0	
% Bicycles on Crosswalk	-	-	-	-	-	0%	-	-	-	-	-	23.5%	-	-	-	-	-	28.0%	-	-	-	-	-	0%	-

^{*}Pedestrians and Bicycles on Crosswalk. L: Left, R: Right, T: Thru, U: U-Turn

217891 (5) Route 9 @ Prospect Street TMC - TMC

Tue May 4, 2021

AM Peak (7:45 AM - 8:45 AM)
All Classes (Motorcycles, Lights, Single-Unit Trucks, Articulated Trucks, Buses, Pedestrians, Bicycles on Road, Bicycles on Crosswalk)

All Movements

ID: 833255, Location: 42.298189, -71.422405

Provided by: Precision Data Industries, LLC (PDI)

																					`		v17 1, 1V17	, .	
Leg	Prospect	Street					Worcester	Road (R	oute 9	1)			Drive	eway					Worce	eseter Roa	ıd (Route	9)			
Direction	Southbou	ınd					Westboun	d					North	nboun	d				Eastb	ound					
Time	R	T	L	U	App	Ped*	R	T	L	U	App	Ped*	R	T	L	U	App	Ped*	R	T	L	U	App	Ped*	Int
2021-05-04 7:45AM	I 42	0	69	0	111	0	42	302	0	0	344	1	0	0	0	0	0	0	0	480	61	15	556	0	1011
8:00AM	I 34	0	67	0	101	0	38	297	0	0	335	0	0	0	0	0	0	0	0	501	32	19	552	0	988
8:15AM	I 45	0	50	0	95	0	47	268	0	0	315	1	0	0	0	0	0	1	0	463	30	30	523	0	933
8:30AM	I 42	0	57	0	99	0	44	282	0	0	326	0	0	0	0	0	0	0	0	468	34	10	512	0	937
Tota	163	0	243	0	406	0	171	1149	0	0	1320	2	0	0	0	0	0	1	0	1912	157	74	2143	0	3869
% Approach	40.1%	0%	59.9%	0%	-	-	13.0%	87.0%	0%	0%	-	-	0%	0%	0%	0%	-	-	0%	89.2%	7.3%	3.5%	-	-	-
% Tota	4.2%	0%	6.3%	0%	10.5%	-	4.4%	29.7%	0%	0%	34.1%	-	0%	0%	0%	0%	0%	-	0%	49.4%	4.1%	1.9%	55.4%	-	-
PHI	0.906	-	0.880	-	0.914	-	0.910	0.951	-	-	0.959	-	-	-	-	-	-	-	-	0.954	0.643	0.617	0.964	-	0.957
Motorcycles	0	0	0	0	0	-	0	0	0	0	0	-	0	0	0	0	0	-	0	0	0	0	0	-	0
% Motorcycles	0%	0%	0%	0%	0%	-	0%	0%	0%	0%	0%	-	0%	0%	0%	0%	-	-	0%	0%	0%	0%	0%	-	0%
Lights	155	0	237	0	392	-	167	1113	0	0	1280	-	0	0	0	0	0	-	0	1855	150	73	2078	-	3750
% Lights	95.1%	0%	97.5%	0%	96.6%	-	97.7%	96.9%	0%	0%	97.0%	-	0%	0%	0%	0%	-	-	0%	97.0%	95.5%	98.6%	97.0%	-	96.9%
Single-Unit Trucks	7	0	4	0	11	-	3	28	0	0	31	-	0	0	0	0	0	-	0	50	2	1	53	-	95
% Single-Unit Trucks	4.3%	0%	1.6%	0%	2.7%	-	1.8%	2.4%	0%	0%	2.3%	-	0%	0%	0%	0%	-	-	0%	2.6%	1.3%	1.4%	2.5%	-	2.5%
Articulated Trucks	0	0	1	0	1	-	0	2	0	0	2	-	0	0	0	0	0	-	0	2	0	0	2	-	5
% Articulated Trucks	0%	0%	0.4%	0%	0.2%	-	0%	0.2%	0%	0%	0.2%	-	0%	0%	0%	0%	-	-	0%	0.1%	0%	0%	0.1%	-	0.1%
Buses	1	0	1	0	2	-	1	6	0	0	7	-	0	0	0	0	0	-	0	5	5	0	10	-	19
% Buses	0.6%	0%	0.4%	0%	0.5%	-	0.6%	0.5%	0%	0%	0.5%	-	0%	0%	0%	0%	-	-	0%	0.3%	3.2%	0%	0.5%	-	0.5%
Bicycles on Road	1 0	0	0	0	0	-	0	0	0	0	0	-	0	0	0	0	0	-	0	0	0	0	0	-	0
% Bicycles on Road	0%	0%	0%	0%	0%	-	0%	0%	0%	0%	0%	-	0%	0%	0%	0%	-	-	0%	0%	0%	0%	0%	-	0%
Pedestrians	-	-	-	-	-	0	-	-	-	-	-	2	-	-	-	-	-	1	-	-	-	-	-	0	
% Pedestrians	-	-	-	-	-	-	-	-	-	-	-	100%	-	-	-	-	-	100%	-	-	-	-	-	-	-
Bicycles on Crosswall	-	-	-	-	-	0	-	-	-	-	-	0	-	-	-	-	-	0	-	-	-	-	-	0	
% Bicycles on Crosswall	-	-	-	-	-	-	-	-	-	-	-	0%	-	-	-	-	-	0%	-	-	-	-	-	-	-

^{*}Pedestrians and Bicycles on Crosswalk. L: Left, R: Right, T: Thru, U: U-Turn

217891 (5) Route 9 @ Prospect Street TMC - TMC

Tue May 4, 2021

PM Peak (3 PM - 4 PM) - Overall Peak Hour

All Classes (Motorcycles, Lights, Single-Unit Trucks, Articulated Trucks, Buses, Pedestrians, Bicycles on Road, Bicycles on Crosswalk)

All Movements

ID: 833255, Location: 42.298189, -71.422405

Provided by: Precision Data Industries, LLC (PDI)

Log	Prospect	Ctroct					Worceste	r Dood (2 outo	0)			Drive	N. 70 X 7					More	eseter Ro	ad (Doute	0)			
Leg Direction	Southbou						Westbour	,	xoute	3)				way abound					Eastb		au (Route	<i>3)</i>			
			L	**		Ped*	w estbour R	ia T	т	* 1	A	Ped*	-	T	L	TT	A	Ped*	Easto R	ouna T	т.	***	A	Ped*	T
Time		T		_	App	Pea*				U	App	Ped*	R			U	App	Pea*			L	U			
2021-05-04 3:00PM	40	0	67	0	107	0	39	447	0	0	486	0	0	1	0	0	1	0	0	345	25	29	399	0	993
3:15PM	44	0	73	_	117	1	52	449	_	0	501	0	0	0	0	0	0	0	0	349	32	42	423	0	1041
3:30PM	55	0	53	0	108	1	48	402	0	0	450	4	0	0	0	0	0	4	0	362	44	28	434	0	992
3:45PM	71	0	56	0	127	2	40	456	0	0	496	0	0	0	0	0	0	1	0	380	46	28	454	0	1077
Total	210	0	249	0	459	4	179	1754	0	0	1933	4	0	1	0	0	1	5	0	1436	147	127	1710	0	4103
% Approach	45.8%	0%	54.2%	0%	-	-	9.3%	90.7%	0%	0%	-	-	0%	100%	0%	0%	-	-	0%	84.0%	8.6%	7.4%	-	-	
% Total	5.1%	0%	6.1%	0%	11.2%	-	4.4%	42.7%	0%	0%	47.1%	-	0%	0%	0%	0%	0%	-	0%	35.0%	3.6%	3.1%	41.7%	-	
PHF	0.739	-	0.853	-	0.904	-	0.861	0.962	-	-	0.965	-	-	0.250	-	-	0.250	-	-	0.945	0.799	0.756	0.942	-	0.952
Motorcycles	0	0	0	0	0	-	0	0	0	0	0	-	0	0	0	0	0	-	0	1	0	0	1	-	1
% Motorcycles	0%	0%	0%	0%	0%	-	0%	0%	0%	0%	0%	-	0%	0%	0%	0%	0%	-	0%	0.1%	0%	0%	0.1%	-	0%
Lights	204	0	245	0	449	-	177	1726	0	0	1903	-	0	1	0	0	1	-	0	1402	145	126	1673	-	4026
% Lights	97.1%	0%	98.4%	0%	97.8%	-	98.9%	98.4%	0%	0%	98.4%	-	0%	100%	0%	0%	100%	-	0%	97.6%	98.6%	99.2%	97.8%	-	98.1%
Single-Unit Trucks	3	0	1	0	4	-	1	22	0	0	23	-	0	0	0	0	0	-	0	20	1	1	22	-	49
% Single-Unit Trucks	1.4%	0%	0.4%	0%	0.9%	-	0.6%	1.3%	0%	0%	1.2%	-	0%	0%	0%	0%	0%	-	0%	1.4%	0.7%	0.8%	1.3%	-	1.2%
Articulated Trucks	0	0	0	0	0	-	0	3	0	0	3	-	0	0	0	0	0	-	0	5	0	0	5	-	8
% Articulated Trucks	0%	0%	0%	0%	0%	-	0%	0.2%	0%	0%	0.2%	-	0%	0%	0%	0%	0%	-	0%	0.3%	0%	0%	0.3%	-	0.2%
Buses	3	0	3	0	6	-	1	3	0	0	4	-	0	0	0	0	0	-	0	8	1	0	9	-	19
% Buses	1.4%	0%	1.2%	0%	1.3%	-	0.6%	0.2%	0%	0%	0.2%	-	0%	0%	0%	0%	0%	-	0%	0.6%	0.7%	0%	0.5%	-	0.5%
Bicycles on Road	0	0	0	0	0	-	0	0	0	0	0	-	0	0	0	0	0	-	0	0	0	0	0	-	(
% Bicycles on Road	0%	0%	0%	0%	0%	-	0%	0%	0%	0%	0%	-	0%	0%	0%	0%	0%	-	0%	0%	0%	0%	0%	-	0%
Pedestrians	-	-	-	-	-	4	-	-	-	-	-	4	-	-	-	-	-	5	-	-	-	-	-	0	
% Pedestrians	-	-	-	-	-	100%	-	-	-	-	-	100%	-	-	-	-	-	100%	-	-	-	-	-	-	
Bicycles on Crosswalk	-	-	-	-	-	0	-	-	-	-	-	0	-	-	-	-	-	0	-	-	-	-	-	0	
% Bicycles on Crosswalk	-	-	-	-	-	0%	-	-	-	-	-	0%	-	-	_	-	-	0%	-	-	-	-	-	-	

^{*}Pedestrians and Bicycles on Crosswalk. L: Left, R: Right, T: Thru, U: U-Turn

217891 (6) Route 9 @ Cochituate Road TMC - TMC

Tue May 4, 2021

Full Length (6 AM-9 AM, 3 PM-6 PM)
All Classes (Motorcycles, Lights, Single-Unit Trucks, Articulated Trucks, Buses, Pedestrians, Bicycles on Road, Bicycles

on Crosswalk) All Movements

ID: 833256, Location: 42.298071, -71.413953

Provided by: Precision Data Industries, LLC

Leg	Cochituate Ro	ad				Worcester Road	d (Route 9)				Worcester	Road (R	oute 9)			
Direction	Southbound					Westbound					Eastbound					
Time	R	L	U	App	Ped*	R	T	U	Арр	Ped*	T	L	U	App	Ped*	Int
2021-05-04 6:00AM	121	0	0	121	1	4	440	0	444	0	0	0	0	0	0	565
7:00AM	274	0	0	274	0	8	880	0	888	0	0	0	0	0	0	1162
8:00AM	308	0	0	308	0	11	1035	0	1046	1	0	0	0	0	0	1354
3:00PM	357	0	0	357	3	35	1454	0	1489	0	0	0	0	0	0	1846
4:00PM	348	0	0	348	1	17	1393	0	1410	0	0	0	0	0	0	1758
5:00PM	351	0	0	351	3	27	1428	0	1455	0	0	0	0	0	0	1806
Total	1759	0	0	1759	8	102	6630	0	6732	1	0	0	0	0	0	8491
% Approach	100%	0%	0%	-	-	1.5%	98.5%	0%	-	-	0%	0%	0%	-	-	-
% Total	20.7%	0%	0%	20.7%	-	1.2%	78.1%	0%	79.3%	-	0%	0%	0%	0%	-	-
Motorcycles	0	0	0	0	-	0	0	0	0	-	0	0	0	0	-	0
% Motorcycles	0%	0%	0%	0%	-	0%	0%	0%	0%	-	0%	0%	0%	-	-	0%
Lights	1699	0	0	1699	-	96	6480	0	6576	-	0	0	0	0	-	8275
% Lights	96.6%	0%	0%	96.6%	-	94.1%	97.7%	0%	97.7%	-	0%	0%	0%	-	-	97.5%
Single-Unit Trucks	49	0	0	49	-	5	114	0	119	-	0	0	0	0	-	168
% Single-Unit Trucks	2.8%	0%	0%	2.8%	-	4.9%	1.7%	0%	1.8%	-	0%	0%	0%	-	-	2.0%
Articulated Trucks	. 8	0	0	8	-	0	16	0	16	-	0	0	0	0	-	24
% Articulated Trucks	0.5%	0%	0%	0.5%	-	0%	0.2%	0%	0.2%	-	0%	0%	0%	-	-	0.3%
Buses		0	0	3	-	1	20	0	21	-	0	0	0	0	-	24
% Buses		0%	0%	0.2%	-	1.0%	0.3%	0%	0.3%	-	0%	0%	0%	-	-	0.3%
Bicycles on Road	0	0	0	0	-	0	0	0	0	-	0	0	0	0	-	0
% Bicycles on Road		0%	0%	0%	-	0%	0%	0%	0%	-	0%	0%	0%	-	-	0%
Pedestrians		-	-	-	8	-	-	-	-	1	-	-	-		0	
% Pedestrians		-	-	-	100%	-	-	-	-	100%	-	-	-		-	-
Bicycles on Crosswalk		-	-	-	0		-	-	-	0	-	-	-		0	
% Bicycles on Crosswalk	-		-	-	0%	-	-		-	0%	_	-	-	-		

^{*}Pedestrians and Bicycles on Crosswalk. L: Left, R: Right, T: Thru, U: U-Turn

217891 (6) Route 9 @ Cochituate Road TMC - TMC

Tue May 4, 2021

AM Peak (7:45 AM - 8:45 AM)
All Classes (Motorcycles, Lights, Single-Unit Trucks, Articulated Trucks, Buses, Pedestrians, Bicycles on Road, Bicycles

on Crosswalk) All Movements

ID: 833256, Location: 42.298071, -71.413953

Provided by: Precision Data Industries, LLC (PDI)

Leg	Cochituate Ro	ad				Worcester Roa	d (Route 9)				Worcester		oute 9)			•
Direction	Southbound					Westbound					Eastbound					
Time	R	L	U	Арр	Ped*	R	T	U	Арр	Ped*	T	L	U	App	Ped* I	nt
2021-05-04 7:45AN	1 86	0	0	86	0	4	264	0	268	C	0	0	0	0	0	354
8:00AN	1 89	0	0	89	0	3	261	0	264	1	0	0	0	0	0	353
8:15AN	1 70	0	0	70	0	4	237	0	241	0	0	0	0	0	0	311
8:30AN	1 65	0	0	65	0	3	271	0	274	C	0	0	0	0	0	339
Tota	l 310	0	0	310	0	14	1033	0	1047	1	. 0	0	0	0	0	1357
% Approac	h 100%	0%	0%	-	-	1.3%	98.7%	0%	-		0%	0%	0%	-	-	-
% Tota	l 22.8%	0%	0%	22.8%	-	1.0%	76.1%	0%	77.2%		0%	0%	0%	0%	-	-
PHI	F 0.871	-	-	0.871	-	0.875	0.953	-	0.955		-	-	-	-	-	0.958
Motorcycle	s 0	0	0	0	-	0	0	0	0		0	0	0	0	-	0
% Motorcycle	s 0%	0%	0%	0%	-	0%	0%	0%	0%		0%	0%	0%	-	-	0%
Light	s 296	0	0	296	-	13	996	0	1009		0	0	0	0	-	1305
% Light	95.5%	0%	0%	95.5%	-	92.9%	96.4%	0%	96.4%		0%	0%	0%	-	-	96.2%
Single-Unit Trucks	10	0	0	10	-	1	28	0	29		0	0	0	0	-	39
% Single-Unit Truck	3.2%	0%	0%	3.2%	-	7.1%	2.7%	0%	2.8%		0%	0%	0%	-	-	2.9%
Articulated Truck	s 1	0	0	1	-	0	2	0	2		0	0	0	0	-	3
% Articulated Trucks	0.3%	0%	0%	0.3%	-	0%	0.2%	0%	0.2%		0%	0%	0%	-	-	0.2%
Buse	s 3	0	0	3	-	0	7	0	7		0	0	0	0	-	10
% Buse	s 1.0%	0%	0%	1.0%	-	0%	0.7%	0%	0.7%		0%	0%	0%	-	-	0.7%
Bicycles on Road	i 0	0	0	0	-	0	0	0	0		0	0	0	0	-	0
% Bicycles on Road	i 0%	0%	0%	0%	-	0%	0%	0%	0%		0%	0%	0%	-	-	0%
Pedestrian	s -	-	-	-	0	-	-	-	-	1	-	-	-	-	0	
% Pedestrian	s -	-	-	-	-	-	-	-	-	100%	-	-	-	-	-	-
Bicycles on Crosswall	-	-	-	-	0	-	-	-	-	0	-	-	-	-	0	
% Bicycles on Crosswall	· -	-	-	-	-	-	-	-	-	0%	-	-	-	-	-	-

^{*}Pedestrians and Bicycles on Crosswalk. L: Left, R: Right, T: Thru, U: U-Turn

217891 (6) Route 9 @ Cochituate Road TMC - TMC

Tue May 4, 2021

PM Peak (3 PM - 4 PM) - Overall Peak Hour

All Classes (Motorcycles, Lights, Single-Unit Trucks, Articulated Trucks, Buses, Pedestrians, Bicycles on Road, Bicycles on Crosswalk)

All Movements

ID: 833256, Location: 42.298071, -71.413953

Provided by: Precision Data Industries, LLC (PDI)

Leg	Cochituate Ro	ad				Worcester Road	l (Route 9)				Worcester	Road (R	oute 9)			
Direction	Southbound					Westbound					Eastbound					
Time	R	L	U	Арр	Ped*	R	T	U	Арр	Ped*	T	L	U	Арр	Ped*	nt
2021-05-04 3:00PM	84	0	0	84	0	7	368	0	375	0	0	0	0	0	0	459
3:15PM	99	0	0	99	0	9	353	0	362	0	0	0	0	0	0	461
3:30PM	88	0	0	88	0	13	374	0	387	0	0	0	0	0	0	475
3:45PM	86	0	0	86	3	6	359	0	365	0	0	0	0	0	0	451
Total	357	0	0	357	3	35	1454	0	1489	0	0	0	0	0	0	1846
% Approach	100%	0%	0%	-	-	2.4%	97.6%	0%	-	-	0%	0%	0%	-	-	
% Total	19.3%	0%	0%	19.3%	-	1.9%	78.8%	0%	80.7%	-	0%	0%	0%	0%	-	
PHF	0.902	-	-	0.902	-	0.673	0.972	-	0.962	-	-	-	-	-	-	0.972
Motorcycles	0	0	0	0	-	0	0	0	0	-	0	0	0	0	-	C
% Motorcycles	0%	0%	0%	0%	-	0%	0%	0%	0%	-	0%	0%	0%	-	-	0%
Lights	346	0	0	346	-	33	1432	0	1465	-	0	0	0	0	-	1811
% Lights	96.9%	0%	0%	96.9%	-	94.3%	98.5%	0%	98.4%	-	0%	0%	0%	-	-	98.1%
Single-Unit Trucks	8	0	0	8	-	2	19	0	21	-	0	0	0	0	-	29
% Single-Unit Trucks	2.2%	0%	0%	2.2%	-	5.7%	1.3%	0%	1.4%	-	0%	0%	0%	-	-	1.6%
Articulated Trucks	3	0	0	3	-	0	0	0	0	-	0	0	0	0	-	3
% Articulated Trucks	0.8%	0%	0%	0.8%	-	0%	0%	0%	0%	-	0%	0%	0%	-	-	0.2%
Buses	0	0	0	0	-	0	3	0	3	-	0	0	0	0	-	3
% Buses	0%	0%	0%	0%	-	0%	0.2%	0%	0.2%	-	0%	0%	0%	-	-	0.2%
Bicycles on Road	0	0	0	0	-	0	0	0	0	-	0	0	0	0	-	C
% Bicycles on Road	0%	0%	0%	0%		0%	0%	0%	0%	-	0%	0%	0%	-	-	0%
Pedestrians	-	-	-	-	3	-	-	-	-	0	-	-	-	-	0	
% Pedestrians	-	-	-	-	100%	-	-	-	-	-	-	-	-	-	-	
Bicycles on Crosswalk	-	-	-	-	0	-	-	-	-	0	-	-	-	-	0	
% Bicycles on Crosswalk	-	-	-	-	0%	-	-	-	-		-	-	-	-	-	

^{*}Pedestrians and Bicycles on Crosswalk. L: Left, R: Right, T: Thru, U: U-Turn

217891 (7A) Beacon Street @ Fairbanks Street... - TMC

Tue May 4, 2021
Full Length (6 AM-9 AM, 3 PM-6 PM)
All Classes (Motorcycles, Lights, Single-Unit Trucks, Articulated Trucks, Buses, Pedestrians, Bicycles on Road, Bicycles on Crosswalk)

All Movements

ID: 833258, Location: 42.299433, -71.408926

Provided by: Precision Data Industries, LLC

Leg	Beacon Street	, and the second		,	,	Fairbanks Str	eet	_	"		Beacon Street	, and the second				
Direction	Southbound					Westbound					Northbound					1
Time	T	L	U	App	Ped*	R	L	U	Арр	Ped*	R	T	U	App	Ped*	Int
2021-05-04 6:00AM	1 4	73	0	77	0	28	33	0	61	0	62	9	0	71	0	20
7:00AM	1 19	121	0	140	2	65	56	0	121	0	121	33	0	154	0	41
8:00AM	1 31	120	0	151	1	103	82	0	185	0	115	18	0	133	0	46
3:00PM	4 33	98	0	131	0	121	86	0	207	0	230	82	0	312	0	65
4:00PM	A 23	102	1	126	0	166	61	0	227	0	231	100	0	331	0	68
5:00PM	1 26	99	0	125	2	130	58	1	189	0	263	108	0	371	0	68
Tota	ıl 136	613	1	750	5	613	376	1	990	0	1022	350	0	1372	0	311
% Approac	h 18.1%	81.7%	0.1%	-	-	61.9%	38.0%	0.1%	-	-	74.5%	25.5%	0%	-	-	
% Tota	d 4.4%	19.7%	0%	24.1%	-	19.7%	12.1%	0%	31.8%	-	32.8%	11.2%	0%	44.1%	-	
Motorcycle	s 0	0	0	0	-	0	0	0	0	-	1	0	0	1	-	
% Motorcycle	s 0%	0%	0%	0%	-	0%	0%	0%	0%	-	0.1%	0%	0%	0.1%	-	09
Light	s 130	587	1	718	-	589	368	1	958	-	982	343	0	1325	-	300
% Light	s 95.6%	95.8%	100%	95.7%	-	96.1%	97.9%	100%	96.8%	-	96.1%	98.0%	0%	96.6%	-	96.49
Single-Unit Truck	s 3	14	0	17	-	8	6	0	14	-	16	2	0	18	-	4
% Single-Unit Truck	s 2.2%	2.3%	0%	2.3%	-	1.3%	1.6%	0%	1.4%	-	1.6%	0.6%	0%	1.3%	-	1.69
Articulated Truck	s 1	0	0	1	-	3	0	0	3	-	0	1	0	1	-	
% Articulated Truck	s 0.7%	0%	0%	0.1%	-	0.5%	0%	0%	0.3%	-	0%	0.3%	0%	0.1%	-	0.29
Buse	s 2	12	0	14	-	13	2	0	15	-	23	4	0	27	-	5
% Buse	s 1.5%	2.0%	0%	1.9%	-	2.1%	0.5%	0%	1.5%	-	2.3%	1.1%	0%	2.0%	-	1.8%
Bicycles on Roa	d 0	0	0	0	-	0	0	0	0	-	0	0	0	0	-	(
% Bicycles on Roa	1 0%	0%	0%	0%	-	0%	0%	0%	0%	-	0%	0%	0%	0%	-	0%
Pedestrian	s -	-	-	-	5	-	-	-	-	0	-	-	-	-	0	
% Pedestrian	s -	-	-	-	100%	-	-	-	-	-	-	-	-	-	-	
Bicycles on Crosswal	k -	-	-	-	0	-	-	-	-	0	-	-	-	-	0	
% Bicycles on Crosswal	k -	-	-	-	0%	-	-	-	-	-	-	-	-	-	-	

^{*}Pedestrians and Bicycles on Crosswalk. L: Left, R: Right, T: Thru, U: U-Turn

217891 (7A) Beacon Street @ Fairbanks Street... - TMC

Tue May 4, 2021

AM Peak (7:30 AM - 8:30 AM)

All Classes (Motorcycles, Lights, Single-Unit Trucks, Articulated Trucks, Buses, Pedestrians, Bicycles on Road, Bicycles on Crosswalk)

All Movements

ID: 833258, Location: 42.299433, -71.408926

Provided by: Precision Data Industries, LLC (PDI)

Leg	Beacon Street					Fairbanks Stre	et				Beacon Street					
Direction	Southbound					Westbound					Northbound					
Time	T	L	U	Арр	Ped*	R	L	U	App	Ped*	R	T	U	Арр	Ped*	Int
2021-05-04 7:30AM	5	29	0	34	1	19	14	0	33	0	30	14	0	44	0	111
7:45AM	7	51	0	58	0	26	16	0	42	0	44	10	0	54	0	154
8:00AM	5	36	0	41	0	31	29	0	60	0	29	1	0	30	0	131
8:15AM	8	43	0	51	0	25	15	0	40	0	24	10	0	34	0	125
Total	25	159	0	184	1	101	74	0	175	0	127	35	0	162	0	521
% Approach	13.6%	86.4%	0%	-	-	57.7%	42.3%	0%	-	-	78.4%	21.6%	0%	-	-	-
% Total	4.8%	30.5%	0%	35.3%	-	19.4%	14.2%	0%	33.6%	-	24.4%	6.7%	0%	31.1%	-	-
PHF	0.781	0.779	-	0.793	-	0.815	0.638	-	0.729	-	0.722	0.625	-	0.750	-	0.846
Motorcycles	0	0	0	0	-	0	0	0	0	-	0	0	0	0	-	0
% Motorcycles	0%	0%	0%	0%	-	0%	0%	0%	0%	-	0%	0%	0%	0%	-	0%
Lights	25	153	0	178	-	98	71	0	169	-	121	33	0	154	-	501
% Lights	100%	96.2%	0%	96.7%	-	97.0%	95.9%	0%	96.6%	-	95.3%	94.3%	0%	95.1%	-	96.2%
Single-Unit Trucks	0	2	0	2	-	1	2	0	3	-	1	1	0	2	-	7
% Single-Unit Trucks	0%	1.3%	0%	1.1%	-	1.0%	2.7%	0%	1.7%	-	0.8%	2.9%	0%	1.2%	-	1.3%
Articulated Trucks	0	0	0	0	-	0	0	0	0	-	0	0	0	0	-	0
% Articulated Trucks	0%	0%	0%	0%	-	0%	0%	0%	0%	-	0%	0%	0%	0%	-	0%
Buses	0	4	0	4	-	2	1	0	3	-	5	1	0	6	-	13
% Buses	0%	2.5%	0%	2.2%	-	2.0%	1.4%	0%	1.7%	-	3.9%	2.9%	0%	3.7%	-	2.5%
Bicycles on Road	0	0	0	0	-	0	0	0	0	-	0	0	0	0	-	0
% Bicycles on Road	0%	0%	0%	0%	-	0%	0%	0%	0%	-	0%	0%	0%	0%	-	0%
Pedestrians	-	-	-	-	1	-	-	-	-	0	-	-	-	-	0	
% Pedestrians	-	-	-	-	100%	-	-	-	-	-	-	-	-	-	-	-
Bicycles on Crosswalk	-	-	-	-	0	-	-	-	-	0	-	-	-	-	0	
% Ricycles on Crosswalk	_	_			0%	_			_		_				_	_

^{*}Pedestrians and Bicycles on Crosswalk. L: Left, R: Right, T: Thru, U: U-Turn

217891 (7A) Beacon Street @ Fairbanks Street... - TMC

Tue May 4, 2021

PM Peak (3:30 PM - 4:30 PM) - Overall Peak Hour

All Classes (Motorcycles, Lights, Single-Unit Trucks, Articulated Trucks, Buses, Pedestrians, Bicycles on Road, Bicycles on Crosswalk)

All Movements

ID: 833258, Location: 42.299433, -71.408926

Provided by: Precision Data Industries, LLC (PDI)

					Beacon Street				et	Fairbanks Stre					Beacon Street	Leg
					Northbound					Westbound					Southbound	Direction
Ped* Int	Ped*	Арр	U	T	R	Ped*	Арр	U	L	R	Ped*	Арр	U	L	T	Time
0 161	(87	0	25	62	0	45	0	19	26	0	29	0	20	9	2021-05-04 3:30PM
0 179	(73	0	14	59	0	62	0	27	35	0	44	0	33	11	3:45PM
0 182	(75	0	25	50	0	68	0	18	50	0	39	0	32	7	4:00PM
0 192	(102	0	32	70	0	65	0	17	48	0	25	1	19	5	4:15PM
0 714	(337	0	96	241	0	240	0	81	159	0	137	1	104	32	Total
-		-	0%	28.5%	71.5%	-	-	0%	33.8%	66.3%	-	-	0.7%	75.9%	23.4%	% Approach
-		47.2%	0%	13.4%	33.8%	-	33.6%	0%	11.3%	22.3%	-	19.2%	0.1%	14.6%	4.5%	% Total
- 0.930		0.826	-	0.750	0.861	-	0.882	-	0.750	0.795	-	0.778	0.250	0.788	0.727	PHF
- (0	0	0	0	-	0	0	0	0	-	0	0	0	0	Motorcycles
- 0%		0%	0%	0%	0%	-	0%	0%	0%	0%	-	0%	0%	0%	0%	% Motorcycles
- 687		325	0	95	230	-	236	0	81	155	-	126	1	94	31	Lights
- 96.2%		96.4%	0%	99.0%	95.4%	-	98.3%	0%	100%	97.5%	-	92.0%	100%	90.4%	96.9%	% Lights
- 13		5	0	0	5	-	3	0	0	3	-	5	0	5	0	Single-Unit Trucks
- 1.8%		1.5%	0%	0%	2.1%	-	1.3%	0%	0%	1.9%	-	3.6%	0%	4.8%	0%	% Single-Unit Trucks
- (0	0	0	0	-	0	0	0	0	-	0	0	0	0	Articulated Trucks
- 0%		0%	0%	0%	0%	-	0%	0%	0%	0%	-	0%	0%	0%	0%	% Articulated Trucks
- 14		7	0	1	6	-	1	0	0	1	-	6	0	5	1	Buses
- 2.0%		2.1%	0%	1.0%	2.5%	-	0.4%	0%	0%	0.6%	-	4.4%	0%	4.8%	3.1%	% Buses
- (0	0	0	0	-	0	0	0	0	-	0	0	0	0	Bicycles on Road
- 0%		0%	0%	0%	0%	-	0%	0%	0%	0%	-	0%	0%	0%	0%	% Bicycles on Road
0	(-	-	-	-	0	-	-	-	-	0	-	-	-	-	Pedestrians
-		-	-	-	-	-	-	-	-	-	-	-	-	-	-	% Pedestrians
0	(-	-	-	-	0	-	-	-	-	0	-	-	-	-	Bicycles on Crosswalk
-		-	-	-	-	-	-	-	-	-	-	-	-	-	-	% Bicycles on Crosswalk

^{*}Pedestrians and Bicycles on Crosswalk. L: Left, R: Right, T: Thru, U: U-Turn

217891 (7B) Concord Street @ Fairbanks Stree... - TMC

Tue May 4, 2021
Full Length (6 AM-9 AM, 3 PM-6 PM)
All Classes (Motorcycles, Lights, Single-Unit Trucks, Articulated Trucks, Buses, Pedestrians, Bicycles on Road, Bicycles

on Crosswalk) All Movements

ID: 833262, Location: 42.299526, -71.407988

Provided by: Precision Data Industries, LLC

Leg	Concord S	Street (Rt	126)				Conc	ord S	treet	Ram	р		Concor S	treet (Rt 1	126)				Fairbanks	Street					
Direction	Southbou	nd					West	boun	d		•		Northbou	nd					Eastbound	i					
Time	R	T	L	U	App	Ped*	R	T	L	U	Арр	Ped*	R	T	L	U	App	Ped*	R	T	L	U	App	Ped*	Int
2021-05-04 6:00AM	15	338	0	0	353	0	0	0	0	0	0	1	99	704	61	0	864	0	138	0	2	0	140	2	1357
7:00AM	31	626	0	0	657	0	0	0	0	0	0	0	151	1018	111	0	1280	0	237	0	2	0	239	0	2176
8:00AM	60	630	0	0	690	1	0	0	0	0	0	0	166	879	162	0	1207	0	261	1	6	0	268	2	2165
3:00PM	81	778	0	0	859	0	0	0	0	0	0	2	161	795	176	0	1132	0	359	1	7	0	367	11	2358
4:00PM	78	905	0	0	983	0	0	0	0	0	0	1	106	844	186	0	1136	0	346	1	7	0	354	5	2473
5:00PM	61	897	0	0	958	1	0	0	0	0	0	1	118	803	180	0	1101	0	375	0	7	0	382	5	2441
Total	326	4174	0	0	4500	2	0	0	0	0	0	5	801	5043	876	0	6720	0	1716	3	31	0	1750	25	12970
% Approach	7.2%	92.8%	0%	0%	-	-	0%	0%	0%	0%	-	-	11.9%	75.0%	13.0%	0%	-	-	98.1%	0.2%	1.8%	0%	-	-	-
% Total	2.5%	32.2%	0%	0%	34.7%	-	0%	0%	0%	0%	0%	-	6.2%	38.9%	6.8%	0%	51.8%	-	13.2%	0%	0.2%	0%	13.5%	-	-
Motorcycles	0	0	0	0	0	-	0	0	0	0	0	-	0	0	0	0	0	-	1	0	0	0	1	-	1
% Motorcycles	0%	0%	0%	0%	0%	-	0%	0%	0%	0%	-	-	0%	0%	0%	0%	0%	-	0.1%	0%	0%	0%	0.1%	-	0%
Lights	319	4021	0	0	4340	-	0	0	0	0	0	-	774	4848	851	0	6473	-	1650	3	30	0	1683	-	12496
% Lights	97.9%	96.3%	0%	0%	96.4%	-	0%	0%	0%	0%	-	-	96.6%	96.1%	97.1%	0%	96.3%	-	96.2%	100%	96.8%	0%	96.2%	-	96.3%
Single-Unit Trucks	4	75	0	0	79	-	0	0	0	0	0	-	19	119	11	0	149	-	25	0	0	0	25	-	253
% Single-Unit Trucks	1.2%	1.8%	0%	0%	1.8%	-	0%	0%	0%	0%	-	-	2.4%	2.4%	1.3%	0%	2.2%	-	1.5%	0%	0%	0%	1.4%	-	2.0%
Articulated Trucks	1	35	0	0	36	-	0	0	0	0	0	-	5	25	2	0	32	-	1	0	0	0	1	-	69
% Articulated Trucks	0.3%	0.8%	0%	0%	0.8%	-	0%	0%	0%	0%	-	-	0.6%	0.5%	0.2%	0%	0.5%	-	0.1%	0%	0%	0%	0.1%	-	0.5%
Buses	2	43	0	0	45	-	0	0	0	0	0	-	3	49	12	0	64	-	38	0	1	0	39	-	148
% Buses	0.6%	1.0%	0%	0%	1.0%	-	0%	0%	0%	0%	-	-	0.4%	1.0%	1.4%	0%	1.0%	-	2.2%	0%	3.2%	0%	2.2%	-	1.1%
Bicycles on Road	0	0	0	0	0	-	0	0	0	0	0	-	0	2	0	0	2	-	1	0	0	0	1	-	3
% Bicycles on Road	0%	0%	0%	0%	0%	-	0%	0%	0%	0%	-	-	0%	0%	0%	0%	0%	-	0.1%	0%	0%	0%	0.1%	-	0%
Pedestrians	-	-	-	-	-	2	-	-	-	-	-	5	-	-	-	-	-	0	-	-	-	-	-	21	
% Pedestrians	-	-	-	-	-	100%	-	-	-	-	-	100%	-	-	-	-	-	-	-	-	-	-	-	84.0%	-
Bicycles on Crosswalk	-	-	-	-	-	0	-	-	-	-	-	0	-	-	-	-	-	0	-	-	-	-	-	4	
% Bicycles on Crosswalk	-	-	-	-	-	0%	-	-	-	-	-	0%	-	-	-	-	-	-	-	-	-	-	-	16.0%	-

^{*}Pedestrians and Bicycles on Crosswalk. L: Left, R: Right, T: Thru, U: U-Turn

217891 (7B) Concord Street @ Fairbanks Stree... - TMC

Tue May 4, 2021

AM Peak (7:15 AM - 8:15 AM)

All Classes (Motorcycles, Lights, Single-Unit Trucks, Articulated Trucks, Buses, Pedestrians, Bicycles on Road, Bicycles

on Crosswalk) All Movements

ID: 833262, Location: 42.299526, -71.407988

Provided by: Precision Data Industries, LLC

46 Morton Street,

Framingham, MA, MA, 01702, US

Leg	Concord S	Street (Rt	126)	1			Conc	ord S	Street	Ramp)		Concor St	reet (Rt 1	26)				Fairbanks	Street					
Direction	Southbou	nd					Westl	boun	d				Northbour	nd					Eastbound	l					
Time	R	T	L	U	App	Ped*	R	T	L	U	App	Ped*	R	T	L	U	App	Ped*	R	T	L	U	App	Ped*	Int
2021-05-04 7:15AM	9	161	0	0	170	0	0	0	0	0	0	0	38	243	22	0	303	0	53	0	1	0	54	0	527
7:30AM	11	156	0	0	167	0	0	0	0	0	0	0	43	261	26	0	330	0	59	0	1	0	60	0	557
7:45AM	6	182	0	0	188	0	0	0	0	0	0	0	36	243	40	0	319	0	84	0	0	0	84	0	59
8:00AM	20	145	0	0	165	0	0	0	0	0	0	0	46	230	48	0	324	0	77	0	0	0	77	1	560
Total	46	644	0	0	690	0	0	0	0	0	0	0	163	977	136	0	1276	0	273	0	2	0	275	1	224
% Approach	6.7%	93.3%	0%	0%	-	-	0%	0%	0%	0%	-	-	12.8%	76.6%	10.7%	0%	-	-	99.3%	0%	0.7%	0%	-	-	
% Total	2.1%	28.7%	0%	0%	30.8%	-	0%	0%	0%	0%	0%	-	7.3%	43.6%	6.1%	0%	56.9%	-	12.2%	0%	0.1%	0%	12.3%	-	
PHF	0.575	0.885	-	-	0.918	-	-	-	-	-	-	-	0.886	0.936	0.708	-	0.967	-	0.813	-	0.500	-	0.818	-	0.948
Motorcycles	0	0	0	0	0	-	0	0	0	0	0	-	0	0	0	0	0	-	0	0	0	0	0	-	(
% Motorcycles	0%	0%	0%	0%	0%	-	0%	0%	0%	0%	-	-	0%	0%	0%	0%	0%	-	0%	0%	0%	0%	0%	-	0%
Lights	44	608	0	0	652	-	0	0	0	0	0	-	155	919	131	0	1205	-	259	0	2	0	261	-	2118
% Lights	95.7%	94.4%	0%	0%	94.5%	-	0%	0%	0%	0%	-	-	95.1%	94.1%	96.3%	0%	94.4%	-	94.9%	0%	100%	0%	94.9%	-	94.5%
Single-Unit Trucks	1	16	0	0	17	-	0	0	0	0	0	-	6	39	3	0	48	-	5	0	0	0	5	-	70
% Single-Unit Trucks	2.2%	2.5%	0%	0%	2.5%	-	0%	0%	0%	0%	-	-	3.7%	4.0%	2.2%	0%	3.8%	-	1.8%	0%	0%	0%	1.8%	-	3.1%
Articulated Trucks	0	4	0	0	4	-	0	0	0	0	0	-	1	6	0	0	7	-	0	0	0	0	0	-	11
% Articulated Trucks	0%	0.6%	0%	0%	0.6%	-	0%	0%	0%	0%	-	-	0.6%	0.6%	0%	0%	0.5%	-	0%	0%	0%	0%	0%	-	0.5%
Buses	1	16	0	0	17	-	0	0	0	0	0	-	1	13	2	0	16	-	9	0	0	0	9	-	42
% Buses	2.2%	2.5%	0%	0%	2.5%	-	0%	0%	0%	0%	-	-	0.6%	1.3%	1.5%	0%	1.3%	-	3.3%	0%	0%	0%	3.3%	-	1.9%
Bicycles on Road	0	0	0	0	0	-	0	0	0	0	0	-	0	0	0	0	0	-	0	0	0	0	0	-	(
% Bicycles on Road	0%	0%	0%	0%	0%	-	0%	0%	0%	0%	-	-	0%	0%	0%	0%	0%	-	0%	0%	0%	0%	0%	-	0%
Pedestrians	-	-	-	-	-	0	-	-	-	-	-	0	-	-	-	-	-	0	-	-	-	-	-	1	
% Pedestrians	-	-	-	-	-	-	-	-	-	-	-	-	-	-	-	-	-	-	-	-	-	-	-	100%	
Bicycles on Crosswalk	-	-	-	-	-	0	-	-	-	-	-	0	-	-	-	-	-	0	-	-	-	-	-	0	
% Bicycles on Crosswalk	-	-	-	-	-	_	-	-	-	-	-	-	-	-	-	-	-	-	-	-	-	-	-	0%	

^{*}Pedestrians and Bicycles on Crosswalk. L: Left, R: Right, T: Thru, U: U-Turn

217891 (7B) Concord Street @ Fairbanks Stree... - TMC

Tue May 4, 2021

PM Peak (4:15 PM - 5:15 PM) - Overall Peak Hour All Classes (Motorcycles, Lights, Single-Unit Trucks, Articulated Trucks, Buses, Pedestrians, Bicycles on Road, Bicycles on Crosswalk)

All Movements

ID: 833262, Location: 42.299526, -71.407988

Provided by: Precision Data Industries, LLC (PDI)

																					- 0			, .	
Leg	Concord :	,	t 126))			Conc			Ramp)		Concor St	,	.26)				Fairbanks						
Direction	Southbou	ınd					West	bounc	i				Northbou	nd					Eastbound	i					
Time	R	T	L	U	App	Ped*	R	T	L	U	App	Ped*	R	T	L	U	App	Ped*	R	T	L	U	App	Ped*	Int
2021-05-04 4:15PM	19	215	0	0	234	0	0	0	0	0	0	0	26	219	53	0	298	0	83	1	0	0	84	0	616
4:30PM	20	240	0	0	260	0	0	0	0	0	0	1	29	199	38	0	266	0	85	0	1	0	86	5	612
4:45PM	15	237	0	0	252	0	0	0	0	0	0	0	18	220	45	0	283	0	93	0	3	0	96	0	631
5:00PM	14	244	0	0	258	0	0	0	0	0	0	1	41	228	47	0	316	0	84	0	4	0	88	0	662
Total	68	936	0	0	1004	0	0	0	0	0	0	2	114	866	183	0	1163	0	345	1	8	0	354	5	2521
% Approach	6.8%	93.2%	0%	0%	-	-	0%	0%	0%	0%	-	-	9.8%	74.5%	15.7%	0%	-	-	97.5%	0.3%	2.3%	0%	-	-	-
% Total	2.7%	37.1%	0%	0%	39.8%	-	0%	0%	0%	0%	0%	-	4.5%	34.4%	7.3%	0%	46.1%	-	13.7%	0%	0.3%	0%	14.0%	-	-
PHF	0.850	0.959	-	-	0.965	-	-	-	-	-	-	-	0.695	0.950	0.863	-	0.920	-	0.927	0.250	0.500	-	0.922	-	0.952
Motorcycles	0	0	0	0	0	-	0	0	0	0	0	-	0	0	0	0	0	-	1	0	0	0	1	-	1
% Motorcycles	0%	0%	0%	0%	0%	-	0%	0%	0%	0%	-	-	0%	0%	0%	0%	0%	-	0.3%	0%	0%	0%	0.3%	-	0%
Lights	67	911	0	0	978	-	0	0	0	0	0	-	113	850	178	0	1141	-	332	1	8	0	341	-	2460
% Lights	98.5%	97.3%	0%	0%	97.4%	-	0%	0%	0%	0%	-	-	99.1%	98.2%	97.3%	0%	98.1%	-	96.2%	100%	100%	0%	96.3%	-	97.6%
Single-Unit Trucks	0	14	0	0	14	-	0	0	0	0	0	-	1	8	2	0	11	-	6	0	0	0	6	-	31
% Single-Unit Trucks	0%	1.5%	0%	0%	1.4%	-	0%	0%	0%	0%	-	-	0.9%	0.9%	1.1%	0%	0.9%	-	1.7%	0%	0%	0%	1.7%	-	1.2%
Articulated Trucks	1	7	0	0	8	-	0	0	0	0	0	-	0	3	0	0	3	-	0	0	0	0	0	-	11
% Articulated Trucks	1.5%	0.7%	0%	0%	0.8%	-	0%	0%	0%	0%	-	-	0%	0.3%	0%	0%	0.3%	-	0%	0%	0%	0%	0%	-	0.4%
Buses	0	4	0	0	4	-	0	0	0	0	0	-	0	5	3	0	8	-	6	0	0	0	6	-	18
% Buses	0%	0.4%	0%	0%	0.4%	-	0%	0%	0%	0%	-	-	0%	0.6%	1.6%	0%	0.7%	-	1.7%	0%	0%	0%	1.7%	-	0.7%
Bicycles on Road	. 0	0	0	0	0	-	0	0	0	0	0	-	0	0	0	0	0	-	0	0	0	0	0	-	0
% Bicycles on Road	0%	0%	0%	0%	0%	-	0%	0%	0%	0%	-	-	0%	0%	0%	0%	0%	-	0%	0%	0%	0%	0%	-	0%
Pedestrians	-	-	-	-	-	0	-	-	-	-	-	2	-	-	-	-	-	0	-	-	-	-	-	5	
% Pedestrians	-	-	-	-	-	-	-	-	-	-	-	100%	-	-	-	-	-		-	-	-	-	-	100%	-
Bicycles on Crosswalk	-	-	-	-	-	0	-	-	-	-	-	0	-	-	-	-	-	0	-	-	-	-	-	0	
% Bicycles on Crosswalk	-	-	-	-	-	-	-	-	-	-	-	0%	-	-	-	-	-	-	-	-	-	-	-	0%	-

^{*}Pedestrians and Bicycles on Crosswalk. L: Left, R: Right, T: Thru, U: U-Turn

217891 (7C) Route 9 @ Concord Street Ramps T... - TMC

Tue May 4, 2021
Full Length (6 AM-9 AM, 3 PM-6 PM)
All Classes (Motorcycles, Lights, Single-Unit Trucks, Articulated Trucks, Buses, Pedestrians, Bicycles on Road, Bicycles on Crosswalk)

All Movements

ID: 833265, Location: 42.298245, -71.408229

Provided by: Precision Data Industries, LLC

Leg	Concord	Street	Ran	ър			Worcester	Road (l	Route	9)			Concor S	treet I	Ramp				Worcesete	er Road (Route	9)			
Direction	Southbou	nd					Westboun	ıd					Northbou	nd					Eastbound	i					
Time	R	T	L	U	App	Ped*	R	T	L	U	App	Ped*	R	T	L	U	Арр	Ped*	R	T	L	U	App	Ped*	Int
2021-05-04 6:00AM	97	0	0	0	97	0	8	373	0	0	381	0	99	0	0	0	99	0	200	1173	0	0	1373	0	1950
7:00AM	154	0	0	0	154	0	6	831	0	0	837	0	127	0	0	0	127	0	325	1497	0	1	1823	0	2941
8:00AM	179	0	0	0	179	0	10	898	0	0	908	0	178	0	0	0	178	1	413	1618	0	0	2031	0	3296
3:00PM	165	0	0	0	165	1	23	1634	0	0	1657	0	194	0	0	0	194	0	354	1452	0	0	1806	0	3822
4:00PM	112	0	0	0	112	2	27	1563	0	0	1590	0	220	0	0	0	220	1	328	1403	0	0	1731	0	3653
5:00PM	120	0	0	0	120	2	27	1583	0	0	1610	0	205	0	1	0	206	1	305	1404	0	0	1709	0	3645
Total	827	0	0	0	827	5	101	6882	0	0	6983	0	1023	0	1	0	1024	3	1925	8547	0	1	10473	0	19307
% Approach	100%	0%	0%	0%	-	-	1.4%	98.6%	0%	0%	-	-	99.9%	0%	0.1%	0%	-	-	18.4%	81.6%	0%	0%	-	-	-
% Total	4.3%	0%	0%	0%	4.3%	-	0.5%	35.6%	0%	0%	36.2%	-	5.3%	0%	0%	0%	5.3%	-	10.0%	44.3%	0%	0%	54.2%	-	-
Motorcycles	0	0	0	0	0	-	0	1	0	0	1	-	1	0	0	0	1	-	0	1	0	0	1	-	3
% Motorcycles	0%	0%	0%	0%	0%	-	0%	0%	0%	0%	0%	-	0.1%	0%	0%	0%	0.1%	-	0%	0%	0%	0%	0%	-	0%
Lights	797	0	0	0	797	-	96	6730	0	0	6826	-	994	0	1	0	995	-	1862	8365	0	0	10227	-	18845
% Lights	96.4%	0%	0%	0%	96.4%	-	95.0%	97.8%	0%	0%	97.8%	-	97.2%	0%	100%	0%	97.2%	-	96.7%	97.9%	0%	0%	97.7%	-	97.6%
Single-Unit Trucks	18	0	0	0	18	-	3	95	0	0	98	-	18	0	0	0	18	-	50	128	0	1	179	-	313
% Single-Unit Trucks	2.2%	0%	0%	0%	2.2%	-	3.0%	1.4%	0%	0%	1.4%	-	1.8%	0%	0%	0%	1.8%	-	2.6%	1.5%	0%	100%	1.7%	-	1.6%
Articulated Trucks	8	0	0	0	8	-	1	13	0	0	14	-	2	0	0	0	2	-	9	28	0	0	37	-	61
% Articulated Trucks	1.0%	0%	0%	0%	1.0%	-	1.0%	0.2%	0%	0%	0.2%	-	0.2%	0%	0%	0%	0.2%	-	0.5%	0.3%	0%	0%	0.4%	-	0.3%
Buses	4	0	0	0	4	-	1	42	0	0	43	-	8	0	0	0	8	-	4	23	0	0	27	-	82
% Buses	0.5%	0%	0%	0%	0.5%	-	1.0%	0.6%	0%	0%	0.6%	-	0.8%	0%	0%	0%	0.8%	-	0.2%	0.3%	0%	0%	0.3%	-	0.4%
Bicycles on Road	0	0	0	0	0	-	0	1	0	0	1	-	0	0	0	0	0	-	0	2	0	0	2	-	3
% Bicycles on Road	0%	0%	0%	0%	0%	-	0%	0%	0%	0%	0%	-	0%	0%	0%	0%	0%	-	0%	0%	0%	0%	0%	-	0%
Pedestrians	-	-	-	-	-	5	-	-	-	-	-	0	-	-	-	-	-	2	-	-	-	-	-	0	
% Pedestrians	-	-	-	-	-	100%	-	-	-	-	-	-	-	-	-	-	-	66.7%	-	-	-	-	-	-	-
Bicycles on Crosswalk	-	-	-	-	-	0	-	-	-	-	-	0	-	-	-	-	-	1	-	-	-	-	-	0	
% Bicycles on Crosswalk	-	-	-	-	-	0%	-	-	-	-	-	-	-	-	-	-	-	33.3%	-	-	-	-	-	-	-

^{*}Pedestrians and Bicycles on Crosswalk. L: Left, R: Right, T: Thru, U: U-Turn

217891 (7C) Route 9 @ Concord Street Ramps T... - TMC

Tue May 4, 2021

AM Peak (8 AM - 9 AM)

All Classes (Motorcycles, Lights, Single-Unit Trucks, Articulated Trucks, Buses, Pedestrians, Bicycles on Road, Bicycles on Crosswalk)

All Movements

ID: 833265, Location: 42.298245, -71.408229

Provided by: Precision Data Industries, LLC (PDI)

Leg	- 1			t Ran	np			Worceste		Route	9)			Concor St		amp				Worcesete	r Road (I	Route	9)			
Direction	Sout	abou	nd					Westbou	nd					Northbou	nd					Eastbound						1
Time		R	T	L	U	App	Ped*	R	T	L	U	App	Ped*	R	T	L	U	App P	ed*	R	T	L	U	Арр	Ped*	Int
2021-05-04 8:00A	M	49	0	0	0	49	0	2	212	0	0	214	0	35	0	0	0	35	0	86	439	0	0	525	0	823
8:15A	M	50	0	0	0	50	0	1	200	0	0	201	0	47	0	0	0	47	0	97	405	0	0	502	0	800
8:30A	M	36	0	0	0	36	0	1	250	0	0	251	0	40	0	0	0	40	0	107	386	0	0	493	0	820
8:45A	М	44	0	0	0	44	0	6	236	0	0	242	0	56	0	0	0	56	1	123	388	0	0	511	0	853
Tot	al	179	0	0	0	179	0	10	898	0	0	908	0	178	0	0	0	178	1	413	1618	0	0	2031	0	3296
% Approac	ch 10	00%	0%	0%	0%	-	-	1.1%	98.9%	0%	0%	-	-	100%	0%	0%	0%	-	-	20.3%	79.7%	0%	0%	-	-	
% Tot	al 5	.4%	0%	0%	0%	5.4%	-	0.3%	27.2%	0%	0%	27.5%	-	5.4%	0%	0%	0%	5.4%	-	12.5%	49.1%	0%	0%	61.6%	-	
PH	IF 0.	895	-	-	-	0.895	-	0.417	0.898	-	-	0.904	-	0.795	-	-	-	0.795	-	0.839	0.921	-	-	0.967	-	0.966
Motorcycl	es	0	0	0	0	0	-	0	0	0	0	0	-	0	0	0	0	0	-	0	0	0	0	0	-	(
% Motorcycle	es	0%	0%	0%	0%	0%	-	0%	0%	0%	0%	0%	-	0%	0%	0%	0%	0%	-	0%	0%	0%	0%	0%	-	0%
Ligh	ts	170	0	0	0	170	-	10	858	0	0	868	-	171	0	0	0	171	-	396	1562	0	0	1958	-	3167
% Ligh	ts 95	.0%	0%	0%	0%	95.0%	-	100%	95.5%	0%	0%	95.6%	-	96.1%	0%	0%	0%	96.1%	-	95.9%	96.5%	0%	0%	96.4%	-	96.1%
Single-Unit Truck	ıs	4	0	0	0	4	-	0	26	0	0	26	-	3	0	0	0	3	-	11	42	0	0	53	-	86
% Single-Unit Truck	s 2	.2%	0%	0%	0%	2.2%	-	0%	2.9%	0%	0%	2.9%	-	1.7%	0%	0%	0%	1.7%	-	2.7%	2.6%	0%	0%	2.6%	-	2.6%
Articulated Trucl	(S	2	0	0	0	2	-	0	4	0	0	4	-	2	0	0	0	2	-	3	12	0	0	15	-	23
% Articulated Truck	s 1	.1%	0%	0%	0%	1.1%	-	0%	0.4%	0%	0%	0.4%	-	1.1%	0%	0%	0%	1.1%	-	0.7%	0.7%	0%	0%	0.7%	-	0.7%
Bus	es	3	0	0	0	3	-	0	10	0	0	10	-	2	0	0	0	2	-	3	2	0	0	5	-	20
% Bus	es 1	.7%	0%	0%	0%	1.7%	-	0%	1.1%	0%	0%	1.1%	-	1.1%	0%	0%	0%	1.1%	-	0.7%	0.1%	0%	0%	0.2%	-	0.6%
Bicycles on Roa	ıd	0	0	0	0	0	-	0	0	0	0	0	-	0	0	0	0	0	-	0	0	0	0	0	-	0
% Bicycles on Roa	ıd	0%	0%	0%	0%	0%	-	0%	0%	0%	0%	0%	-	0%	0%	0%	0%	0%	-	0%	0%	0%	0%	0%	-	0%
Pedestria	18	-	-	-	-	-	0	-	-	-	-	-	0	-	-	-	-	-	1	-	-	-	-	-	0	
% Pedestria	18	-		-	-	-	-	-	-	-	-	-	-	-	-	-	-	- 10	0%	-	-	-	-	-	-	
Bicycles on Crosswa	lk	-	-	-	-	-	0	-	-	-	-	-	0	-	-	-	-	-	0	-	-	-	-	-	0	
% Bicycles on Crosswa	lk	-	-	-	-	-	_	-	-	-	-	-	-	-	-	-	-	-	0%	-	-	-	-	-	-	

^{*}Pedestrians and Bicycles on Crosswalk. L: Left, R: Right, T: Thru, U: U-Turn

217891 (7C) Route 9 @ Concord Street Ramps T... - TMC

Tue May 4, 2021

PM Peak (3 PM - 4 PM) - Overall Peak Hour All Classes (Motorcycles, Lights, Single-Unit Trucks, Articulated Trucks, Buses, Pedestrians, Bicycles on Road, Bicycles

on Crosswalk) All Movements

ID: 833265, Location: 42.298245, -71.408229

Provided by: Precision Data Industries, LLC (PDI)

Leg	Concord S	Street	Ram	ıp			Worcester	Road (R	oute 9	9)			Concor St	reet F	Ramp				Worcesete	r Road (F	Route	9)			
1 -	Southbou	nd		•			Westboun	d					Northbou	nd	•				Eastbound	,		•			
Time	R	T	L	U	App	Ped*	R	T	L	U	App	Ped*	R	T	L	U	Арр	Ped*	R	T	L	U	Арр	Ped*	Int
2021-05-04 3:00PM	50	0	0	0	50	0	7	413	0	0	420	0	50	0	0	0	50	0	89	359	0	0	448	0	968
3:15PM	36	0	0	0	36	1	3	394	0	0	397	0	44	0	0	0	44	0	89	344	0	0	433	0	910
3:30PM	38	0	0	0	38	0	7	431	0	0	438	0	56	0	0	0	56	0	95	371	0	0	466	0	998
3:45PM	41	0	0	0	41	0	6	396	0	0	402	0	44	0	0	0	44	0	81	378	0	0	459	0	946
Total	165	0	0	0	165	1	23	1634	0	0	1657	0	194	0	0	0	194	0	354	1452	0	0	1806	0	3822
% Approach	100%	0%	0%	0%	-	-	1.4%	98.6%	0%	0%	-	-	100%	0%	0%	0%	-	-	19.6%	80.4%	0%	0%	-	-	-
% Total	4.3%	0%	0%	0%	4.3%	-	0.6%	42.8%	0%	0%	43.4%	-	5.1%	0%	0%	0%	5.1%	-	9.3%	38.0%	0%	0%	47.3%	-	-
PHF	0.825	-	-	-	0.825	-	0.821	0.948	-	-	0.946	-	0.866	-	-	-	0.866	-	0.932	0.960	-	-	0.969	-	0.957
Motorcycles	0	0	0	0	0	-	0	0	0	0	0	-	0	0	0	0	0	-	0	0	0	0	0	-	0
% Motorcycles	0%	0%	0%	0%	0%	-	0%	0%	0%	0%	0%	-	0%	0%	0%	0%	0%	-	0%	0%	0%	0%	0%	-	0%
Lights	160	0	0	0	160	-	22	1606	0	0	1628	-	189	0	0	0	189	-	340	1426	0	0	1766	-	3743
% Lights	97.0%	0%	0%	0%	97.0%	-	95.7%	98.3%	0%	0%	98.2%	-	97.4%	0%	0%	0%	97.4%	-	96.0%	98.2%	0%	0%	97.8%	-	97.9%
Single-Unit Trucks	4	0	0	0	4	-	1	19	0	0	20	-	4	0	0	0	4	-	13	15	0	0	28	-	56
% Single-Unit Trucks	2.4%	0%	0%	0%	2.4%	-	4.3%	1.2%	0%	0%	1.2%	-	2.1%	0%	0%	0%	2.1%	-	3.7%	1.0%	0%	0%	1.6%	-	1.5%
Articulated Trucks	1	0	0	0	1	-	0	1	0	0	1	-	0	0	0	0	0	-	1	2	0	0	3	-	5
% Articulated Trucks	0.6%	0%	0%	0%	0.6%	-	0%	0.1%	0%	0%	0.1%	-	0%	0%	0%	0%	0%	-	0.3%	0.1%	0%	0%	0.2%	-	0.1%
Buses	0	0	0	0	0	-	0	8	0	0	8	-	1	0	0	0	1	-	0	9	0	0	9	-	18
% Buses	0%	0%	0%	0%	0%	-	0%	0.5%	0%	0%	0.5%	-	0.5%	0%	0%	0%	0.5%	-	0%	0.6%	0%	0%	0.5%	-	0.5%
Bicycles on Road	0	0	0	0	0	-	0	0	0	0	0	-	0	0	0	0	0	-	0	0	0	0	0	-	0
% Bicycles on Road	0%	0%	0%	0%	0%	-	0%	0%	0%	0%	0%	-	0%	0%	0%	0%	0%	-	0%	0%	0%	0%	0%	-	0%
Pedestrians	-	-	-	-	-	1	-	-	-	-	-	0	-	-	-	-	-	0	-	-	-	-	-	0	
% Pedestrians	-	-	-	-	-	100%	-	-	-	-	-	-	-	-	-	-	-	-	-	-	-	-	-	-	-
Bicycles on Crosswalk	-	-	-	-	-	0	-	-	-	-	-	0	-	-	-	-	-	0	-	-	-	-	-	0	
% Bicycles on Crosswalk	-	-	-	-	-	0%	-	-	-	-	-	-	-	-	-	-	-	-	-	-	-	-	-	-	-

^{*}Pedestrians and Bicycles on Crosswalk. L: Left, R: Right, T: Thru, U: U-Turn

Tue May 4, 2021
Full Length (6 AM-9 AM, 3 PM-6 PM)
All Classes (Motorcycles, Lights, Single-Unit Trucks, Articulated Trucks, Buses, Pedestrians, Bicycles on Road, Bicycles on Crosswalk)

All Movements

ID: 833269, Location: 42.296902, -71.409146

Provided by: Precision Data Industries, LLC

Leg	Concord	Street (R	t 126))			Concord	Street	Ramp				Conce	or Street (Rt 12	26)			Worcester	Road	d EB Of	framp			
Direction	Southbou	nd					Westbou	nd					North	bound					Eastbound	i					
Time	R	T	L	U	App	Ped*	R	T	L	U	App	Ped*	R	T	L	U	App	Ped*	R	T	L	U	App	Ped*	Int
2021-05-04 6:00AM	I 43	433	0	0	476	0	199	0	1	0	200	0	0	674	0	0	674	0	58	0	0	0	58	3	1408
7:00AM	I 70	786	0	0	856	1	345	0	0	0	345	0	0	931	0	0	931	0	83	0	0	0	83	1	2215
8:00AM	1 85	810	0	0	895	0	409	0	0	0	409	0	0	795	0	0	795	0	116	0	0	0	116	3	2215
3:00PM	108	1036	0	0	1144	0	356	0	0	0	356	1	0	769	0	0	769	1	141	0	4	0	145	17	2414
4:00PM	109	1154	0	0	1263	0	333	0	0	0	333	0	0	781	0	0	781	0	155	0	0	0	155	10	2532
5:00PM	114	1153	0	0	1267	0	307	0	0	0	307	0	0	790	0	0	790	1	128	0	0	0	128	11	2492
Tota	529	5372	0	0	5901	1	1949	0	1	0	1950	1	0	4740	0	0	4740	2	681	0	4	0	685	45	13276
% Approach	9.0%	91.0%	0%	0%	-	-	99.9%	0%	0.1%	0%	-	-	0%	100%	0%	0%	-	-	99.4%	0%	0.6%	0%	-	-	-
% Total	4.0%	40.5%	0%	0%	44.4%	-	14.7%	0%	0%	0%	14.7%	-	0%	35.7%	0%	0%	35.7%	-	5.1%	0%	0%	0%	5.2%	-	-
Motorcycles	0	1	0	0	1	-	0	0	0	0	0	-	0	0	0	0	0	-	0	0	0	0	0	-	1
% Motorcycles	0%	0%	0%	0%	0%	-	0%	0%	0%	0%	0%	-	0%	0%	0%	0%	0%	-	0%	0%	0%	0%	0%	-	0%
Lights	521	5150	0	0	5671	-	1894	0	1	0	1895	-	0	4555	0	0	4555	-	657	0	4	0	661	-	12782
% Lights	98.5%	95.9%	0%	0%	96.1%	-	97.2%	0%	100%	0%	97.2%	-	0%	96.1%	0%	0%	96.1%	-	96.5%	0%	100%	0%	96.5%	-	96.3%
Single-Unit Trucks	5	110	0	0	115	-	33	0	0	0	33	-	0	118	0	0	118	-	17	0	0	0	17	-	283
% Single-Unit Trucks	0.9%	2.0%	0%	0%	1.9%	-	1.7%	0%	0%	0%	1.7%	-	0%	2.5%	0%	0%	2.5%	-	2.5%	0%	0%	0%	2.5%	-	2.1%
Articulated Trucks	3	32	0	0	35	-	8	0	0	0	8	-	0	20	0	0	20	-	2	0	0	0	2	-	65
% Articulated Trucks	0.6%	0.6%	0%	0%	0.6%	-	0.4%	0%	0%	0%	0.4%	-	0%	0.4%	0%	0%	0.4%	-	0.3%	0%	0%	0%	0.3%	-	0.5%
Buses	0	79	0	0	79	-	14	0	0	0	14	-	0	47	0	0	47	-	4	0	0	0	4	-	144
% Buses	0%	1.5%	0%	0%	1.3%	-	0.7%	0%	0%	0%	0.7%	-	0%	1.0%	0%	0%	1.0%	-	0.6%	0%	0%	0%	0.6%	-	1.1%
Bicycles on Road	0	0	0	0	0	-	0	0	0	0	0	-	0	0	0	0	0	-	1	0	0	0	1	-	1
% Bicycles on Road	l 0%	0%	0%	0%	0%	-	0%	0%	0%	0%	0%	-	0%	0%	0%	0%	0%	-	0.1%	0%	0%	0%	0.1%	-	0%
Pedestrians	-	-	-	-	-	1	-	-	-	-	-	1	-	-	-	-	-	2	-	-	-	-	-	39	
% Pedestrians	-	-	-	-	-	100%	-	-	-	-	-	100%	-	-	-	-	-	100%	-	-	-	-	-	86.7%	-
Bicycles on Crosswall	-	-	-	-	-	0	-	-	-	-	-	0	-	-	-	-	-	0	-	-	-	-	-	6	
% Bicycles on Crosswalk	-	-	-	-	-	0%	-	-	-	-	-	0%	-	-	-	-	-	0%	-	-	-	-	-	13.3%	-

^{*}Pedestrians and Bicycles on Crosswalk. L: Left, R: Right, T: Thru, U: U-Turn

Tue May 4, 2021

AM Peak (7:15 AM - 8:15 AM)
All Classes (Motorcycles, Lights, Single-Unit Trucks, Articulated Trucks, Buses, Pedestrians, Bicycles on Road, Bicycles on Crosswalk)

All Movements

ID: 833269, Location: 42.296902, -71.409146

Provided by: Precision Data Industries, LLC

	_																								
Leg	Concord S	,	126)				Concord		Ram	p			l .	or Street (Rt 12	26)			Worcester		1EB	Offran	np		
Direction	Southbou						Westbour	ıd					North	bound					Eastbound	i					
Time	R	T	L	U	App	Ped*	R	T	L	U	App	Ped*	R	T	L	U	App	Ped*	R	T	L	U	App	Ped*	Int
2021-05-04 7:15AN	1 13	201	0	0	214	1	72	0	0	0	72	0	0	235	0	0	235	0	19	0	0	0	19	0	540
7:30AN	1 17	200	0	0	217	0	99	0	0	0	99	0	0	227	0	0	227	0	22	0	0	0	22	0	565
7:45AN	1 21	238	0	0	259	0	82	0	0	0	82	0	0	237	0	0	237	0	25	0	0	0	25	1	603
8:00AM	1 20	208	0	0	228	0	87	0	0	0	87	0	0	236	0	0	236	0	32	0	0	0	32	1	583
Tota	il 71	847	0	0	918	1	340	0	0	0	340	0	0	935	0	0	935	0	98	0	0	0	98	2	2291
% Approach	h 7.7%	92.3%	0%	0%	-	-	100%	0%	0%	0%	-	-	0%	100%	0%	0%	-	-	100%	0%	0%	0%	-	-	-
% Tota	3.1%	37.0%	0%	0%	40.1%	-	14.8%	0%	0%	0%	14.8%	-	0%	40.8%	0%	0%	40.8%	-	4.3%	0%	0%	0%	4.3%	-	-
PHI	F 0.845	0.890	-	-	0.886	-	0.859	-	-	-	0.859	-	-	0.986	-	-	0.986	-	0.766	-	-	-	0.766	-	0.950
Motorcycle	s 0	0	0	0	0	-	0	0	0	0	0	-	0	0	0	0	0	-	0	0	0	0	0	-	0
% Motorcycle	s 0%	0%	0%	0%	0%	-	0%	0%	0%	0%	0%	-	0%	0%	0%	0%	0%	-	0%	0%	0%	0%	0%	-	0%
Lights	s 70	795	0	0	865	-	328	0	0	0	328	-	0	881	0	0	881	-	92	0	0	0	92	-	2166
% Lights	s 98.6%	93.9%	0%	0%	94.2%	-	96.5%	0%	0%	0%	96.5%	-	0%	94.2%	0%	0%	94.2%	-	93.9%	0%	0%	0%	93.9%	-	94.5%
Single-Unit Trucks	s 1	24	0	0	25	-	8	0	0	0	8	-	0	38	0	0	38	-	5	0	0	0	5	-	76
% Single-Unit Trucks	1.4%	2.8%	0%	0%	2.7%	-	2.4%	0%	0%	0%	2.4%	-	0%	4.1%	0%	0%	4.1%	-	5.1%	0%	0%	0%	5.1%	-	3.3%
Articulated Trucks	s 0	3	0	0	3	-	1	0	0	0	1	-	0	4	0	0	4	-	0	0	0	0	0	-	8
% Articulated Trucks	s 0%	0.4%	0%	0%	0.3%	-	0.3%	0%	0%	0%	0.3%	-	0%	0.4%	0%	0%	0.4%	-	0%	0%	0%	0%	0%	-	0.3%
Buse	s 0	25	0	0	25	-	3	0	0	0	3	-	0	12	0	0	12	-	1	0	0	0	1	-	41
% Buse	s 0%	3.0%	0%	0%	2.7%	-	0.9%	0%	0%	0%	0.9%	-	0%	1.3%	0%	0%	1.3%	-	1.0%	0%	0%	0%	1.0%	-	1.8%
Bicycles on Road	i 0	0	0	0	0	-	0	0	0	0	0	-	0	0	0	0	0	-	0	0	0	0	0	-	0
% Bicycles on Road	i 0%	0%	0%	0%	0%	-	0%	0%	0%	0%	0%	-	0%	0%	0%	0%	0%	-	0%	0%	0%	0%	0%	-	0%
Pedestrian	s -	-	-	-	-	1	-	-	-	-	-	0	-	-	-	-	-	0	-	-	-	-	-	1	
% Pedestrians	s -	-	-	-	-	100%	-	-	-	-	-	-	-	-	-	-	-	-	-	-	-	-	-	50.0%	-
Bicycles on Crosswall	k -	-	-	-	-	0	-	-	-	-	-	0	-	-	-	-	-	0	-	-	-	-	-	1	
% Bicycles on Crosswall	k -	-	-	-	-	0%	-	-	-	-	-	-	-	-	-	-	-	-	-	-	-	-	-	50.0%	-

^{*}Pedestrians and Bicycles on Crosswalk. L: Left, R: Right, T: Thru, U: U-Turn

Tue May 4, 2021

PM Peak (4:15 PM - 5:15 PM) - Overall Peak Hour All Classes (Motorcycles, Lights, Single-Unit Trucks, Articulated Trucks, Buses, Pedestrians, Bicycles on Road, Bicycles on Crosswalk)

All Movements

ID: 833269, Location: 42.296902, -71.409146

Provided by: Precision Data Industries, LLC

E	1								_				_							_					
Leg	1	Street (R	t 126))			Concord S		Ram	p				or Street (Rt 12	6)			Worcester		I EB (Offran	ıp		
Direction	Southbou						Westboun							bound					Eastbound						
Time	R	T	L	U	App	Ped*	R	T	L	U	App	Ped*	R	T	L	U	App	Ped*	R	T	L	U	App	Ped*	Int
2021-05-04 4:15PM	A 20	285	0	0	305	0	83	0	0	0	83	0	0	208	0	0	208	0	37	0	0	0	37	1	633
4:30PM	A 30	304	0	0	334	0	76	0	0	0	76	0	0	177	0	0	177	0	36	0	0	0	36	8	623
4:45PM	И 34	307	0	0	341	0	98	0	0	0	98	0	0	184	0	0	184	0	45	0	0	0	45	1	668
5:00PM	A 26	300	0	0	326	0	85	0	0	0	85	0	0	225	0	0	225	0	35	0	0	0	35	1	671
Tota	il 110	1196	0	0	1306	0	342	0	0	0	342	0	0	794	0	0	794	0	153	0	0	0	153	11	2595
% Approac	h 8.4%	91.6%	0%	0%	-	-	100%	0%	0%	0%	-	-	0%	100%	0%	0%	-	-	100%	0%	0%	0%	-	-	-
% Tota	d 4.2%	46.1%	0%	0%	50.3%	-	13.2%	0%	0%	0%	13.2%	-	0%	30.6%	0%	0%	30.6%	-	5.9%	0%	0%	0%	5.9%	-	-
PH	F 0.809	0.974	-	-	0.957	-	0.872	-	-	-	0.872	-	-	0.882	-	-	0.882	-	0.850	-	-	-	0.850	-	0.967
Motorcycle	s 0	1	0	0	1	-	0	0	0	0	0	-	0	0	0	0	0	-	0	0	0	0	0	-	1
% Motorcycle	s 0%	0.1%	0%	0%	0.1%	-	0%	0%	0%	0%	0%	-	0%	0%	0%	0%	0%	-	0%	0%	0%	0%	0%	-	0%
Light	s 110	1155	0	0	1265	-	337	0	0	0	337	-	0	778	0	0	778	-	151	0	0	0	151	-	2531
% Light	s 100%	96.6%	0%	0%	96.9%	-	98.5%	0%	0%	0%	98.5%	-	0%	98.0%	0%	0%	98.0%	-	98.7%	0%	0%	0%	98.7%	-	97.5%
Single-Unit Truck	s 0	24	0	0	24	-	3	0	0	0	3	-	0	9	0	0	9	-	2	0	0	0	2	-	38
% Single-Unit Truck	s 0%	2.0%	0%	0%	1.8%	-	0.9%	0%	0%	0%	0.9%	-	0%	1.1%	0%	0%	1.1%	-	1.3%	0%	0%	0%	1.3%	-	1.5%
Articulated Truck	s 0	6	0	0	6	-	0	0	0	0	0	-	0	2	0	0	2	-	0	0	0	0	0	-	8
% Articulated Truck	s 0%	0.5%	0%	0%	0.5%	-	0%	0%	0%	0%	0%	-	0%	0.3%	0%	0%	0.3%	-	0%	0%	0%	0%	0%	-	0.3%
Buse	s 0	10	0	0	10	-	2	0	0	0	2	-	0	5	0	0	5	-	0	0	0	0	0	-	17
% Buse	s 0%	0.8%	0%	0%	0.8%	-	0.6%	0%	0%	0%	0.6%	-	0%	0.6%	0%	0%	0.6%	-	0%	0%	0%	0%	0%	-	0.7%
Bicycles on Roa	d 0	0	0	0	0	-	0	0	0	0	0	-	0	0	0	0	0	-	0	0	0	0	0	-	0
% Bicycles on Roa	d 0%	0%	0%	0%	0%	-	0%	0%	0%	0%	0%	-	0%	0%	0%	0%	0%	-	0%	0%	0%	0%	0%	-	0%
Pedestrian	s -	-	-	-	-	0	-	-	-	-	-	0	-	-	-	-	-	0	-	-	-	-	-	9	
% Pedestrian	s -	-	-	-	-	-	-	-	-	-	-	-	-	-	-	-	-	-	-	-	-	-	-	81.8%	-
Bicycles on Crosswal	k -	-	-	-	-	0	-	-	-	-	-	0	-	-	-	-	-	0	-	-	-	-	-	2	
% Bicycles on Crosswal	k -	-	-	-	-	-	-	-	-	-	-	-	-	-	-	-	-	-	-	-	-	-	-	18.2%	-

^{*}Pedestrians and Bicycles on Crosswalk. L: Left, R: Right, T: Thru, U: U-Turn

217891 (7E) Concord Street @ Corregidor Road... - TMC

Tue May 4, 2021
Full Length (6 AM-9 AM, 3 PM-6 PM)
All Classes (Motorcycles, Lights, Single-Unit Trucks, Articulated Trucks, Buses, Pedestrians, Bicycles on Road, Bicycles on Crosswalk)

All Movements

ID: 833270, Location: 42.295699, -71.408894

Provided by: Precision Data Industries, LLC

Leg	Concord	Street (I	Rt 126)			Cor	cord Stre	et Ramp				Concor S	Street (Rt	126)				Corregido	or Road					
Direction	Southbo	und				We	stbound					Northbou	und					Eastboun	d					
Time	R	T	L	U	App Pe	d* R	T	L	U	App	Ped*	R	T	L	U	App	Ped*	R	T	L	U	App	Ped*	Int
2021-05-04 6:00AM	36	450	6	0	492	3 0	0	15	0	15	2	106	670	1	0	777	0	4	0	1	0	5	2	1289
7:00AM	113	740	8	1	862	0 0	0	22	0	22	0	128	927	2	0	1057	0	2	0	4	0	6	1	1947
8:00AM	126	791	6	0	923	0 0	3	19	0	22	0	180	792	6	0	978	0	4	0	0	0	4	2	1927
3:00PM	189	975	10	0	1174	0 0	1	12	0	13	0	217	765	2	0	984	1	6	1	1	0	8	10	2179
4:00PM	243	1049	9	0	1301	0 0	1	23	0	24	0	234	809	1	0	1044	0	1	1	1	0	3	9	2372
5:00PM	202	1034	7	0	1243	0 0	1	38	0	39	0	214	789	1	0	1004	0	1	0	0	0	1	5	2287
Total	909	5039	46	1	5995	3 0	6	129	0	135	2	1079	4752	13	0	5844	1	18	2	7	0	27	29	12001
% Approach	15.2%	84.1%	0.8%	0%	-	- 0%	4.4%	95.6% 0	%	-	-	18.5%	81.3%	0.2%	0%	-	-	66.7%	7.4%	25.9%	0%	-	-	
% Total	7.6%	42.0%	0.4%	0%	50.0%	- 0%	0%	1.1% 0	%	1.1%	-	9.0%	39.6%	0.1%	0%	48.7%	-	0.1%	0%	0.1%	0%	0.2%	-	
Motorcycles	1	0	0	0	1	- C	0	0	0	0	-	2	0	0	0	2	-	0	0	0	0	0	-	3
% Motorcycles	0.1%	0%	0%	0%	0%	- 0%	0%	0% 0	%	0%	-	0.2%	0%	0%	0%	0%	-	0%	0%	0%	0%	0%	-	0%
Lights	874	4834	44	1	5753	- C	3	124	0	127	-	1045	4545	10	0	5600	-	16	2	6	0	24	-	11504
% Lights	96.1%	95.9%	95.7%	100%	96.0%	- 0%	50.0%	96.1% 0	% 9	94.1%	-	96.8%	95.6%	76.9%	0%	95.8%	-	88.9%	100%	85.7%	0%	88.9%	-	95.9%
Single-Unit Trucks	10	116	0	0	126	- 0	1	2	0	3	-	15	137	2	0	154	-	0	0	1	0	1	-	284
% Single-Unit Trucks	1.1%	2.3%	0%	0%	2.1%	- 0%	16.7%	1.6% 0	%	2.2%	-	1.4%	2.9%	15.4%	0%	2.6%	-	0%	0%	14.3%	0%	3.7%	-	2.4%
Articulated Trucks	1	32	0	0	33	- 0	0	0	0	0	-	2	20	0	0	22	-	0	0	0	0	0	-	55
% Articulated Trucks	0.1%	0.6%	0%	0%	0.6%	- 0%	0%	0% 0	%	0%	-	0.2%	0.4%	0%	0%	0.4%	-	0%	0%	0%	0%	0%	-	0.5%
Buses	22	57	2	0	81	- C	2	3	0	5	-	15	48	1	0	64	-	2	0	0	0	2	-	152
% Buses	2.4%	1.1%	4.3%	0%	1.4%	- 0%	33.3%	2.3% 0	%	3.7%	-	1.4%	1.0%	7.7%	0%	1.1%	-	11.1%	0%	0%	0%	7.4%	-	1.3%
Bicycles on Road	1	0	0	0	1	- C	0	0	0	0	-	0	2	0	0	2	-	0	0	0	0	0	-	3
% Bicycles on Road	0.1%	0%	0%	0%	0%	- 0%	0%	0% 0	%	0%	-	0%	0%	0%	0%	0%	-	0%	0%	0%	0%	0%	-	0%
Pedestrians	-	-	-	-	-	3 -	-	-	-	-	2	-	-	-	-	-	1	-	-	-	-	-	25	
% Pedestrians	-	-	-	-	- 100	1%	-	-	-	-	100%	-	-	-	-	-	100%	-	-	-	-	-	86.2%	-
Bicycles on Crosswalk	-	-	-	-	-	0 -	-	-	-	-	0	-	-	-	-	-	0	-	-	-	-	-	4	
% Bicycles on Crosswalk	-	-	-	-	- (1% -	-	-	-	-	0%	-	-	-	-	-	0%	-	-	-	-	-	13.8%	-

^{*}Pedestrians and Bicycles on Crosswalk. L: Left, R: Right, T: Thru, U: U-Turn

217891 (7E) Concord Street @ Corregidor Road... - TMC

Tue May 4, 2021

AM Peak (7:15 AM - 8:15 AM)
All Classes (Motorcycles, Lights, Single-Unit Trucks, Articulated Trucks, Buses, Pedestrians, Bicycles on Road, Bicycles on Crosswalk)

All Movements

ID: 833270, Location: 42.295699, -71.408894

Provided by: Precision Data Industries, LLC (PDI)

Leg	Concord	Street (R	t 126)				Conc	ord Stre	et Ramp				Concor S	treet (Rt	126)				Corregido	or Ro	ad			$\overline{}$	
Direction	Southbou	ınd					West	bound					Northbou	nd					Eastboun	d					
Time	R	T	L	U	Арр	Ped*	R	T	L	U	App	Ped*	R	T	L	U	Арр	Ped*	R	T	L	U	App	Ped* I	int
2021-05-04 7:15AM	20	196	3	0	219	0	0	0	6	0	6	0	27	233	0	0	260	0	0	0	1	0	1	0	486
7:30AM	33	187	0	0	220	0	0	0	6	0	6	0	30	227	2	0	259	0	0	0	1	0	1	0	486
7:45AM	43	211	4	1	259	0	0	0	4	0	4	0	37	236	0	0	273	0	2	0	1	0	3	1	539
8:00AM	44	196	4	0	244	0	0	2	7	0	9	0	42	234	1	0	277	0	1	0	0	0	1	0	531
Total	140	790	11	1	942	0	0	2	23	0	25	0	136	930	3	0	1069	0	3	0	3	0	6	1	2042
% Approach	14.9%	83.9%	1.2%	0.1%	-	-	0%	8.0%	92.0%	0%	-	-	12.7%	87.0%	0.3% ()%	-	-	50.0%	0%	50.0%	0%	-	-	-
% Total	6.9%	38.7%	0.5%	0%	46.1%	-	0%	0.1%	1.1%	0%	1.2%	-	6.7%	45.5%	0.1% ()%	52.4%	-	0.1%	0%	0.1%	0%	0.3%	-	-
PHF	0.795	0.936	0.688	0.250	0.909	-	-	0.250	0.821	-	0.694	-	0.810	0.985	0.375	-	0.965	-	0.375	-	0.750	-	0.500	-	0.947
Motorcycles	0	0	0	0	0	-	0	0	0	0	0	-	0	0	0	0	0	-	0	0	0	0	0	-	0
% Motorcycles	0%	0%	0%	0%	0%	-	0%	0%	0%	0%	0%	-	0%	0%	0% ()%	0%	-	0%	0%	0%	0%	0%	-	0%
Lights	135	739	10	1	885	-	0	2	22	0	24	-	129	866	2	0	997	-	3	0	3	0	6	-	1912
% Lights	96.4%	93.5%	90.9%	100%	93.9%	-	0%	100%	95.7%	0%	96.0%	-	94.9%	93.1%	66.7% ()%	93.3%	-	100%	0%	100%	0%	100%	-	93.6%
Single-Unit Trucks	0	27	0	0	27	-	0	0	0	0	0	-	2	48	0	0	50	-	0	0	0	0	0	-	77
% Single-Unit Trucks	0%	3.4%	0%	0%	2.9%	-	0%	0%	0%	0%	0%	-	1.5%	5.2%	0% ()%	4.7%	-	0%	0%	0%	0%	0%	-	3.8%
Articulated Trucks	0	4	0	0	4	-	0	0	0	0	0	-	0	3	0	0	3	-	0	0	0	0	0	-	7
% Articulated Trucks	0%	0.5%	0%	0%	0.4%	-	0%	0%	0%	0%	0%	-	0%	0.3%	0% ()%	0.3%	-	0%	0%	0%	0%	0%	-	0.3%
Buses	5	20	1	0	26	-	0	0	1	0	1	-	5	13	1	0	19	-	0	0	0	0	0	-	46
% Buses	3.6%	2.5%	9.1%	0%	2.8%	-	0%	0%	4.3%	0%	4.0%	-	3.7%	1.4%	33.3% ()%	1.8%	-	0%	0%	0%	0%	0%	-	2.3%
Bicycles on Road	. 0	0	0	0	0	-	0	0	0	0	0	-	0	0	0	0	0	-	0	0	0	0	0	-	0
% Bicycles on Road	0%	0%	0%	0%	0%	-	0%	0%	0%	0%	0%	-	0%	0%	0% ()%	0%	-	0%	0%	0%	0%	0%	-	0%
Pedestrians	-	-	-	-	-	0	-	-	-	-	-	0	-	-	-	-	-	0	-	-	-	-	-	0	
% Pedestrians	-	-	-	-	-	-	-	-	-	-	-	-	-	-	-	-	-	-	-	-	-	-	-	0%	-
Bicycles on Crosswalk	-	-	-	-	-	0	-	-	-	-	-	0	-	-	-	-	-	0	-	-	-	-	-	1	
% Bicycles on Crosswalk	-	-	-	-	-	-	-	-	-	-	-	-	-	-	-	-	-	-	-	-	-	-	-	100%	-

^{*}Pedestrians and Bicycles on Crosswalk. L: Left, R: Right, T: Thru, U: U-Turn

217891 (7E) Concord Street @ Corregidor Road... - TMC

Tue May 4, 2021

PM Peak (4:15 PM - 5:15 PM) - Overall Peak Hour All Classes (Motorcycles, Lights, Single-Unit Trucks, Articulated Trucks, Buses, Pedestrians, Bicycles on Road, Bicycles on Crosswalk)

All Movements

ID: 833270, Location: 42.295699, -71.408894

Provided by: Precision Data Industries, LLC

Leg	Concord	Street (R	t 126)				Conc	ord Stree	t Ramp				Concor S	treet (Rt	126)				Corregido	or Road					
Direction	Southbou	ınd					Westl	bound					Northbou	ınd					Eastboun	d					
Time	R	T	L	U	App	Ped*	R	T	L	U	App	Ped*	R	T	L	U	App	Ped*	R	T	L	U	App	Ped*	nt
2021-05-04 4:15PM	61	255	1	0	317	0	0	0	6	0	6	0	78	211	0	0	289	0	1	1	1	0	3	0	615
4:30PM	64	269	6	0	339	0	0	1	6	0	7	0	50	191	0	0	241	0	0	0	0	0	0	8	587
4:45PM	78	274	1	0	353	0	0	0	4	0	4	0	51	194	0	0	245	0	0	0	0	0	0	1	602
5:00PM	58	263	1	0	322	0	0	1	9	0	10	0	61	223	0	0	284	0	0	0	0	0	0	0	616
Total	261	1061	9	0	1331	0	0	2	25	0	27	0	240	819	0	0	1059	0	1	1	1	0	3	9	2420
% Approach	19.6%	79.7%	0.7%	0%	-	-	0%	7.4%	92.6%	0%	-	-	22.7%	77.3%	0%	0%	-	-	33.3%	33.3%	33.3%	0%	-	-	
% Total	10.8%	43.8%	0.4%	0%	55.0%	-	0%	0.1%	1.0%	0%	1.1%	-	9.9%	33.8%	0%	0%	43.8%	-	0%	0%	0%	0%	0.1%	-	
PHF	0.833	0.968	0.375	-	0.942	-	-	0.500	0.694	-	0.675	-	0.769	0.918	-	-	0.916	-	0.250	0.250	0.250	-	0.250	-	0.982
Motorcycles	1	0	0	0	1	-	0	0	0	0	0	-	2	0	0	0	2	-	0	0	0	0	0	-	3
% Motorcycles	0.4%	0%	0%	0%	0.1%	-	0%	0%	0%	0%	0%	-	0.8%	0%	0%	0%	0.2%	-	0%	0%	0%	0%	0%	-	0.1%
Lights	250	1027	9	0	1286	-	0	1	25	0	26	-	237	802	0	0	1039	-	1	1	1	0	3	-	2354
% Lights	95.8%	96.8%	100%	0%	96.6%	-	0%	50.0%	100%	0%	96.3%	-	98.8%	97.9%	0%	0%	98.1%	-	100%	100%	100%	0%	100%	-	97.3%
Single-Unit Trucks	3	23	0	0	26	-	0	1	0	0	1	-	1	9	0	0	10	-	0	0	0	0	0	-	37
% Single-Unit Trucks	1.1%	2.2%	0%	0%	2.0%	-	0%	50.0%	0%	0%	3.7%	-	0.4%	1.1%	0%	0%	0.9%	-	0%	0%	0%	0%	0%	-	1.5%
Articulated Trucks	1	5	0	0	6	-	0	0	0	0	0	-	0	3	0	0	3	-	0	0	0	0	0	-	9
% Articulated Trucks	0.4%	0.5%	0%	0%	0.5%	-	0%	0%	0%	0%	0%	-	0%	0.4%	0%	0%	0.3%	-	0%	0%	0%	0%	0%	-	0.4%
Buses	5	6	0	0	11	-	0	0	0	0	0	-	0	5	0	0	5	-	0	0	0	0	0	-	16
% Buses	1.9%	0.6%	0%	0%	0.8%	-	0%	0%	0%	0%	0%	-	0%	0.6%	0%	0%	0.5%	-	0%	0%	0%	0%	0%	-	0.7%
Bicycles on Road	1	0	0	0	1	-	0	0	0	0	0	-	0	0	0	0	0	-	0	0	0	0	0	-	1
% Bicycles on Road	0.4%	0%	0%	0%	0.1%	-	0%	0%	0%	0%	0%	-	0%	0%	0%	0%	0%	-	0%	0%	0%	0%	0%	-	0%
Pedestrians	-	-	-	-	-	0	-	-	-	-	-	0	-	-	-	-	-	0	-	-	-	-	-	6	
% Pedestrians	-	-	-	-	-	-	-	-	-	-	-	-	-	-	-	-	-	-	-	-	-	-	-	66.7%	
Bicycles on Crosswalk	-	-	-	-	-	0	-	-	-	-	-	0	-	-	-	-	-	0	-	-	-	-	-	3	
% Bicycles on Crosswalk	-	-	-	-	-	-	-	-	-	-	-	-	-	-	-	-	-	-	-	-	-	-	-	33.3%	

^{*}Pedestrians and Bicycles on Crosswalk. L: Left, R: Right, T: Thru, U: U-Turn

Tue May 4, 2021
Full Length (6 AM-9 AM, 3 PM-6 PM)
All Classes (Motorcycles, Lights, Single-Unit Trucks, Articulated Trucks, Buses, Pedestrians, Bicycles on Road, Bicycles on Crosswalk)

All Movements

ID: 833269, Location: 42.296902, -71.409146

Provided by: Precision Data Industries, LLC

Leg	Concord	Street (R	t 126))			Concord	Street	Ramp				Conce	or Street (Rt 12	26)			Worcester	Road	d EB Of	framp			
Direction	Southbou	nd					Westbou	nd					North	bound					Eastbound	i					
Time	R	T	L	U	App	Ped*	R	T	L	U	App	Ped*	R	T	L	U	App	Ped*	R	T	L	U	App	Ped*	Int
2021-05-04 6:00AM	I 43	433	0	0	476	0	199	0	1	0	200	0	0	674	0	0	674	0	58	0	0	0	58	3	1408
7:00AM	I 70	786	0	0	856	1	345	0	0	0	345	0	0	931	0	0	931	0	83	0	0	0	83	1	2215
8:00AM	1 85	810	0	0	895	0	409	0	0	0	409	0	0	795	0	0	795	0	116	0	0	0	116	3	2215
3:00PM	108	1036	0	0	1144	0	356	0	0	0	356	1	0	769	0	0	769	1	141	0	4	0	145	17	2414
4:00PM	109	1154	0	0	1263	0	333	0	0	0	333	0	0	781	0	0	781	0	155	0	0	0	155	10	2532
5:00PM	114	1153	0	0	1267	0	307	0	0	0	307	0	0	790	0	0	790	1	128	0	0	0	128	11	2492
Tota	529	5372	0	0	5901	1	1949	0	1	0	1950	1	0	4740	0	0	4740	2	681	0	4	0	685	45	13276
% Approach	9.0%	91.0%	0%	0%	-	-	99.9%	0%	0.1%	0%	-	-	0%	100%	0%	0%	-	-	99.4%	0%	0.6%	0%	-	-	-
% Total	4.0%	40.5%	0%	0%	44.4%	-	14.7%	0%	0%	0%	14.7%	-	0%	35.7%	0%	0%	35.7%	-	5.1%	0%	0%	0%	5.2%	-	-
Motorcycles	0	1	0	0	1	-	0	0	0	0	0	-	0	0	0	0	0	-	0	0	0	0	0	-	1
% Motorcycles	0%	0%	0%	0%	0%	-	0%	0%	0%	0%	0%	-	0%	0%	0%	0%	0%	-	0%	0%	0%	0%	0%	-	0%
Lights	521	5150	0	0	5671	-	1894	0	1	0	1895	-	0	4555	0	0	4555	-	657	0	4	0	661	-	12782
% Lights	98.5%	95.9%	0%	0%	96.1%	-	97.2%	0%	100%	0%	97.2%	-	0%	96.1%	0%	0%	96.1%	-	96.5%	0%	100%	0%	96.5%	-	96.3%
Single-Unit Trucks	5	110	0	0	115	-	33	0	0	0	33	-	0	118	0	0	118	-	17	0	0	0	17	-	283
% Single-Unit Trucks	0.9%	2.0%	0%	0%	1.9%	-	1.7%	0%	0%	0%	1.7%	-	0%	2.5%	0%	0%	2.5%	-	2.5%	0%	0%	0%	2.5%	-	2.1%
Articulated Trucks	3	32	0	0	35	-	8	0	0	0	8	-	0	20	0	0	20	-	2	0	0	0	2	-	65
% Articulated Trucks	0.6%	0.6%	0%	0%	0.6%	-	0.4%	0%	0%	0%	0.4%	-	0%	0.4%	0%	0%	0.4%	-	0.3%	0%	0%	0%	0.3%	-	0.5%
Buses	0	79	0	0	79	-	14	0	0	0	14	-	0	47	0	0	47	-	4	0	0	0	4	-	144
% Buses	0%	1.5%	0%	0%	1.3%	-	0.7%	0%	0%	0%	0.7%	-	0%	1.0%	0%	0%	1.0%	-	0.6%	0%	0%	0%	0.6%	-	1.1%
Bicycles on Road	0	0	0	0	0	-	0	0	0	0	0	-	0	0	0	0	0	-	1	0	0	0	1	-	1
% Bicycles on Road	l 0%	0%	0%	0%	0%	-	0%	0%	0%	0%	0%	-	0%	0%	0%	0%	0%	-	0.1%	0%	0%	0%	0.1%	-	0%
Pedestrians	-	-	-	-	-	1	-	-	-	-	-	1	-	-	-	-	-	2	-	-	-	-	-	39	
% Pedestrians	-	-	-	-	-	100%	-	-	-	-	-	100%	-	-	-	-	-	100%	-	-	-	-	-	86.7%	-
Bicycles on Crosswall	-	-	-	-	-	0	-	-	-	-	-	0	-	-	-	-	-	0	-	-	-	-	-	6	
% Bicycles on Crosswalk	-	-	-	-	-	0%	-	-	-	-	-	0%	-	-	-	-	-	0%	-	-	-	-	-	13.3%	-

^{*}Pedestrians and Bicycles on Crosswalk. L: Left, R: Right, T: Thru, U: U-Turn

Tue May 4, 2021

AM Peak (7:15 AM - 8:15 AM)
All Classes (Motorcycles, Lights, Single-Unit Trucks, Articulated Trucks, Buses, Pedestrians, Bicycles on Road, Bicycles on Crosswalk)

All Movements

ID: 833269, Location: 42.296902, -71.409146

Provided by: Precision Data Industries, LLC

	_																								
Leg	Concord S	,	126)				Concord		Ram	p			l .	or Street (Rt 12	26)			Worcester		1EB	Offran	np		
Direction	Southbou						Westbour	ıd					North	bound					Eastbound	i					
Time	R	T	L	U	App	Ped*	R	T	L	U	App	Ped*	R	T	L	U	App	Ped*	R	T	L	U	App	Ped*	Int
2021-05-04 7:15AN	1 13	201	0	0	214	1	72	0	0	0	72	0	0	235	0	0	235	0	19	0	0	0	19	0	540
7:30AN	1 17	200	0	0	217	0	99	0	0	0	99	0	0	227	0	0	227	0	22	0	0	0	22	0	565
7:45AN	1 21	238	0	0	259	0	82	0	0	0	82	0	0	237	0	0	237	0	25	0	0	0	25	1	603
8:00AM	1 20	208	0	0	228	0	87	0	0	0	87	0	0	236	0	0	236	0	32	0	0	0	32	1	583
Tota	il 71	847	0	0	918	1	340	0	0	0	340	0	0	935	0	0	935	0	98	0	0	0	98	2	2291
% Approach	h 7.7%	92.3%	0%	0%	-	-	100%	0%	0%	0%	-	-	0%	100%	0%	0%	-	-	100%	0%	0%	0%	-	-	-
% Tota	3.1%	37.0%	0%	0%	40.1%	-	14.8%	0%	0%	0%	14.8%	-	0%	40.8%	0%	0%	40.8%	-	4.3%	0%	0%	0%	4.3%	-	-
PHI	F 0.845	0.890	-	-	0.886	-	0.859	-	-	-	0.859	-	-	0.986	-	-	0.986	-	0.766	-	-	-	0.766	-	0.950
Motorcycle	s 0	0	0	0	0	-	0	0	0	0	0	-	0	0	0	0	0	-	0	0	0	0	0	-	0
% Motorcycle	s 0%	0%	0%	0%	0%	-	0%	0%	0%	0%	0%	-	0%	0%	0%	0%	0%	-	0%	0%	0%	0%	0%	-	0%
Lights	s 70	795	0	0	865	-	328	0	0	0	328	-	0	881	0	0	881	-	92	0	0	0	92	-	2166
% Lights	s 98.6%	93.9%	0%	0%	94.2%	-	96.5%	0%	0%	0%	96.5%	-	0%	94.2%	0%	0%	94.2%	-	93.9%	0%	0%	0%	93.9%	-	94.5%
Single-Unit Trucks	s 1	24	0	0	25	-	8	0	0	0	8	-	0	38	0	0	38	-	5	0	0	0	5	-	76
% Single-Unit Trucks	1.4%	2.8%	0%	0%	2.7%	-	2.4%	0%	0%	0%	2.4%	-	0%	4.1%	0%	0%	4.1%	-	5.1%	0%	0%	0%	5.1%	-	3.3%
Articulated Trucks	s 0	3	0	0	3	-	1	0	0	0	1	-	0	4	0	0	4	-	0	0	0	0	0	-	8
% Articulated Trucks	s 0%	0.4%	0%	0%	0.3%	-	0.3%	0%	0%	0%	0.3%	-	0%	0.4%	0%	0%	0.4%	-	0%	0%	0%	0%	0%	-	0.3%
Buse	s 0	25	0	0	25	-	3	0	0	0	3	-	0	12	0	0	12	-	1	0	0	0	1	-	41
% Buse	s 0%	3.0%	0%	0%	2.7%	-	0.9%	0%	0%	0%	0.9%	-	0%	1.3%	0%	0%	1.3%	-	1.0%	0%	0%	0%	1.0%	-	1.8%
Bicycles on Road	i 0	0	0	0	0	-	0	0	0	0	0	-	0	0	0	0	0	-	0	0	0	0	0	-	0
% Bicycles on Road	i 0%	0%	0%	0%	0%	-	0%	0%	0%	0%	0%	-	0%	0%	0%	0%	0%	-	0%	0%	0%	0%	0%	-	0%
Pedestrian	s -	-	-	-	-	1	-	-	-	-	-	0	-	-	-	-	-	0	-	-	-	-	-	1	
% Pedestrians	s -	-	-	-	-	100%	-	-	-	-	-	-	-	-	-	-	-	-	-	-	-	-	-	50.0%	-
Bicycles on Crosswall	k -	-	-	-	-	0	-	-	-	-	-	0	-	-	-	-	-	0	-	-	-	-	-	1	
% Bicycles on Crosswall	k -	-	-	-	-	0%	-	-	-	-	-	-	-	-	-	-	-	-	-	-	-	-	-	50.0%	-

^{*}Pedestrians and Bicycles on Crosswalk. L: Left, R: Right, T: Thru, U: U-Turn

Tue May 4, 2021

PM Peak (4:15 PM - 5:15 PM) - Overall Peak Hour All Classes (Motorcycles, Lights, Single-Unit Trucks, Articulated Trucks, Buses, Pedestrians, Bicycles on Road, Bicycles on Crosswalk)

All Movements

ID: 833269, Location: 42.296902, -71.409146

Provided by: Precision Data Industries, LLC

E	1								_				_							_					
Leg	1	Street (R	t 126))			Concord S		Ram	p				or Street (Rt 12	6)			Worcester		I EB (Offran	ıp		
Direction	Southbou						Westboun							bound					Eastbound						
Time	R	T	L	U	App	Ped*	R	T	L	U	App	Ped*	R	T	L	U	App	Ped*	R	T	L	U	App	Ped*	Int
2021-05-04 4:15PM	A 20	285	0	0	305	0	83	0	0	0	83	0	0	208	0	0	208	0	37	0	0	0	37	1	633
4:30PM	A 30	304	0	0	334	0	76	0	0	0	76	0	0	177	0	0	177	0	36	0	0	0	36	8	623
4:45PM	И 34	307	0	0	341	0	98	0	0	0	98	0	0	184	0	0	184	0	45	0	0	0	45	1	668
5:00PM	A 26	300	0	0	326	0	85	0	0	0	85	0	0	225	0	0	225	0	35	0	0	0	35	1	671
Tota	il 110	1196	0	0	1306	0	342	0	0	0	342	0	0	794	0	0	794	0	153	0	0	0	153	11	2595
% Approac	h 8.4%	91.6%	0%	0%	-	-	100%	0%	0%	0%	-	-	0%	100%	0%	0%	-	-	100%	0%	0%	0%	-	-	-
% Tota	d 4.2%	46.1%	0%	0%	50.3%	-	13.2%	0%	0%	0%	13.2%	-	0%	30.6%	0%	0%	30.6%	-	5.9%	0%	0%	0%	5.9%	-	-
PH	F 0.809	0.974	-	-	0.957	-	0.872	-	-	-	0.872	-	-	0.882	-	-	0.882	-	0.850	-	-	-	0.850	-	0.967
Motorcycle	s 0	1	0	0	1	-	0	0	0	0	0	-	0	0	0	0	0	-	0	0	0	0	0	-	1
% Motorcycle	s 0%	0.1%	0%	0%	0.1%	-	0%	0%	0%	0%	0%	-	0%	0%	0%	0%	0%	-	0%	0%	0%	0%	0%	-	0%
Light	s 110	1155	0	0	1265	-	337	0	0	0	337	-	0	778	0	0	778	-	151	0	0	0	151	-	2531
% Light	s 100%	96.6%	0%	0%	96.9%	-	98.5%	0%	0%	0%	98.5%	-	0%	98.0%	0%	0%	98.0%	-	98.7%	0%	0%	0%	98.7%	-	97.5%
Single-Unit Truck	s 0	24	0	0	24	-	3	0	0	0	3	-	0	9	0	0	9	-	2	0	0	0	2	-	38
% Single-Unit Truck	s 0%	2.0%	0%	0%	1.8%	-	0.9%	0%	0%	0%	0.9%	-	0%	1.1%	0%	0%	1.1%	-	1.3%	0%	0%	0%	1.3%	-	1.5%
Articulated Truck	s 0	6	0	0	6	-	0	0	0	0	0	-	0	2	0	0	2	-	0	0	0	0	0	-	8
% Articulated Truck	s 0%	0.5%	0%	0%	0.5%	-	0%	0%	0%	0%	0%	-	0%	0.3%	0%	0%	0.3%	-	0%	0%	0%	0%	0%	-	0.3%
Buse	s 0	10	0	0	10	-	2	0	0	0	2	-	0	5	0	0	5	-	0	0	0	0	0	-	17
% Buse	s 0%	0.8%	0%	0%	0.8%	-	0.6%	0%	0%	0%	0.6%	-	0%	0.6%	0%	0%	0.6%	-	0%	0%	0%	0%	0%	-	0.7%
Bicycles on Roa	d 0	0	0	0	0	-	0	0	0	0	0	-	0	0	0	0	0	-	0	0	0	0	0	-	0
% Bicycles on Roa	d 0%	0%	0%	0%	0%	-	0%	0%	0%	0%	0%	-	0%	0%	0%	0%	0%	-	0%	0%	0%	0%	0%	-	0%
Pedestrian	s -	-	-	-	-	0	-	-	-	-	-	0	-	-	-	-	-	0	-	-	-	-	-	9	
% Pedestrian	s -	-	-	-	-	-	-	-	-	-	-	-	-	-	-	-	-	-	-	-	-	-	-	81.8%	-
Bicycles on Crosswal	k -	-	-	-	-	0	-	-	-	-	-	0	-	-	-	-	-	0	-	-	-	-	-	2	
% Bicycles on Crosswal	k -	-	-	-	-	-	-	-	-	-	-	-	-	-	-	-	-	-	-	-	-	-	-	18.2%	-

^{*}Pedestrians and Bicycles on Crosswalk. L: Left, R: Right, T: Thru, U: U-Turn

Tue May 4, 2021

Full Length (6 AM-9 AM, 3 PM-6 PM)

All Classes (Motorcycles, Lights, Single-Unit Trucks, Articulated Trucks, Buses, Pedestrians, Bicycles on Road, Bicycles on Crosswalk)

All Movements

ID: 833273, Location: 42.298674, -71.399752

Provided by: Precision Data Industries, LLC (PDI) 46 Morton Street,

Framingham, MA, MA, 01702, US

Leg	Caldor Ro	ad						Worcester	Road (Ro	ute 9)					Parking Lo	ot					
Direction	Southboun	ıd						Westbound	1						Northwest	bound	l				
Time	R	T	BL	L	U	App	Ped*	R	T	L	HL	U	Арр	Ped*	HR	BR	BL	HL	U	App	Ped*
2021-05-04 6:00AM	1 32	3	0	36	0	71	0	23	355	6	0	2	386	2	1	0	1	0	0	2	0
7:00AM	1 60	3	0	81	1	145	0	62	746	13	0	4	825	2	0	0	0	0	0	0	2
8:00AM	1 73	1	0	94	0	168	0	93	795	20	0	11	919	3	0	0	0	0	0	0	2
3:00PM	1 158	8	3	149	0	318	1	185	1413	64	1	66	1729	9	1	0	0	0	0	1	6
4:00PM	1 177	3	0	148	0	328	3	174	1411	59	2	53	1699	5	4	0	0	0	0	4	1
5:00PM	1 170	5	0	156	0	331	1	168	1363	79	2	53	1665	13	1	0	0	0	0	1	5
Total	d 670	23	3	664	1	1361	5	705	6083	241	5	189	7223	34	7	0	1	0	0	8	16
% Approach	h 49.2%	1.7%	0.2%	48.8%	0.1%	-	-	9.8%	84.2%	3.3%	0.1%	2.6%	-	-	87.5%	0%	12.5%	0%	0%	-	-
% Total	l 3.6%	0.1%	0%	3.6%	0%	7.3%	-	3.8%	32.7%	1.3%	0%	1.0%	38.9%	-	0%	0%	0%	0%	0%	0%	-
Motorcycles	s 1	0	0	0	0	1	-	0	0	0	0	0	0	-	0	0	0	0	0	0	-
% Motorcycles	s 0.1%	0%	0%	0%	0%	0.1%	-	0%	0%	0%	0%	0%	0%	-	0%	0%	0%	0%	0%	0%	-
Lights	s 645	23	3	639	1	1311	-	692	5964	238	5	188	7087	-	7	0	1	0	0	8	-
% Lights	s 96.3%	100%	100%	96.2%	100%	96.3%	-	98.2%	98.0%	98.8%	100%	99.5%	98.1%	-	100%	0%	100%	0%	0%	100%	-
Single-Unit Trucks	s 10	0	0	7	0	17	-	12	82	3	0	1	98	-	0	0	0	0	0	0	-
% Single-Unit Trucks	1.5%	0%	0%	1.1%	0%	1.2%	-	1.7%	1.3%	1.2%	0%	0.5%	1.4%	-	0%	0%	0%	0%	0%	0%	-
Articulated Trucks	s 0	0	0	0	0	0	-	1	18	0	0	0	19	-	0	0	0	0	0	0	-
% Articulated Trucks	s 0%	0%	0%	0%	0%	0%	-	0.1%	0.3%	0%	0%	0%	0.3%	-	0%	0%	0%	0%	0%	0%	-
Buses	s 14	0	0	18	0	32	-	0	19	0	0	0	19	-	0	0	0	0	0	0	-
% Buses	s 2.1%	0%	0%	2.7%	0%	2.4%	-	0%	0.3%	0%	0%	0%	0.3%	-	0%	0%	0%	0%	0%	0%	-
Bicycles on Road	i 0	0	0	0	0	0	-	0	0	0	0	0	0	-	0	0	0	0	0	0	-
% Bicycles on Road	i 0%	0%	0%	0%	0%	0%	-	0%	0%	0%	0%	0%	0%	-	0%	0%	0%	0%	0%	0%	-
Pedestrians	s -	-	-	-	-	-	4	-	-	-	-	-	-	31	-	-	-	-	-	-	13
% Pedestrians	š -	-	-	-	-	-	80.0%	-	-	-	-	-	-	91.2%	-	-	-	-	-	-	81.3%
Bicycles on Crosswalk	k -	-	-	-	-	-	1	-	-	-	-	-	-	3	-	-	-	-	-	-	3
% Bicycles on Crosswalk	-	-	-	-	-	-	20.0%	-	-	-	-	-	-	8.8%	-	-	-	-	-	-	18.8%

^{*}Pedestrians and Bicycles on Crosswalk. BL: Bear left, BR: Bear right, HL: Hard left, HR: Hard right, L: Left, R: Right, T: Thru, U: U-Turn

Tue May 4, 2021

Full Length (6 AM-9 AM, 3 PM-6 PM)

All Classes (Motorcycles, Lights, Single-Unit Trucks, Articulated Trucks, Buses, Pedestrians, Bicycles on Road, Bicycles on Crosswalk)

All Movements

ID: 833273, Location: 42.298674, -71.399752

Provided by: Precision Data Industries, LLC
(PDI)

Leg	Underprice W	/ay						Worcester Roa	d (Route 9)						
Direction	Northbound							Eastbound							
Time	HR	R	T	L	U	Арр	Ped*	R	BR	T	L	U	Арр	Ped*	Int
2021-05-04 6:00A	M 0	20	2	20	0	42	0	7	0	1142	122	9	1280	0	1781
7:00A	M 0	32	1	35	0	68	1	5	0	1368	216	20	1609	0	2647
8:00A	M 0	23	1	27	0	51	2	9	1	1425	286	45	1766	0	2904
3:00P	M 0	47	1	65	0	113	6	13	2	1282	271	48	1616	0	3777
4:00P	M 1	34	3	64	0	102	1	12	4	1293	257	52	1618	0	3751
5:00P	M 0	50	5	66	0	121	3	11	6	1293	227	60	1597	0	3715
Tol	al 1	206	13	277	0	497	13	57	13	7803	1379	234	9486	0	18575
% Approa	ch 0.2%	41.4%	2.6%	55.7%	0%	-	-	0.6%	0.1%	82.3%	14.5%	2.5%	-	-	-
% Tot	al 0%	1.1%	0.1%	1.5%	0%	2.7%	-	0.3%	0.1%	42.0%	7.4%	1.3%	51.1%	-	-
Motorcycl	es 0	0	1	0	0	1	-	0	0	5	0	0	5	-	7
% Motorcycl	es 0%	0%	7.7%	0%	0%	0.2%	-	0%	0%	0.1%	0%	0%	0.1%	-	0%
Ligh	ts 1	203	12	253	0	469	-	55	12	7644	1356	234	9301	-	18176
% Ligh	ts 100%	98.5%	92.3%	91.3%	0%	94.4%	-	96.5%	92.3%	98.0%	98.3%	100%	98.0%	-	97.9%
Single-Unit Trucl	(S 0	3	0	4	0	7	-	2	1	106	17	0	126	-	248
% Single-Unit Trucl	s 0%	1.5%	0%	1.4%	0%	1.4%	-	3.5%	7.7%	1.4%	1.2%	0%	1.3%	-	1.3%
Articulated Truc	cs 0	0	0	0	0	0	-	0	0	24	2	0	26	-	45
% Articulated Truc	s 0%	0%	0%	0%	0%	0%	-	0%	0%	0.3%	0.1%	0%	0.3%	-	0.2%
Bus	es 0	0	0	20	0	20	-	0	0	23	4	0	27	-	98
% Bus	es 0%	0%	0%	7.2%	0%	4.0%	-	0%	0%	0.3%	0.3%	0%	0.3%	-	0.5%
Bicycles on Roa	nd 0	0	0	0	0	0	-	0	0	1	0	0	1	-	1
% Bicycles on Ro	nd 0%	0%	0%	0%	0%	0%	-	0%	0%	0%	0%	0%	0%	-	0%
Pedestria	ns -	-	-	-	-	-	9	-	-	-	-	-	-	0	
% Pedestria	ns -	-	-	-	-	-	69.2%	-	-	-	-	-	-	-	-
Bicycles on Crosswa	lk -	-	-	-	-	-	4	-	-	-	-	-	-	0	
% Bicycles on Crosswa	lk -	-	-	-	-	-	30.8%	-	-	-	-	-	-	-	-

^{*}Pedestrians and Bicycles on Crosswalk. BL: Bear left, BR: Bear right, HL: Hard left, HR: Hard right, L: Left, R: Right, T: Thru, U: U-Turn

Tue May 4, 2021

AM Peak (7:45 AM - 8:45 AM)
All Classes (Motorcycles, Lights, Single-Unit Trucks, Articulated Trucks, Buses, Pedestrians, Bicycles on Road, Bicycles on Crosswalk)

All Movements

ID: 833273, Location: 42.298674, -71.399752

Provided by: Precision Data Industries, LLC (PDI)

Leg	Caldor Road							Worcester F	Road (Route	9)					Parking	-					
Direction	Southbound							Westbound							Northw	vestbo	und				
Time	R	T	BL	L	U	App	Ped*	R	T	L	HL	U	App	Ped*	HR	BR	BL	HL	U	App	Ped*
2021-05-04 7:45AM	Л 14	1	0	23	1	39	0	21	241	6	0	0	268	0	0	0	0	0	0	0	0
8:00AN	A 24	0	0	19	0	43	0	17	174	3	0	2	196	1	0	0	0	0	0	0	1
8:15AN	A 22	0	0	20	0	42	0	34	189	3	0	2	228	1	0	0	0	0	0	0	1
8:30AI	A 19	0	0	30	0	49	0	26	216	5	0	5	252	1	0	0	0	0	0	0	0
Tota	il 79	1	0	92	1	173	0	98	820	17	0	9	944	3	0	0	0	0	0	0	2
% Approac	h 45.7%	0.6%	0%	53.2%	0.6%	-	-	10.4%	86.9%	1.8%	0%	1.0%	-	-	0%	0%	0%	0%	0%	-	
% Tota	ıl 2.7%	0%	0%	3.1%	0%	5.9%	-	3.3%	27.9%	0.6%	0%	0.3%	32.1%	-	0%	0%	0%	0%	0%	0%	
PH	F 0.823	0.250	-	0.767	0.250	0.883	-	0.721	0.851	0.708	-	0.450	0.881	-	-	-	-	-	-	-	
Motorcycle	s 0	0	0	0	0	0	-	0	0	0	0	0	0	-	0	0	0	0	0	0	
% Motorcycle	s 0%	0%	0%	0%	0%	0%	-	0%	0%	0%	0%	0%	0%	-	0%	0%	0%	0%	0%	-	
Light	s 75	1	0	84	1	161	-	96	795	16	0	9	916	-	0	0	0	0	0	0	_
% Light	s 94.9%	100%	0%	91.3%	100%	93.1%	-	98.0%	97.0%	94.1%	0%	100%	97.0%	-	0%	0%	0%	0%	0%	-	
Single-Unit Truck	s 3	0	0	3	0	6	-	2	20	1	0	0	23	-	0	0	0	0	0	0	_
% Single-Unit Truck	s 3.8%	0%	0%	3.3%	0%	3.5%	-	2.0%	2.4%	5.9%	0%	0%	2.4%	-	0%	0%	0%	0%	0%	-	_
Articulated Truck	s 0	0	0	0	0	0	-	0	1	0	0	0	1	-	0	0	0	0	0	0	-
% Articulated Truck	s 0%	0%	0%	0%	0%	0%	-	0%	0.1%	0%	0%	0%	0.1%	-	0%	0%	0%	0%	0%	-	
Buse	s 1	0	0	5	0	6	-	0	4	0	0	0	4	-	0	0	0	0	0	0	_
% Buse	s 1.3%	0%	0%	5.4%	0%	3.5%	-	0%	0.5%	0%	0%	0%	0.4%	-	0%	0%	0%	0%	0%	-	_
Bicycles on Roa	d 0	0	0	0	0	0	-	0	0	0	0	0	0	-	0	0	0	0	0	0	-
% Bicycles on Roa	d 0%	0%	0%	0%	0%	0%	-	0%	0%	0%	0%	0%	0%	-	0%	0%	0%	0%	0%	-	
Pedestrian	s -	-	-	-	-	-	0	-	-	-	-	-	-	3	-	-	-	-	-	-	2
% Pedestrian	s -	-	-	-	-	-	-	-	-	-	-	-	-	100%	-	-	-	-	-	-	100%
Bicycles on Crosswal	k -	-	-	-	-	-	0	-	-	-	-	-	-	0	-	-	-	-	-	-	0
% Bicycles on Crosswal	k -	-	-	-	-	-	-	-	-	-	-	-	-	0%	-	-	-	-	-	-	0%

^{*}Pedestrians and Bicycles on Crosswalk. BL: Bear left, BR: Bear right, HL: Hard left, HR: Hard right, L: Left, R: Right, T: Thru, U: U-Turn

Tue May 4, 2021

AM Peak (7:45 AM - 8:45 AM)
All Classes (Motorcycles, Lights, Single-Unit Trucks, Articulated Trucks, Buses, Pedestrians, Bicycles on Road, Bicycles on Crosswalk)

All Movements

ID: 833273, Location: 42.298674, -71.399752

Provided by: Precision Data Industries, LLC (PDI)

Leg	Underprice	Way						Worcester Roa	ad (Route 9)						
Direction	Northboun	d						Eastbound							
Time	HR	R	T	L	U	Арр	Ped*	R	BR	T	L	U	App	Ped* In	t
2021-05-04 7:45AM	0	7	0	12	0	19	0	1	0	371	59	11	442	0	768
8:00AM	0	5	0	6	0	11	1	2	0	382	80	13	477	0	727
8:15AM	0	1	0	6	0	7	1	3	0	369	53	10	435	0	712
8:30AM	0	8	0	7	0	15	0	1	1	327	78	13	420	0	736
Total	0	21	0	31	0	52	2	7	1	1449	270	47	1774	0	2943
% Approach	0%	40.4%	0%	59.6%	0%	-	-	0.4%	0.1%	81.7%	15.2%	2.6%	-	-	-
% Total	0%	0.7%	0%	1.1%	0%	1.8%	-	0.2%	0%	49.2%	9.2%	1.6%	60.3%	-	-
PHF	-	0.656	-	0.646	-	0.684	-	0.583	0.250	0.948	0.844	0.904	0.930	-	0.958
Motorcycles	0	0	0	0	0	0	-	0	0	0	0	0	0	-	0
% Motorcycles	0%	0%	0%	0%	0%	0%	-	0%	0%	0%	0%	0%	0%	-	0%
Lights	0	21	0	24	0	45	-	7	0	1405	267	47	1726	-	2848
% Lights	0%	100%	0%	77.4%	0%	86.5%	-	100%	0%	97.0%	98.9%	100%	97.3%	-	96.8%
Single-Unit Trucks	0	0	0	1	0	1	-	0	1	37	2	0	40	-	70
% Single-Unit Trucks	0%	0%	0%	3.2%	0%	1.9%	-	0%	100%	2.6%	0.7%	0%	2.3%	-	2.4%
Articulated Trucks	0	0	0	0	0	0	-	0	0	4	0	0	4	-	5
% Articulated Trucks	0%	0%	0%	0%	0%	0%	-	0%	0%	0.3%	0%	0%	0.2%	-	0.2%
Buses	0	0	0	6	0	6	-	0	0	3	1	0	4	-	20
% Buses	0%	0%	0%	19.4%	0%	11.5%	-	0%	0%	0.2%	0.4%	0%	0.2%	-	0.7%
Bicycles on Road	0	0	0	0	0	0	-	0	0	0	0	0	0	-	0
% Bicycles on Road	0%	0%	0%	0%	0%	0%	-	0%	0%	0%	0%	0%	0%	-	0%
Pedestrians	-	-	-	-	-	-	2	-	-	-	-	-	-	0	
% Pedestrians	-	-	-	-	-	-	100%	-	-	-	-	-	-	-	
Bicycles on Crosswalk	-	-	-	-	-	-	0	-	-	-	-	-	-	0	
% Bicycles on Crosswalk	-	-	-	-	-	-	0%	-	-	-	-	-	-	-	

^{*}Pedestrians and Bicycles on Crosswalk. BL: Bear left, BR: Bear right, HL: Hard left, HR: Hard right, L: Left, R: Right, T: Thru, U: U-Turn

Tue May 4, 2021

PM Peak (3:30 PM - 4:30 PM) - Overall Peak Hour

All Classes (Motorcycles, Lights, Single-Unit Trucks, Articulated Trucks, Buses, Pedestrians, Bicycles on Road, Bicycles on Crosswalk)

All Movements

ID: 833273, Location: 42.298674, -71.399752

Provided by: Precision Data Industries, LLC
(PDI)

		_																			
.0	Caldor Roa							Worcester l	Road (Rou	te 9)					Parking L						
	Southbound							Westbound							Northwes						
Time	R	T	BL	L	U	App	Ped*	R	T	L	HL	U	App	Ped*	HR	BR	BL	HL	U	App	Ped*
2021-05-04 3:30PM	45	2	1	36	0	84	0	47	368	17	0	18	450	1	0	0	0	0	0	0	1
3:45PM	36	3	0	47	0	86	0	44	345	14	0	12	415	5	1	0	0	0	0	1	3
4:00PM	42	1	0	29	0	72	2	58	388	12	0	13	471	1	1	0	0	0	0	1	0
4:15PM	50	1	0	43	0	94	0	37	332	10	2	13	394	0	1	0	0	0	0	1	0
Total	173	7	1	155	0	336	2	186	1433	53	2	56	1730	7	3	0	0	0	0	3	4
% Approach	51.5%	2.1%	0.3%	46.1%	0%	-	-	10.8%	82.8%	3.1%	0.1%	3.2%	-	-	100%	0%	0%	0%	0%	-	-
% Total	4.5%	0.2%	0%	4.1%	0%	8.8%	-	4.9%	37.5%	1.4%	0.1%	1.5%	45.3%	-	0.1%	0%	0%	0%	0%	0.1%	-
PHF	0.865	0.583	0.250	0.824	-	0.894	-	0.802	0.923	0.779	0.250	0.778	0.918	-	0.750	-	-	-	-	0.750	-
Motorcycles	0	0	0	0	0	0	-	0	0	0	0	0	0	-	0	0	0	0	0	0	-
% Motorcycles	0%	0%	0%	0%	0%	0%	-	0%	0%	0%	0%	0%	0%	-	0%	0%	0%	0%	0%	0%	-
Lights	166	7	1	146	0	320	-	182	1407	53	2	56	1700	-	3	0	0	0	0	3	-
% Lights	96.0%	100%	100%	94.2%	0%	95.2%	-	97.8%	98.2%	100%	100%	100%	98.3%	-	100%	0%	0%	0%	0%	100%	-
Single-Unit Trucks	2	0	0	2	0	4	-	4	19	0	0	0	23	-	0	0	0	0	0	0	-
% Single-Unit Trucks	1.2%	0%	0%	1.3%	0%	1.2%	-	2.2%	1.3%	0%	0%	0%	1.3%	-	0%	0%	0%	0%	0%	0%	-
Articulated Trucks	0	0	0	0	0	0	-	0	3	0	0	0	3	-	0	0	0	0	0	0	-
% Articulated Trucks	0%	0%	0%	0%	0%	0%	-	0%	0.2%	0%	0%	0%	0.2%	-	0%	0%	0%	0%	0%	0%	-
Buses	5	0	0	7	0	12	-	0	4	0	0	0	4	-	0	0	0	0	0	0	-
% Buses	2.9%	0%	0%	4.5%	0%	3.6%	-	0%	0.3%	0%	0%	0%	0.2%	-	0%	0%	0%	0%	0%	0%	-
Bicycles on Road	0	0	0	0	0	0	-	0	0	0	0	0	0	-	0	0	0	0	0	0	-
% Bicycles on Road	0%	0%	0%	0%	0%	0%	-	0%	0%	0%	0%	0%	0%	-	0%	0%	0%	0%	0%	0%	-
Pedestrians	-	-	-	-	-	-	2	-	-	-	-	-	-	6	-	-	-	-	-	-	4
% Pedestrians	-	-	-	-	-	-	100%	-	-	-	-	-	-	85.7%	-	-	-	-	-	-	100%
Bicycles on Crosswalk	-	-	-	-	-	-	0	-	-	-	-	-	-	1	-	-	-	-	-	-	0
% Bicycles on Crosswalk	-	-	-	-	-	-	0%	-	-	-	-	-	-	14.3%	-	-	-	-	-	-	0%

^{*}Pedestrians and Bicycles on Crosswalk. BL: Bear left, BR: Bear right, HL: Hard left, HR: Hard right, L: Left, R: Right, T: Thru, U: U-Turn

Tue May 4, 2021

PM Peak (3:30 PM - 4:30 PM) - Overall Peak Hour

All Classes (Motorcycles, Lights, Single-Unit Trucks, Articulated Trucks, Buses, Pedestrians, Bicycles on Road, Bicycles on Crosswalk)

All Movements

ID: 833273, Location: 42.298674, -71.399752

Provided by: Precision Data Industries, LLC
(PDI)

													0 ' '		
Leg	Underprice Way	у						Worcester Ro	oad (Rou	ıte 9)					
Direction	Northbound							Eastbound							
Time	HR	R	T	L	U	Арр	Ped*	R	BR	T	L	U	Арр	Ped*	int
2021-05-04 3:30PM	1 0	12	0	13	0	25	1	1	0	333	70	13	417	0	976
3:45PM	0	19	0	19	0	38	2	5	0	323	59	11	398	0	938
4:00PM	1 1	5	0	20	0	26	0	2	0	331	75	13	421	0	991
4:15PM	0	9	0	15	0	24	0	4	0	314	73	12	403	0	916
Tota	1	45	0	67	0	113	3	12	0	1301	277	49	1639	0	3821
% Approach	0.9%	39.8%	0%	59.3%	0%	-	-	0.7%	0%	79.4%	16.9%	3.0%	-	-	-
% Total	0%	1.2%	0%	1.8%	0%	3.0%	-	0.3%	0%	34.0%	7.2%	1.3%	42.9%	-	-
PHI	0.250	0.592	-	0.838	-	0.743	-	0.600	-	0.977	0.923	0.942	0.973	-	0.964
Motorcycles	s 0	0	0	0	0	0	-	0	0	1	0	0	1	-	1
% Motorcycles	0%	0%	0%	0%	0%	0%	-	0%	0%	0.1%	0%	0%	0.1%	-	0%
Lights	1	45	0	59	0	105	-	12	0	1284	273	49	1618	-	3746
% Lights	100%	100%	0%	88.1%	0%	92.9%	-	100%	0%	98.7%	98.6%	100%	98.7%	-	98.0%
Single-Unit Trucks	0	0	0	2	0	2	-	0	0	10	2	0	12	-	41
% Single-Unit Trucks	0%	0%	0%	3.0%	0%	1.8%	-	0%	0%	0.8%	0.7%	0%	0.7%	-	1.1%
Articulated Trucks	0	0	0	0	0	0	-	0	0	2	0	0	2	-	5
% Articulated Trucks	0%	0%	0%	0%	0%	0%	-	0%	0%	0.2%	0%	0%	0.1%	-	0.1%
Buses	0	0	0	6	0	6	-	0	0	4	2	0	6	-	28
% Buses	0%	0%	0%	9.0%	0%	5.3%	-	0%	0%	0.3%	0.7%	0%	0.4%	-	0.7%
Bicycles on Road	0	0	0	0	0	0	-	0	0	0	0	0	0	-	0
% Bicycles on Road	0%	0%	0%	0%	0%	0%	-	0%	0%	0%	0%	0%	0%	-	0%
Pedestrians	-	-	-	-	-	-	3	-	-	-	-	-	-	0	, and the second
% Pedestrians	-	-	-	-	-	-	100%	-	-	-	-	-	-	-	
Bicycles on Crosswall	-	-	-	-	-	-	0	-	-	-	-	-	-	0	, and the second
% Bicycles on Crosswall	-	-	-	-	-	-	0%	-	-	-	-	-	-	-	-

^{*}Pedestrians and Bicycles on Crosswalk. BL: Bear left, BR: Bear right, HL: Hard left, HR: Hard right, L: Left, R: Right, T: Thru, U: U-Turn

217891 (9) Route 9 @ Oak Street TMC - TMC

Tue May 4, 2021
Full Length (6 AM-9 AM, 3 PM-6 PM)
All Classes (Motorcycles, Lights, Single-Unit Trucks, Articulated Trucks, Buses, Pedestrians, Bicycles on Road, Bicycles on Crosswalk)

All Movements

ID: 833275, Location: 42.303551, -71.332012

Provided by: Precision Data Industries, LLC (PDI)

Leg	Worcest		(Route	9)			Oak Stre								(Route 9)		- 1	Oak Stre						
Direction	Southbo	und					Westbou	ınd					Northbo	und					Eastbour	nd					
Time	R	T	L	U	App	Ped*	R	T	L	U	App	Ped*	R	T	L	U	App	Ped*	R	T	L	U	App	Ped*	Int
2021-05-04 6:00AM	36	36	125	0	197	0	47	517	29	8	601	0	34	61	32	0	127	0	44	1171	56	1	1272	0	2197
7:00AM	85	94	210	0	389	0	119	821	77	5	1022	0	57	126	114	0	297	0	64	1342	93	2	1501	3	3209
8:00AM	112	167	221	0	500	0	187	1033	83	9	1312	0	68	176	135	0	379	1	54	1260	123	8	1445	0	3636
3:00PM	163	183	162	0	508	0	161	1551	135	15	1862	0	67	137	154	0	358	0	118	1208	109	17	1452	0	4180
4:00PM	134	183	166	0	483	1	151	1304	115	12	1582	1	73	137	163	0	373	0	115	1183	127	27	1452	0	3890
5:00PM	147	183	168	0	498	3	152	1133	121	11	1417	0	48	153	147	0	348	0	131	1195	101	24	1451	2	3714
Total	677	846	1052	0	2575	4	817	6359	560	60	7796	1	347	790	745	0	1882	1	526	7359	609	79	8573	5	20826
% Approach	26.3%	32.9%	40.9%	0%	-	-	10.5%	81.6%	7.2%	0.8%	-	-	18.4%	42.0%	39.6%	0%	-	-	6.1%	85.8%	7.1%	0.9%	-	-	
% Total	3.3%	4.1%	5.1%	0%	12.4%	-	3.9%	30.5%	2.7%	0.3%	37.4%	-	1.7%	3.8%	3.6%	0%	9.0%	-	2.5%	35.3%	2.9%	0.4%	41.2%	-	-
Motorcycles	0	0	0	0	0	-	0	0	0	0	0	-	0	0	0	0	0	-	0	0	0	0	0	-	0
% Motorcycles	0%	0%	0%	0%	0%	-	0%	0%	0%	0%	0%	-	0%	0%	0%	0%	0%	-	0%	0%	0%	0%	0%	-	0%
Lights	655	828	1025	0	2508	-	796	6211	539	59	7605	-	336	766	724	0	1826	-	512	7170	592	79	8353	-	20292
% Lights	96.8%	97.9%	97.4%	0%	97.4%	-	97.4%	97.7%	96.3%	98.3%	97.6%	-	96.8%	97.0%	97.2%	0% 9	97.0%	-	97.3%	97.4%	97.2%	100%	97.4%	-	97.4%
Single-Unit Trucks	16	12	20	0	48	-	14	115	16	1	146	-	9	19	16	0	44	-	10	147	11	0	168	-	406
% Single-Unit Trucks	2.4%	1.4%	1.9%	0%	1.9%	-	1.7%	1.8%	2.9%	1.7%	1.9%	-	2.6%	2.4%	2.1%	0%	2.3%	-	1.9%	2.0%	1.8%	0%	2.0%	-	1.9%
Articulated Trucks	1	1	4	0	6	-	6	25	1	0	32	-	2	1	0	0	3	-	2	32	2	0	36	-	77
% Articulated Trucks	0.1%	0.1%	0.4%	0%	0.2%	-	0.7%	0.4%	0.2%	0%	0.4%	-	0.6%	0.1%	0%	0%	0.2%	-	0.4%	0.4%	0.3%	0%	0.4%	-	0.4%
Buses	5	5	3	0	13	-	1	8	4	0	13	-	0	3	5	0	8	-	2	10	4	0	16	-	50
% Buses	0.7%	0.6%	0.3%	0%	0.5%	-	0.1%	0.1%	0.7%	0%	0.2%	-	0%	0.4%	0.7%	0%	0.4%	-	0.4%	0.1%	0.7%	0%	0.2%	-	0.2%
Bicycles on Road	0	0	0	0	0	-	0	0	0	0	0	-	0	1	0	0	1	-	0	0	0	0	0	-	1
% Bicycles on Road	0%	0%	0%	0%	0%	-	0%	0%	0%	0%	0%	-	0%	0.1%	0%	0%	0.1%	-	0%	0%	0%	0%	0%	-	0%
Pedestrians	-	-	-	-	-	1	-	-	-	-	-	1	-	-	-	-	-	0	-	-	-	-	-	3	
% Pedestrians	-	-	-	-	-	25.0%	-	-	-	-	-	100%	-	-	-	-	-	0%	-	-	-	-	-	60.0%	-
Bicycles on Crosswalk	-	-	-	-	-	3	-	-	-	-	-	0	-	-	-	-	-	1	-	-	-	-	-	2	
% Bicycles on Crosswalk	-	-	-	-	-	75.0%	-	-			-	0%	-	-	-	-	-	100%	-	-	-	-	-	40.0%	

^{*}Pedestrians and Bicycles on Crosswalk. L: Left, R: Right, T: Thru, U: U-Turn

217891 (9) Route 9 @ Oak Street TMC - TMC

Tue May 4, 2021

AM Peak (8 AM - 9 AM)

All Classes (Motorcycles, Lights, Single-Unit Trucks, Articulated Trucks, Buses, Pedestrians, Bicycles on Road, Bicycles

on Crosswalk)

All Movements

ID: 833275, Location: 42.303551, -71.332012

Provided by: Precision Data Industries, LLC (PDI)

Leg	Worcest		(Route	9)			Oak Stre						Worcesto		(Route 9)			Oak Stre						
Direction	Southbo	und					Westbou	ınd					Northbou	ınd					Eastbour	nd					
Time	R	T	L	U	App	Ped*	R	T	L	U	App	Ped*	R	T	L	U	App	Ped*	R	T	L	U	App	Ped*	Int
2021-05-04 8:00AM	23	26	52	0	101	0	47	225	23	2	297	0	10	39	27	0	76	1	22	332	34	2	390	0	864
8:15AM	25	58	53	0	136	0	50	233	20	2	305	0	17	49	42	0	108	0	10	312	29	5	356	0	909
8:30AM	32	42	64	0	138	0	49	304	16	3	372	0	23	42	26	0	91	0	12	314	31	1	358	0	959
8:45AM	32	41	52	0	125	0	41	271	24	2	338	0	18	46	40	0	104	0	10	302	29	0	341	0	908
Total	112	167	221	0	500	0	187	1033	83	9	1312	0	68	176	135	0	379	1	54	1260	123	8	1445	0	3636
% Approach	22.4%	33.4%	44.2%	0%	-	-	14.3%	78.7%	6.3%	0.7%	-	-	17.9%	46.4%	35.6%	0%	-	-	3.7%	87.2%	8.5%	0.6%	-	-	
% Total	3.1%	4.6%	6.1%	0%	13.8%	-	5.1%	28.4%	2.3%	0.2%	36.1%	-	1.9%	4.8%	3.7%	0%	10.4%	-	1.5%	34.7%	3.4%	0.2%	39.7%	-	
PHF	0.875	0.720	0.863	-	0.906	-	0.935	0.850	0.865	0.750	0.882	-	0.739	0.898	0.804	-	0.877	-	0.614	0.949	0.904	0.400	0.926	-	0.948
Motorcycles	0	0	0	0	0	-	0	0	0	0	0	-	0	0	0	0	0	-	0	0	0	0	0	-	(
% Motorcycles	0%	0%	0%	0%	0%	-	0%	0%	0%	0%	0%	-	0%	0%	0%	0%	0%	-	0%	0%	0%	0%	0%	-	0%
Lights	104	161	215	0	480	-	184	1005	75	8	1272	-	65	168	130	0	363	-	49	1192	116	8	1365	-	3480
% Lights	92.9%	96.4%	97.3%	0%	96.0%	-	98.4%	97.3%	90.4%	88.9%	97.0%	-	95.6%	95.5%	96.3%	0%	95.8%	-	90.7%	94.6%	94.3%	100%	94.5%	-	95.7%
Single-Unit Trucks	7	3	5	0	15	-	1	23	7	1	32	-	2	8	3	0	13	-	3	55	5	0	63	-	123
% Single-Unit Trucks	6.3%	1.8%	2.3%	0%	3.0%	-	0.5%	2.2%	8.4%	11.1%	2.4%	-	2.9%	4.5%	2.2%	0%	3.4%	-	5.6%	4.4%	4.1%	0%	4.4%	-	3.4%
Articulated Trucks	0	1	0	0	1	-	2	4	0	0	6	-	1	0	0	0	1	-	2	12	1	0	15	-	23
% Articulated Trucks	0%	0.6%	0%	0%	0.2%	-	1.1%	0.4%	0%	0%	0.5%	-	1.5%	0%	0%	0%	0.3%	-	3.7%	1.0%	0.8%	0%	1.0%	-	0.6%
Buses	1	2	1	0	4	-	0	1	1	0	2	-	0	0	2	0	2	-	0	1	1	0	2	-	10
% Buses	0.9%	1.2%	0.5%	0%	0.8%	-	0%	0.1%	1.2%	0%	0.2%	-	0%	0%	1.5%	0%	0.5%	-	0%	0.1%	0.8%	0%	0.1%	-	0.3%
Bicycles on Road	0	0	0	0	0	-	0	0	0	0	0	-	0	0	0	0	0	-	0	0	0	0	0	-	(
% Bicycles on Road	0%	0%	0%	0%	0%	-	0%	0%	0%	0%	0%	-	0%	0%	0%	0%	0%	-	0%	0%	0%	0%	0%	-	0%
Pedestrians	-	-	-	-	-	0	-	-	-	-	-	0	-	-	-	-	-	0	-	-	-	-	-	0	
% Pedestrians	-	-	-	-	-	-	-	-	-	-	-	-	-	-	-	-	-	0%	-	-	-	-	-	-	
Bicycles on Crosswalk	-	-	-	-	-	0	-	-	-	-	-	0	-	-	-	-	-	1	-	-	-	-	-	0	
% Bicycles on Crosswalk	-	-	-	-	-	-	-	-	-	-	-	-	-	-	-	-	-	100%	-	-	-	-	-	-	

^{*}Pedestrians and Bicycles on Crosswalk. L: Left, R: Right, T: Thru, U: U-Turn

217891 (9) Route 9 @ Oak Street TMC - TMC

Tue May 4, 2021

PM Peak (3 PM - 4 PM) - Overall Peak Hour

All Classes (Motorcycles, Lights, Single-Unit Trucks, Articulated Trucks, Buses, Pedestrians, Bicycles on Road, Bicycles on Crosswalk)

All Movements

ID: 833275, Location: 42.303551, -71.332012

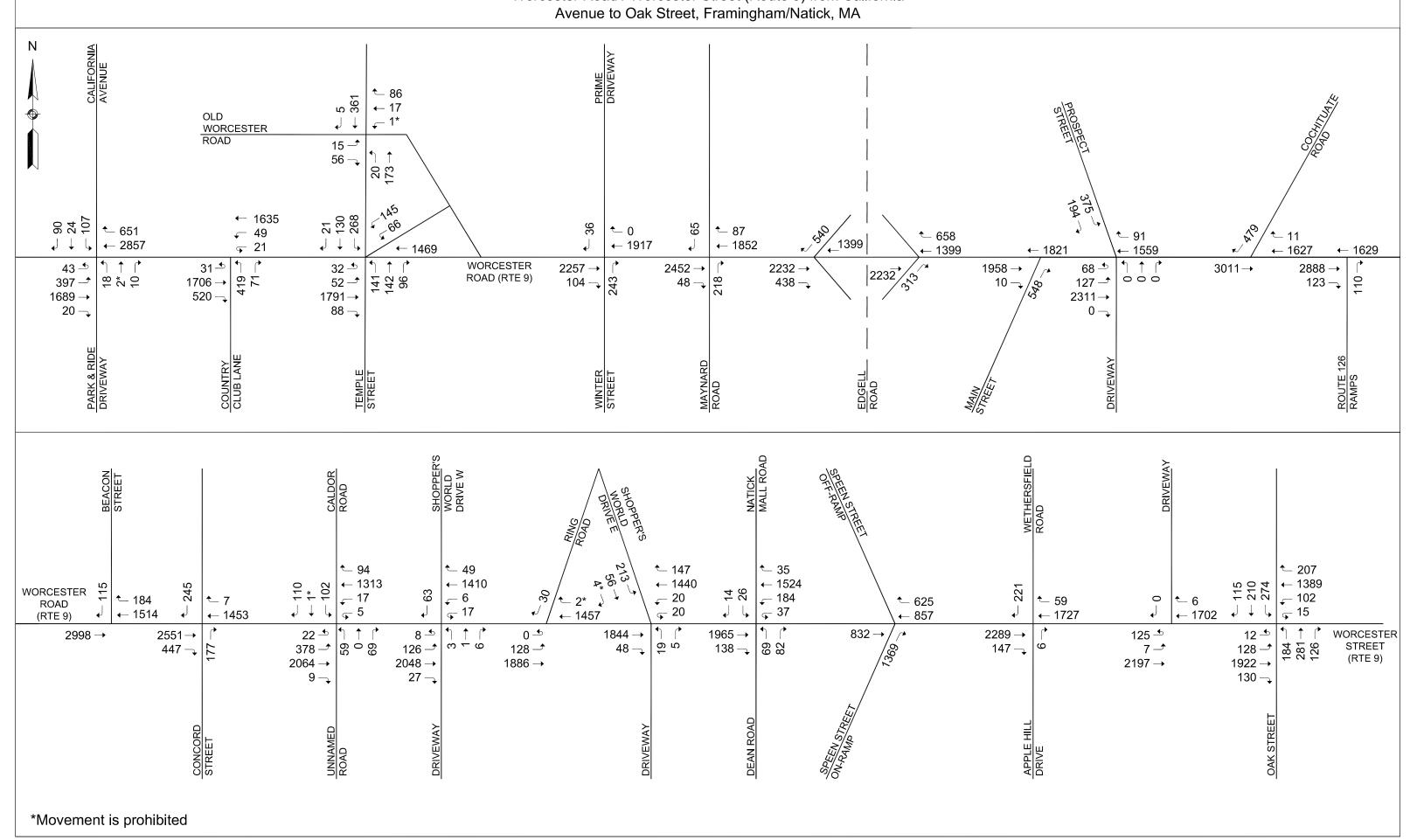
Provided by: Precision Data Industries, LLC (PDI)

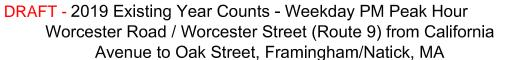
																						111, 1717			
Leg	Worcest	er Road	(Route !	9)			Oak Stre	et					1		(Route 9)				Oak Stre	et				ļ	
Direction	Southbo	und					Westbou	nd					Northbou	und					Eastbour	nd				ļ	
Time	R	T	L	U	App	Ped*	R	T	L	U	App	Ped*	R	T	L	U	App	Ped*	R	T	L	U	Арр	Ped*	Int
2021-05-04 3:00PM	30	41	44	0	115	0	44	390	27	3	464	0	16	43	38	0	97	0	25	341	31	5	402	0	1078
3:15PM	50	44	42	0	136	0	30	409	33	1	473	0	15	23	23	0	61	0	29	272	29	2	332	0	1002
3:30PM	48	57	44	0	149	0	34	371	36	6	447	0	22	29	52	0	103	0	34	295	21	6	356	0	1055
3:45PM	35	41	32	0	108	0	53	381	39	5	478	0	14	42	41	0	97	0	30	300	28	4	362	0	1045
Total	163	183	162	0	508	0	161	1551	135	15	1862	0	67	137	154	0	358	0	118	1208	109	17	1452	0	4180
% Approach	32.1%	36.0%	31.9%	0%	-	-	8.6%	83.3%	7.3%	0.8%	-	-	18.7%	38.3%	43.0% (0%	-	-	8.1%	83.2%	7.5%	1.2%	-	-	
% Total	3.9%	4.4%	3.9%	0%	12.2%	-	3.9%	37.1%	3.2%	0.4%	44.5%	-	1.6%	3.3%	3.7% (0%	8.6%	-	2.8%	28.9%	2.6%	0.4%	34.7%	-	
PHF	0.815	0.803	0.920	-	0.852	-	0.759	0.948	0.865	0.625	0.974	-	0.761	0.797	0.740	-	0.869	-	0.868	0.886	0.879	0.708	0.903	-	0.969
Motorcycles	0	0	0	0	0	-	0	0	0	0	0	-	0	0	0	0	0	-	0	0	0	0	0	-	- 0
% Motorcycles	0%	0%	0%	0%	0%	-	0%	0%	0%	0%	0%	-	0%	0%	0% (0%	0%	-	0%	0%	0%	0%	0%	-	0%
Lights	161	178	159	0	498	-	158	1515	131	15	1819	-	64	134	152	0	350	-	116	1182	107	17	1422	-	4089
% Lights	98.8%	97.3%	98.1%	0%	98.0%	-	98.1%	97.7%	97.0%	100%	97.7%	-	95.5%	97.8%	98.7% ()% 9	97.8%	-	98.3%	97.8%	98.2%	100%	97.9%	-	97.8%
Single-Unit Trucks	1	3	1	0	5	-	3	34	2	0	39	-	3	2	2	0	7	-	1	20	1	0	22	-	73
% Single-Unit Trucks	0.6%	1.6%	0.6%	0%	1.0%	-	1.9%	2.2%	1.5%	0%	2.1%	-	4.5%	1.5%	1.3% (0%	2.0%	-	0.8%	1.7%	0.9%	0%	1.5%	-	1.7%
Articulated Trucks	1	0	1	0	2	-	0	1	0	0	1	-	0	0	0	0	0	-	0	4	1	0	5	-	8
% Articulated Trucks	0.6%	0%	0.6%	0%	0.4%	-	0%	0.1%	0%	0%	0.1%	-	0%	0%	0% (0%	0%	-	0%	0.3%	0.9%	0%	0.3%	-	0.2%
Buses	0	2	1	0	3	-	0	1	2	0	3	-	0	1	0	0	1	-	1	2	0	0	3	-	10
% Buses	0%	1.1%	0.6%	0%	0.6%	-	0%	0.1%	1.5%	0%	0.2%	-	0%	0.7%	0% (0%	0.3%	-	0.8%	0.2%	0%	0%	0.2%	-	0.2%
Bicycles on Road	0	0	0	0	0	-	0	0	0	0	0	-	0	0	0	0	0	-	0	0	0	0	0	-	0
% Bicycles on Road	0%	0%	0%	0%	0%	-	0%	0%	0%	0%	0%	-	0%	0%	0% (0%	0%	-	0%	0%	0%	0%	0%	-	0%
Pedestrians	-	-	-	-	-	0	-	-	-	-	-	0	-	-	-	-	-	0	-	-	-	-	-	0	
% Pedestrians	-	-	-	-	-	-	-	-	-	-	-		-	-	-	-	-		-	-	-	-	-	-	
Bicycles on Crosswalk	-	-	-	-	-	0	-	-	-	-	-	0	-	-	-	-	-	0	-	-	-	-	-	0	
% Bicycles on Crosswalk	-	-	-	-	-	-	-	-	-	-	-	-	-	-	-	-	-	-	-	-	-	-	-	-	

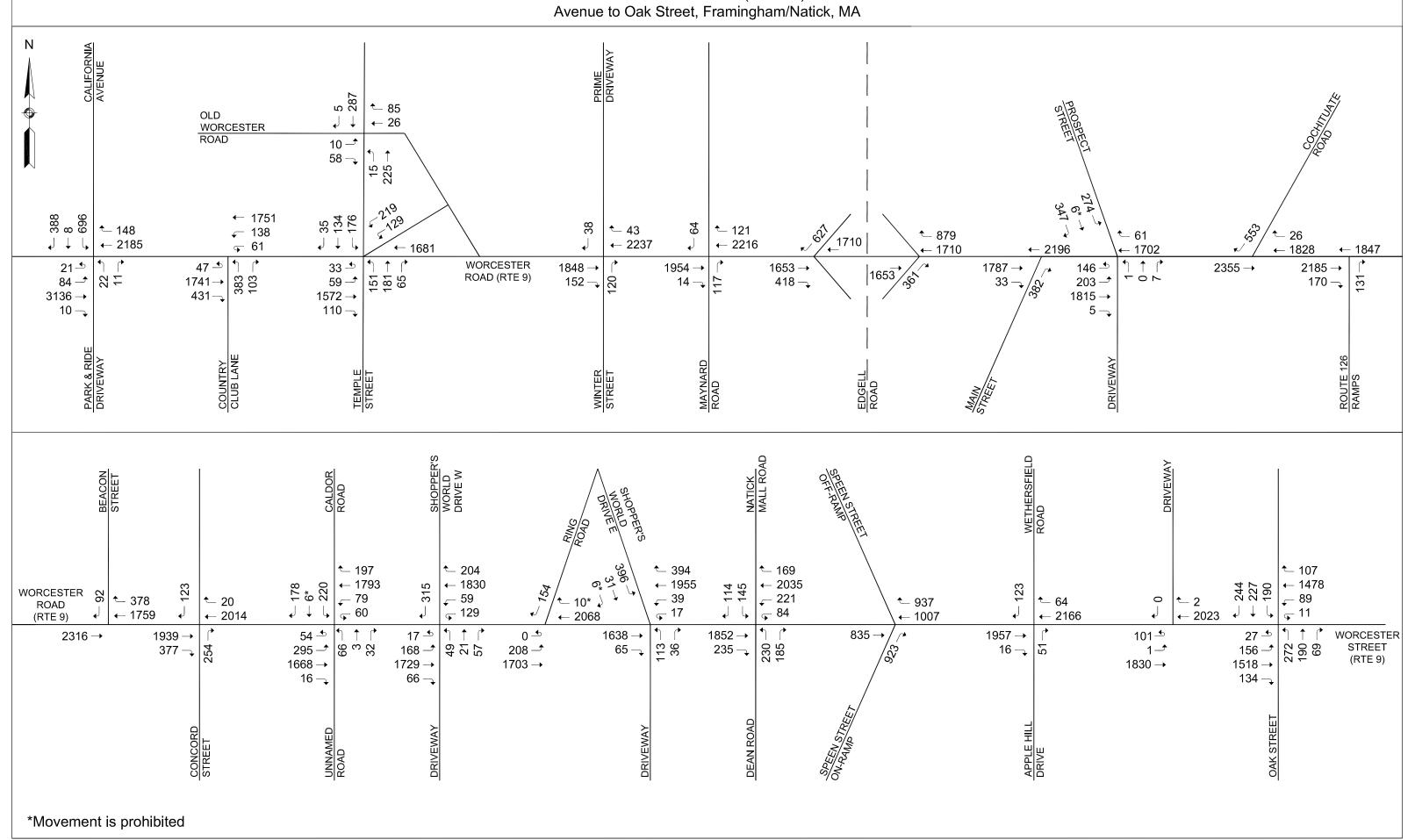
^{*}Pedestrians and Bicycles on Crosswalk. L: Left, R: Right, T: Thru, U: U-Turn

Part 3: HNTB 2019 Traffic Counts

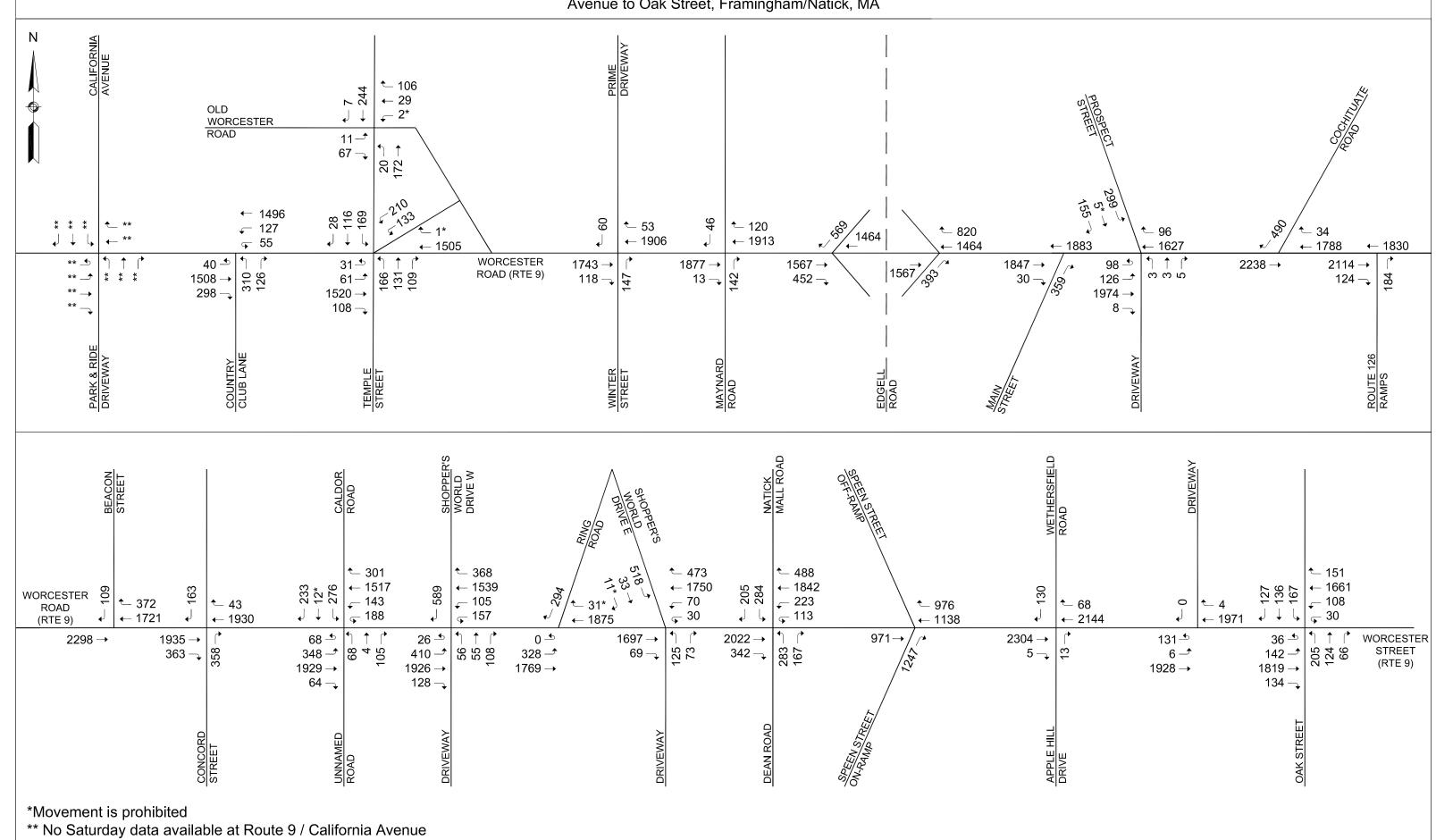




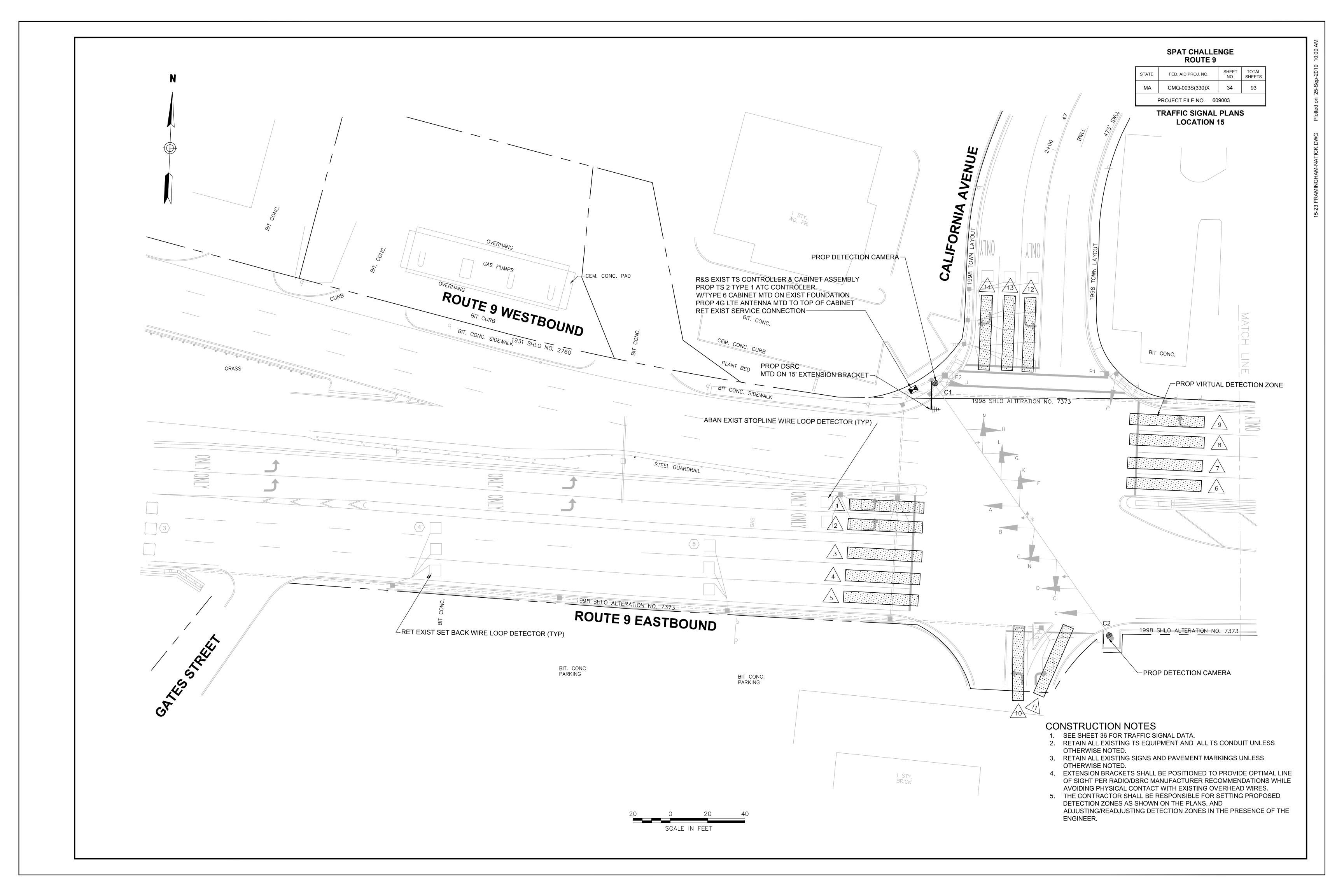


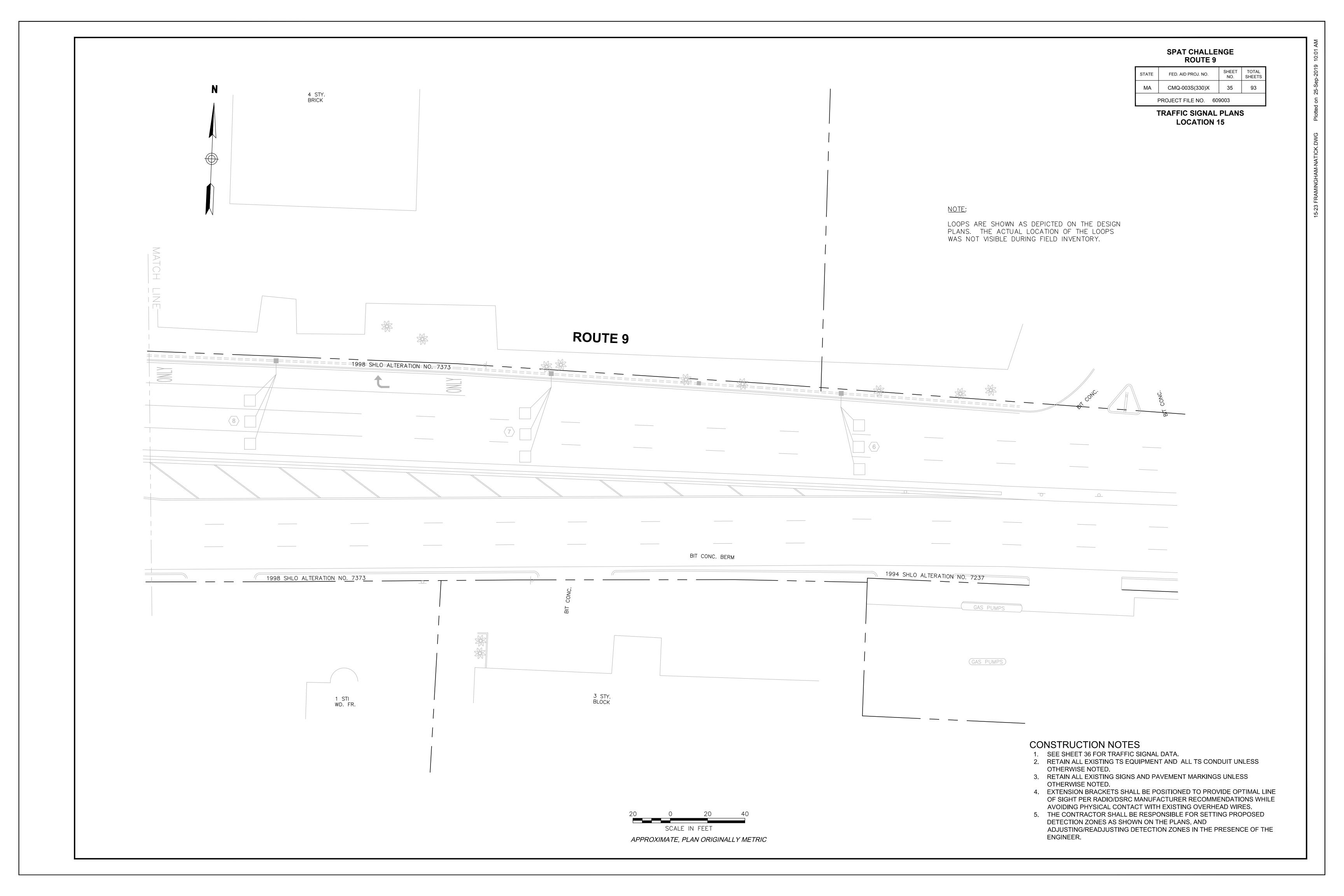


DRAFT - 2019 Existing Year Counts - Weekend SAT Peak Hour Worcester Road / Worcester Street (Route 9) from California Avenue to Oak Street, Framingham/Natick, MA



Part 3: Traffic Signal Data





TRAFFIC SIGNAL PLANS **LOCATION 15**

SEQUENCE & TIMING NOTES:

- 1. IF THE ASSIGNED RIGHT OF WAY FOR ANY TRAFFIC MOVEMENT IS TO REMAIN IN EFFECT DURING THE NEXT CALLED PHASE, THE SIGNAL INDICATIONS FOR THAT TRAFFIC MOVEMENT WILL NOT CHANGE DURING THE CLEARANCE INTERVAL.
- 2. THE RIGHT OF WAY MAY BE ASSIGNED TO ANY PHASE OR ANY COMBINATION OF NON-CONFLICTING PHASES.
- 3. IF CALLS EXIST ON ALL PHASES, THE ASSIGNMENT OF RIGHT OF WAY SHALL BE IN ACCORDANCE WITH THE PREFERENTIAL PHASE SEQUENCE.
- 4. IF THE ASSIGNED RIGHT-OF-WAY FOR ANY TRAFFIC MOVEMENT IS TO CHANGE DURING THE NEXT CALLED PHASE, THE SIGNAL INDICATION FOR THAT MOVEMENT WILL DISPLAY THE APPROPRIATE CLEARANCE INTERVALS.

ROUTE 9 A	T CALIFORNIA	AVENUE						
PAY ITEM	QUANTITY	DESCRIPTION						
	1	TS 2 TYPE 1 ATC CONTROLLER IN A 32/48 ATC CABINET						
	I	INSTALLED ON EXIST FOUNDATION						
	1	OVERHEAD DSRC UNIT W/ 4G LTE ANTENNA MTD TO CABINET						
	1	ETHERNET SWITCH						
	1	VEHICLE DETECTION SYSTEM (DIGITAL IP CAMERAS, VDP & CABLES						
	1	CABINET MONITOR UNIT						
816.15	1	VIDEO INTERFACE/ EXTENSION VIDEO UNIT						
010.10	1	15' EXTENSION BRACKET						
	6	LOOP DETECTOR AMPLIFIER						
	1	PROP PRE-EMPTION PHASE SELECTOR						
	1 CONNECTED VEHICLE SYSTEM W/RSU							

PLUS NECESSARY DUCT, CABLE, LABOR, MISCELLANEOUS MATERIAL AND EQUIPMENT TO COMPLETE THE INSTALLATION AND PROVIDE AN OPERATING TRAFFIC CONTROL SIGNAL.

																		7									
PROPOSED SEQUENCE AN	ID TIMING	FOR FULI	LY-A	4CTU	ATE	D CC)NTF	ROL ((ISOL	ATED))																
STREET	DIRECTION	HOUSINGS	1	2	3	4	5	6	7	8	9	10	11	12	13	14	15	16	17	18	19	20	21	22	23	24	FLASH OPER.
WORCESTER ROAD (ROUTE 9)	EB	A,B	GL	YL	RL	RL	RL	RL				RL	RL	RL				RL	RL	RL				RL	RL	RL	FR
WORCESTER ROAD (ROUTE 9)	EB	С	R	R	R	R	R	R				R	R	R				GVA	Υ	R				R	R	R	FY
WORCESTER ROAD (ROUTE 9)	EB	D,E	R	R	R	R	R	R				R	R	R				G	Υ	R				R	R	R	FY
WORCESTER ROAD (ROUTE 9)	WB	F	R	R	R	GVA	Υ	R				R	R	R				R	R	R				R	R	R	FY
WORCESTER ROAD (ROUTE 9)	WB	G,H,J	R	R	R	G	Υ	R				R	R	R				R	R	R				R	R	R	FY
BUS PARKING LOT	NB	N,0,P	R	R	R	R	R	R				G	Y	R				R	R	R				R	R	R	FR
CALIFORNIA AVENUE	SB	K,L,M	R	R	R	R	R	R				R	R	R				R	R	R				G	Υ	R	FR
PEDESTRIAN		ALL	DW	DW	DW	W/FDW	DW	DW				DW	DW	DW				DW	DW	DW				DW	DW	DW	OFF
						TIMIN	G IN	SEC	ONDS	<u> </u>												_					
MINIMUM GREEN (INITIAL)			5			5						5						5						5			
PASSAGE TIME (VEHICLE)			2			2						2						2						2			

25

25

OFF

NON-LOCK

øЗ

ø 4

Ø 1

ø 2

_

_

-

ø 5

60

60

4

MIN

NON-LOCK

ø 7

25

25

OFF

NON-LOCK

MAXIMUM 1

MAXIMUM 2

WALK (W)

RECALL

MEMORY

YELLOW CLEARANCE

PEDESTRIAN CLEARANCE

RED CLEARANCE

1. AUTOMATIC FLASHING OPERATION PER 2009 M.U.T.C.D., AS AMENDED.

APPROX. NORTH

- 2. * UPON PEDESTRIAN PUSH BUTTON ACTUATION
- 3. Ø4 & Ø8 DUAL ENTRY
- 4. MAXIMUM 1 = NORMAL OPERATION 5. MAXIMUM 2 = MON-FRI 0700-0900
- 6. STOP AND GO OPERATION FOR 24 HOURS PER DAY. FLASHING
- OPERATION FOR EMERGENCY ONLY. 7. DURING PEDESTRIAN INTERVAL, FDW THROUGH YELLOW OPERATION SHALL <u>NOT</u> BE IN EFFECT.

EXISTING PREFERENTIAL PHASING SEQUENCE

60

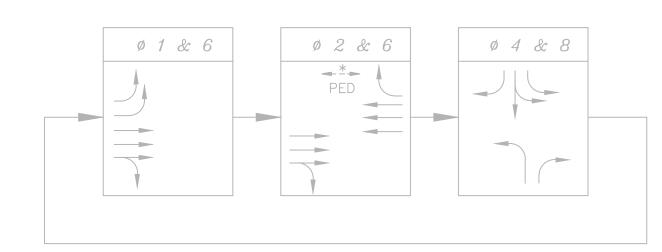
60

20

NON-LOCK NON-LOCK

4

MIN



30

30

	(ISTING PE HASING &		
DETECTOR & PRIORITY	PRE-EMPT PHASE ASSIGNMENT	MOVEMENT	VEHICLE PHASE ASSIGNMENT
D1	1	*	ø2
D2	2	→ → →	Ø1&Ø6
D3	3		Ø4

	E>	KISTING SIGNA	AL HEAD DAT	A	
M,N,R	A,B	C,F	D,E,G,H,J	K,L,M,N,O,P	P1-P2
R			R	R	(L.E.D.)
		ALL 12" LENS			

- 1. EMERGENCY VEHICLE PRE-EMPTION SIGNALS SHALL BE OPTICALLY TRANSMITTED BY OPTICAL EMITTERS MOUNTED IN EMERGENCY VEHICLES AND RECEIVED BY OPTICAL DETECTORS LOCATED AT EACH INTERSECTION.
- 2. PRE-EMPTION SIGNALS SHALL BE SERVICED ON A PRIORITY BASIS WITH DETECTORS D1, D2 OR D3 ASSIGNED DESCENDING PRIORITIES AS FOLLOWS: (D1 HIGHEST AND D3 LOWEST)
- 3. IN RESPONSE TO A PRE-EMPTION SIGNAL RECEIVED AT AN INTERSECTION BY OPTICAL DETECTOR D1 (OR D2, D3) THE CONTROLLER SHALL HOLD OR ADVANCE TO AND HOLD IN EMERGENCY VEHICLE PRE-EMPTION PHASE #1 (OR #2, #3) GREEN FOR A MINIMUM OF TEN (10) SECONDS OR UNTIL PRE-EMPTION SIGNAL CEASES. THE CONTROLLER SHALL THEN TIME PRE-EMPTION PHASE CLEARANCE (4 SECONDS: YELLOW AND 1 SECOND: ALL RED) AND SERVICE SUNSEQUENT EMERGENCY VEHICLE PRE-EMPTION PHASES AS NECESSARY.
- 4. MINIMUM GREEN AND NORMAL VEHICLE CLEARANCE SHALL BE PROVIDED ON PHASES THAT ARE TO BE TERMINATED BY PRE-EMPTION DEMAND.
- 5. OPTICOM STROBE SHALL BE ILLUMINATED WHENEVER ANY EMERGENCY VEHICLE PRE-EMPTION GREEN IS ON.

			EXISTII	NG DETECTOR	DATA		
DETEC	CTOR	NO. SECTION/ SIZE	NO. OF TURNS	OPERATIONS	DELAY /EXT	CALL PHASE	LOOP CONNECTION
1		4-6'X6'	.3	PRESENCE	0	Ø1	SERIES/
$\frac{2}{\sqrt{2}}$		4-6'X6'	.3	PRESENCE	0	ø1	SERIES/
3		3-6'X6'	3	PRESENCE	0	Ø6	SERIES
4		3-6'X6'	3	PRESENCE	0	Ø6	SERIES
5		3-6'X6'	3	PRESENCE	EXT 1 SEC	Ø6	SERIES
6		3-6'X6'	3	PRESENCE	0	ø2	SERIES
7		3-6'X6'	3	PRESENCE	0	ø2	SERIES
8		3-6'X6'	3	PRESENCE	EXT 1 SEC	ø2	SERIES
/ 9		4-6'X6'	3	PRESENCE	0	Ø4	SERIES/
10		4-6'X6'	.3	PRESENCE	0	Ø4	SERIES/
11		4-6'X6'	3	PRESENCE	DELAY 10 SEC	Ø4	SERIES/ PARALLEI
12		2-6'X6'	.3	PRESENCE	0	Ø8	SERIES
/13	3	2-6'X6'	3	PRESENCE	DELAY 10 SEC	Ø8	SERIES

PROPO	SED VIDEO DET	ECTION	DATA	
DETECTION ZONE	APPROACH/LANE	CAMERA	DELAY /EXT	CALL PHASE
1	ROUTE 9 EB LEFT-TURN LANE	C1	0	Ø1
2	ROUTE 9 EB LEFT-TURN LANE	C1	0	Ø1
3	ROUTE 9 EB THRU LANE	C2	0	Ø6
4	ROUTE 9 EB THRU LANE	C2	0	Ø6
5	ROUTE 9 EB THRU-RIGHT LANE	C2	0	Ø6
6	ROUTE 9 WB THRU LANE	C1	0	Ø2
7	ROUTE 9 WB THRU LANE	C1	0	Ø2
8	ROUTE 9 WB THRU LANE	C1	0	Ø2
9	ROUTE 9 WB RIGHT-TURN LANE	C1	0	Ø2
10	CALIFORNIA AVENUE NB LEFT-TURN LANE	C1	0	Ø4
11	CALIFORNIA AVENUE NB RIGHT-TURN LANE	C1	0	Ø4
12	CALIFORNIA AVENUE SB LEFT-TURN LANE	C2	0	Ø8
13	CALIFORNIA AVENUE SB LEFT-THRU LANE	C2	0	Ø8
14	CALIFORNIA AVENUE SB RIGHT-TURN LANE	C2	0	Ø8

NOTE: DELAY AND EXTENSION TIMINGS SHALL BE PROGRAMMED IN THE CONTROLLER ONLY

TRAFFIC SIGNAL PLANS **LOCATION 16**

SEQUENCE & TIMING NOTES:

- 1. IF THE ASSIGNED RIGHT OF WAY FOR ANY TRAFFIC MOVEMENT IS TO REMAIN IN EFFECT DURING THE NEXT CALLED PHASE, THE SIGNAL INDICATIONS FOR THAT TRAFFIC MOVEMENT WILL NOT CHANGE DURING THE CLEARANCE INTERVAL.
- 2. THE RIGHT OF WAY MAY BE ASSIGNED TO ANY PHASE OR ANY COMBINATION OF NON-CONFLICTING PHASES.
- 3. IF CALLS EXIST ON ALL PHASES, THE ASSIGNMENT OF RIGHT OF WAY SHALL BE IN ACCORDANCE WITH THE PREFERENTIAL PHASE SEQUENCE.
- 4. IF THE ASSIGNED RIGHT-OF-WAY FOR ANY TRAFFIC MOVEMENT IS TO CHANGE DURING THE NEXT CALLED PHASE, THE SIGNAL INDICATION FOR THAT MOVEMENT WILL DISPLAY THE APPROPRIATE CLEARANCE INTERVALS.

PROPOSED SEQUENCE AN	D TIMING	FOR FULL	_Y-/	\CTU	ATE) C(ONTR	OL ((ISOL	_ATE	D)																
STREET	DIRECTION	HOUSINGS	1	2	3	4	5	6	7	8	9	10	11	12	13	14	15	16	17	18	19	20	21	22	23	24	FLASH OPER.
WORCESTER ROAD (ROUTE 9)	EB	F	GL	YL	RL	RL	RL	RL				RL	RL	RL	RL	RL	RL	RL	RL	RL							FR
WORCESTER ROAD (ROUTE 9)	EB	C,D,L	R	R	R	R	R	R				R	R	R	R	R	R	G	Υ	R							FR
WORCESTER ROAD (ROUTE 9)	WB	E	RL	RL	RL	RL	RL	RL				RL	RL	RL	GL	YL	RL	RL	RL	RL							FR
WORCESTER ROAD (ROUTE 9)	WB	A	R	R	R	GV	Υ	R				R	R	R	R	R	R	R	R	R							FR
WORCESTER ROAD (ROUTE 9)	WB	В	R	R	R	G	Υ	R				R	R	R	R	R	R	R	R	R							FR
COUNTRY CLUB LANE	NB	G,H	R	R	R	R	R	R				G	Υ	R	R	R	R	R	R	R							FR
"RED SIGNAL AHEAD" SIGN	WB	J	ON	ON	ON	OFF	ON	ON				ON	ON	ON	ON	ON	ON	ON	ON	ON							OUT
																										<u> </u>	
																										<u> </u>	
					_																						
					I		G IN	√ SEC	CONL	7.S'	1	I						1	T					1	1		
MINIMUM GREEN (INITIAL)			5			5						5			5			5								<u> </u>	
PASSAGE TIME (VEHICLE)			2			2						2			2			2								<u> </u>	
MAXIMUM 1			15			55						20			15			55								<u> </u>	
MAXIMUM 2			20			60						30			20			60								<u> </u>	EMERGENCY ONLY
YELLOW CLEARANCE				4			4						4			4			4								Z Z
RED CLEARANCE					1			2						2			1			2							7GF
WALK (W)																											AEF O
PEDESTRIAN CLEARANCE																											Ш
RECALL				OFF			MIN						OFF			OFF			MIN								
MEMORY			NO	N-LC	OCK	NO	N-LC)CK				NO	N-LC	OCK	l NC	N-LC	DCK	NO	N-L(CK							

øЗ

ø 4

ø 5

ø 6

ø 7

ø 8

Ø 2

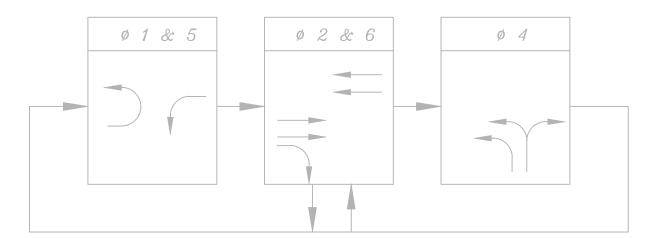
ø 1

NOTES:
1. AUTOMATIC FLASHING OPERATION PER 2009 M.U.T.C.D., AS

APPROX. NORTH

- AMENDED. 2. MAXIMUM 1 = NORMAL OPERATION
- 3. MAXIMUM 2 = NOT USED
- 4. STOP AND GO OPERATION FOR 24 HOURS PER DAY. FLASHING
- OPERATION FOR EMERGENCY ONLY.

EXISTING PREFERENTIAL PHASING SEQUENCE



EXISTING SIGNAL IDENTIFICATION



		R ITEMS REQUIRED
ROUTE 9 A	T COUNTRY CI	LUB LANE
PAY ITEM	QUANTITY	DESCRIPTION
	1	TS 2 TYPE 1 ATC CONTROLLER INSTALLED IN EXIST CABINET
	1	OVERHEAD DSRC UNIT W/ 4G LTE ANTENNA MTD TO CABINET
	1	ETHERNET SWITCH
	1	VEHICLE DETECTION SYSTEM (DIGITAL IP CAMERA, VDP & CABLES)
	1	VIDEO INTERFACE/ EXTENSION VIDEO UNIT
	1	CONNECTED VEHICLE SYSTEM W/RSU
816.16		
0.00		

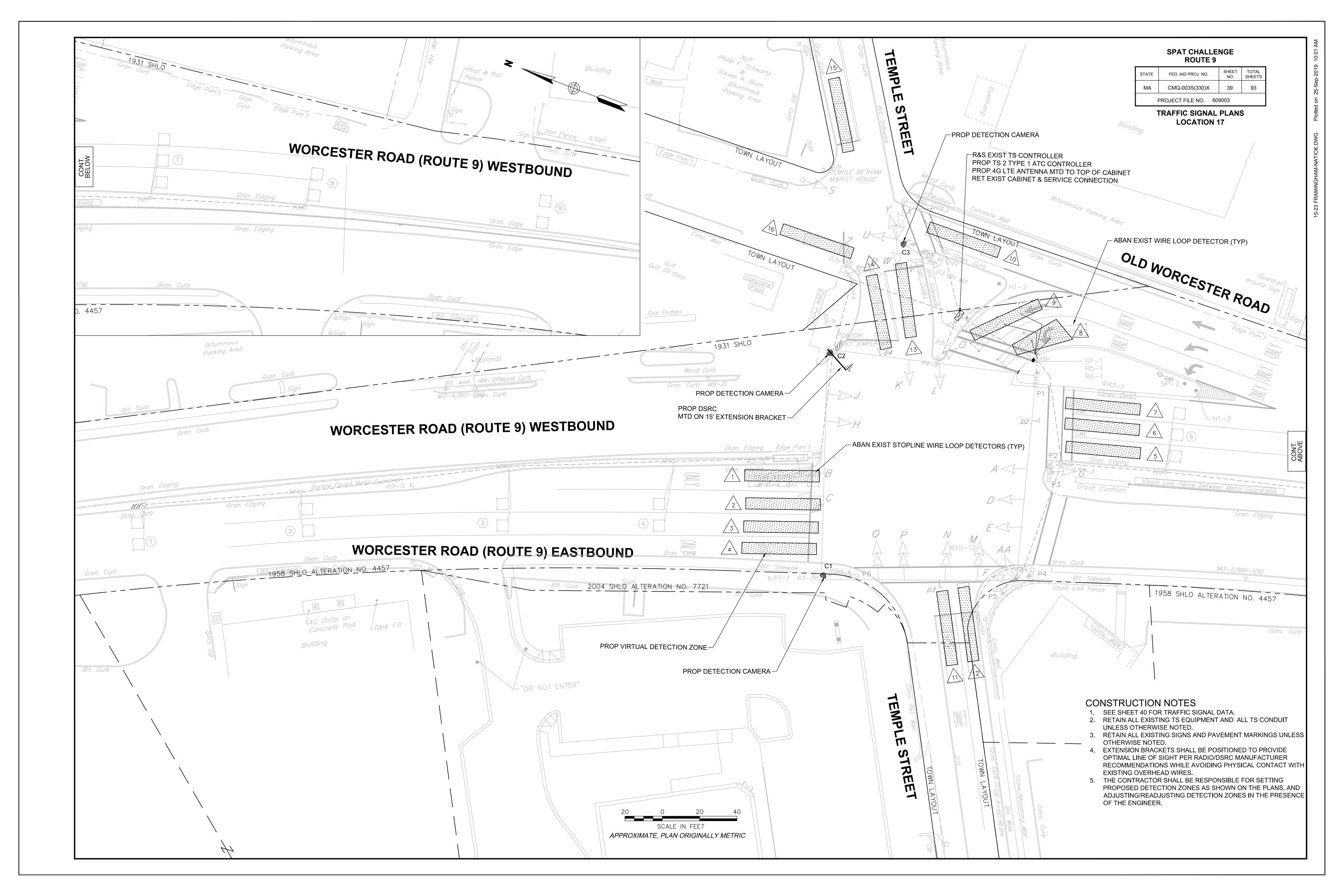
PLUS NECESSARY DUCT, CABLE, LABOR, MISCELLANEOUS MATERIAL AND EQUIPMENT TO COMPLETE THE INSTALLATION AND PROVIDE AN OPERATING TRAFFIC CONTROL SIGNAL.

PROPOSED VIDEO DETECTION DATA

DETECTION ZONE	APPROACH/LANE	CAMERA	DELAY /EXT	CALL PHASE
1	ROUTE 9 EB U-TURN LANE	C1	0	Ø1
2	ROUTE 9 EB THRU LANE	C1	0	Ø6
3	ROUTE 9 EB THRU LANE	C2	0	Ø6
4	ROUTE 9 EB RIGHT-TURN LANE	C2	0	Ø6
5	ROUTE 9 WB LEFT-TURN LANE	C2	0	Ø5
6	ROUTE 9 WB THRU LANE	C1	0	Ø2
7	ROUTE 9 WB THRU LANE	C1	0	Ø2

COUNTRY CLUB LANE NB LEFT-RIGHT LANE NOTE: DELAY AND EXTENSION TIMINGS SHALL BE PROGRAMMED IN THE CONTROLLER ONLY

COUNTRY CLUB LANE NB LEFT-TURN LANE



TS 2 TYPE 1 ATC CONTROLLER INSTALLED IN EXIST CABINET

OVERHEAD DSRC UNIT W/ 4G LTE ANTENNA MTD TO CABINET

R&S EXIST VEHICLE DETECTION CAMERA

CONNECTED VEHICLE SYSTEM W/RSU

VIDEO INTERFACE/ EXTENSION VIDEO UNIT

VEHICLE DETECTION SYSTEM (DIGITAL IP CAMERAS, VDP & CABLES)

	CABLE, LABOR, MISCELLANEOUS MATERIAL AND ETHE INSTALLATION AND PROVIDE AN OPERATING

ETHERNET SWITCH

15' EXTENSION BRACKET

ROUTE 9 AT TEMPLE STREET

PAY ITEM QUANTITY

TRAFFIC CONTROL SIGNAL

		DETE	CTOR DATA			
DETECTOR NO.	NO. SECTION/ SIZE	NO. OF TURNS	OPERATIONS	DELAY /EXT	CALL PHASE	LOOP CONNECTION
$\langle 1 \rangle$	2-1.8mX1.8m	3	PRESENCE	0	ø3	SERIES
2	2-1.8mX1.8m	3	PRESENCE	0	ø3	SERIES
(3)	2-1.8mX1.8m	3	PRESENCE	0	ø3	SERIES
4	2-1.8mX1.8m	3	PRESENCE	0	ø3	SERIES
	3-1.8mX1.8m	3	PRESENCE	0	ø1	SERIES_
6	3-1.8mX1.8m	3	PRESENCE	0	ø3	SERIES
\(7 \)	3-1.8mX1.8m	3	PRESENCE	0	ø3	SERIES
(8)	2-1.8mX1.8m	3	PRESENCE	0	ø3	SERIES
9	2-1.8mX1.8m	3	PRESENCE	0	ø3	SERIES
- (10)	1-1.8mX6.0m	2	PRESENCE	FXT Ø4	ø3	SINGLE
	3-1.8mX1.8m	3	PRESENCE	FXT Ø4	ø3	SERIES_
	2-1.8mX6.0m QUADRUPOLE	2-4-2	PRESENCE	0	ø1	SERIES_
- (13)	2-1.8mX6.0m QUADRUPOLE	2-4-2	PRESENCE	0	ø1	SERIES_
14	1-1.8mX6.0m	2	PRESENCE	0	Ø6	SINGLE
- (15)	2-1.8mX6.0m	2	PRESENCE	0	ø7	SERIES_
- (16)	2-1.8mX6.0m	2	PRESENCE	0	ø7	SERIES_
- (17)	2-1.8mX1.8m	.3	PRESENCE	0	Ø6	SERIES_

DETECTION ZONE	APPROACH/LANE	CAMERA	DELAY /EXT	CALL PHAS
1	ROUTE 9 EB LEFT-TURN LANE	C2	0	Ø1
2	ROUTE 9 EB THRU LANE	C2	0	Ø3
3	ROUTE 9 EB THRU LANE	C1	0	Ø3
4	ROUTE 9 EB RIGHT-TURN LANE	C1	0	Ø3
5	ROUTE 9 WB THRU LANE	C2	0	Ø3
6	ROUTE 9 WB THRU LANE	C2	0	Ø3
7	ROUTE 9 WB THRU LANE	C2	0	Ø3
8	ROUTE 9 JUG HANDLE WB LEFT-TURN LANE	C1	0	Ø1
9	ROUTE 9 JUG HANDLE WB THRU LANE	C1	0	Ø1
10	OLD WORCESTER ROAD WB THRU LANE	C3	0	Ø3
11	TEMPLE STREET NB LEFT-TURN LANE	C2	0	Ø7
12	TEMPLE STREET NB THRU-RIGHT LANE	C2	0	Ø7
13	TEMPLE STREET NB THRU LANE	C1	0	Ø7
14	TEMPLE STREET SB	C1	0	Ø6
15	TEMPLE STREET SB	C3	0	Ø6
16	OLD WORCESTER ROAD EB LEFT-RIGHT LANE	C3	0	Ø3

NOTE: DELAY AND EXTENSION TIMINGS SHALL BE PROGRAMMED IN THE CONTROLLER ONLY

23	24	FLASHING	SEQUENCE & TIMING NOTES:
20	2.7	OPERATION	1. IF THE ASSIGNED RIGHT OF WAY FOR ANY TRAFFIC MOVEMENT IS TO REMAIN IN EFFECT DURING THE NEXT CALLED PHASE, THE SIGNAL INDICATIONS FOR THAT TRAFFIC MOVEMENT WILL NOT CHANGE DURING THE CLEARANCE INTERVAL.
			2. THE RIGHT OF WAY MAY BE ASSIGNED TO ANY PHASE OR ANY COMBINATION OF NON-CONFLICTING PHASES.
			3. IF CALLS EXIST ON ALL PHASES, THE ASSIGNMENT OF RIGHT OF WAY SHALL BE IN ACCORDANCE WITH THE PREFERENTIAL PHASE SEQUENCE.
		←FR-	4. IF THE ASSIGNED RIGHT-OF-WAY FOR ANY TRAFFIC MOVEMENT IS TO CHANGE DURING THE NEXT CALLED PHASE, THE SIGNAL INDICATION FOR
		FY	THAT MOVEMENT WILL DISPLAY THE APPROPRIATE CLEARANCE INTERVALS.
		FY	
		−FY→	
		FY	
		FY	
		FR	
		FR	

OUT

OUT

- |

5

4

R | G | Y | R | R | R | R | R | G | Y | R | G | Y | R | U,V W,X Y,Z EB-WB | P5-P6 | DW | DW | DW | DW | DW NON-LOCK LOCK NON-LOCK NON-LOCK NON-LOCK OFF OFF MIN OFF OFF øЗ ø6 ø7 ø2 ø5 ø8

EXISTING PREFERENTIAL PHASE SEQUENCE

PROPOSED SEQUENCE AND TIMING

DIRECTION HOUSING 1 2 3 4 5 6 7 8 9 10 11 12 13 14 15 16 17 18 19 20 21 22

15

15

25

70

APPROACH

MINIMUM INTERVAL

MAXIMUM 1

MAXIMUM 2

VEHICLE EXTENSION

YELLOW CLEARANCE

PEDESTRIAN INTERVAL

WORCESTER RD (RT9)

OLD WORCESTER ROAD

OLD WORCESTER ROAD EB

1. AUTOMATIC FLASHING OPERATION PER

2. * UPON PEDESTRIAN PUSH BUTTON ACTUATION

9. STOP AND GO OPERATION FOR 24 HOURS PER DAY. FLASHING OPERATION FOR EMERGENCY ONLY.

TEMPLE STREET

TEMPLE STREET

TEMPLE STREET

TEMPLE STREET

TEMPLE STREET

DETECTOR

3. P = PERMISSIVE 4. Ø1 CALLS Ø2 5. Ø6 CALLS Ø7 6. Ø7 CALLS Ø8

RECALL

NOTES:

PEDESTRIAN X-ING

PEDESTRIAN X-ING

M.U.T.C.D. SECTION 4D.12.

7. MAXIMUM 1 = NORMAL OPERATION

8. MAXIMUM 2 = NOT USED

JUG HANDLE

EΒ

EB

EΒ

WB

WB

NB

SB

SB

NB

SB

SB-J

RED CLEARANCE

25

C,E

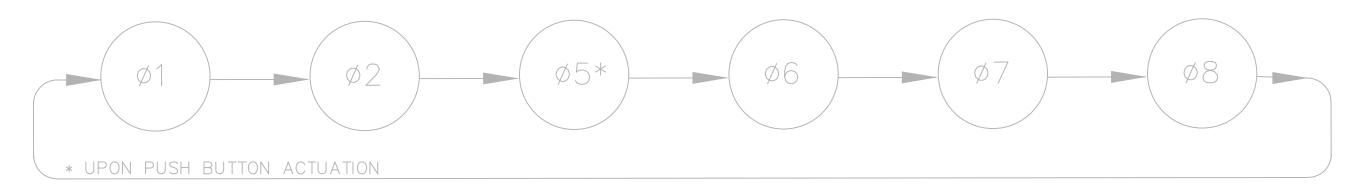
K,L

M,N,O

P,Q

5

4



		EXISTING	SIGNAL HEAD) DATA		
AA	A,B	C,E,G,J,K,L,0 R,S,T,U,V,Y,Z	D,H	F	M,N,P,Q,W,X	ALL
			ALL 300mm LEN	S		

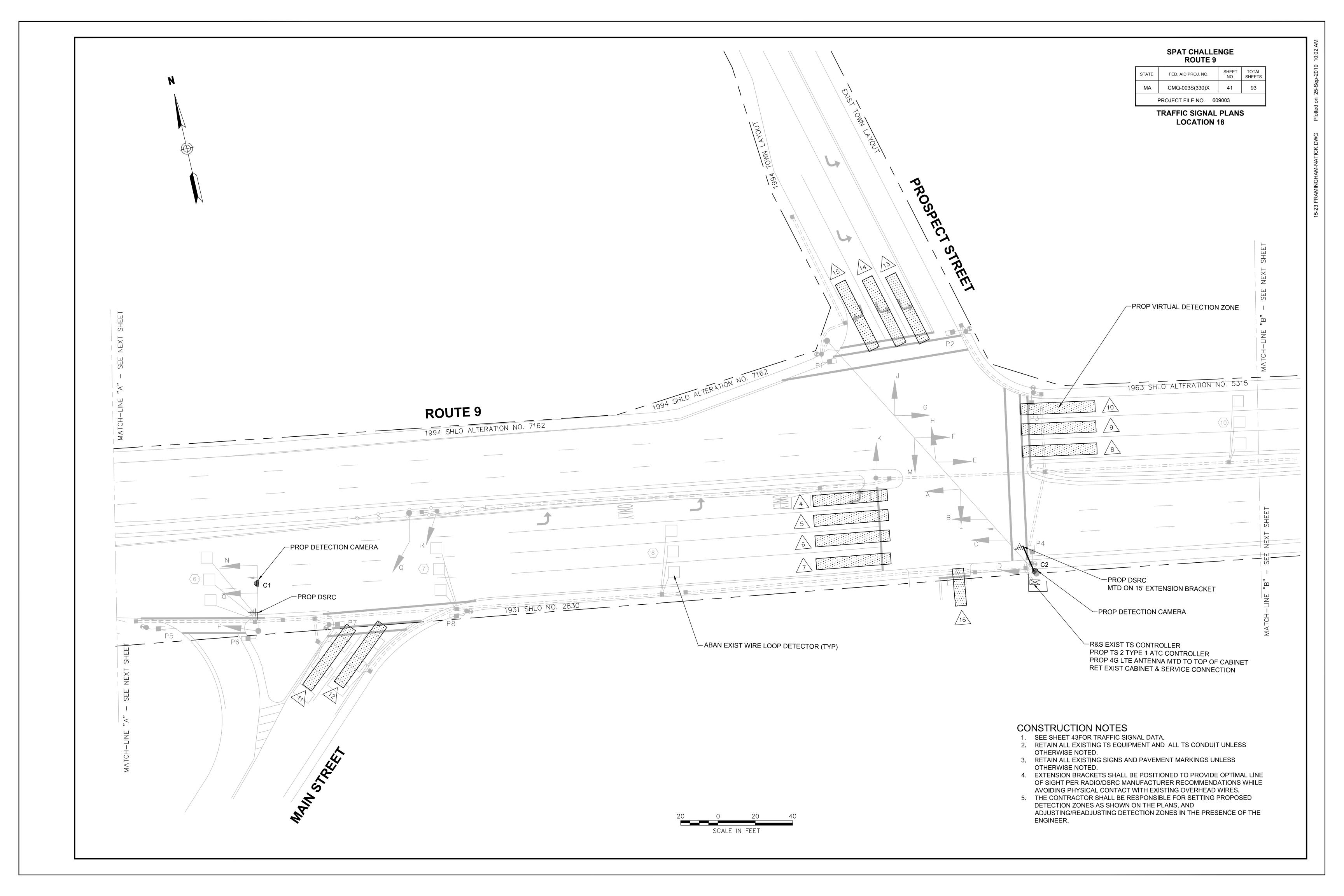
NOTES: 1. SIGNAL HEAD AA SHALL BE RIGID MOUNTED AND EQUIPPED WITH 125mm ± LOUVERED BACKPLATES. 2. SIGNAL DISPLAYS ON HEAD AA SHALL BE OPTICALLY PROGRAMMABLE.


EXISTING PRE-EMPTION
PHASING & PRIORITY

RECEIVER PRIORITY	MOVEMENT	EX
D1		1.
D2		2
D3	1	3
D4		
D5		4.

XISTING EMERGENCY VEHICLE PRE-EMPTION OPERATION.

- EMERGENCY VEHICLE PRE-EMPTION SIGNALS SHALL BE OPTICALLY TRANSMITTED BY OPTICAL EMITTERS MOUNTED IN EMERGENCY VEHICLES AND RECEIVED BY OPTICAL DETECTORS LOCATED AT EACH INTERSECTION.
- PRE-EMPTION SIGNALS SHALL BE SERVICED ON A PRIORITY BASIS WITH DETECTORS D1, D2, D3 OR D4 ASSIGNED DESCENDING PRIORITIES AS FOLLOWS: (D1 HIGHEST AND D4 LOWEST)
- IN RESPONSE TO A PRE-EMPTION SIGNAL RECEIVED AT AN INTERSECTION BY OPTICAL DETECTOR D1 (OR D2, D3, D4) THE CONTROLLER SHALL HOLD OR ADVANCE TO AND HOLD IN EMERGENCY VEHICLE PRE-EMPTION PHASE #1 (OR #2, #3, #4) GREEN FOR A MINIMUM OF TEN (10) SECONDS OR UNTIL PRE-EMPTION SIGNAL CEASES. THE CONTROLLER SHALL THEN TIME PRE-EMPTION PHASE CLEARANCE (4 SECONDS: YELLOW AND 1 SECOND: ALL RED) AND SERVICE SUBSEQUENT EMERGENCY VEHICLE PRE-EMPTION PHASES AS NECESSARY.
- MINIMUM GREEN AND NORMAL VEHICLE CLEARANCE SHALL BE PROVIDED ON PHASES THAT ARE TO BE TERMINATED BY PRE-EMPTION DEMAND.





TRAFFIC SIGNAL PLANS **LOCATION 18**

SEQUENCE & TIMING NOTES:

- REMAIN IN EFFECT DURING THE NEXT CALLED PHASE, THE SIGNAL INDICATIONS FOR THAT TRAFFIC MOVEMENT WILL NOT CHANGE DURING
- 2. THE RIGHT OF WAY MAY BE ASSIGNED TO ANY PHASE OR ANY COMBINATION OF NON-CONFLICTING PHASES.
- 3. IF CALLS EXIST ON ALL PHASES, THE ASSIGNMENT OF RIGHT OF WAY
- 4. IF THE ASSIGNED RIGHT-OF-WAY FOR ANY TRAFFIC MOVEMENT IS TO THAT MOVEMENT WILL DISPLAY THE APPROPRIATE CLEARANCE

LIST C	F MAJO	R ITEMS REQUIRED
ROUTE 9 A	T PROSPECT S	STREET
PAY ITEM	QUANTITY	DESCRIPTION
	1	TS 2 TYPE 1 ATC CONTROLLER INSTALLED IN EXIST CABINET
	1	OVERHEAD DSRC UNIT W/ 4G LTE ANTENNA MTD TO CABINET
	1	ADDITIONAL OVERHEAD DSRC
	1	ETHERNET SWITCH
	1	VEHICLE DETECTION SYSTEM (DIGITAL IP CAMERAS, VDP & CABLE
	1	CABINET MONITOR UNIT
816.18	1	VIDEO INTERFACE/ EXTENSION VIDEO UNIT
010.10	1	15' EXTENSION BRACKET
	1	CONNECTED VEHICLE SYSTEM W/RSU

- PLUS NECESSARY DUCT, CABLE, LABOR, MISCELLANEOUS MATERIAL AND
- EQUIPMENT TO COMPLETE THE INSTALLATION AND PROVIDE AN OPERATING TRAFFIC CONTROL SIGNAL.

ø 9*

PED

ø 8

- 1. IF THE ASSIGNED RIGHT OF WAY FOR ANY TRAFFIC MOVEMENT IS TO THE CLEARANCE INTERVAL.
- SHALL BE IN ACCORDANCE WITH THE PREFERENTIAL PHASE SEQUENCE.
- CHANGE DURING THE NEXT CALLED PHASE, THE SIGNAL INDICATION FOR INTERVALS.

STREET	DIRECTION	HOUSINGS	1	2 3	4 5 6	7 8 9	10 11 12	13 14 15	16 17 18	FLASH OPER.
WORCESTER ROAD (ROUTE 9)	EB	A	GL	GL GL	GL YL RL	RL RL RL	RL RL RL	RL RL RL	RL RL RL	FRL
WORCESTER ROAD (ROUTE 9)	EB	B,C	GV	GV GV	GV GV GV	GV Y R	R R R	R R R	R R R	FY
WORCESTER ROAD (ROUTE 9)	EB	D	G	G G	G G G	G Y R	R R R	R R R	R R R	FY
WORCESTER ROAD (ROUTE 9)	EB	N,O	R	R R	GV GV GV	GV Y R	R R R	R R R	R R R	FY
WORCESTER ROAD (ROUTE 9)	EB	Р	R	RR	G G G	GYR	R R R	R R R	R R R	FY
WORCESTER ROAD (ROUTE 9)	WB	E,F	R	R R	R R R	GV Y R	R R R	R R R	R R R	FY
WORCESTER ROAD (ROUTE 9)	WB	G	R	R R	R R R	G Y R	R R R	R R R	R R R	FY
MAIN STREET	NB	Q,R	GR	YR RR	RR RR RR	RR RR RR	RR RR RR	RR RR RR	RR RR RR	FRR
PROSPECT STREET	SB	H	RL	RL RL	RL RL RL	RL RL RL	GL YL RL	RL RL RL	RL RL RL	FRL
PROSPECT STREET	SB	J,K	R	R R	R R R	R R R	GYR	R R R	R R R	FR
DRIVEWAY	NB	L,M	R	R R	R R R	R R R	R R R	G Y R	R R R	FR
PEDESTRIAN		P1-P2	DW	DW DW	DW DW DW	DW DW DW	DW DW DW	DW DW DW	W FDW DW	OFF
PEDESTRIAN		P3-P4	DW	DW DW	DW DW DW	DW DW DW	DW DW DW	DW DW DW	DW DW DW	OFF
PEDESTRIAN		P5-P8	DW	DW DW	DW DW DW	W FDW DW	DW DW DW	DW DW DW	DW DW DW	OFF
				TIMIN	G IN SECONDS					
MINIMUM GREEN (INITIAL)			5		5	5	5	5		
PASSAGE TIME (VEHICLE)			2		2	2	2	2		
MAXIMUM 1			20		15	70	15	20		· ·
MAXIMUM 2			15		20	110	15	15		\longrightarrow
YELLOW CLEARANCE				3	3	3	4	4		Z III>
RED CLEARANCE				1	1	4	2	2	4	IERGENCY ONLY
WALK (W)									7	14
PEDESTRIAN CLEARANCE									22	$oxed{oxed}$
RECALL				OFF	OFF	MIN	OFF	OFF		
MEMORY			NON	-LOCKING	NON-LOCKING	LOCKING	NON-LOCKING	NON-LOCKING		
NOTES:										

øЗ

ø 4

AUTOMATIC FLASHING OPERATION PER 2009 M.U.T.C.D., AS

APPROX. NORTH

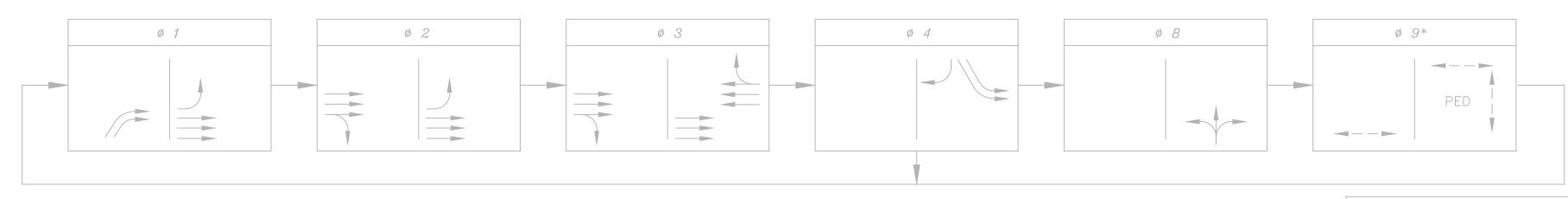
PROPOSED SEQUENCE AND TIMING FOR FULLY—ACTUATED CONTROL (ISOLATED)

ø 1

ø 2

- 2. * UPON PEDESTRIAN PUSH BUTTON ACTUATION
- 3. MAXIMUM 1 = NORMAL OPERATION
- 4. MAXIMUM 2 = NOT USED
- 5. STOP AND GO OPERATION FOR 24 HOURS PER DAY. FLASHING OPERATION FOR EMERGENCY ONLY.

EXISTING PREFERENTIAL PHASING SEQUENCE



EXISTING EMERGENCY PRE-EMPTION DATA

APPROACH	PHASE	TIME (SEC)
ROUTE 9 EB	Ø2	25

EMERGENCY PRE-EMPTION DATA NOTES:

ACTIVATION OF FIRE PRE-EMPTION RESULTS IN IMMEDIATE CLEARANCE OF ANY CONFLICTING MOVEMENTS IN PROGRESS, FOLLOWED BY FIRE PRE-EMPTION PHASE, FOLLOWED BY RETURN TO THE BEGINNING OF THE CYCLE.

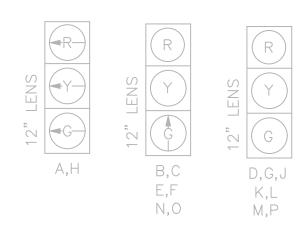
		DETE	CTOR DATA	5 EL AV		
DETECTOR NO.	NO. SECTION/ /EXIZE	NO. OF /FWRNS	OPERATIONS	DELAY /EXT	CALL PHASE	LOOP CONNECTION
1	EXISTING	EXISTING	EXISTING	EXISTING	ø1	SERIES
-{2}	FXISTING	FXISTING	FXISTING	EXISTING	ø1	SERIES
(3)	EXISTING	EXISTING	EXISTING	EXISTING	ø3	SERIES
4	EXISTING	EXISTING	EXISTING	EXISTING	ø3	SERIES
(5)	EXISTING	EXISTING	EXISTING	EXISTING	ø3	SERIES
6	EXISTING	EXISTING	EXISTING	EXISTING	ø3	SERIES
(7)	EXISTING	EXISTING	EXISTING	EXISTING	ø3	SERIES
8	EXISTING	EXISTING	EXISTING	EXISTING	ø3	SERIES
9	EXISTING	EXISTING	EXISTING	EXISTING	ø2	SERIES
(10)	EXISTING	EXISTING	EXISTING	EXISTING	ø3	SINGLE
(11)	EXISTING	EXISTING	EXISTING	EXISTING	ø3	SERIES
(12)	EXISTING	EXISTING	EXISTING	EXISTING	ø3	SERIES
(13)	EXISTING	EXISTING	EXISTING	EXISTING	ø4	SERIES
14>	EXISTING	EXISTING	EXISTING	EXISTING	Ø4	SINGLE
(15)	EXISTING	EXISTING	EXISTING	EXISTING	Ø4	SERIES
(16)	EXISTING	EXISTING	EXISTING	EXISTING	#8	SERIES

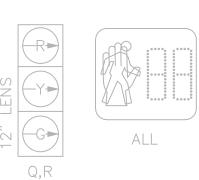
DETECTION ZONE	APPROACH/LANE	CAMERA	DELAY /EXT	CALL PHASE
1	ROUTE 9 EB THRU LANE	C1	0	Ø3
2	ROUTE 9 EB THRU LANE	C1	0	Ø3
3	ROUTE 9 EB THRU-RIGHT LANE	C1	0	Ø3
4	ROUTE 9 EB LEFT-TURN LANE	C2	0	Ø2
5	ROUTE 9 EB THRU LANE	C2	0	Ø3
6	ROUTE 9 EB THRU LANE	C2	0	Ø3
7	ROUTE 9 EB THRU LANE	C2	0	Ø3
8	ROUTE 9 WB THRU LANE	C2	0	Ø3
9	ROUTE 9 WB THRU LANE	C2	0	Ø3
10	ROUTE 9 WB THRU LANE	C2	0	Ø3
11	MAIN STREET NB RIGHT-TURN LANE	C1	0	Ø1
12	MAIN STREET NB RIGHT-TURN LANE	C1	0	Ø1
13	PROSPECT STREET SB LEFT-TURN LANE	C2	0	Ø4
14	PROSPECT STREET SB LEFT-TURN LANE	C2	0	Ø4
15	PROSPECT STREET SB RIGHT-TURN LANE	C2	0	Ø4
16	DRIVEWAY NB	C2	0	Ø8

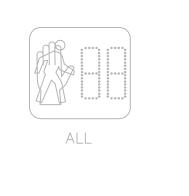
PROPOSED VIDEO DETECTION DATA

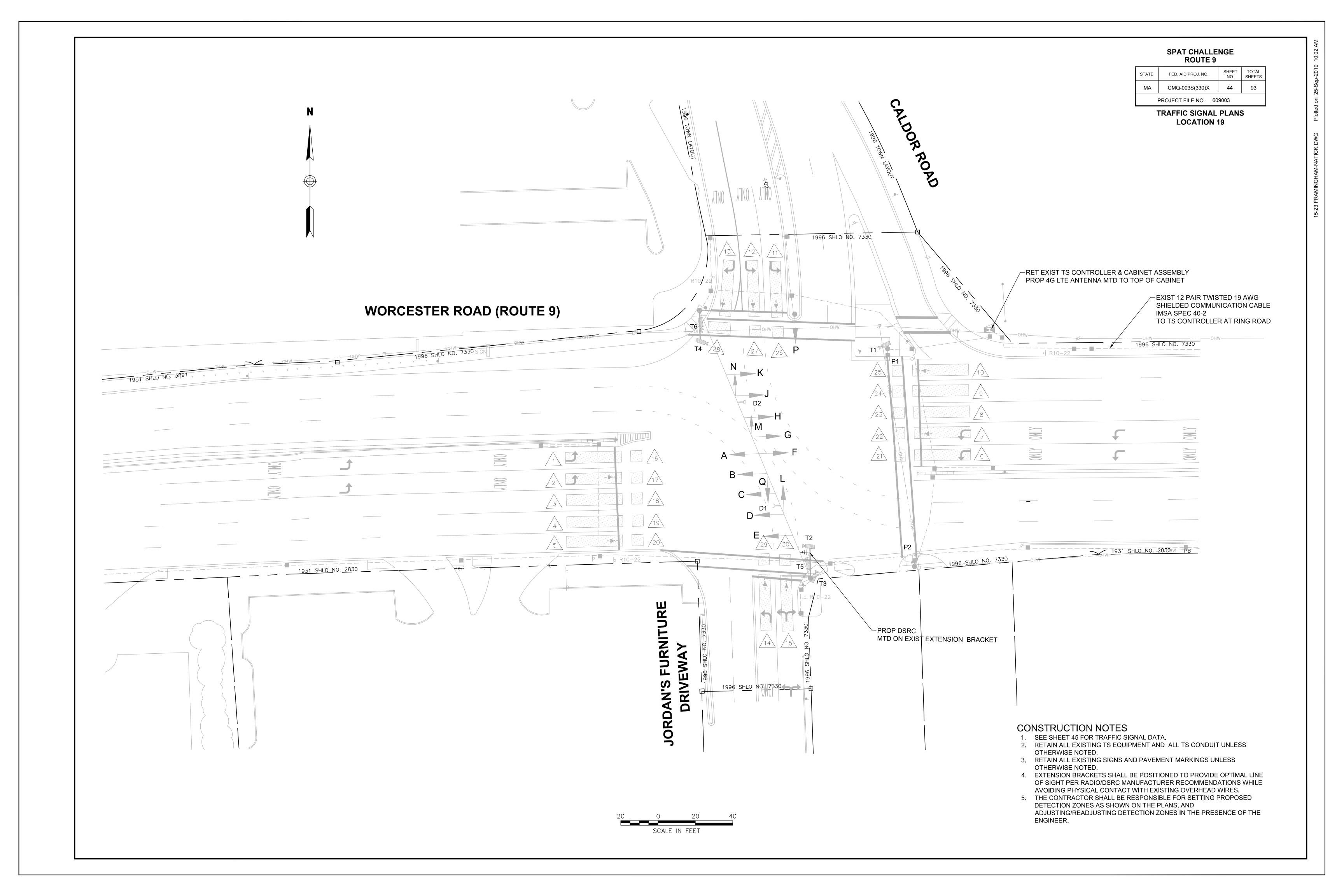
NOTE: DELAY AND EXTENSION TIMINGS SHALL BE PROGRAMMED IN THE CONTROLLER ONLY

EXISTING SIGNAL IDENTIFICATION









ROUTE 9		
FED. AID PROJ. NO.	SHEET NO.	TOTAL SHEETS
CMQ-003S(330)X	45	93
OJECT FILE NO. 60	9003	

LOCATION 19

| VEHICLE | DELAY | CALL | UTLIZATION |

| SENSOR | /EXT | PHASE | PHASE

Ø5

Ø2

Ø2

Ø2

Ø1

Ø6

Ø6

Ø6

Ø4

Ø4

Ø8

Ø8

Ø5

Ø5

Ø2

Ø2

Ø2

Ø1

Ø1

Ø6

Ø6

Ø6

Ø4

Ø4

Ø4

Ø8

DELAY

EXISTING DETECTOR DATA

SPAT CHALLENGE

STATE

ZONE

SIZE

TO BE FIELD

ADJUSTED

TO BE FIELD

ADJUSTED

TO BE FIELD

ADJUSTED

TO BE FIELD

ADJUSTED

TO BE FIELD

ADJUSTED

TO BE FIELD

ADJUSTED

TO BE FIELD

ADJUSTED

TO BE FIELD

ADJUSTED

TO BE FIELD

ADJUSTED

TO BE FIELD

ADJUSTED

TO BE FIELD

ADJUSTED

TO BE FIELD

ADJUSTED

TO BE FIELD ADJUSTED

TO BE FIELD

ADJUSTED

TO BE FIELD

ADJUSTED

TO BE FIELD

ADJUSTED

TO BE FIELD

ADJUSTED

TO BE FIELD

ADJUSTED

TO BE FIELD

ADJUSTED

TO BE FIELD

ADJUSTED

TO BE FIELD

ADJUSTED

TO BE FIELD

ADJUSTED

TO BE FIELD

ADJUSTED

TO BE FIELD

ADJUSTED

TO BE FIELD

ADJUSTED

TO BE FIELD

ADJUSTED

TO BE FIELD

ADJUSTED

TO BE FIELD

ADJUSTED

TO BE FIELD

ADJUSTED

TO BE FIELD ADJUSTED

CMQ-003S(33 PROJECT FILE NO

TRAFFIC SIGNAL PLANS

LIST C	F MAJO	R ITEMS REQUIRED
ROUTE 9 A	T CALDOR ROA	AD
PAY ITEM	QUANTITY	DESCRIPTION
	1	OVERHEAD DSRC UNIT W/ 4G LTE ANTENNA MTD TO CABINET
816.19	1	CONNECTED VEHICLE SYSTEM W/RSU

PLUS NECESSARY DUCT, CABLE, LABOR, MISCELLANEOUS MATERIAL AND EQUIPMENT TO COMPLETE THE INSTALLATION AND PROVIDE AN OPERATING TRAFFIC CONTROL SIGNAL.

EXISTING ADAPTIVE TRAFFIC CONTROL SETTINGS								
INTERSECTION SETTINGS (ALL ENTRIES IN SECONDS)								
MIN CYCLE	MAX CYCLE	MAX CYCLE RATE OF CHANGE	MAX SPLIT RATE OF CHANGE					
60	140	10	5					

SEQUENCE & TIMING NOTES:

PHASE SEQUENCE.

FY

FY

←FR—

FY

←FR—

FR

←FR—

 $-FR\rightarrow$

OFF

1. IF THE ASSIGNED RIGHT OF WAY FOR ANY TRAFFIC

WILL NOT CHANGE DURING THE CLEARANCE INTERVAL.

4. IF THE ASSIGNED RIGHT-OF-WAY FOR ANY TRAFFIC

COMBINATION OF NON-CONFLICTING PHASES.

THE APPROPRIATE CLEARANCE INTERVALS.

MOVEMENT IS TO REMAIN IN EFFECT DURING THE NEXT CALLED

PHASE, THE SIGNAL INDICATIONS FOR THAT TRAFFIC MOVEMENT

2. THE RIGHT OF WAY MAY BE ASSIGNED TO ANY PHASE OR ANY

3. IF CALLS EXIST ON ALL PHASES, THE ASSIGNMENT OF RIGHT

OF WAY SHALL BE IN ACCORDANCE WITH THE PREFERENTIAL

MOVEMENT IS TO CHANGE DURING THE NEXT CALLED PHASE,

THE SIGNAL INDICATION FOR THAT MOVEMENT WILL DISPLAY

CONNECTED VEHICLE 2121EM M/K20

Ø4&Ø8

22	37	21		OTOLL	OTOLL	
~~	01	21		60	140	
	COORD Ø			60	140	
	EV/IOTINIO I		A. D			
	EXISTING	PREFERENTI	AL PHASE	SEQUE	ENCE	
				,		

Ø1&Ø6

* UPON PEDESTRIAN PUSH BUTTON ACTUATION

22/1/1 M-F 10AM-10PM
SAT&SUN 10AM-10PM
MODE

AUTOMATIC FLASHING OPERATION PER 2009 M.U.T.C.D., AS AMENDED.

CYCLE | OFFSET

16

14

17

31

11

52

92

85

90

90

100

110

120

130

2. * UPON PEDESTRIAN PUSH BUTTON ACTUATION

COORDINATION DATA

3. Y = YIELD CONTROL

APPROACH

WORCESTER RD (RTE 9) WORCESTER RD (RTE 9)

WORCESTER RD (RTE 9)

WORCESTER RD (RTE 9)

WORCESTER RD (RTE 9)

JORDAN'S FURNITURE

JORDAN'S FURNITURE

MINIMUM GREEN (INITIAL)

PASSAGE TIME (VEHICLE)

PEDESTRIAN CLEARANCE

YELLOW CLEARANCE

RED CLEARANCE

PEDESTRIAN WALK

DETECTOR MEMORY

CALDOR ROAD

CALDOR ROAD

PEDESTRIAN

MAXIMUM 1

MAXIMUM 2

RECALL

TIMING PLAN

1/1/1 M-F 6AM-9AM

2/1/1 M-F 11AM-2PM

3/1/1 M-F 3PM-7PM

5/1/1 M-F 11AM-2PM

6/1/1 M-F 3PM-7PM

21/1/1 M-F 5AM-10AM

SAT&SUN 8AM-10AM

4/1/1 SAT&SUN 9AM-7PM

7/1/1 SAT&SUN 9AM-7PM

EB

EB

EB

WB

WB

NB

NB

SB

SB

N-S

H,J,K

- 4. OL = OVERLAP
- 5. Ø4 & Ø8 DUAL ENTRY 6. MAXIMUM 1 = NORMAL OPERATION
- 7. MAXIMUM 2 = NOT USED
- 8. STOP AND GO OPERATION FOR 24 HOURS PER DAY. FLASHING OPERATION FOR EMERGENCY ONLY.
- 9. DURING PEDESTRIAN INTERVAL, FDW THROUGH YELLOW OPERATION SHALL BE IN EFFECT.
- 10. INHIBIT MAX TERMINATION SHALL BE IN EFFECT DURING COORDINATION. 11. Ø2&Ø6 "CALL NOT ACTUATED" DURING COORDINATION.
- 12. OFFSET: BEGINNING OF Ø2&Ø6 GREEN.
- 13. PLAN FORCE OFF SHALL BE IN EFFECT.
- 14. SPLIT TIMES EQUAL GREEN PLUS CLEARANCES.
- 15. (X) SPLIT TIME WITH PEDESTRIAN PHASE ACTUATED.
- 16. YIELD MODE COORDINATION SHALL BE IN EFFECT. 13. PLANS 5 THRU 7 SHALL BE PROGRAMMED FOR USE NOVEMBER 15 THRU JANUARY 1.

EXISTING PRE-EMPTION PHASING & PRIORITY

		1111/101110	WI I TOTALL
DETECTOR & PRIORITY	PRE-EMPT PHASE ASSIGNMENT	MOVEMENT	VEHICLE PHASE ASSIGNMENT
D1	1		Ø2&Ø5
D2	2		Ø1&Ø6

EXISTING EMERGENCY VEHICLE PRE-EMPTION OPERATION

Ø2

EXISTING SEQUENCE AND TIMING FOR FULLY ACTUATED CONTROL (COORDINATED)

10

NON-LOCK

MIN

Ø2

53(20)

52(23)

52(25)

54(35)

60(43)

70(43)

73(48)

34

44

COORDØ

3.5

NON-LOCK

OFF

Ø1

14(14)

15(15)

16(14)

20(14)

20(15)

20(15)

22(20)

15

Ø3(PED)*

Ø4

TIMING IN SECONDS

NON-LOCK

OFF

PHASE SPLIT TIMES

TIME BASED COORDINATION BACK-UP PROGRAM

18(14)

23(15)

22(14)

26(14)

30(15)

30(25)

35(25)

ADAPTIVE TRAFFIC CONTROL PROGRAM

21

Ø2&Ø5

Ø4

20

4.5

7/22

NON-LOCK

OFF

Ø3

0(37)

0(37)

0(37)

0(37)

0(37)

0(37)

0(37)

6

10

DIRECTION HOUSING 1 2 3 4 5 6 7 8 9 10 11 12 13 14 15 16 17 18 19 20 21 FLASH

Ø6

10

30

NON-LOCK

MIN

Ø6

42(20)

44(23)

50(24)

52(34)

50(43)

68(43)

68(48)

Ø2&Ø6

4.5

NON-LOCK

OFF

Ø5

25(14)

23(15)

18(15)

22(15)

30(15)

22(15)

27(20)

6

20

4

NON-LOCK

OFF

Ø8

18(14)

23(15)

22(14)

26(14)

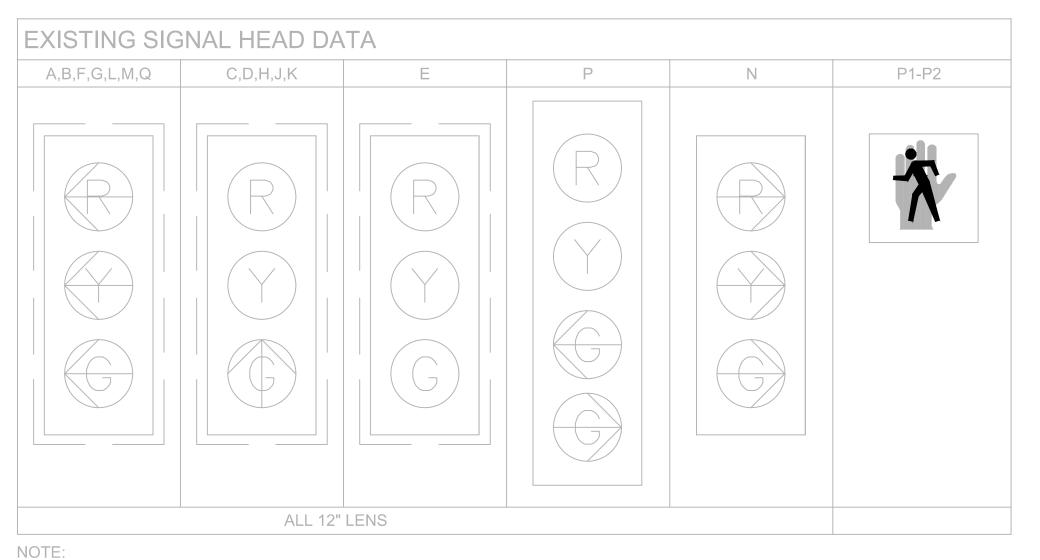
30(15)

30(25)

35(25)

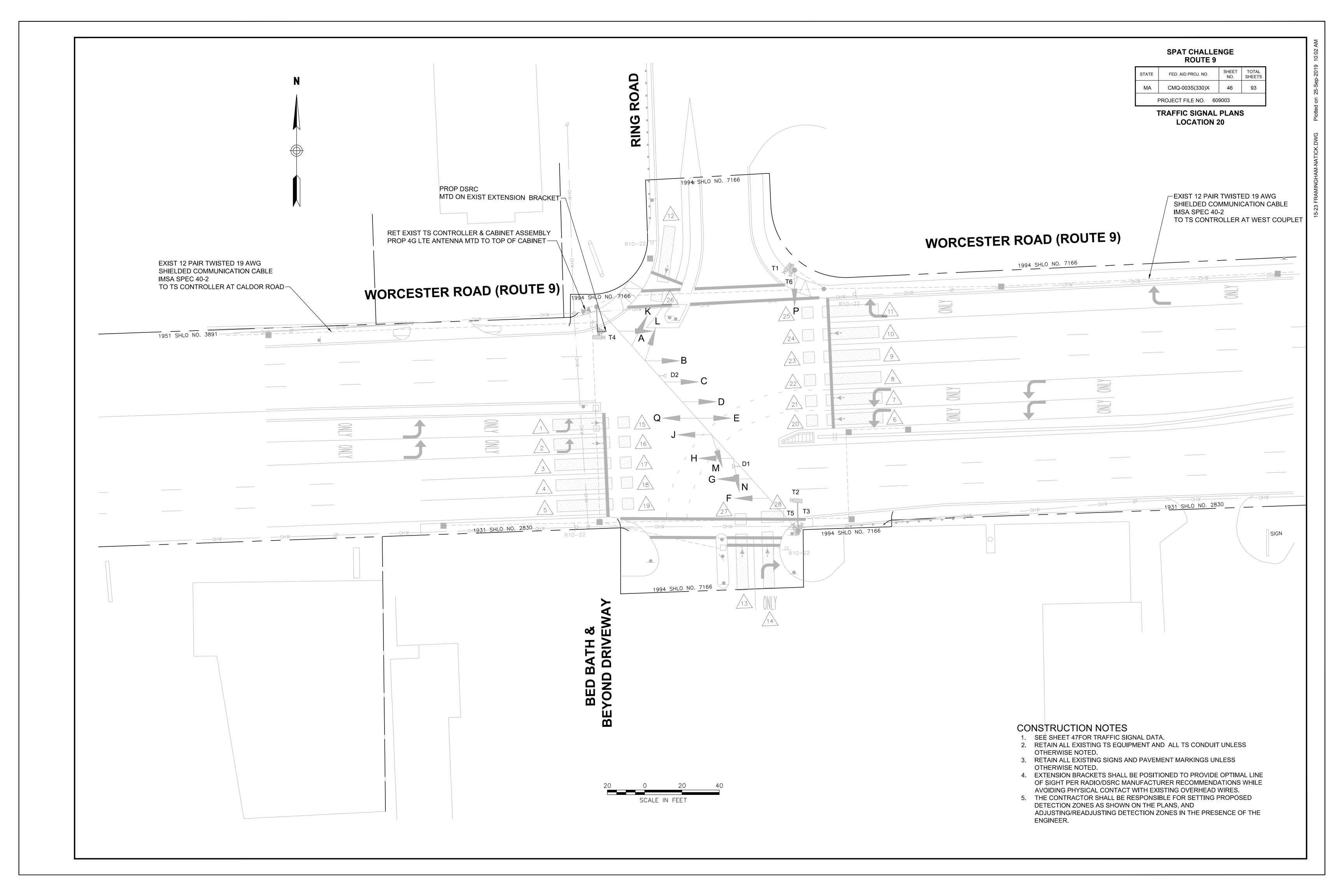
EMERGENCY VEHICLE PRE-EMPTION SIGNALS SHALL BE OPTICALLY TRANSMITTED BY OPTICAL EMITTERS MOUNTED IN EMERGENCY VEHICLES AND RECEIVED BY OPTICAL DETECTORS LOCATED AT EACH INTERSECTION.

- PRE-EMPTION SIGNALS SHALL BE SERVICED ON A PRIORITY BASIS WITH DETECTORS D1 OR D2 ASSIGNED DESCENDING PRIORITIES AS FOLLOWS: (D1 HIGHEST AND D2 LOWEST)
- 3. IN RESPONSE TO A PRE-EMPTION SIGNAL RECEIVED AT AN INTERSECTION BY OPTICAL DETECTOR D1 (OR D2) THE CONTROLLER SHALL HOLD OR ADVANCE TO AND HOLD IN EMERGENCY VEHICLE PRE-EMPTION PHASE #1 (OR #2) GREEN FOR A MINIMUM OF TEN (10) SECONDS OR UNTIL PRE-EMPTION SIGNAL CEASES. THE CONTROLLER SHALL THEN TIME PRE-EMPTION PHASE CLEARANCES FOR THE ASSOCIATED PHASE(S) AS SHOWN IN THE SEQUENCE AND TIMING CHART AND SERVICE SUBSEQUENT EMERGENCY VEHICLE PRE-EMPTION PHASES AS NECESSARY.
- 4. MINIMUM GREEN AND NORMAL VEHICLE CLEARANCE SHALL BE PROVIDED ON PHASES THAT ARE TO BE TERMINATED BY PRE-EMPTION DEMAND.
- 5. PRE-EMPTION STROBE SHALL BE ILLUMINATED WHENEVER ANY EMERGENCY VEHICLE PRE-EMPTION GREEN IS ON.
- 6. EMERGENCY VEHICLE PRE-EMPTION SHALL OVERRIDE COORDINATION.
- 7. EMERGENCY VEHICLE PRE-EMPTION SHALL OVERRIDE ADAPTIVE PROGRAMMING.



1. SIGNAL HEAD E IS EQUIPPED WITH A 2" WIDE YELLOW REFLECTIVE BORDER.

- 1. DELAY AND EXTENSION TIMINGS SHALL BE PROGRAMMED IN THE CONTROLLER ONLY.
- 2. THE CONTRACTOR SHALL BE RESPONSIBLE FOR SETTING PROPOSED DETECTION ZONES AS SHOWN ON THE PLANS, AND ADJUSTING/READJUSTING DETECTION ZONES IN THE PRESENCE OF THE ENGINEER.



FED. AID PROJ. NO.	SHEET NO.	TOTAL SHEETS						
CMQ-003S(330)X	47	93						
ROJECT FILE NO. 609003								
RAFFIC SIGNAL LOCATION 2		3	•					

SPAT CHALLENGE **ROUTE 9**

STATE	FED. AID PROJ. NO.	SHEET NO.	TOTAL SHEETS						
MA	CMQ-003S(330)X	47	93						
DBO IECT EILE NO 600003									

LIST OF MAJOR ITEMS REQUIRED							
ROUTE 9 A	T RING ROAD						
PAY ITEM	QUANTITY	UANTITY DESCRIPTION					
	1	OVERHEAD DSRC UNIT W/ 4G LTE ANTENNA MTD TO CABINET					
816.20	1	CONNECTED VEHICLE SYSTEM W/RSU					

PLUS NECESSARY DUCT, CABLE, LABOR, MISCELLANEOUS MATERIAL AND EQUIPMENT TO COMPLETE THE INSTALLATION AND PROVIDE AN OPERATING TRAFFIC CONTROL SIGNAL.

EXISTING ADAPTIVE TRAFFIC CONTROL SETTINGS									
INTERSECTION SETTINGS (ALL ENTRIES IN SECONDS)									
MIN CYCLE	MAX CYCLE	MAX CYCLE RATE OF CHANGE	MAX SPLIT RATE OF CHANGE						
60	140	10	5						

— Ø4&Ø8 —

SEQUENCE & TIMING NOTES:

PHASE SEQUENCE.

FY

←FR—

1. IF THE ASSIGNED RIGHT OF WAY FOR ANY TRAFFIC

WILL NOT CHANGE DURING THE CLEARANCE INTERVAL.

4. IF THE ASSIGNED RIGHT-OF-WAY FOR ANY TRAFFIC

COMBINATION OF NON-CONFLICTING PHASES.

THE APPROPRIATE CLEARANCE INTERVALS.

MOVEMENT IS TO REMAIN IN EFFECT DURING THE NEXT CALLED PHASE, THE SIGNAL INDICATIONS FOR THAT TRAFFIC MOVEMENT

2. THE RIGHT OF WAY MAY BE ASSIGNED TO ANY PHASE OR ANY

3. IF CALLS EXIST ON ALL PHASES, THE ASSIGNMENT OF RIGHT OF WAY SHALL BE IN ACCORDANCE WITH THE PREFERENTIAL

MOVEMENT IS TO CHANGE DURING THE NEXT CALLED PHASE,

THE SIGNAL INDICATION FOR THAT MOVEMENT WILL DISPLAY

	6		10		6	
	2		2		2	
	10		30		20	
	X		X		X	

Ø8

YELLOW CLEARANCE	3.5			4			4			3.5			4			4	
RED CLEARANCE		3.5			1			1.5			3.5			1			1.5
PEDESTRIAN WALK																	
PEDESTRIAN CLEARANCE																	
DETECTOR MEMORY	NON-LO	CK	NO	ON-LO	CK	NO	ON-LO	CK	NO	N-LO	CK	NO	ON-LO	CK	N	ON-LO	CK
RECALL	OFF			MIN			OFF			OFF			MIN			OFF	

30

DIRECTION HOUSING 1 2 3 4 5 6 7 8 9 10 11 12 13 14 15 16 17 18 FLASH

A RRRRRRRRRRRRRGYRRRRR

D,E | -G- | -Y- | -R- |

TIMING IN SECONDS

EXISTING SEQUENCE AND TIMING FOR FULLY ACTUATED CONTROL (COORDINATED)

RECALL			OFF	IVIIIN	OFF	OFF	IVIIIN	OFF
COORDINA	TION DATA				PHASE SF	PLIT TIMES		
TIMING PLAN	CYCLE	OFFSET	Ø1	Ø2	Ø4	Ø5	Ø6	Ø8
				TIME	BASED COORDINAT	TION BACK-UP PRO	GRAM	
1/1/1 M-F 6AM-9AM	85	5	14	57	14	14	57	14
2/1/1 M-F 11AM-2PM	90	17	17	49	24	19	47	24
3/1/1 M-F 3PM-7PM	90	17	16	51	23	16	51	23
4/1/1 SAT&SUN 9AM-7PM	100	40	17	54	29	25	46	29
5/1/1 M-F 11AM-2PM	110	106	18	65	27	24	59	27
6/1/1 M-F 3PM-7PM	120	52	18	74	28	18	74	28
7/1/1 SAT&SUN 9AM-7PM	130	102	20	74	36	30	64	36
				Δ	DAPTIVE TRAFFIC	CONTROL PROGRA	M	
21/1/1 M-F 5AM-10AM	60	24	14	32	14	14	32	14

7/1/1 SAT&SUN 9AM-7PM	130	102	20	74	36	30	64	36	
ADAPTIVE TRAFFIC CONTROL PROGRAM									
21/1/1 M-F 5AM-10AM SAT&SUN 8AM-10AM	60	24	14	32	14	14	32	14	
22/1/1 M-F 10AM-10PM SAT&SUN 10AM-10PM	80	12	15	45	20	18	42	20	
MODE				COORD Ø			COORD Ø		

- 1. AUTOMATIC FLASHING OPERATION PER 2009 M.U.T.C.D., AS AMENDED.
- 2. OL = OVERLAP
- 3. PERM = PERMISSIVE

APPROACH

WORCESTER RD (RTE 9)

MINIMUM GREEN (INITIAL)

PASSAGE TIME (VEHICLE)

DRIVEWAY RING ROAD

MAXIMUM 1

MAXIMUM 2

WORCESTER RD (RTE 9) WB

WB

EB

EB

NB

SB

M,N,P

10

- 4. Ø4 & Ø8 DUAL ENTRY 5. MAXIMUM 1 = NORMAL OPERATION
- 6. MAXIMUM 2 = NOT USED
- 7. STOP AND GO OPERATION FOR 24 HOURS PER DAY. FLASHING OPERATION FOR EMERGENCY ONLY.
- 8. INHIBIT MAX TERMINATION SHALL BE IN EFFECT DURING
- COORDINATION. 9. Ø2&Ø6 "CALL NOT ACTUATED" DURING COORDINATION.
- 10. OFFSET: BEGINNING OF Ø2&Ø6 GREEN.
- 11. PLAN FORCE OFF SHALL BE IN EFFECT. 12. SPLIT TIMES EQUAL GREEN PLUS CLEARANCES.
- 13. YIELD MODE COORDINATION SHALL BE IN EFFECT.
- 13. PLANS 5 THRU 7 SHALL BE PROGRAMMED FOR USE NOVEMBER 15 THRU JANUARY 1.

FXISTING PRF-FMPTION PHASING & PRIORITY

LXIOTINO		NTTIAOINO	& I KIOKII I
DETECTOR & PRIORITY	PRE-EMPT PHASE ASSIGNMENT	MOVEMENT	VEHICLE PHASE ASSIGNMENT
D1	1		Ø2&Ø5
D2	2		Ø1&Ø6

EXISTING EMERGENCY VEHICLE PRE-EMPTION OPERATION

EMERGENCY VEHICLE PRE-EMPTION SIGNALS SHALL BE OPTICALLY TRANSMITTED BY OPTICAL EMITTERS MOUNTED IN EMERGENCY VEHICLES AND RECEIVED BY OPTICAL DETECTORS LOCATED AT EACH INTERSECTION.

Ø1&Ø6

- 2. PRE-EMPTION SIGNALS SHALL BE SERVICED ON A PRIORITY BASIS WITH DETECTORS D1 OR D2 ASSIGNED DESCENDING PRIORITIES AS FOLLOWS: (D1 HIGHEST AND D2 LOWEST)
- 3. IN RESPONSE TO A PRE-EMPTION SIGNAL RECEIVED AT AN INTERSECTION BY OPTICAL DETECTOR D1 (OR D2) THE CONTROLLER SHALL HOLD OR ADVANCE TO AND HOLD IN EMERGENCY VEHICLE PRE-EMPTION PHASE #1 (OR #2) GREEN FOR A MINIMUM OF TEN (10) SECONDS OR UNTIL PRE-EMPTION SIGNAL CEASES. THE CONTROLLER SHALL THEN TIME PRE-EMPTION PHASE CLEARANCES FOR THE ASSOCIATED PHASE(S) AS SHOWN IN THE SEQUENCE AND TIMING CHART AND SERVICE SUBSEQUENT EMERGENCY VEHICLE PRE-EMPTION PHASES AS NECESSARY.
- 4. MINIMUM GREEN AND NORMAL VEHICLE CLEARANCE SHALL BE PROVIDED ON PHASES THAT ARE TO BE TERMINATED BY PRE-EMPTION DEMAND.
- 5. PRE-EMPTION STROBE SHALL BE ILLUMINATED WHENEVER ANY EMERGENCY VEHICLE PRE-EMPTION GREEN IS ON.
- 6. EMERGENCY VEHICLE PRE-EMPTION SHALL OVERRIDE COORDINATION.
- 7. EMERGENCY VEHICLE PRE-EMPTION SHALL OVERRIDE ADAPTIVE PROGRAMMING.

EXISTING SIGNAL HEAD DATA A,F,K,L,M,N,PB,C,G,H D,E,J,QALL 12" LENS

EXISTING PREFERENTIAL PHASE SEQUENCE

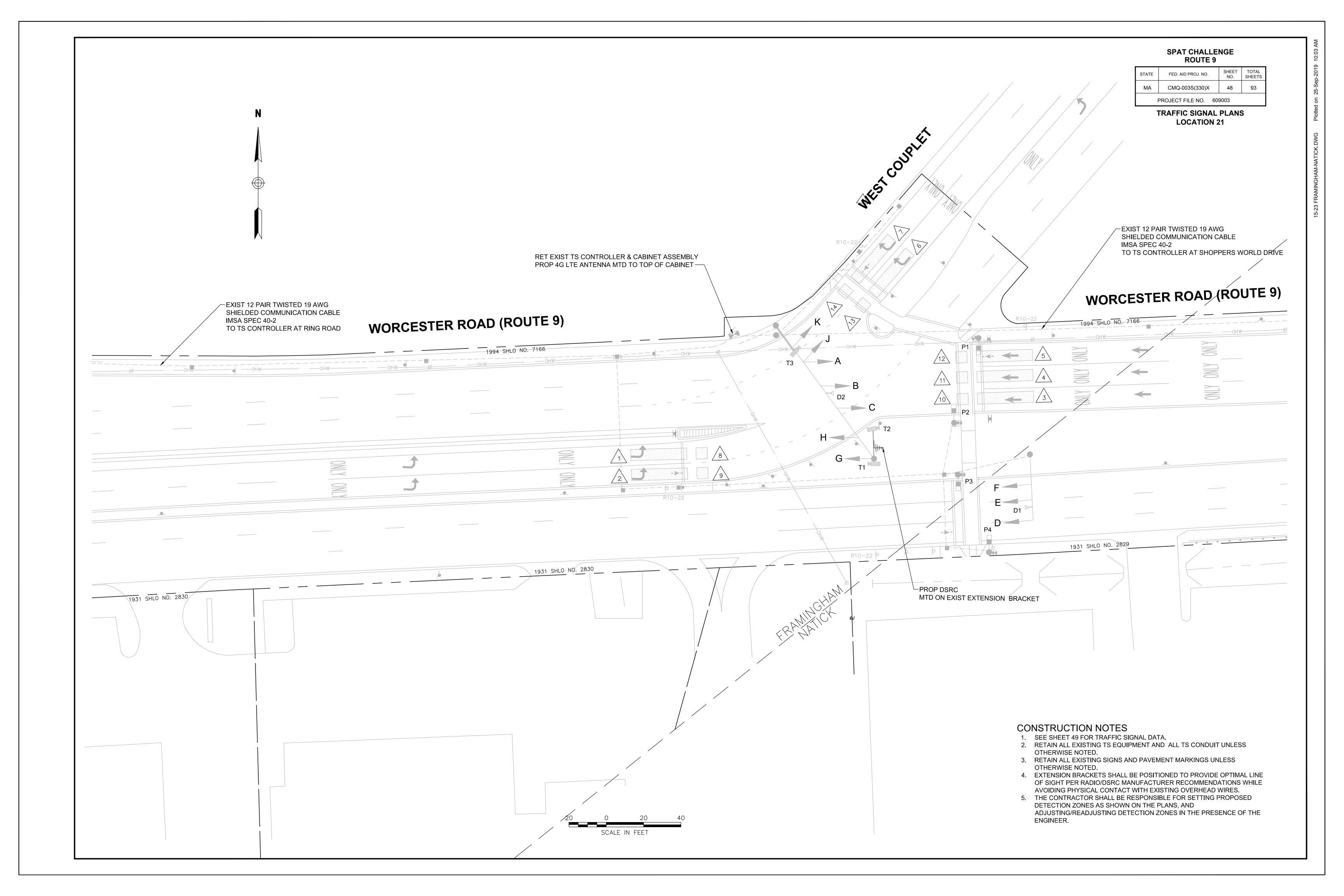
→ Ø2&Ø5

28Ø6

NOTES: 1. SIGNAL HEADS K,M & P DO NOT HAVE BACKPLATES. 2. SIGNAL HEADS A & F ARE EQUIPPED WITH A 2" WIDE YELLOW REFLECTIVE BORDER.

	EXISTING DETECTOR DATA										
DETECTOR NO.	ZONE SIZE	VEHICLE SENSOR	DELAY /EXT	CALL PHASE	UTLIZATION PHASE						
1	TO BE FIELD ADJUSTED	T1	0	Ø5	-						
2	TO BE FIELD ADJUSTED	T1	0	Ø5	-						
3	TO BE FIELD ADJUSTED	T2	0	Ø2	-						
4	TO BE FIELD ADJUSTED	T2	0	Ø2	-						
5	TO BE FIELD ADJUSTED	T2	0	Ø2	-						
6	TO BE FIELD ADJUSTED	ТЗ	0	Ø1	-						
7	TO BE FIELD ADJUSTED	ТЗ	0	Ø1	-						
8	TO BE FIELD ADJUSTED	T4	0	Ø6	-						
9	TO BE FIELD ADJUSTED	T4	0	Ø6	-						
10	TO BE FIELD ADJUSTED	T4	0	Ø6	-						
11	TO BE FIELD ADJUSTED	Т4	0	Ø6	-						
12	TO BE FIELD ADJUSTED	T5	5 SEC DELAY	Ø4	-						
13	TO BE FIELD ADJUSTED	Т6	0	Ø8	-						
14	TO BE FIELD ADJUSTED	Т6	0	Ø8	-						
15	TO BE FIELD ADJUSTED	T1	0	_	Ø5						
16	TO BE FIELD ADJUSTED	T1	0	_	Ø5						
17	TO BE FIELD ADJUSTED	T2	0	_	Ø2						
18	TO BE FIELD ADJUSTED	T2	0	_	Ø2						
19	TO BE FIELD ADJUSTED	T2	0	_	Ø2						
20	TO BE FIELD ADJUSTED	Т3	0	_	Ø1						
21	TO BE FIELD ADJUSTED	Т3	0	_	Ø1						
22	TO BE FIELD ADJUSTED	Т4	0	_	Ø6						
23	TO BE FIELD ADJUSTED	Т4	0	_	Ø6						
24	TO BE FIELD ADJUSTED	Т4	0	_	Ø6						
25	TO BE FIELD ADJUSTED	T4	0	-	Ø6						
26	TO BE FIELD ADJUSTED	T5	0	-	Ø4						
2	TO BE FIELD ADJUSTED	Т6	0	_	Ø8						
28	TO BE FIELD ADJUSTED	Т6	0	_	Ø8						
NOTE		1	1	1	1						

- 1. DELAY AND EXTENSION TIMINGS SHALL BE PROGRAMMED IN THE CONTROLLER ONLY.
- 2. THE CONTRACTOR SHALL BE RESPONSIBLE FOR SETTING PROPOSED DETECTION ZONES AS SHOWN ON THE PLANS, AND ADJUSTING/READJUSTING DETECTION ZONES IN THE PRESENCE OF THE ENGINEER.



ROUTE 9

FED. AID PROJ. NO.

CMQ-003S(330)X

PROJECT FILE NO. 609003

LOCATION 21

Ø1*	Ø2	Ø5	Ø6	N
		*		

EXISTING SEQUENCE AND TIMING FOR FULLY ACTUATED CONTROL (COORDINATED)

DIRECTION	HOUSING	1	2	3	4	5	6	7	8	9	10	11	12	FLASH
WB	A,B,C	R	R	R	R	R	R	R	R	R	Ğ	Y	R	FY
EB	D,E,F	R	R	R	Ğ	Y	R	R	R	R	R	R	R	FY
EB	G,H	⟨R−	⟨R−	⟨R−	←R—	⟨R−	⟨R−	⟨-G-	(Y-	⟨R−	⟨R−	⟨R−	⟨R−	←FR—
SB	J,K	$-R\rightarrow$	$-R\rightarrow$	$-R\rightarrow$	$-R\rightarrow$	$-R\rightarrow$	$-R\rightarrow$	$-G\rightarrow$	$-Y\rightarrow$	$-R \rightarrow$	$-R\rightarrow$	$-R\rightarrow$	$-R\rightarrow$	$-FR\rightarrow$
N-S	P1-P2	DW	DW	DW	DW	DW	DW	W/FDW	FDW	DW	DW	DW	DW	OFF
N-S	P3-P4	W	FDW	DW	DW	DW	DW	DW	DW	DW	DW	DW	DW	OFF
						TI	MING I	N SEC	SDNC					
.)					10			6			10			
)					-			2			2			- ≻
					10			30			40			ASH ONLY
					Х			Х			X			A N
						4			4			4		CT
	WB EB EB SB N-S N-S	WB A,B,C EB D,E,F EB G,H SB J,K N-S P1-P2 N-S P3-P4	WB A,B,C R EB D,E,F R EB G,H ⟨-R- SB J,K -R- N-S P1-P2 DW N-S P3-P4 W	WB A,B,C R R EB D,E,F R R EB G,H ⟨-R- ⟨-R- ⟨-R- SB J,K -R-⟩ -R-⟩ N-S P1-P2 DW DW N-S P3-P4 W FDW	WB A,B,C R R R EB D,E,F R R R EB G,H ⟨-R- ⟨-R- ⟨-R- SB J,K -R- -R- -R- N-S P1-P2 DW DW DW N-S P3-P4 W FDW DW	WB A,B,C R R R R EB D,E,F R <t< td=""><td>WB A,B,C R<!--</td--><td>WB A,B,C R<!--</td--><td>$\begin{array}{c ccccccccccccccccccccccccccccccccccc$</td><td>WB A,B,C R<!--</td--><td>$\begin{array}{c ccccccccccccccccccccccccccccccccccc$</td><td>$\begin{array}{c ccccccccccccccccccccccccccccccccccc$</td><td>$\begin{array}{c ccccccccccccccccccccccccccccccccccc$</td><td>$\begin{array}{c ccccccccccccccccccccccccccccccccccc$</td></td></td></td></t<>	WB A,B,C R </td <td>WB A,B,C R<!--</td--><td>$\begin{array}{c ccccccccccccccccccccccccccccccccccc$</td><td>WB A,B,C R<!--</td--><td>$\begin{array}{c ccccccccccccccccccccccccccccccccccc$</td><td>$\begin{array}{c ccccccccccccccccccccccccccccccccccc$</td><td>$\begin{array}{c ccccccccccccccccccccccccccccccccccc$</td><td>$\begin{array}{c ccccccccccccccccccccccccccccccccccc$</td></td></td>	WB A,B,C R </td <td>$\begin{array}{c ccccccccccccccccccccccccccccccccccc$</td> <td>WB A,B,C R<!--</td--><td>$\begin{array}{c ccccccccccccccccccccccccccccccccccc$</td><td>$\begin{array}{c ccccccccccccccccccccccccccccccccccc$</td><td>$\begin{array}{c ccccccccccccccccccccccccccccccccccc$</td><td>$\begin{array}{c ccccccccccccccccccccccccccccccccccc$</td></td>	$\begin{array}{c ccccccccccccccccccccccccccccccccccc$	WB A,B,C R </td <td>$\begin{array}{c ccccccccccccccccccccccccccccccccccc$</td> <td>$\begin{array}{c ccccccccccccccccccccccccccccccccccc$</td> <td>$\begin{array}{c ccccccccccccccccccccccccccccccccccc$</td> <td>$\begin{array}{c ccccccccccccccccccccccccccccccccccc$</td>	$ \begin{array}{c ccccccccccccccccccccccccccccccccccc$	$ \begin{array}{c ccccccccccccccccccccccccccccccccccc$	$ \begin{array}{c ccccccccccccccccccccccccccccccccccc$	$ \begin{array}{c ccccccccccccccccccccccccccccccccccc$

7 | 7/4 | 7/4 |

25(25)

85(85)

DETECTOR MEMORY			NON-LOCK		-		NON-LO	CK	NON-L	OCK	, L
RECALL			OFF		MIN		OFF		MIN	/	
COORDINA	TION DATA			·	PHASE	SPLIT	TIMES				
TIMING PLAN	CYCLE	OFFSET	Ø1		Ø2		Ø5		Ø	3	
			TIME BASED COORDINATION BACK-UP PROGRAM								
1/1/1 M-F 6AM-9AM	85	0	0(17)		85(68)		21(21))	64(6	(4)	
2/1/1 M-F 11AM-2PM	90	0	0(17)		90(73)		23(23))	67(6	7)	
3/1/1 M-F 3PM-7PM	90	0	0(17)		90(73)		21(21))	69(6	9)	
4/1/1 SAT&SUN 9AM-7PM	100	0	0(17)		100(83)		30(30))	70(7	"0)	

6/1/1 M-F 3PM-7PM	120	0	0(17)	120(103)	25(25)	95(95)
7/1/1 SAT&SUN 9AM-7PM	130	0	0(17)	130(113)	37(37)	93(93)
			A	DAPTIVE TRAFFIC	CONTROL PROGRAI	VI
21/1/1 M-F 5AM-10AM SAT&SUN 8AM-10AM	60	0	0(17)	60(47)	19(19)	41(41)
22/1/1 M-F 10AM-10PM SAT&SUN 10AM-10PM	80	0	0(17)	80(63)	21(21)	59(59)
				COORD Ø		COORD Ø

110 0 0(17) 110(93)

RED CLEARANCE

PEDESTRIAN WALK

5/1/1 M-F 11AM-2PM

PEDESTRIAN CLEARANCE

- 1. AUTOMATIC FLASHING OPERATION PER 2009 M.U.T.C.D., AS AMENDED.
- 2. * UPON PEDESTRIAN PUSH BUTTON ACTUATION
- 3. MAXIMUM 1 = NORMAL OPERATION 4. MAXIMUM 2 = NOT USED
- 5. STOP AND GO OPERATION FOR 24 HOURS PER DAY. FLASHING OPERATION FOR EMERGENCY ONLY.
- 6. DURING PEDESTRIAN INTERVAL, FDW THROUGH YELLOW OPERATION SHALL BE IN EFFECT.
- 7. INHIBIT MAX TERMINATION SHALL BE IN EFFECT DURING COORDINATION.
- 8. Ø2&Ø6 "CALL NOT ACTUATED" DURING COORDINATION.
- 9. OFFSET: BEGINNING OF Ø2&Ø6 GREEN.
- 10. PLAN FORCE OFF SHALL BE IN EFFECT. 11. SPLIT TIMES EQUAL GREEN PLUS CLEARANCES.
- 12. (X) SPLIT TIME WITH PEDESTRIAN PHASE ACTUATED.
- 13. YIELD MODE COORDINATION SHALL BE IN EFFECT.
- 14. PLANS 5 THRU 7 SHALL BE PROGRAMMED FOR USE NOVEMBER 15 THRU JANUARY 1.

EXISTING SIGNAL HEAD DATA A,B,C,D,E,FG,H J,K P1-P4 ALL 12" LENS

SEQUENCE & TIMING NOTES:

- 1. IF THE ASSIGNED RIGHT OF WAY FOR ANY TRAFFIC MOVEMENT IS TO REMAIN IN EFFECT DURING THE NEXT CALLED PHASE, THE SIGNAL INDICATIONS FOR THAT TRAFFIC MOVEMENT WILL NOT CHANGE DURING THE CLEARANCE INTERVAL.
- 2. THE RIGHT OF WAY MAY BE ASSIGNED TO ANY PHASE OR ANY COMBINATION OF NON-CONFLICTING PHASES.
- 3. IF CALLS EXIST ON ALL PHASES, THE ASSIGNMENT OF RIGHT OF WAY SHALL BE IN ACCORDANCE WITH THE PREFERENTIAL PHASE SEQUENCE.
- 4. IF THE ASSIGNED RIGHT-OF-WAY FOR ANY TRAFFIC MOVEMENT IS TO CHANGE DURING THE NEXT CALLED PHASE, THE SIGNAL INDICATION FOR THAT MOVEMENT WILL DISPLAY THE APPROPRIATE CLEARANCE INTERVALS.

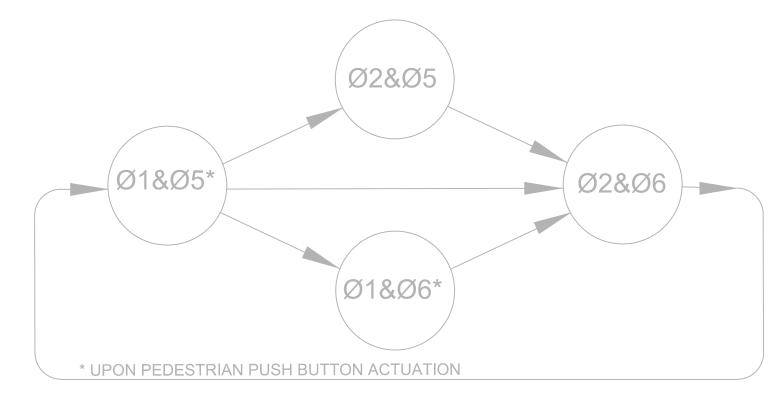
EXIS	STING AD	APTIVE TRAFFIC CON	TROL SETTINGS
INTER	SECTION	SETTINGS (ALL ENTF	RIES IN SECONDS)
MIN CYCLE	MAX CYCLE	MAX CYCLE RATE OF CHANGE	MAX SPLIT RATE OF CHANGE
60	140	10	5

LIST OF MAJOR ITEMS REQUIRED

ROUTE 9 A	ROUTE 9 AT WEST COUPLET								
PAY ITEM	QUANTITY	DESCRIPTION							
	1	OVERHEAD DSRC UNIT W/ 4G LTE ANTENNA MTD TO CABINET							
816.21	1	CONNECTED VEHICLE SYSTEM W/RSU							

PLUS NECESSARY DUCT, CABLE, LABOR, MISCELLANEOUS MATERIAL AND EQUIPMENT TO COMPLETE THE INSTALLATION AND PROVIDE AN OPERATING TRAFFIC CONTROL SIGNAL.

EXISTING PREFERENTIAL PHASE SEQUENCE



EMERGENCY VEHICLE PRE-EMPTION OPERATION

EMERGENCY VEHICLE PRE-EMPTION SIGNALS SHALL BE OPTICALLY TRANSMITTED BY OPTICAL EMITTERS MOUNTED IN EMERGENCY VEHICLES AND RECEIVED BY OPTICAL DETECTORS LOCATED AT EACH INTERSECTION.

- 2. PRE-EMPTION SIGNALS SHALL BE SERVICED ON A PRIORITY BASIS WITH DETECTORS D1 OR D2 ASSIGNED DESCENDING PRIORITIES AS FOLLOWS: (D1 HIGHEST AND D2 LOWEST)
- 3. IN RESPONSE TO A PRE-EMPTION SIGNAL RECEIVED AT AN INTERSECTION BY OPTICAL DETECTOR D1 (OR D2) THE CONTROLLER SHALL HOLD OR ADVANCE TO AND HOLD IN EMERGENCY VEHICLE PRE-EMPTION PHASE #1 (OR #2) GREEN FOR A MINIMUM OF TEN (10) SECONDS OR UNTIL PRE-EMPTION SIGNAL CEASES. THE CONTROLLER SHALL THEN TIME PRE-EMPTION PHASE CLEARANCES FOR THE ASSOCIATED PHASE(S) AS SHOWN IN THE SEQUENCE AND TIMING CHART AND SERVICE SUBSEQUENT EMERGENCY VEHICLE PRE-EMPTION PHASES AS NECESSARY.
- 4. MINIMUM GREEN AND NORMAL VEHICLE CLEARANCE SHALL BE PROVIDED ON PHASES THAT ARE TO BE TERMINATED BY PRE-EMPTION DEMAND.
- 5. PRE-EMPTION STROBE SHALL BE ILLUMINATED WHENEVER ANY EMERGENCY VEHICLE PRE-EMPTION GREEN IS ON.
- 6. EMERGENCY VEHICLE PRE-EMPTION SHALL OVERRIDE COORDINATION.
- 7. EMERGENCY VEHICLE PRE-EMPTION SHALL OVERRIDE ADAPTIVE PROGRAMMING.

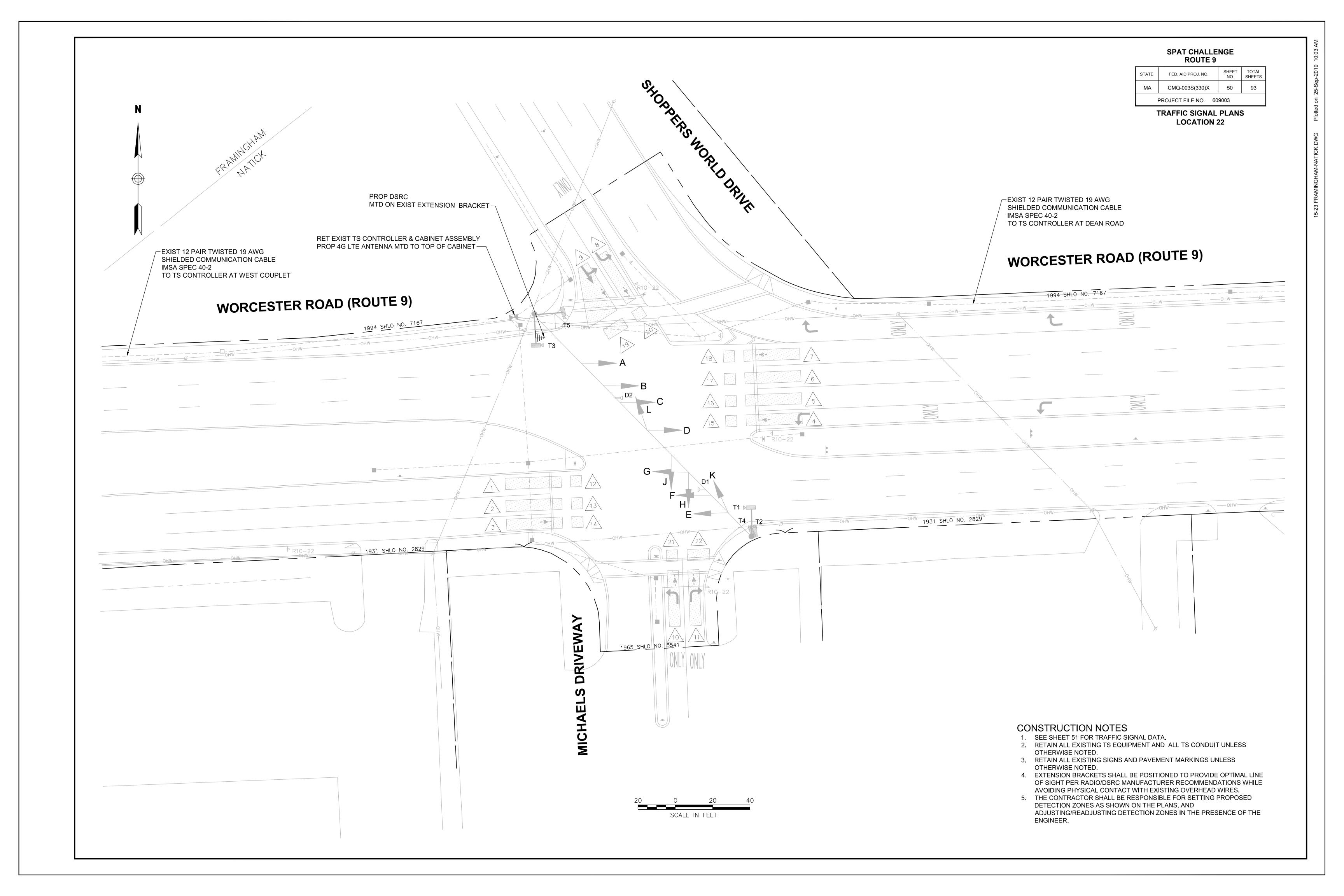
EXISTING PRE-EMPTION PHASING & PRIORITY

DETECTOR & PRIORITY	PRE-EMPT PHASE ASSIGNMENT	MOVEMENT	VEHICLE PHASE ASSIGNMENT
D1	1	→ N	Ø2&Ø5
D2	2	=	Ø6

	EXISTI	NG DETEC	TOR DATA	4	
DETECTOR NO.	ZONE SIZE	VEHICLE SENSOR	DELAY /EXT	CALL PHASE	UTLIZATION PHASE
1	TO BE FIELD ADJUSTED	T1	0	Ø5	_
2	TO BE FIELD ADJUSTED	T1	0	Ø5	-
3	TO BE FIELD ADJUSTED	T2	0	Ø6	-
4	TO BE FIELD ADJUSTED	T2	0	Ø6	-
5	TO BE FIELD ADJUSTED	T2	0	Ø6	-
6	TO BE FIELD ADJUSTED	ТЗ	0	Ø5	-
7	TO BE FIELD ADJUSTED	ТЗ	0	Ø5	-
8	TO BE FIELD ADJUSTED	T1	0	_	Ø5
9	TO BE FIELD ADJUSTED	T1	0	_	Ø5
10	TO BE FIELD ADJUSTED	T2	0	-	Ø6
11	TO BE FIELD ADJUSTED	T2	0	_	Ø6
12	TO BE FIELD ADJUSTED	T2	0	_	Ø6
13	TO BE FIELD ADJUSTED	Т3	0	_	Ø5
14	TO BE FIELD ADJUSTED	ТЗ	0	-	Ø5

1. DELAY AND EXTENSION TIMINGS SHALL BE PROGRAMMED IN THE CONTROLLER ONLY.

2. THE CONTRACTOR SHALL BE RESPONSIBLE FOR SETTING PROPOSED DETECTION ZONES AS SHOWN ON THE PLANS, AND ADJUSTING/READJUSTING DETECTION ZONES IN THE PRESENCE OF THE ENGINEER.



ROUTE 9

LOCATION 22

FED. AID PROJ. NO.

CMQ-003S(330)X

Ø1	Ø2	Ø4	Ø6	Ø8	N
F F F F F F F F F F F F F F F F F F F	F F F F F F F F F F F F F F F F F F F	F F F F F F F F F F F F F F F F F F F	F F	F F F F F F F F F F F F F F F F F F F	

APPROACH	DIRECTION	HOUSING	1	2	3	4	5	6	7	8	9	4	5	6	7	8	9	FLASH
WORCESTER RD (RTE 9)	WB	A,B,C	R	R	R	R	R	R	R	R	R	Ğ	Y	R	R	R	R	FY
WORCESTER RD (RTE 9)	WB	D	←G—	(Y-	⟨R−	←R-	⟨R−	⟨R−	←R−	←R−	⟨R−	⟨R−	⟨R−	⟨R−	⟨R−	⟨R−	⟨R−	←FR—
WORCESTER RD (RTE 9)	EB	Е	R	R	R	G	Y	R	R	R	R	R	R	R	R	R	R	FY
WORCESTER RD (RTE 9)	EB	F,G	R	R	R	Ğ	Y	R	R	R	R	R	R	R	R	R	R	FY
MICHAELS DRIVEWAY	NB	H,J	R	R	R	R	R	R	R	R	R	R	R	R	G	Y	R	FR
SHOPPERS WORLD DR	SB	K,L	R	R	R	R	R	R	G	Y	R	R	R	R	R	R	R	FR
								Т	IMING	IN SEC	CONDS							

							٦	ΓIMING	IN SE	CONDS)							
MINIMUM GREEN (INITIAL))	6			10			6			10			6				
PASSAGE TIME (VEHICLE))	2			2			2			2			2			_ >	
MAXIMUM 1		10			30			20			40			20			4SF NL	
MAXIMUM 2		X			X			X			Χ			Χ				
YELLOW CLEARANCE			3.5			4			4			4			4		CT	
RED CLEARANCE				3			1			1.5			1			1.5	VFLI RAT	
PEDESTRIAN WALK																	CON	
PEDESTRIAN CLEARANCE																	0 0	
		1																

DETECTOR MEMORY			NON-LOCK	NON-LOCK	NON-LOCK	NON-LOCK	NON-LOCK				
RECALL			OFF	MIN	OFF	MIN	OFF				
COORDINA	TION DATA			COORDINATION PHASE SPLIT TIMES							
TIMING PLAN	CYCLE	OFFSET	Ø1	Ø2	Ø4	Ø6	Ø8				
				TIME BASED C	OORDINATION BACK	K-UP PROGRAM					
1/1/1 M-F 6AM-9AM	85	44	16	49	20	65	20				
2/1/1 M-F 11AM-2PM	90	52	20	43	27	63	27				
3/1/1 M-F 3PM-7PM	90	56	22	41	27	63	27				
4/1/1 SAT&SUN 9AM-7PM	100	85	19	45	36	64	36				
5/1/1 M-F 11AM-2PM	110	40	23	52	35	75	35				
6/1/1 M-F 3PM-7PM	120	18	25	58	37	83	37				
7/1/1 SAT&SUN 9AM-7PM	130	22	20	60	50	80	50				
·		·		ADAPTIVE	TRAFFIC CONTROL	PROGRAM	·				

5/1/1 M-F 11AM-2PM	110	40	23	52	35	75	35
6/1/1 M-F 3PM-7PM	120	18	25	58	37	83	37
7/1/1 SAT&SUN 9AM-7PM	130	22	20	60	50	80	50
				ADAPTIVE	TRAFFIC CONTROL	PROGRAM	
21/1/1 M-F 5AM-10AM SAT&SUN 8AM-10AM	60	57	13	33	14	46	14
22/1/1 M-F 10AM-10PM SAT&SUN 10AM-10PM	80	43	18	37	25	55	25
MODE				COORD Ø		COORD Ø	

SEQUENCE & TIMING NOTES:

1. IF THE ASSIGNED RIGHT OF WAY FOR ANY TRAFFIC MOVEMENT IS TO REMAIN IN EFFECT DURING THE NEXT CALLED PHASE, THE SIGNAL INDICATIONS FOR THAT TRAFFIC MOVEMENT WILL NOT CHANGE DURING THE CLEARANCE INTERVAL.

2. THE RIGHT OF WAY MAY BE ASSIGNED TO ANY PHASE OR ANY COMBINATION OF NON-CONFLICTING PHASES.

3. IF CALLS EXIST ON ALL PHASES, THE ASSIGNMENT OF RIGHT OF WAY SHALL BE IN ACCORDANCE WITH THE PREFERENTIAL PHASE SEQUENCE.

4. IF THE ASSIGNED RIGHT-OF-WAY FOR ANY TRAFFIC MOVEMENT IS TO CHANGE DURING THE NEXT CALLED PHASE, THE SIGNAL INDICATION FOR THAT MOVEMENT WILL DISPLAY THE APPROPRIATE CLEARANCE INTERVALS.

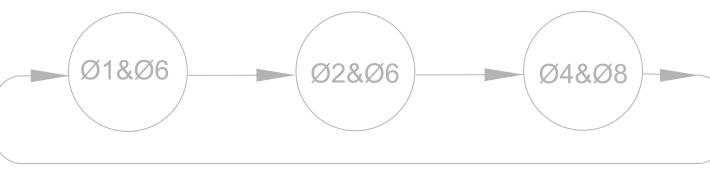
LIST OF MAJOR ITEMS REQUIRED ROUTE 9 AT SHOPPERS WORLD DRIVE DESCRIPTION PAY ITEM QUANTITY OVERHEAD DSRC UNIT W/ 4G LTE ANTENNA MTD TO CABINET ONBOARD UNIT CONNECTED VEHICLE SYSTEM W/RSU TS 2 TYPE 1 ATC CONTROLLER IN A 32/48 ATC CABINET (SPARE) OVERHEAD DSRC UNIT W/ 4G LTE ANTENNA MTD TO CABINET (SPARE) CONNECTED VEHICLE SYSTEM W/RSU (SPARE) ETHERNET SWITCH (SPARE) 816.22 VEHICLE DETECTION SYSTEM (DIGITAL IP CAMERAS, VDP & CABLES) (SPARE) VIDEO INTERFACE/ EXTENSION VIDEO UNIT (SPARE) WIRELESS COMMUNICATIONS SYSTEM (W/2 ANTENNAS, 1 ETHERNET RADIO UNIT INTERFACE & CABLES) (SPARE) 1 CABINET MONITOR UNIT (SPARE)

PLUS NECESSARY DUCT, CABLE, LABOR, MISCELLANEOUS MATERIAL AND EQUIPMENT TO COMPLETE THE INSTALLATION AND PROVIDE AN OPERATING TRAFFIC CONTROL SIGNAL.

NOTES:

- 1. AUTOMATIC FLASHING OPERATION PER 2009 M.U.T.C.D., AS AMENDED. 2. F = FREE
- 3. Ø4 & Ø8 DUAL ENTRY
- 4. MAXIMUM 1 = NORMAL OPERATION
- 5. MAXIMUM 2 = NOT USED
- 6. STOP AND GO OPERATION FOR 24 HOURS PER DAY. FLASHING OPERATION FOR EMERGENCY ONLY.
- 7. INHIBIT MAX TERMINATION SHALL BE IN EFFECT DURING COORDINATION.
- 8. Ø2&Ø6 "CALL NOT ACTUATED" DURING COORDINATION.
- 9. OFFSET: BEGINNING OF Ø2&Ø6 GREEN.
- 10. PLAN FORCE OFF SHALL BE IN EFFECT. 11. SPLIT TIMES EQUAL GREEN PLUS CLEARANCES.
- 12. YIELD MODE COORDINATION SHALL BE IN EFFECT.
- 13. PLANS 5 THRU 7 SHALL BE PROGRAMMED FOR USE NOVEMBER 15 THRU JANUARY 1.

EXISTING PREFERENTIAL PHASE SEQUENCE



EXISTING SIGNAL HEAD DATA A,B,C,F,GE,H,J,K,LALL 12" LENS

1. SIGNAL HEAD E IS EQUIPPED WITH A 2" WIDE YELLOW REFLECTIVE BORDER.

EXISTING EMERGENCY VEHICLE PRE-EMPTION OPERATION

- EMERGENCY VEHICLE PRE-EMPTION SIGNALS SHALL BE OPTICALLY TRANSMITTED BY OPTICAL EMITTERS MOUNTED IN EMERGENCY VEHICLES AND RECEIVED BY OPTICAL DETECTORS LOCATED AT EACH INTERSECTION.
- 2. PRE-EMPTION SIGNALS SHALL BE SERVICED ON A PRIORITY BASIS WITH DETECTORS D1 OR D2 ASSIGNED DESCENDING PRIORITIES AS FOLLOWS: (D1 HIGHEST AND D2 LOWEST)
- 3. IN RESPONSE TO A PRE-EMPTION SIGNAL RECEIVED AT AN INTERSECTION BY OPTICAL DETECTOR D1 (OR D2) THE CONTROLLER SHALL HOLD OR ADVANCE TO AND HOLD IN EMERGENCY VEHICLE PRE-EMPTION PHASE #1 (OR #2) GREEN FOR A MINIMUM OF TEN (10) SECONDS OR UNTIL PRE-EMPTION SIGNAL CEASES. THE CONTROLLER SHALL THEN TIME PRE-EMPTION PHASE CLEARANCES FOR THE ASSOCIATED PHASE(S) AS SHOWN IN THE SEQUENCE AND TIMING CHART AND SERVICE SUBSEQUENT EMERGENCY VEHICLE PRE-EMPTION PHASES AS NECESSARY.
- 4. MINIMUM GREEN AND NORMAL VEHICLE CLEARANCE SHALL BE PROVIDED ON PHASES THAT ARE TO BE TERMINATED BY PRE-EMPTION DEMAND.
- 5. PRE-EMPTION STROBE SHALL BE ILLUMINATED WHENEVER ANY EMERGENCY VEHICLE PRE-EMPTION GREEN IS ON.
- 6. EMERGENCY VEHICLE PRE-EMPTION SHALL OVERRIDE COORDINATION.
- 7. EMERGENCY VEHICLE PRE-EMPTION SHALL OVERRIDE ADAPTIVE PROGRAMMING.

EXISTING PRE-EMPTION PHASING & PRIORITY

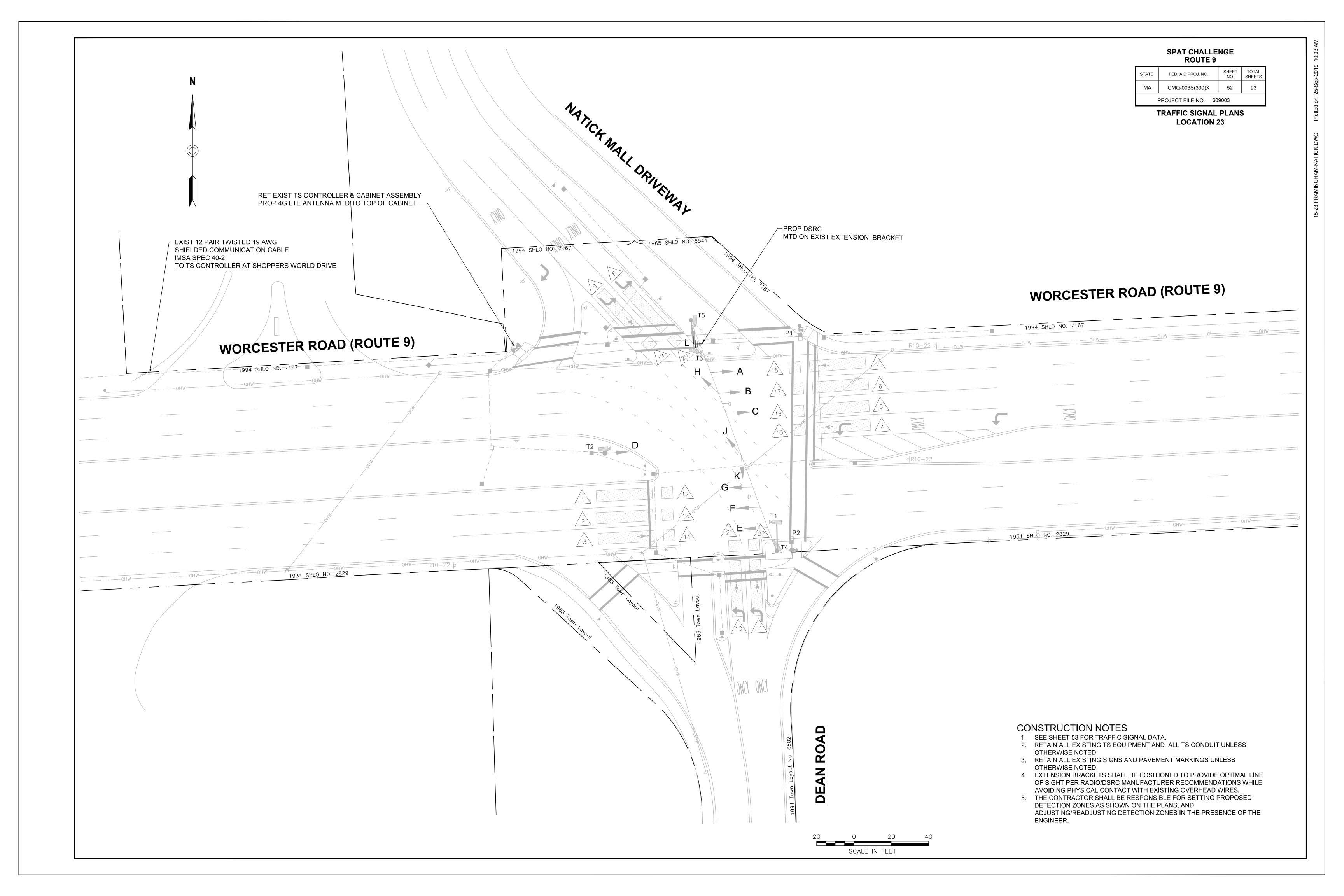
DETECTOR & PRIORITY	PRE-EMPT PHASE ASSIGNMENT	MOVEMENT	VEHICLE PHASE ASSIGNMENT
D1	1		Ø2
D2	2		Ø1&Ø6

EXISTING ADAPTIVE TRAFFIC CONTROL SETTINGS								
INTERSECTION SETTINGS (ALL ENTRIES IN SECONDS)								
MIN CYCLE	MAX CYCLE	MAX CYCLE RATE OF CHANGE	MAX SPLIT RATE OF CHANGE					
60	140	10	5					

	L/(IOT)	NG DETEC	10110/1/	1	
DETECTOR NO.	ZONE SIZE	VEHICLE SENSOR	DELAY /EXT	CALL PHASE	UTLIZATION PHASE
1	TO BE FIELD ADJUSTED	T1	0	Ø2	-
2	TO BE FIELD ADJUSTED	T1	0	Ø2	-
3	TO BE FIELD ADJUSTED	T1	0	Ø2	-
4	TO BE FIELD ADJUSTED	T2	0	Ø1	-
5	TO BE FIELD ADJUSTED	Т3	0	Ø6	-
6	TO BE FIELD ADJUSTED	ТЗ	0	Ø6	-
7	TO BE FIELD ADJUSTED	ТЗ	0	Ø6	-
8	TO BE FIELD ADJUSTED	Т4	0	Ø4	-
9	TO BE FIELD ADJUSTED	Т4	0	Ø4	-
10	TO BE FIELD ADJUSTED	Т5	0	Ø8	-
11	TO BE FIELD ADJUSTED	T5	5 SEC DELAY	Ø8	-
12	TO BE FIELD ADJUSTED	T1	0	_	Ø2
13	TO BE FIELD ADJUSTED	T1	0	_	Ø2
14	TO BE FIELD ADJUSTED	T1	0	_	Ø2
15	TO BE FIELD ADJUSTED	T2	0	_	Ø1
16	TO BE FIELD ADJUSTED	Т3	0	_	Ø6
17	TO BE FIELD ADJUSTED	Т3	0	_	Ø6
18	TO BE FIELD ADJUSTED	Т3	0	_	Ø6
19	TO BE FIELD ADJUSTED	T4	0	_	Ø4
20	TO BE FIELD ADJUSTED	T4	0	_	Ø4
21	TO BE FIELD ADJUSTED	T5	0	_	Ø8
/22	TO BE FIELD ADJUSTED	T5	0	_	Ø8

EXISTING DETECTOR DATA

- 1. DELAY AND EXTENSION TIMINGS SHALL BE PROGRAMMED IN THE CONTROLLER ONLY.
- 2. THE CONTRACTOR SHALL BE RESPONSIBLE FOR SETTING PROPOSED DETECTION ZONES AS SHOWN ON THE PLANS, AND ADJUSTING/READJUSTING DETECTION ZONES IN THE PRESENCE OF THE ENGINEER.



ROUTE 9

STATE	FED. AID PROJ. NO.	SHEET NO.	TOTAL SHEETS
MA	CMQ-003S(330)X	53	93
	PROJECT FILE NO. 60	9003	

TRAFFIC SIGNAL PLANS **LOCATION 23**

LIST OF MAJOR ITEMS REQUIRED					
ROUTE 9 A	T DEAN ROAD				
PAY ITEM	QUANTITY	DESCRIPTION			
	1	OVERHEAD DSRC UNIT W/ 4G LTE ANTENNA MTD TO CABINET			
816.23	1	CONNECTED VEHICLE SYSTEM W/RSU			

PLUS NECESSARY DUCT, CABLE, LABOR, MISCELLANEOUS MATERIAL AND EQUIPMENT TO COMPLETE THE INSTALLATION AND PROVIDE AN OPERATING TRAFFIC CONTROL SIGNAL.

SEQUENCE & TIMING NOTES:

PHASE SEQUENCE.

1. IF THE ASSIGNED RIGHT OF WAY FOR ANY TRAFFIC

WILL NOT CHANGE DURING THE CLEARANCE INTERVAL.

4. IF THE ASSIGNED RIGHT-OF-WAY FOR ANY TRAFFIC

EXISTING ADAPTIVE TRAFFIC CONTROL SETTINGS

INTERSECTION SETTINGS (ALL ENTRIES IN SECONDS)

MIN MAX MAX CYCLE RATE MAX SPLIT RATE CYCLE CYCLE OF CHANGE OF CHANGE

— Ø4&Ø8 **—**

COMBINATION OF NON-CONFLICTING PHASES.

THE APPROPRIATE CLEARANCE INTERVALS.

MOVEMENT IS TO REMAIN IN EFFECT DURING THE NEXT CALLED PHASE, THE SIGNAL INDICATIONS FOR THAT TRAFFIC MOVEMENT

2. THE RIGHT OF WAY MAY BE ASSIGNED TO ANY PHASE OR ANY

3. IF CALLS EXIST ON ALL PHASES, THE ASSIGNMENT OF RIGHT OF WAY SHALL BE IN ACCORDANCE WITH THE PREFERENTIAL

MOVEMENT IS TO CHANGE DURING THE NEXT CALLED PHASE, THE SIGNAL INDICATION FOR THAT MOVEMENT WILL DISPLAY

DETECTOR NO.	ZONE SIZE	VEHICLE SENSOR	DELAY /EXT	CALL PHASE	UTLIZATION PHASE
1	TO BE FIELD ADJUSTED	T1	0	Ø2	-
2	TO BE FIELD ADJUSTED	T1	0	Ø2	_
3	TO BE FIELD ADJUSTED	T1	0	Ø2	_
4	TO BE FIELD ADJUSTED	T2	0	Ø1	-
5	TO BE FIELD ADJUSTED	Т3	0	Ø6	_
6	TO BE FIELD ADJUSTED	Т3	0	Ø6	-
7	TO BE FIELD ADJUSTED	Т3	0	Ø6	-
8	TO BE FIELD ADJUSTED	T4	0	Ø4	-
9	TO BE FIELD ADJUSTED	T4	0	Ø4	-
10	TO BE FIELD ADJUSTED	Т5	0	Ø8	-
11	TO BE FIELD ADJUSTED	Т5	0	Ø8	-
12	TO BE FIELD ADJUSTED	T1	0	-	Ø2
13	TO BE FIELD ADJUSTED	T1	0	-	Ø2
14	TO BE FIELD ADJUSTED	T1	0	_	Ø2
15	TO BE FIELD ADJUSTED	T2	0	_	Ø1
16	TO BE FIELD ADJUSTED	Т3	0	_	Ø6
17	TO BE FIELD ADJUSTED	Т3	0	_	Ø6
18	TO BE FIELD ADJUSTED	Т3	0	_	Ø6
19	TO BE FIELD ADJUSTED	T4	0	_	Ø4
20	TO BE FIELD ADJUSTED	T4	0	-	Ø4
21	TO BE FIELD ADJUSTED	T5	0	_	Ø8
/22	TO BE FIELD ADJUSTED	T5	0	_	Ø8

- 1. DELAY AND EXTENSION TIMINGS SHALL BE PROGRAMMED IN THE CONTROLLER ONLY.
- 2. THE CONTRACTOR SHALL BE RESPONSIBLE FOR SETTING PROPOSED DETECTION ZONES AS SHOWN ON THE PLANS, AND ADJUSTING/READJUSTING DETECTION ZONES IN THE PRESENCE OF THE ENGINEER.

Ø1 Ø9* Ø2 Ø4 Ø6

EXISTING SEQUENCE AND TIMING FOR FULLY ACTUATED CONTROL (COORDINATED)

						, () !	0711				- (0		- 11 17		/						
APPROACH	DIRECTION	HOUSING	1	2	3	4	5	6	7	8	9	10	11	12	13	14	15	16	17	18	FLASH
WORCESTER RD (RTE 9)	WB	А	R	R	R	R	R	R	R	R	R	G	Y	R	R	R	R	R	R	R	FY
WORCESTER RD (RTE 9)	WB	B,C	R	R	R	R	R	R	R	R	R	Ğ	Y	R	R	R	R	R	R	R	FY
WORCESTER RD (RTE 9)	WB	D	←G—	\(\(\cap \) \(\tau \)	←R−	←R-	←R−	←R-	←R—	←R—	←R—	←R—	←R—	⟨R−	\leftarrow R $-$	←R-	←R−	←R-	←R−	←R−	←FR—
WORCESTER RD (RTE 9)	EB	E,F,G	R	R	R	G	Y	R	R	R	R	R	R	R	R	R	R	R	R	R	FY
DEAN ROAD	NB	K,L	←R−	←R−	←R−	←R-	←R−	←R-	←R—	⟨R−	⟨R−	←R—	←R—	⟨R−	←G—	<u> </u>	←R−	←R-	⟨R−	←R-	←FR—
NATICK MALL DRIVEWAY	SB	H,J	←R−	←R−	←R−	←R-	←R−	←R-	←G—	-Y-	⟨R−	←R—	←R—	⟨R−	\leftarrow R $-$	←R-	←R−	←G—	\(\(\cap \)	←R−	←FR—
PEDESTRIAN		ALL	DW	DW	DW	DW	DW	DW	DW	DW	DW	DW	DW	DW	DW	DW	DW	W/FDW	FDW	DW	OFF

								TIM	ING IN	SECO	NDS									
MINIMUM GREEN (INITIAL)	6			10			6			10			6							
PASSAGE TIME (VEHICLE)	2			2			2			2			2						_	- >
MAXIMUM 1	10			30			20			40			20						U	ONL
MAXIMUM 2																			Ī	
YELLOW CLEARANCE		3.5			4			4			4			4			4		- 	
RED CLEARANCE			3			1			2			1			2			3	-	IRA]
PEDESTRIAN WALK																7/24			2	OPE
PEDESTRIAN CLEARANCE) (
DETECTOR MEMORY	N	ON-LO	CK	N	ON-LO	CK	N	ON-LO	CK	N	ON-LO	CK	N	ON-LO	CK					

RECALL			OFF	MIN	OFF	MIN	OFF	
COORDINA ⁻	TION DATA				PHASE SP	PLIT TIMES		
TIMING PLAN	CYCLE	OFFSET	Ø1	Ø2	Ø4	Ø6	Ø8	Ø9*
				TIME	BASED COORDINAT	TION BACK-UP PRO	GRAM	
1/1/1 M-F 6AM-9AM	85	63	22(14)	51(21)	12(12)	73(35)	12(12)	0(38)
2/1/1 M-F 11AM-2PM	90	69	28(14)	46(22)	16(16)	74(36)	16(16)	0(38)
3/1/1 M-F 3PM-7PM	90	70	26(14)	51(25)	13(13)	77(39)	13(13)	0(38)
4/1/1 SAT&SUN 9AM-7PM	100	95	28(14)	57(35)	15(13)	85(49)	15(13)	0(38)
5/1/1 M-F 11AM-2PM	110	51	28(14)	59(42)	23(16)	87(56)	23(16)	0(38)
6/1/1 M-F 3PM-7PM	120	27	33(14)	71(55)	16(13)	104(69)	16(13)	0(38)
7/1/1 SAT&SUN 9AM-7PM	130	25	34(20)	75(57)	21(15)	109(77)	21(15)	0(38)
'	1			Δ	DAPTIVE TRAFFIC (CONTROL PROGRA	M	'

7/1/1 SAT&SUN 9AM-7PM	130	25	34(20)	/5(5/)	21(15)	109(77)	21(15)	0(38)
				A	ADAPTIVE TRAFFIC	CONTROL PROGRAI	VI	
21/1/1 M-F 5AM-10AM SAT&SUN 8AM-10AM	60	20	14	34	12	48	12	38
22/1/1 M-F 10AM-10PM SAT&SUN 10AM-10PM	80	61	25	41	14	66	14	38
MODE				COORD Ø			COORD Ø	

- 1. AUTOMATIC FLASHING OPERATION PER 2009 M.U.T.C.D., AS AMENDED.
- 2. * UPON PEDESTRIAN PUSH BUTTON ACTUATION
- 3. Y = YIELD CONTROL
- 4. OL = OVERLAP 5. Ø4 & Ø8 DUAL ENTRY
- 6. MAXIMUM 1 = NORMAL OPERATION
- 7. MAXIMUM 2 = NOT USED
- 8. STOP AND GO OPERATION FOR 24 HOURS PER DAY. FLASHING OPERATION FOR EMERGENCY ONLY.
- 9. DURING PEDESTRIAN INTERVAL, FDW THROUGH YELLOW OPERATION SHALL BE IN EFFECT.
- 10. INHIBIT MAX TERMINATION SHALL BE IN EFFECT DURING COORDINATION.
- 11. Ø2&Ø6 "CALL NOT ACTUATED" DURING COORDINATION.
- 12. OFFSET: BEGINNING OF Ø2&Ø6 GREEN.
- 13. PLAN FORCE OFF SHALL BE IN EFFECT.
- 14. SPLIT TIMES EQUAL GREEN PLUS CLEARANCES.
- 15. (X) SPLIT TIME WITH PEDESTRIAN PHASE ACTUATED.
- 16. YIELD MODE COORDINATION SHALL BE IN EFFECT.
- 13. PLANS 5 THRU 7 SHALL BE PROGRAMMED FOR USE NOVEMBER 15 THRU JANUARY 1.

- EXISTING EMERGENCY VEHICLE PRE-EMPTION OPERATION EMERGENCY VEHICLE PRE-EMPTION SIGNALS SHALL BE OPTICALLY TRANSMITTED BY OPTICAL EMITTERS MOUNTED IN EMERGENCY VEHICLES AND RECEIVED BY OPTICAL DETECTORS LOCATED AT EACH INTERSECTION.
- 2. PRE-EMPTION SIGNALS SHALL BE SERVICED ON A PRIORITY BASIS WITH DETECTORS D1 OR D2 ASSIGNED DESCENDING PRIORITIES AS FOLLOWS: (D1 HIGHEST AND D2 LOWEST)
- 3. IN RESPONSE TO A PRE-EMPTION SIGNAL RECEIVED AT AN INTERSECTION BY OPTICAL DETECTOR D1 (OR D2) THE CONTROLLER SHALL HOLD OR ADVANCE TO AND HOLD IN EMERGENCY VEHICLE PRE-EMPTION PHASE #1 (OR #2) GREEN FOR A MINIMUM OF TEN (10) SECONDS OR UNTIL PRE-EMPTION SIGNAL CEASES. THE CONTROLLER SHALL THEN TIME PRE-EMPTION PHASE CLEARANCES FOR THE ASSOCIATED PHASE(S) AS SHOWN IN THE SEQUENCE AND TIMING CHART AND SERVICE SUBSEQUENT EMERGENCY VEHICLE PRE-EMPTION PHASES AS NECESSARY.
- 4. MINIMUM GREEN AND NORMAL VEHICLE CLEARANCE SHALL BE PROVIDED ON PHASES THAT ARE TO BE TERMINATED BY PRE-EMPTION DEMAND.
- 5. PRE-EMPTION STROBE SHALL BE ILLUMINATED WHENEVER ANY EMERGENCY VEHICLE PRE-EMPTION GREEN IS ON.
- 6. EMERGENCY VEHICLE PRE-EMPTION SHALL OVERRIDE COORDINATION.

EXISTING SIGNAL HEAD DATA B,C,E,F,G D,H,J,K,LP1-P2 ALL 12" LENS

EXISTING PREFERENTIAL PHASE SEQUENCE

→ Ø2&Ø6

* UPON PEDESTRIAN PUSH BUTTON ACTUATION

Ø1&Ø6

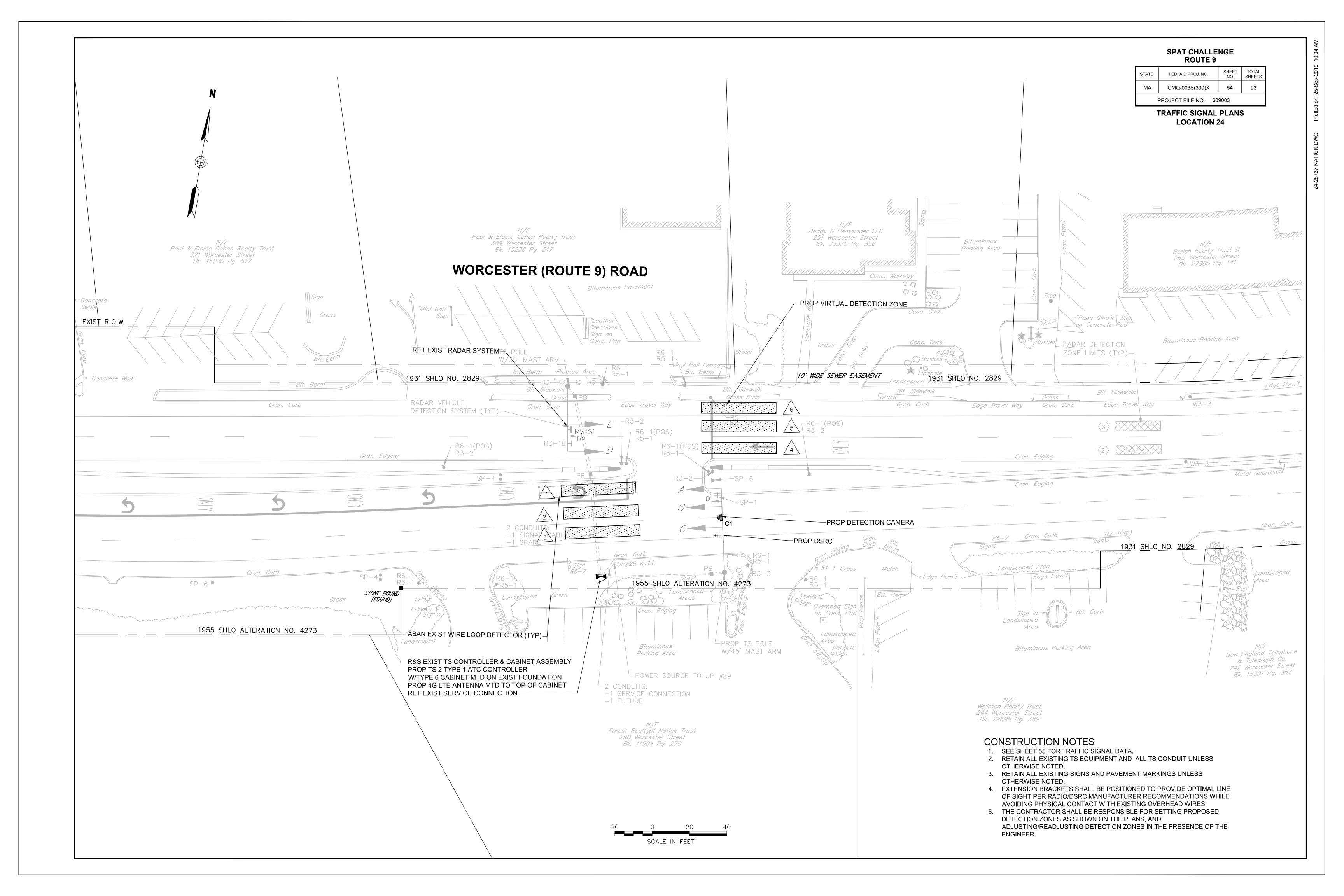
1. SIGNAL HEAD A IS EQUIPPED WITH A 2" WIDE YELLOW REFLECTIVE BORDER.

FXISTING PRF-FMPTION PHASING & PRIORITY

LXIOTING	I IXL-LIVII IIOI	NTTIAOINO	αιποιπι
DETECTOR & PRIORITY	PRE-EMPT PHASE ASSIGNMENT	MOVEMENT	VEHICLE PHASE ASSIGNMENT
D1	1	\Rightarrow	Ø2
D2	2		Ø1&Ø6

SPAT CHALLENGE

STATE	FED. AID PROJ. NO.	SHEET NO.	TOTAL SHEETS
MA	CMQ-003S(330)X	53	93
ı	PROJECT FILE NO. 609	9003	



TRAFFIC SIGNAL PLANS **LOCATION 24**

SEQUENCE & TIMING NOTES:

ø 9

ø 8

- 1. IF THE ASSIGNED RIGHT OF WAY FOR ANY TRAFFIC MOVEMENT IS TO REMAIN IN EFFECT DURING THE NEXT CALLED PHASE, THE SIGNAL INDICATIONS FOR THAT TRAFFIC MOVEMENT WILL NOT CHANGE DURING THE CLEARANCE INTERVAL.
- 2. THE RIGHT OF WAY MAY BE ASSIGNED TO ANY PHASE OR ANY COMBINATION OF NON-CONFLICTING PHASES.
- 3. IF CALLS EXIST ON ALL PHASES, THE ASSIGNMENT OF RIGHT OF WAY SHALL BE IN ACCORDANCE WITH THE PREFERENTIAL PHASE SEQUENCE.
- 4. IF THE ASSIGNED RIGHT-OF-WAY FOR ANY TRAFFIC MOVEMENT IS TO CHANGE DURING THE NEXT CALLED PHASE, THE SIGNAL INDICATION FOR THAT MOVEMENT WILL DISPLAY THE APPROPRIATE CLEARANCE INTERVALS.

PROPOSED SEQUENCE AN	ID TIMING	FOR FULL	$_{Y}$	CTU	ATEC) CO	NTR	OL ((ISOL	_ATEI)																		
STREET	DIRECTION	HOUSINGS	1	2	3	4	5	6	7	8	9	10	11 1	2 13	14	15	16	17	18	19	20	21	22	23	24	25	26	27	FLAS OPE
ORCESTER ROAD (ROUTE 9)	EB	Α												GL	YL		RL	RL											FF
VORCESTER ROAD (ROUTE 9)	EB	B,C												GV			GV		R										FY
WORCESTER ROAD (ROUTE 9)	WB	D												R	R	R	GV	Υ	R										FY
WORCESTER ROAD (ROUTE 9)	WB	E												R	R	R	G	Y	R										FY
					Ti	MIN	G IN	SEC	CONL	 IS																			
MINIMUM GREEN (INITIAL)														5			5												
PASSAGE TIME (VEHICLE)														2			2												
MAXIMUM 1														25			75												
MAXIMUM 2														25			75												>
YELLOW CLEARANCE															4			3											ERGENCY
RED CLEARANCE																2			2										GE.
WALK (W)																													ER.
PEDESTRIAN CLEARANCE																													EME
RECALL															OF	·F		MAX	<u> </u>										
MEMORY														NON		OCKING		_											

1. AUTOMATIC FLASHING OPERATION PER 2009 M.U.T.C.D., AS

APPROX. NORTH

ø 1

Ø 2

øЗ

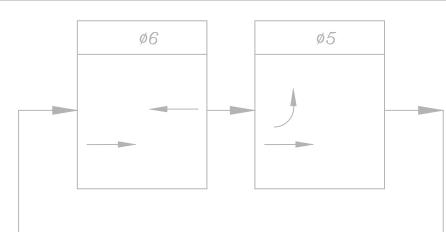
ø 4

Ø 5

Ø 6

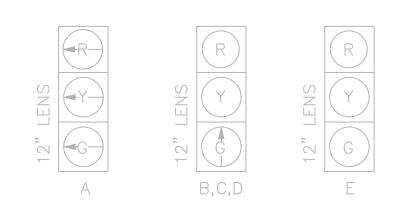
ø 7

- AMENDED.
- 2. MAXIMUM 1 = NORMAL OPERATION MAXIMUM 2 = NOT USED
- 4. STOP AND GO OPERATION FOR 24 HOURS PER DAY. FLASHING OPERATION FOR EMERGENCY ONLY.



EXISTING PREFERENTIAL PHASING SEQUENCE

EXISTING SIGNAL IDENTIFICATION



SIGNAL IDENTIFICATION NOTES:

- 1. ALL SIGNAL HEADS HAVE 5" LOUVERED BACKPLATES.
- 2. ALL SIGNAL LENSES ARE 12" DIA.
- 3. ALL SIGNAL HEADS ARE FIXED-MOUNTED.

EXISTING PRE-EMPTION PHASING & PRIORITY

DETECTOR & PRIORITY	PRE-EMPT PHASE ASSIGNMENT	MOVEMENT	VEHICLE PHASE ASSIGNMENT
D1	1		ø5
D2	2	*	Ø6

EXISTING EMERGENCY VEHICLE PRE-EMPTION OPERATION.

- 1. EMERGENCY VEHICLE PRE-EMPTION SIGNALS SHALL BE OPTICALLY TRANSMITTED BY OPTICAL EMITTERS MOUNTED IN EMERGENCY VEHICLES AND RECEIVED BY OPTICAL DETECTORS LOCATED AT EACH INTERSECTION.
- 2. PRE-EMPTION SIGNALS SHALL BE SERVICED ON A PRIORITY BASIS WITH DETECTORS D1 OR D2 ASSIGNED DESCENDING PRIORITIES AS FOLLOWS: (D1 HIGHEST AND D2 LOWEST)
- 3. IN RESPONSE TO A PRE-EMPTION SIGNAL RECEIVED AT AN INTERSECTION BY OPTICAL DETECTOR D1 (OR D2) THE CONTROLLER SHALL HOLD OR ADVANCE TO AND HOLD IN EMERGENCY VEHICLE PRE-EMPTION PHASE #1 (OR #2) GREEN FOR A MINIMUM OF TEN (10) SECONDS OR UNTIL PRE-EMPTION SIGNAL CEASES. THE CONTROLLER SHALL THEN TIME PRE-EMPTION PHASE CLEARANCES FOR THE ASSOCIATED PHASE(S) AS SHOWN IN THE SEQUENCE AND TIMING CHART AND SERVICE SUBSEQUENT EMERGENCY VEHICLE PRE-EMPTION PHASES AS NECESSARY.
- 4. MINIMUM GREEN AND NORMAL VEHICLE CLEARANCE SHALL BE PROVIDED ON PHASES THAT ARE TO BE TERMINATED BY PRE-EMPTION DEMAND.
- 5. PRE-EMPTION STROBE SHALL BE ILLUMINATED WHENEVER ANY EMERGENCY VEHICLE PRE-EMPTION GREEN IS ON.

	T U-TURN	
PAY ITEM	QUANTITY	DESCRIPTION
	1	TS 2 TYPE 1 ATC CONTROLLER IN A 32/48 ATC CABINET INSTALLED ON EXIST FOUNDATION
	1	OVERHEAD DSRC UNIT W/ 4G LTE ANTENNA MTD TO CABINET
	1	ETHERNET SWITCH
	1	VEHICLE DETECTION SYSTEM (DIGITAL IP CAMERA, VDP & CABLES)
	1	R&S EXIST VEHICLE DETECTION RADAR
816 24	1	CABINET MONITOR UNIT
010.24	1	VIDEO INTERFACE/ EXTENSION VIDEO UNIT
	1	PROP PRE-EMPTION PHASE SELECTOR
	1	CONNECTED VEHICLE SYSTEM W/RSU

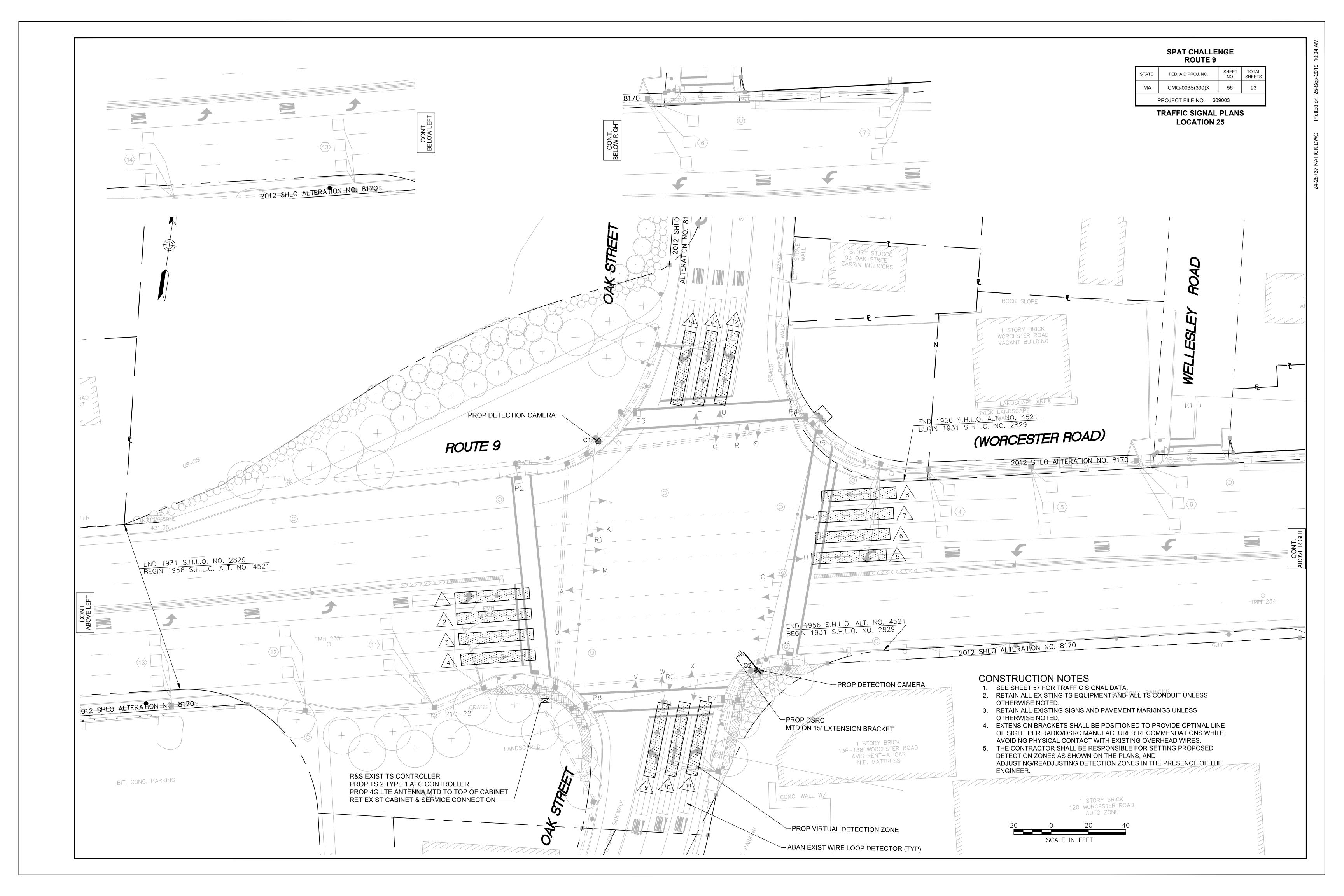
PLUS NECESSARY DUCT, CABLE, LABOR, MISCELLANEOUS MATERIAL AND EQUIPMENT TO COMPLETE THE INSTALLATION AND PROVIDE AN OPERATING TRAFFIC CONTROL SIGNAL.

PROPO	SED VIDEO DET	ECTION	DATA	
DETECTION ZONE	APPROACH/LANE	CAMERA	DELAY /EXT	CALL PHASE
1	ROUTE 9 EB U-TURN LANE	C1	0	Ø5
2	ROUTE 9 EB THRU LANE	C1	0	Ø6
3	ROUTE 9 EB THRU LANE	C1	0	Ø6
4	ROUTE 9 WB THRU LANE	C1	0	Ø6
5	ROUTE 9 WB THRU LANE	C1	0	Ø6
6	ROUTE 9 WB THRU LANE	C1	0	Ø6

NOTE: DELAY AND EXTENSION TIMINGS SHALL BE PROGRAMMED IN THE CONTROLLER ONLY

EXISTING RADAR DETECTOR DATA

CTOR	BEGIN ZONE	END ZONE	RADAR	DELAY /EXT	CALL PHASE
2	100' FROM WB SL	400' FROM WB SL	RVDS #1	0	Ø6
3>	100' FROM WB SL	400' FROM WB SL	RVDS #1	0	Ø6



NOTES:

- 1. AUTOMATIC FLASHING OPERATION PER 2009 M.U.T.C.D., AS AMENDED. 2. * UPON PEDESTRIAN PUSH BUTTON ACTUATION
- 3. Ø4 & Ø8 DUAL ENTRY
- 4. MAXIMUM 1 = NORMAL OPERATION
- 5. MAXIMUM 2 = NOT USED
- 6. STOP AND GO OPERATION FOR 24 HOURS PER DAY. FLASHING OPERATION FOR EMERGENCY ONLY.

1. ALL VEHICLE AND PEDESTRIAN LENSES SHALL BE LED TYPE.

2. ALL HOUSINGS TO BE PROVIDED WITH TUNNEL VISORS AND 5" BACKPLATES.

ø1 + ø5

- 7. DURING PEDESTRIAN INTERVAL, FDW THROUGH YELLOW
- OPERATION SHALL NOT BE IN EFFECT.

	EXISTING PF	PE-FMP	TION	
	PHASING 8			
RECEIVER	PRE-EMPT			VEHICLE
AND	PHASE	MOVEME	ENT	PHASE
PRIORITY	ASSIGNMENT			ASSIGNMENT
R4	1		NB	ø3+ø8
R2	2	*	EB	ø2+ø5

- 1. EMERGENCY VEHICLE PRE-EMPTION SIGNALS SHALL BE OPTICALLY TRANSMITTED BY OPTICAL EMITTERS MOUNTED IN EMERGENCY VEHICLES AND RECEIVED BY OPTICAL RECEIVERS LOCATED AT THE INTERSECTION.
- 2. PRE-EMPTION SIGNALS SHALL BE SERVICED ON A PRIORITY BASIS WITH RECEIVERS
- 3. IN RESPONSE TO A PRE-EMPTION SIGNAL RECEIVED AT AN INTERSECTION BY OPTICAL RECEIVER R4 (OR OTHERS AS PROVIDED) THE CONTROLLER SHALL HOLD OR ADVANCE TO AND HOLD IN EMERGENCE PRE-EMPTION THE ASSOCIATED GREEN PHASE FOR A MINIMUM OF TEN (10) SECONDS OR UNTIL, PRE-EMPTION SIGNAL CEASES. THE CONTROLLER SHALL THEN PROVIDE PRE-EMPTION PHASE CLEARANCE SERVICE THEN RESUME NORMAL OPERATION.
- 4. MINIMUM GREEN, NORMAL VEHICLE AND PEDESTRIAN CLEARANCE SHALL BE PROVIDED ON PHASES THAT ARE TO BE TERMINATED BY PRE-EMPTION DEMAND.
- 5. EMERGENCY VEHICLE PRE-EMPTION SHALL OVERRIDE COORDINATION.
- 6. ONCE PRE-EMPTION TERMINATES THE SIGNAL WILL RETURN TO PHASES 2+6 TO RESUME NORMAL OPERATION.

ø3 + ø7

	EXISTING SIGNAL FACES						
		(R)					
			P1-P8				
B,D,E,F,G,J,K L,P,R,S,T,V,W	A,C,H,M	N,Q,U,X,Y	16" DUAL PEDESTRIAN W/ COUNTDOWN				
12" LENSES	12" LENSES	12" LENSES	,				

3. ALL HOUSINGS TO BE FIXED MOL	JNTED.					
		Ø2 + Ø5 Ø1 + Ø6	ROUTE 9 (WORCES	RENTIAL SEQUENCE DIAGRAM S ON ALL PHASES) FOR STER ROAD) & OAK STREET	Ø3 + Ø8 Ø4 + Ø7	

Ø2 + Ø6

SEQUENCE & TIMING NOTES:

① ←G IF FOLLOWED BY Ø1 + Ø6.

② ←G IF FOLLOWED BY Ø2 + Ø5.

③ R≠G IF FOLLOWED BY Ø3 + Ø8.

⊕ R ←G IF FOLLOWED BY Ø4 + Ø7.

Ø4 + Ø8

- 1. IF THE ASSIGNED RIGHT OF WAY FOR ANY TRAFFIC MOVEMENT IS TO REMAIN IN EFFECT DURING THE NEXT CALLED PHASE, THE SIGNAL INDICATIONS FOR THAT TRAFFIC MOVEMENT WILL NOT CHANGE DURING THE CLEARANCE INTERVAL.
- 2. THE RIGHT OF WAY MAY BE ASSIGNED TO ANY PHASE OR ANY COMBINATION OF NON-CONFLICTING PHASES.
- 3. IF CALLS EXIST ON ALL PHASES, THE ASSIGNMENT OF RIGHT OF WAY SHALL BE IN ACCORDANCE WITH THE PREFERENTIAL PHASE SEQUENCE.
- 4. IF THE ASSIGNED RIGHT-OF-WAY FOR ANY TRAFFIC MOVEMENT IS TO CHANGE DURING THE NEXT CALLED PHASE, THE SIGNAL INDICATION FOR THAT MOVEMENT WILL DISPLAY THE APPROPRIATE CLEARANCE INTERVALS.

SPAT CHALLENGE **ROUTE 9**

STATE	FED. AID PROJ. NO.	SHEET NO.	TOTAL SHEETS
MA	CMQ-003S(330)X	57	93
	PROJECT FILE NO. 609	9003	

TRAFFIC SIGNAL PLANS **LOCATION 25**

EXISTING LOOP DETECTORS												
NUMBER	NUMBER SECTION	SIZE	NUMBER TURNS	OPERATION	CALL Ø	CALL DELAY (SECONDS)	EXTEND Ø	LOOP CONNECTION				
5	3	6'X6'	3	PRESENCE	6	_	6	SERIES				
6	3	6'X6'	3	PRESENCE	6	-	6	SERIES				
7	3	6'X6'	3	PRESENCE	6	_	6	SERIES				
	3	6'X6'	3	PRESENCE	2	_	2	SERIES				
12	3	6'X6'	3	PRESENCE	2	_	2	SERIES				
13	3	6'X6'	3	PRESENCE	2	_	2	SERIES				
14	3	6'X6'	3	PRESENCE	2	_	2	SERIES				

LIST C	F MAJO	R ITEMS REQUIRED										
ROUTE 9 A	ROUTE 9 AT OAK STREET											
PAY ITEM	QUANTITY	DESCRIPTION										
	1	TS 2 TYPE 1 ATC CONTROLLER INSTALLED IN EXISTING TS CABINET										
	1	OVERHEAD DSRC UNIT W/ 4G LTE ANTENNA MTD TO CABINET										
	1	ETHERNET SWITCH										
	1	VEHICLE DETECTION SYSTEM (DIGITAL IP CAMERAS, VDP & CABLES)										
	1	CABINET MONITOR UNIT										
	1	VIDEO INTERFACE/ EXTENSION VIDEO UNIT										
816.25	1	15' EXTENSION BRACKET										
0.0.20	1	CONNECTED VEHICLE SYSTEM W/RSU										

PLUS NECESSARY DUCT, CABLE, LABOR, MISCELLANEOUS MATERIAL AND EQUIPMENT TO COMPLETE THE INSTALLATION AND PROVIDE AN OPERATING TRAFFIC CONTROL SIGNAL.

DETECTION ZONE	APPROACH/LANE	CAMERA	DELAY /EXT	CALL PHASE
1	ROUTE 9 EB LEFT-TURN LANE	C1	0	Ø5
2	ROUTE 9 EB THRU LANE	C1	0	Ø2
3	ROUTE 9 EB THRU LANE	C1	0	Ø2
4	ROUTE 9 EB THRU-RIGHT LANE	C2	0	Ø2
5	ROUTE 9 WB LEFT-TURN LANE	C2	0	Ø1
6	ROUTE 9 WB THRU LANE	C2	0	Ø6
7	ROUTE 9 WB THRU LANE	C3	0	Ø6
8	ROUTE 9 WB THRU-RIGHT LANE	C3	0	Ø6
9	OAK STREET NB LEFT-TURN LANE	C3	0	Ø3
10	OAK STREET NB THRU LANE	C2	0	Ø8
11	OAK STREET NB RIGHT-TURN LANE	C3	0	Ø8
12	OAK STREET SB LEFT-TURN LANE	C3	0	Ø7
13	OAK STREET SB THRU LANE	СЗ	0	Ø4
$\overline{}$	OAK STREET SB			

NOTE: DELAY AND EXTENSION TIMINGS SHALL BE PROGRAMMED IN THE CONTROLLER ONLY

Appendix D: Intersection Level of Service Analysis

Part 1: AM Existing Conditions Part 2: PM Existing Conditions Part 3: 2030 AM Conditions Part 4: 2030 PM Conditions

Part 1: AM Existing Conditions

	•	→	•	•	•	•	•	†	/	>	ļ	4
Lane Group	EBL	EBT	EBR	WBL	WBT	WBR	NBL	NBT	NBR	SBL	SBT	SBR
Lane Configurations	14.14	ተተኈ			ተተተ	7	J.		7	¥	ર્ન	7
Traffic Volume (vph)	440	1690	20	0	2860	650	20	0	10	110	25	90
Future Volume (vph)	440	1690	20	0	2860	650	20	0	10	110	25	90
Satd. Flow (prot)	3255	4812	0	0	4821	1501	1678	0	1501	1594	1626	1501
Flt Permitted	0.950						0.708			0.950	0.969	
Satd. Flow (perm)	3255	4812	0	0	4821	1501	1250	0	1501	1594	1626	1501
Satd. Flow (RTOR)												
Lane Group Flow (vph)	458	1781	0	0	2979	677	21	0	10	70	71	94
Turn Type	Prot	NA			NA	Prot	Perm		Perm	Perm	NA	Perm
Protected Phases	1	6			2	2					8	
Permitted Phases							4		4	8		8
Total Split (s)	35.0	101.0			66.0	66.0	30.0		30.0	30.0	30.0	30.0
Total Lost Time (s)	5.0	6.0			6.0	6.0	5.0		5.0	5.0	5.0	5.0
Act Effct Green (s)	20.5	85.8			60.3	60.3	11.0		11.0	12.2	12.2	12.2
Actuated g/C Ratio	0.19	0.79			0.55	0.55	0.10		0.10	0.11	0.11	0.11
v/c Ratio	0.75	0.47			1.12	0.82	0.17		0.07	0.39	0.39	0.56
Control Delay	50.5	4.7			84.2	31.6	47.9		45.1	52.4	52.2	59.8
Queue Delay	0.0	0.0			0.0	0.0	0.0		0.0	0.0	0.0	0.0
Total Delay	50.5	4.7			84.2	31.6	47.9		45.1	52.4	52.2	59.8
LOS	D	Α			F	С	D		D	D	D	Е
Approach Delay		14.0			74.5			47.0			55.3	
Approach LOS		В			Е			D			Е	
Queue Length 50th (ft)	156	123			~876	365	13		6	48	49	63
Queue Length 95th (ft)	225	192			#1156	#733	40		24	102	101	124
Internal Link Dist (ft)		1018			585			187			263	
Turn Bay Length (ft)	400											
Base Capacity (vph)	899	4212			2665	829	287		345	367	374	345
Starvation Cap Reductn	0	0			0	0	0		0	0	0	0
Spillback Cap Reductn	0	0			0	0	0		0	0	0	0
Storage Cap Reductn	0	0			0	0	0		0	0	0	0
Reduced v/c Ratio	0.51	0.42			1.12	0.82	0.07		0.03	0.19	0.19	0.27

Cycle Length: 131

Actuated Cycle Length: 109.1

Control Type: Actuated-Uncoordinated

Maximum v/c Ratio: 1.12

Intersection Signal Delay: 51.6

Intersection Capacity Utilization 91.5%

Intersection LOS: D
ICU Level of Service F

Analysis Period (min) 15


~ Volume exceeds capacity, queue is theoretically infinite.

Queue shown is maximum after two cycles.

95th percentile volume exceeds capacity, queue may be longer.

Queue shown is maximum after two cycles.

Splits and Phases: 1: Driveway/California Ave & Worcester Rd



		-	•	•	•	1	/
Lane Group	EBU	EBT	EBR	WBL	WBT	NBL	NBR
Lane Configurations	Ð	† †	7	¥	^	ሻሻ	
Traffic Volume (vph)	30	1710	520	70	1640	420	70
Future Volume (vph)	30	1710	520	70	1640	420	70
Satd. Flow (prot)	1678	3355	1501	1678	3355	3217	0
Flt Permitted	0.950			0.950		0.959	
Satd. Flow (perm)	1678	3355	1501	1678	3355	3217	0
Satd. Flow (RTOR)			*200				
Lane Group Flow (vph)	31	1781	542	73	1708	511	0
Turn Type	Prot	NA	Prot	Prot	NA	Prot	
Protected Phases	1	6	6	5	2	4	
Permitted Phases							
Total Split (s)	20.0	60.0	60.0	20.0	60.0	25.0	
Total Lost Time (s)	5.0	6.0	6.0	5.0	6.0	5.0	
Act Effct Green (s)	7.3	54.5	54.5	9.6	58.8	18.5	
Actuated g/C Ratio	0.08	0.57	0.57	0.10	0.61	0.19	
v/c Ratio	0.24	0.94	0.58	0.44	0.83	0.82	
Control Delay	48.5	32.2	12.2	50.6	21.3	50.4	
Queue Delay	0.0	0.0	0.0	0.0	0.0	0.0	
Total Delay	48.5	32.2	12.2	50.6	21.3	50.4	
LOS	D	С	В	D	С	D	
Approach Delay		27.8			22.5	50.4	
Approach LOS		С			С	D	
Queue Length 50th (ft)	19	551	134	45	473	160	
Queue Length 95th (ft)	49	#800	261	89	#655	#247	
Internal Link Dist (ft)		1378			1287	306	
Turn Bay Length (ft)	400		400	300			
Base Capacity (vph)	264	1902	937	264	2054	675	
Starvation Cap Reductn	0	0	0	0	0	0	
Spillback Cap Reductn	0	0	0	0	0	0	
Storage Cap Reductn	0	0	0	0	0	0	
Reduced v/c Ratio	0.12	0.94	0.58	0.28	0.83	0.76	

Cycle Length: 105

Actuated Cycle Length: 96.1

Control Type: Actuated-Uncoordinated

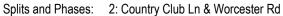
Maximum v/c Ratio: 0.94


Intersection Signal Delay: 28.3 Intersection Capacity Utilization 78.9% Intersection LOS: C
ICU Level of Service D

Analysis Period (min) 15

- * User Entered Value
- # 95th percentile volume exceeds capacity, queue may be longer.

Queue shown is maximum after two cycles.





Seth

	₾	>	۶	→	-	•	-	Ļ	\	\mathbf{x}	4	•
Lane Group	EBU	EBL2	EBL	EBT	EBR	WBT	SBL2	SBL	SEL	SET	SER	NWL
Lane Configurations			Ä	44	7	ተተተ	ň	ň		4		*
Traffic Volume (vph)	30	50	0	1790	90	1470	65	145	270	130	25	140
Future Volume (vph)	30	50	0	1790	90	1470	65	145	270	130	25	140
Satd. Flow (prot)	0	0	1678	3355	1501	4821	1678	1678	0	1698	0	1678
Flt Permitted		*0.950	*0.950				0.950	0.950				
Satd. Flow (perm)	0	0	1678	3355	1501	4821	1678	1678	0	1752	0	1766
Satd. Flow (RTOR)												
Lane Group Flow (vph)	0	0	83	1865	94	1531	68	151	0	442	0	146
Turn Type	Prot	Prot	Perm	NA	Perm	NA	Prot	Prot	Perm	NA		Perm
Protected Phases	13	13		2		6	13	13		8		
Permitted Phases			2		2				8			4
Total Split (s)	32.0	32.0	75.0	75.0	75.0	75.0	32.0	32.0	40.0	40.0		40.0
Total Lost Time (s)			5.0	5.0	5.0	5.0	5.0	5.0		5.0		7.0
Act Effct Green (s)			70.5	70.5	70.5	70.5	18.0	18.0		35.3		33.3
Actuated g/C Ratio			0.49	0.49	0.49	0.49	0.13	0.13		0.25		0.23
v/c Ratio			0.10	1.12	0.13	0.64	0.32	0.72		1.02		0.35
Control Delay			22.3	98.2	22.7	29.7	61.7	79.3		58.3		51.1
Queue Delay			0.1	0.0	0.0	0.0	0.0	0.0		0.7		0.0
Total Delay			22.4	98.2	22.7	29.7	61.7	79.3		59.0		51.1
LOS			С	F	С	С	E	E		Е		D
Approach Delay				91.7		29.7		73.8		59.0		
Approach LOS				F		С		E		Е		
Queue Length 50th (ft)			37	~988	43	352	56	131		58		109
Queue Length 95th (ft)			95	#1530	107	584	119	239		m#706		218
Internal Link Dist (ft)				646		691		163		96		
Turn Bay Length (ft)			400		400							300
Base Capacity (vph)			830	1660	743	2386	320	320		433		412
Starvation Cap Reductn			0	0	0	0	0	0		1		0
Spillback Cap Reductn			210	0	0	0	0	0		0		0
Storage Cap Reductn			0	0	0	0	0	0		0		0
Reduced v/c Ratio			0.13	1.12	0.13	0.64	0.21	0.47		1.02		0.35

Cycle Length: 170

Actuated Cycle Length: 142.5

Control Type: Actuated-Uncoordinated

Maximum v/c Ratio: 1.12

Intersection Signal Delay: 64.3 Intersection Capacity Utilization 112.6% Intersection LOS: E
ICU Level of Service H

Analysis Period (min) 15

- * User Entered Value
- Volume exceeds capacity, queue is theoretically infinite.

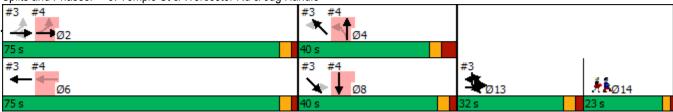
Queue shown is maximum after two cycles.

95th percentile volume exceeds capacity, queue may be longer.

Queue shown is maximum after two cycles.

m Volume for 95th percentile queue is metered by upstream signal.

Splits and Phases: 3: Temple St & Worcester Rd & Jug Handle





1	A IV A / T	NIME	~1.t
Lane Group	NWT	NWR2	Ø14
Lane Configurations	ĵ.		
Traffic Volume (vph)	140	100	
Future Volume (vph)	140	100	
Satd. Flow (prot)	1657	0	
Flt Permitted			
Satd. Flow (perm)	1657	0	
Satd. Flow (RTOR)			
Lane Group Flow (vph)	250	0	
Turn Type	NA		
Protected Phases	4		14
Permitted Phases			
Total Split (s)	40.0		23.0
Total Lost Time (s)	7.0		
Act Effct Green (s)	33.3		
Actuated g/C Ratio	0.23		
v/c Ratio	0.65		
Control Delay	60.1		
Queue Delay	0.6		
Total Delay	60.6		
LOS	Е		
Approach Delay	57.1		
Approach LOS	Е		
Queue Length 50th (ft)	201		
Queue Length 95th (ft)	#388		
Internal Link Dist (ft)	704		
Turn Bay Length (ft)			
Base Capacity (vph)	386		
Starvation Cap Reductn	0		
Spillback Cap Reductn	20		
Storage Cap Reductn	0		
Reduced v/c Ratio	0.68		
Intersection Summary			

Seth Synchro 11 Report
Page 4

	٠	→	\rightarrow	•	•	•	•	†	/	\	ļ	4
Lane Group	EBL	EBT	EBR	WBL	WBT	WBR	NBL	NBT	NBR	SBL	SBT	SBR
Lane Configurations		4			₽			र्स			ĵ∍	
Traffic Volume (vph)	10	0	55	0	20	90	20	175	0	0	360	5
Future Volume (vph)	10	0	55	0	20	90	20	175	0	0	360	5
Satd. Flow (prot)	0	1552	0	0	1572	0	0	1757	0	0	1762	0
Flt Permitted		0.965						*0.800				
Satd. Flow (perm)	0	1508	0	0	1572	0	0	1413	0	0	1762	0
Satd. Flow (RTOR)		77			94							
Lane Group Flow (vph)	0	67	0	0	115	0	0	203	0	0	380	0
Turn Type	Perm	NA			NA		Perm	NA			NA	
Protected Phases		2						4			8	
Permitted Phases	2				6		4					
Total Split (s)	75.0	75.0			75.0		40.0	40.0			40.0	
Total Lost Time (s)		5.0			5.0			7.0			5.0	
Act Effct Green (s)		70.5			70.5			33.3			35.3	
Actuated g/C Ratio		0.49			0.49			0.23			0.25	
v/c Ratio		0.09			0.14			0.62			0.87	
Control Delay		4.3			7.1			29.4			73.0	
Queue Delay		0.1			0.0			5.0			2.3	
Total Delay		4.4			7.1			34.4			75.3	
LOS		Α			Α			С			Ε	
Approach Delay		4.4			7.1			34.4			75.3	
Approach LOS		Α			Α			С			Е	
Queue Length 50th (ft)		0			9			58			325	
Queue Length 95th (ft)		26			56			#192			#664	
Internal Link Dist (ft)		1206			164			96			221	
Turn Bay Length (ft)		_										
Base Capacity (vph)		785			825			329			436	
Starvation Cap Reductn		0			0			74			0	
Spillback Cap Reductn		215			0			0			15	
Storage Cap Reductn		0			0			0			0	
Reduced v/c Ratio		0.12			0.14			0.80			0.90	

Cycle Length: 170

Actuated Cycle Length: 142.5

Control Type: Actuated-Uncoordinated

Maximum v/c Ratio: 1.12

Intersection Signal Delay: 48.0 Intersection Capacity Utilization 46.5% Intersection LOS: D

ICU Level of Service A

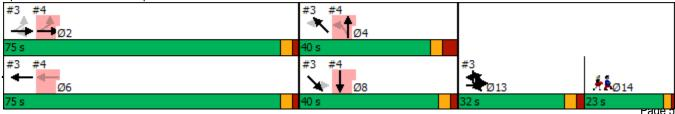
Analysis Period (min) 15

User Entered Value

95th percentile volume exceeds capacity, queue may be longer.

Queue shown is maximum after two cycles.

Splits and Phases: 4: Temple St & Old Worcester Rd



	•	-	•	•	•	•	•	†	/	>	ļ	4
Lane Group	EBL	EBT	EBR	WBL	WBT	WBR	NBL	NBT	NBR	SBL	SBT	SBR
Lane Configurations	J.	ર્ન	7					4î>			सींक	
Traffic Volume (vph)	329	23	284	0	0	0	28	842	3	201	525	187
Future Volume (vph)	329	23	284	0	0	0	28	842	3	201	525	187
Satd. Flow (prot)	1594	1607	1501	0	0	0	0	3349	0	0	3216	0
Flt Permitted	0.950	0.958						0.896			0.609	
Satd. Flow (perm)	1594	1607	1501	0	0	0	0	3006	0	0	1980	0
Satd. Flow (RTOR)												
Lane Group Flow (vph)	182	185	296	0	0	0	0	909	0	0	951	0
Turn Type	Split	NA	pt+ov				pm+pt	NA		Perm	NA	
Protected Phases	3	3	3 5				5	2			6 4	
Permitted Phases							2			6 4		
Total Split (s)	25.0	25.0					18.0	68.0				
Total Lost Time (s)	6.5	6.5						5.5				
Act Effct Green (s)	18.5	18.5	30.0					62.5			71.0	
Actuated g/C Ratio	0.15	0.15	0.24					0.50			0.57	
v/c Ratio	0.77	0.78	0.82					0.59			0.85	
Control Delay	73.6	74.0	43.8					23.6			12.9	
Queue Delay	1.0	1.1	0.0					0.1			0.0	
Total Delay	74.6	75.1	43.8					23.7			12.9	
LOS	Е	Е	D					С			В	
Approach Delay		61.0						23.7			12.9	
Approach LOS		Е						С			В	
Queue Length 50th (ft)	150	153	129					257			77	
Queue Length 95th (ft)	#270	#275	#253					319			78	
Internal Link Dist (ft)		457			497			605			150	
Turn Bay Length (ft)	300		250									
Base Capacity (vph)	235	237	360					1537			1124	
Starvation Cap Reductn	0	0	0					0			0	
Spillback Cap Reductn	6	6	0					45			0	
Storage Cap Reductn	0	0	0					0			0	
Reduced v/c Ratio	0.79	0.80	0.82					0.61			0.85	

Cycle Length: 150

Actuated Cycle Length: 125

Control Type: Actuated-Uncoordinated

Maximum v/c Ratio: 0.92

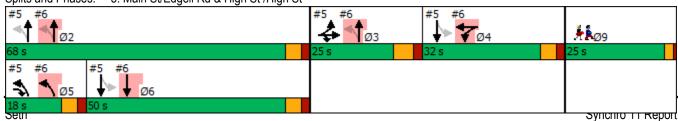
Intersection Signal Delay: 29.4 Intersection LOS: C
Intersection Capacity Utilization 74.8% ICU Level of Service D

Analysis Period (min) 15

95th percentile volume exceeds capacity, queue may be longer.

Queue shown is maximum after two cycles.

Splits and Phases: 5: Main St/Edgell Rd & High St /High St



	۶	→	\rightarrow	•	•	•	•	†	/	>	ļ	4
Lane Group	EBL	EBT	EBR	WBL	WBT	WBR	NBL	NBT	NBR	SBL	SBT	SBR
Lane Configurations				14.54	f)		ħ	†			∱ β	
Traffic Volume (vph)	0	0	0	370	78	75	396	782	0	0	651	41
Future Volume (vph)	0	0	0	370	78	75	396	782	0	0	651	41
Satd. Flow (prot)	0	0	0	3255	1635	0	1678	1766	0	0	3325	0
Flt Permitted				0.950			0.268					
Satd. Flow (perm)	0	0	0	3255	1635	0	473	1766	0	0	3325	0
Satd. Flow (RTOR)												
Lane Group Flow (vph)	0	0	0	385	159	0	413	815	0	0	721	0
Turn Type				Split	NA		pm+pt	NA			NA	
Protected Phases				4	4		5	23			6	
Permitted Phases							23					
Total Split (s)				32.0	32.0		18.0				50.0	
Total Lost Time (s)				5.5	5.5		5.5				5.5	
Act Effct Green (s)				26.5	26.5		87.5	87.5			44.5	
Actuated g/C Ratio				0.21	0.21		0.70	0.70			0.36	
v/c Ratio				0.56	0.46		0.92	0.66			0.61	
Control Delay				47.6	48.0		38.8	5.5			35.8	
Queue Delay				0.0	0.0		5.8	0.3			0.1	
Total Delay				47.6	48.0		44.6	5.7			35.9	
LOS				D	D		D	Α			D	
Approach Delay					47.7			18.8			35.9	
Approach LOS					D			В			D	
Queue Length 50th (ft)				144	113		65	25			250	
Queue Length 95th (ft)				196	183		m#140	60			316	
Internal Link Dist (ft)		271			808			150			421	
Turn Bay Length (ft)				500								
Base Capacity (vph)				690	346		451	1236			1183	
Starvation Cap Reductn				0	0		21	82			0	
Spillback Cap Reductn				0	0		0	0			40	
Storage Cap Reductn				0	0		0	0			0	
Reduced v/c Ratio				0.56	0.46		0.96	0.71			0.63	

Cycle Length: 150

Actuated Cycle Length: 125

Control Type: Actuated-Uncoordinated

Maximum v/c Ratio: 0.92

Intersection Signal Delay: 30.1 Intersection LOS: C
Intersection Capacity Utilization 65.5% ICU Level of Service C

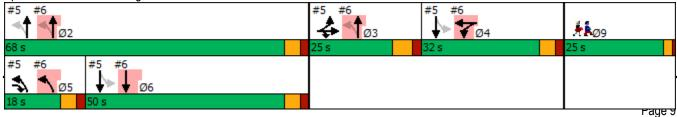
Analysis Period (min) 15

95th percentile volume exceeds capacity, queue may be longer.

Queue shown is maximum after two cycles.

m Volume for 95th percentile queue is metered by upstream signal.

Splits and Phases: 6: Edgell Rd & Pleasant St



	-	•	•	•							
Lane Group	EBT	EBR	WBL	WBT	NBL	NBR	Ø3	Ø4	Ø5	Ø11	
Lane Configurations	ተተኈ			ተተተ		77					
Traffic Volume (vph)	1960	10	0	1522	0	550					
Future Volume (vph)	1960	10	0	1522	0	550					
Satd. Flow (prot)	4816	0	0	4821	0	2642					
Flt Permitted											
Satd. Flow (perm)	4816	0	0	4821	0	2642					
Satd. Flow (RTOR)	1					887					
Lane Group Flow (vph)	2052	0	0	1585	0	573					
Turn Type	NA			NA		Prot					
Protected Phases	2			6		9	3	4	5	11	
Permitted Phases											
Total Split (s)	70.0			55.0		24.0	26.0	15.0	15.0	25.0	
Total Lost Time (s)	6.0			6.0		6.0					
Act Effct Green (s)	64.7			53.3		18.2					
Actuated g/C Ratio	0.51			0.42		0.14					
v/c Ratio	0.84			0.78		0.50					
Control Delay	31.8			16.1		1.6					
Queue Delay	0.1			1.2		0.2					
Total Delay	31.9			17.3		1.8					
LOS	С			В		Α					
Approach Delay	31.9			17.3	1.8						
Approach LOS	С			В	Α						
Queue Length 50th (ft)	454			81		0					
Queue Length 95th (ft)	#916			#709	440	0					
Internal Link Dist (ft)	422			244	416						
Turn Bay Length (ft)	0.450			0004		4400					
Base Capacity (vph)	2450			2021		1138					
Starvation Cap Reductn	0			222		0					
Spillback Cap Reductn	24			0		111					
Storage Cap Reductn	0			0		0					
Reduced v/c Ratio	0.85			0.88		0.56					

Cycle Length: 160

Actuated Cycle Length: 127.2

Control Type: Actuated-Uncoordinated

Maximum v/c Ratio: 0.86

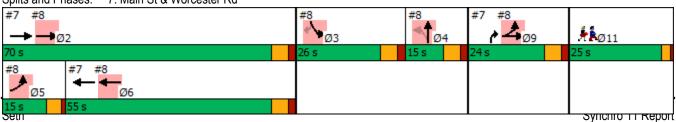
Intersection Signal Delay: 22.3 Intersection LOS: C
Intersection Capacity Utilization 67.3% ICU Level of Service C

Analysis Period (min) 15

95th percentile volume exceeds capacity, queue may be longer.

Queue shown is maximum after two cycles.

Splits and Phases: 7: Main St & Worcester Rd



	•	→	\rightarrow	•	•	•	4	†	/	>	ļ	4
Lane Group	EBL	EBT	EBR	WBL	WBT	WBR	NBL	NBT	NBR	SBL	SBT	SBR
Lane Configurations	Ť	ተተተ			ተተ _ጉ			4		77		7
Traffic Volume (vph)	200	2310	0	0	1560	90	0	1	0	375	0	200
Future Volume (vph)	200	2310	0	0	1560	90	0	1	0	375	0	200
Satd. Flow (prot)	1678	4821	0	0	4783	0	0	1766	0	3255	0	1678
Flt Permitted	0.950									0.950		
Satd. Flow (perm)	1678	4821	0	0	4783	0	0	1766	0	3255	0	1678
Satd. Flow (RTOR)												
Lane Group Flow (vph)	208	2406	0	0	1719	0	0	1	0	391	0	208
Turn Type	Prot	NA			NA			NA		Prot		Perm
Protected Phases	59	29			6			4		3		
Permitted Phases							4					3
Total Split (s)					55.0		15.0	15.0		26.0		26.0
Total Lost Time (s)					6.0			6.0		6.0		6.0
Act Effct Green (s)	30.4	88.0			53.3			5.7		20.2		20.2
Actuated g/C Ratio	0.24	0.69			0.42			0.04		0.16		0.16
v/c Ratio	0.52	0.72			0.86			0.01		0.76		0.78
Control Delay	68.9	7.3			39.5			65.0		62.1		72.7
Queue Delay	1.0	0.1			0.6			0.0		0.0		0.0
Total Delay	69.9	7.4			40.1			65.0		62.1		72.7
LOS	Е	Α			D			Е		Е		Е
Approach Delay		12.4			40.1			65.0			65.8	
Approach LOS		В			D			Е			Е	
Queue Length 50th (ft)	167	79			413			1		149		155
Queue Length 95th (ft)	m250	246			#844			8		#308		#386
Internal Link Dist (ft)		244			273			196			695	
Turn Bay Length (ft)												200
Base Capacity (vph)	450	3334			2005			126		517		266
Starvation Cap Reductn	92	202			0			0		0		0
Spillback Cap Reductn	0	0			77			0		0		0
Storage Cap Reductn	0	0			0			0		0		0
Reduced v/c Ratio	0.58	0.77			0.89			0.01		0.76		0.78

Cycle Length: 160

Actuated Cycle Length: 127.2

Control Type: Actuated-Uncoordinated

Maximum v/c Ratio: 0.86

Intersection Signal Delay: 28.6
Intersection Capacity Utilization 72.7%

Intersection LOS: C
ICU Level of Service C

Analysis Period (min) 15

95th percentile volume exceeds capacity, queue may be longer.

Queue shown is maximum after two cycles.

m Volume for 95th percentile queue is metered by upstream signal.

Splits and Phases: 8: Worcester Rd & Prospect St



	•	→	\rightarrow	•	←	•	•	†	/	>	ļ	4
Lane Group	EBL	EBT	EBR	WBL	WBT	WBR	NBL	NBT	NBR	SBL	SBT	SBR
Lane Configurations	77	↑ ↑₽		77	↑ ↑		ň	4		77		7
Traffic Volume (vph)	400	2050	10	30	1310	110	60	0	70	110	0	100
Future Volume (vph)	400	2050	10	30	1310	110	60	0	70	110	0	100
Satd. Flow (prot)	3255	4816	0	3255	4763	0	1594	1439	0	3255	0	1501
Flt Permitted	0.950			0.950			0.950	0.996		0.833		
Satd. Flow (perm)	3255	4816	0	3255	4763	0	1594	1439	0	2854	0	1501
Satd. Flow (RTOR)												
Lane Group Flow (vph)	417	2145	0	31	1480	0	57	79	0	115	0	104
Turn Type	Prot	NA		Prot	NA		Perm	NA		Perm		pm+ov
Protected Phases	5	2		1	6			8				5
Permitted Phases							8			4		4
Total Split (s)	18.0	34.0		14.0	30.0		12.0	12.0		12.0		18.0
Total Lost Time (s)	7.5	6.0		7.5	6.0		6.0	6.0		6.0		7.5
Act Effct Green (s)	11.4	40.0		6.2	25.5		6.0	6.0		6.0		21.0
Actuated g/C Ratio	0.19	0.67		0.10	0.42		0.10	0.10		0.10		0.35
v/c Ratio	0.68	0.67		0.09	0.73		0.36	0.55		0.40		0.20
Control Delay	30.1	12.1		25.0	17.5		32.0	42.8		29.9		13.9
Queue Delay	0.0	0.0		0.0	0.0		0.0	0.0		0.0		0.0
Total Delay	30.1	12.1		25.0	17.5		32.0	42.8		29.9		13.9
LOS	С	В		С	В		С	D		С		В
Approach Delay		15.0			17.7			38.3			22.3	
Approach LOS		В			В			D			С	
Queue Length 50th (ft)	74	118		5	164		21	29		20		24
Queue Length 95th (ft)	#129	#381		15	215		52	#83		42		54
Internal Link Dist (ft)		865			3810			474			672	
Turn Bay Length (ft)	500			300			250			300		
Base Capacity (vph)	616	3212		352	2027		159	143		285		524
Starvation Cap Reductn	0	0		0	0		0	0		0		0
Spillback Cap Reductn	0	0		0	0		0	0		0		0
Storage Cap Reductn	0	0		0	0		0	0		0		0
Reduced v/c Ratio	0.68	0.67		0.09	0.73		0.36	0.55		0.40		0.20

Cycle Length: 60

Actuated Cycle Length: 60

Offset: 12 (20%), Referenced to phase 2:EBT and 6:WBT, Start of Green

Control Type: Actuated-Coordinated

Maximum v/c Ratio: 0.73

Intersection Signal Delay: 17.0

Intersection LOS: B
ICU Level of Service C


Intersection Capacity Utilization 71.6%

Analysis Period (min) 15

95th percentile volume exceeds capacity, queue may be longer.

Queue shown is maximum after two cycles.





Seth

	٠	→	\rightarrow	•	←	•	•	†	~	>	ļ	4
Lane Group	EBL	EBT	EBR	WBL	WBT	WBR	NBL	NBT	NBR	SBL	SBT	SBR
Lane Configurations	۲	ተተ _ጉ		, j	ተተኈ		ň	+	7	¥	+	7
Traffic Volume (vph)	150	1920	130	115	1390	220	180	281	130	275	210	120
Future Volume (vph)	150	1920	130	115	1390	220	180	281	130	275	210	120
Satd. Flow (prot)	1678	4778	0	1678	4725	0	1678	1766	1501	1678	1766	1501
Flt Permitted	0.950			0.950			0.950			0.950		
Satd. Flow (perm)	1678	4778	0	1678	4725	0	1678	1766	1501	1678	1766	1501
Satd. Flow (RTOR)												
Lane Group Flow (vph)	156	2135	0	120	1677	0	188	293	135	286	219	125
Turn Type	Prot	NA		Prot	NA		Prot	NA	Perm	Prot	NA	Perm
Protected Phases	5	2		1	6		3	8		7	4	
Permitted Phases									8			4
Total Split (s)	17.0	35.0		17.0	35.0		18.0	20.0	20.0	18.0	20.0	20.0
Total Lost Time (s)	6.0	6.0		6.0	6.0		6.0	6.0	6.0	6.0	6.0	6.0
Act Effct Green (s)	10.6	30.0		10.0	29.4		11.8	14.0	14.0	12.0	14.2	14.2
Actuated g/C Ratio	0.12	0.33		0.11	0.33		0.13	0.16	0.16	0.13	0.16	0.16
v/c Ratio	0.79	1.34		0.65	1.09		0.86	1.07	0.58	1.28	0.79	0.53
Control Delay	66.6	185.8		54.5	81.3		72.8	112.6	46.2	191.5	58.0	44.0
Queue Delay	0.0	0.0		0.0	0.0		0.0	0.0	0.0	0.0	0.0	0.0
Total Delay	66.6	185.8		54.5	81.3		72.8	112.6	46.2	191.5	58.0	44.0
LOS	E	F		D	F		Е	F	D	F	Е	D
Approach Delay		177.7			79.5			85.9			115.8	
Approach LOS		F			Е			F			F	
Queue Length 50th (ft)	87	~597		65	~400		106	~186	72	~208	122	66
Queue Length 95th (ft)	#185	#693		#130	#495		#222	#343	132	#364	#237	123
Internal Link Dist (ft)		351			574			601			628	
Turn Bay Length (ft)	400			400			300		300	300		300
Base Capacity (vph)	205	1592		205	1542		223	274	233	223	278	236
Starvation Cap Reductn	0	0		0	0		0	0	0	0	0	0
Spillback Cap Reductn	0	0		0	0		0	0	0	0	0	0
Storage Cap Reductn	0	0		0	0		0	0	0	0	0	0
Reduced v/c Ratio	0.76	1.34		0.59	1.09		0.84	1.07	0.58	1.28	0.79	0.53

Cycle Length: 90

Actuated Cycle Length: 90

Offset: 0 (0%), Referenced to phase 2:EBT and 6:WBT, Start of Green

Control Type: Actuated-Coordinated

Maximum v/c Ratio: 1.34

Intersection Signal Delay: 126.7

Intersection LOS: F
ICU Level of Service F

Intersection Capacity Utilization 96.4%

Analysis Period (min) 15

Volume exceeds capacity, queue is theoretically infinite.

Queue shown is maximum after two cycles.

95th percentile volume exceeds capacity, queue may be longer.

Queue shown is maximum after two cycles.

Splits and Phases: 13: Oak Street & Worcester Rd



Part 2: PM Existing Conditions

	•	→	•	•	•	•	•	†	/	>	ļ	4
Lane Group	EBL	EBT	EBR	WBL	WBT	WBR	NBL	NBT	NBR	SBL	SBT	SBR
Lane Configurations	14.14	ተተ _ጉ			ተተተ	7	7		7	ř	ર્ન	7
Traffic Volume (vph)	105	3140	10	0	2190	150	20	0	10	700	10	390
Future Volume (vph)	105	3140	10	0	2190	150	20	0	10	700	10	390
Satd. Flow (prot)	3255	4821	0	0	4821	1501	1678	0	1501	1594	1601	1501
Flt Permitted	0.950						0.167			0.950	0.954	
Satd. Flow (perm)	3255	4821	0	0	4821	1501	295	0	1501	1594	1601	1501
Satd. Flow (RTOR)												
Lane Group Flow (vph)	109	3281	0	0	2281	156	21	0	10	372	367	406
Turn Type	Prot	NA			NA	Perm	Perm		Perm	Perm	NA	Perm
Protected Phases	1	6			2						8	
Permitted Phases						2	4		2	8		8
Total Split (s)	35.0	101.0			66.0	66.0	30.0		66.0	30.0	30.0	30.0
Total Lost Time (s)	5.0	6.0			6.0	6.0	6.0		6.0	5.0	5.0	5.0
Act Effct Green (s)	9.8	95.0			80.2	80.2	24.0		80.2	25.0	25.0	25.0
Actuated g/C Ratio	0.07	0.73			0.61	0.61	0.18		0.61	0.19	0.19	0.19
v/c Ratio	0.45	0.94			0.77	0.17	0.39		0.01	1.22	1.20	1.42
Control Delay	63.6	22.4			21.3	11.9	70.1		10.7	170.7	163.4	246.9
Queue Delay	0.0	0.0			0.0	0.0	0.0		0.0	0.0	0.0	0.0
Total Delay	63.6	22.4			21.3	11.9	70.1		10.7	170.7	163.4	246.9
LOS	Е	С			С	В	Е		В	F	F	F
Approach Delay		23.7			20.7			50.9			195.4	
Approach LOS		С			С			D			F	
Queue Length 50th (ft)	46	784			493	54	16		3	~408	~397	~464
Queue Length 95th (ft)	76	880			589	93	#49		11	#616	#606	#668
Internal Link Dist (ft)		1018			585			187			263	
Turn Bay Length (ft)	400											
Base Capacity (vph)	745	3496			2953	919	54		919	304	305	286
Starvation Cap Reductn	0	0			0	0	0		0	0	0	0
Spillback Cap Reductn	0	0			0	0	0		0	0	0	0
Storage Cap Reductn	0	0			0	0	0		0	0	0	0
Reduced v/c Ratio	0.15	0.94			0.77	0.17	0.39		0.01	1.22	1.20	1.42

Cycle Length: 131

Actuated Cycle Length: 131

Control Type: Actuated-Uncoordinated

Maximum v/c Ratio: 1.42

Intersection Signal Delay: 50.8
Intersection Capacity Utilization 98.9%

Intersection LOS: D
ICU Level of Service F

Analysis Period (min) 15


Volume exceeds capacity, queue is theoretically infinite.

Queue shown is maximum after two cycles.

95th percentile volume exceeds capacity, queue may be longer.

Queue shown is maximum after two cycles.

Splits and Phases: 1: Driveway/California Ave & Worcester Rd



	≛	→	\rightarrow	•	←	1	~	
Lane Group	EBU	EBT	EBR	WBL	WBT	NBL	NBR	
Lane Configurations	đ	^	7	¥	^	ሻሻ		
Traffic Volume (vph)	50	1740	430	200	1750	380	100	
Future Volume (vph)	50	1740	430	200	1750	380	100	
Satd. Flow (prot)	1678	3355	1501	1678	3355	3194	0	
Flt Permitted	0.950			0.950		0.962		
Satd. Flow (perm)	1678	3355	1501	1678	3355	3194	0	
Satd. Flow (RTOR)			*200					
Lane Group Flow (vph)	52	1813	448	208	1823	500	0	
Turn Type	Prot	NA	pt+ov	Prot	NA	Prot		
Protected Phases	5	2	27	1	6	7		
Permitted Phases								
Total Split (s)	20.0	60.0		20.0	60.0	25.0		
Total Lost Time (s)	5.0	6.0		5.0	6.0	5.0		
Act Effct Green (s)	8.6	54.0	78.2	14.6	62.2	19.2		
Actuated g/C Ratio	0.08	0.52	0.75	0.14	0.60	0.18		
v/c Ratio	0.37	1.04	0.38	0.89	0.91	0.85		
Control Delay	52.4	58.2	3.2	80.1	28.1	55.6		
Queue Delay	0.0	0.0	0.0	0.0	0.0	0.0		
Total Delay	52.4	58.2	3.2	80.1	28.1	55.6		
LOS	D	Е	Α	F	С	Е		
Approach Delay		47.4			33.4	55.6		
Approach LOS		D			С	Е		
Queue Length 50th (ft)	34	~702	41	139	564	167		
Queue Length 95th (ft)	71	#841	75	#270	#811	#245		
Internal Link Dist (ft)		1378			1287	306		
Turn Bay Length (ft)	400		400	300				
Base Capacity (vph)	242	1746	1190	242	2010	615		
Starvation Cap Reductn	0	0	0	0	0	0		
Spillback Cap Reductn	0	0	0	0	0	0		
Storage Cap Reductn	0	0	0	0	0	0		
Reduced v/c Ratio	0.21	1.04	0.38	0.86	0.91	0.81		

Cycle Length: 105

Actuated Cycle Length: 103.8

Control Type: Actuated-Uncoordinated

Maximum v/c Ratio: 1.04

Intersection Signal Delay: 42.4

Intersection Capacity Utilization 86.5%

Intersection LOS: D

ICU Level of Service E

Analysis Period (min) 15

- * User Entered Value
- Volume exceeds capacity, queue is theoretically infinite.

Queue shown is maximum after two cycles.

95th percentile volume exceeds capacity, queue may be longer.

Queue shown is maximum after two cycles.

Splits and Phases: 2: Country Club Ln & Worcester Rd



	₾	>	۶	→	-	←	-	Ų,	\	\mathbf{x}	4	•
Lane Group	EBU	EBL2	EBL	EBT	EBR	WBT	SBL2	SBL	SEL	SET	SER	NWL
Lane Configurations			Ä	^	7	ተተተ	ሻ	ሻ		4		ሻ
Traffic Volume (vph)	35	60	0	1570	110	2035	130	220	180	135	35	160
Future Volume (vph)	35	60	0	1570	110	2035	130	220	180	135	35	160
Satd. Flow (prot)	0	0	1678	3355	1501	4821	1678	1678	0	1699	0	1678
Flt Permitted		*0.950	*0.950				0.950	0.950				
Satd. Flow (perm)	0	0	1678	3355	1501	4821	1678	1678	0	1743	0	1766
Satd. Flow (RTOR)												
Lane Group Flow (vph)	0	0	99	1635	115	2120	135	229	0	365	0	167
Turn Type	Prot	Prot	Perm	NA	Perm	NA	Prot	Prot	Perm	NA		Perm
Protected Phases	13	13		2		6	13	13		8		
Permitted Phases			2		2				8			4
Total Split (s)	25.0	25.0	85.0	85.0	85.0	85.0	25.0	25.0	35.0	35.0		35.0
Total Lost Time (s)			5.0	5.0	5.0	5.0	5.0	5.0		7.0		7.0
Act Effct Green (s)			80.2	80.2	80.2	80.2	20.1	20.1		28.1		28.1
Actuated g/C Ratio			0.54	0.54	0.54	0.54	0.13	0.13		0.19		0.19
v/c Ratio			0.11	0.91	0.14	0.82	0.60	1.02		1.11		0.50
Control Delay			18.5	39.7	19.0	32.4	73.9	126.3		95.7		61.4
Queue Delay			0.0	0.0	0.0	0.0	0.0	0.0		0.2		0.0
Total Delay			18.5	39.7	19.0	32.4	73.9	126.3		95.9		61.4
LOS			В	D	В	С	Е	F		F		Е
Approach Delay				37.2		32.4		106.8		95.9		
Approach LOS				D		С		F		F		
Queue Length 50th (ft)			43	687	51	568	121	219		~351		142
Queue Length 95th (ft)			96	#1103	110	831	222	#468		m#528		252
Internal Link Dist (ft)				646		691		163		96		
Turn Bay Length (ft)			400		400							300
Base Capacity (vph)			903	1806	808	2595	225	225		328		333
Starvation Cap Reductn			0	0	0	0	0	0		6		0
Spillback Cap Reductn			136	0	0	0	0	0		0		0
Storage Cap Reductn			0	0	0	0	0	0		0		0
Reduced v/c Ratio			0.13	0.91	0.14	0.82	0.60	1.02		1.13		0.50

Cycle Length: 165

Actuated Cycle Length: 149

Control Type: Actuated-Uncoordinated

Maximum v/c Ratio: 1.11

Intersection Signal Delay: 47.6
Intersection Capacity Utilization 113.9%

Intersection LOS: D
ICU Level of Service H

Analysis Period (min) 15

- * User Entered Value
- Volume exceeds capacity, queue is theoretically infinite.

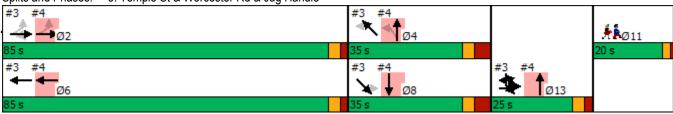
Queue shown is maximum after two cycles.

95th percentile volume exceeds capacity, queue may be longer.

Queue shown is maximum after two cycles.

m Volume for 95th percentile queue is metered by upstream signal.

Splits and Phases: 3: Temple St & Worcester Rd & Jug Handle





Lane Group	NWT	NWR2	Ø11
		NVVNZ	וש
Lane Configurations	190	70	
Traffic Volume (vph)	180	70	
Future Volume (vph)	180	70	
Satd. Flow (prot)	1692	0	
Flt Permitted			
Satd. Flow (perm)	1692	0	
Satd. Flow (RTOR)			
Lane Group Flow (vph)	261	0	
Turn Type	NA		
Protected Phases	4		11
Permitted Phases			
Total Split (s)	35.0		20.0
Total Lost Time (s)	7.0		
Act Effct Green (s)	28.1		
Actuated g/C Ratio	0.19		
v/c Ratio	0.82		
Control Delay	79.1		
Queue Delay	6.2		
Total Delay	85.3		
LOS	F		
Approach Delay	75.9		
Approach LOS	E		
Queue Length 50th (ft)	238		
Queue Length 95th (ft)	#455		
Internal Link Dist (ft)	704		
Turn Bay Length (ft)	704		
Base Capacity (vph)	318		
Starvation Cap Reductn	0		
	29		
Spillback Cap Reductn	0		
Storage Cap Reductn Reduced v/c Ratio			
Reduced V/C Ratio	0.90		
Intersection Summary			

Seth Synchro 11 Report
Page 4

	۶	→	\rightarrow	•	←	•	1	†	/	-	ţ	4
Lane Group	EBL	EBT	EBR	WBL	WBT	WBR	NBL	NBT	NBR	SBL	SBT	SBR
Lane Configurations		4			ĵ∍			र्स			ĵ∍	
Traffic Volume (vph)	10	0	60	0	25	85	15	225	0	0	290	10
Future Volume (vph)	10	0	60	0	25	85	15	225	0	0	290	10
Satd. Flow (prot)	0	1548	0	0	1582	0	0	1761	0	0	1759	0
Flt Permitted		0.967						*0.800				
Satd. Flow (perm)	0	1508	0	0	1582	0	0	1413	0	0	1759	0
Satd. Flow (RTOR)		79			89						1	
Lane Group Flow (vph)	0	73	0	0	115	0	0	250	0	0	312	0
Turn Type	Perm	NA			NA		custom	NA			NA	
Protected Phases		2			6			4 13			8	
Permitted Phases	2						4					
Total Split (s)	85.0	85.0			85.0		35.0				35.0	
Total Lost Time (s)		8.0			5.0						7.0	
Act Effct Green (s)		77.2			80.2			53.1			28.1	
Actuated g/C Ratio		0.52			0.54			0.36			0.19	
v/c Ratio		0.09			0.13			0.50			0.94	
Control Delay		3.9			6.1			20.3			95.3	
Queue Delay		0.1			0.0			13.1			15.4	
Total Delay		4.0			6.1			33.3			110.6	
LOS		А			Α			С			F	
Approach Delay		4.0			6.1			33.3			110.6	
Approach LOS		Α			Α			С			F	
Queue Length 50th (ft)		0			11			64			291	
Queue Length 95th (ft)		27			51			m90			#569	
Internal Link Dist (ft)		1206			164			96			221	
Turn Bay Length (ft)												
Base Capacity (vph)		819			892			503			332	
Starvation Cap Reductn		0			0			227			0	
Spillback Cap Reductn		241			0			0			24	
Storage Cap Reductn		0			0			0			0	
Reduced v/c Ratio		0.13			0.13			0.91			1.01	

Cycle Length: 165

Actuated Cycle Length: 149

Control Type: Actuated-Uncoordinated

Maximum v/c Ratio: 1.11

Intersection Signal Delay: 58.5 Intersection Capacity Utilization 47.6% ICU Level of Service A

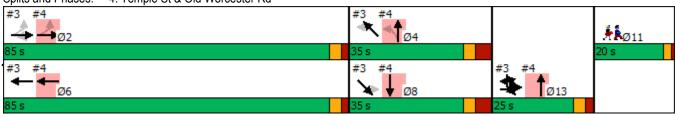
Analysis Period (min) 15

- * User Entered Value
- # 95th percentile volume exceeds capacity, queue may be longer.

Queue shown is maximum after two cycles.

m Volume for 95th percentile queue is metered by upstream signal.

Splits and Phases: 4: Temple St & Old Worcester Rd



	۶	→	•	•	←	•	1	†	/	-	↓	4
Lane Group	EBL	EBT	EBR	WBL	WBT	WBR	NBL	NBT	NBR	SBL	SBT	SBR
Lane Configurations	ሻ	4	7					र्सी			414	
Traffic Volume (vph)	360	31	251	0	0	0	29	913	34	135	621	351
Future Volume (vph)	360	31	251	0	0	0	29	913	34	135	621	351
Satd. Flow (prot)	1594	1611	1501	0	0	0	0	3335	0	0	3175	0
Flt Permitted	0.950	0.960						0.750			0.600	
Satd. Flow (perm)	1594	1611	1501	0	0	0	0	2504	0	0	1917	0
Satd. Flow (RTOR)												
Lane Group Flow (vph)	202	205	261	0	0	0	0	1016	0	0	1154	0
Turn Type	Split	NA	pt+ov				pm+pt	NA		Perm	NA	
Protected Phases	3	3	3 5				5	2			6 4	
Permitted Phases							2			6 4		
Total Split (s)	27.0	27.0					12.0	63.0				
Total Lost Time (s)	7.0	7.0						6.5				
Act Effct Green (s)	20.2	20.2	25.3					57.1			70.7	
Actuated g/C Ratio	0.15	0.15	0.19					0.43			0.53	
v/c Ratio	0.84	0.84	0.92					0.92			1.13	
Control Delay	84.1	84.2	77.4					49.7			85.9	
Queue Delay	41.7	43.0	0.0					28.9			0.0	
Total Delay	125.7	127.2	77.4					78.6			85.9	
LOS	F	F	Е					E			F	
Approach Delay		107.3						78.6			85.9	
Approach LOS		F						Е			F	
Queue Length 50th (ft)	162	165	144					317			~397	
Queue Length 95th (ft)	#382	#385	#399					#703			m#647	
Internal Link Dist (ft)		457			497			605			150	
Turn Bay Length (ft)	300		250									
Base Capacity (vph)	241	244	284					1107			1017	
Starvation Cap Reductn	0	0	0					0			0	
Spillback Cap Reductn	50	51	0					146			0	
Storage Cap Reductn	0	0	0					0			0	
Reduced v/c Ratio	1.06	1.06	0.92					1.06			1.13	

Cycle Length: 150

Actuated Cycle Length: 133.2

Control Type: Actuated-Uncoordinated

Maximum v/c Ratio: 1.13

Intersection Signal Delay: 88.3

Intersection Capacity Utilization 86.9%

Intersection LOS: F

ICU Level of Service E

Analysis Period (min) 15

Volume exceeds capacity, queue is theoretically infinite.

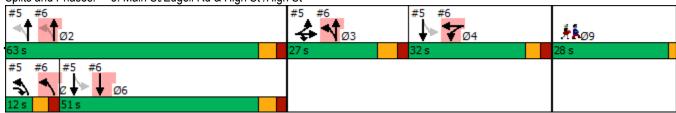
Queue shown is maximum after two cycles.

95th percentile volume exceeds capacity, queue may be longer.

Queue shown is maximum after two cycles.

m Volume for 95th percentile queue is metered by upstream signal.

Splits and Phases: 5: Main St/Edgell Rd & High St /High St



	•	→	•	•	←	•	•	†	<i>></i>	>	ļ	4
Lane Group	EBL	EBT	EBR	WBL	WBT	WBR	NBL	NBT	NBR	SBL	SBT	SBR
Lane Configurations				ሻሻ	f)		7	†			∱ β	
Traffic Volume (vph)	0	0	0	600	153	101	505	797	0	0	660	55
Future Volume (vph)	0	0	0	600	153	101	505	797	0	0	660	55
Satd. Flow (prot)	0	0	0	3255	1660	0	1678	1766	0	0	3319	0
Flt Permitted				0.950			0.193					
Satd. Flow (perm)	0	0	0	3255	1660	0	341	1766	0	0	3319	0
Satd. Flow (RTOR)												
Lane Group Flow (vph)	0	0	0	625	264	0	526	830	0	0	745	0
Turn Type				Split	NA		custom	NA			NA	
Protected Phases				4	4		5 3	23			6	
Permitted Phases							2					
Total Split (s)				32.0	32.0						51.0	
Total Lost Time (s)				6.0	6.0						6.5	
Act Effct Green (s)				26.3	26.3		78.8	84.4			45.0	
Actuated g/C Ratio				0.20	0.20		0.59	0.63			0.34	
v/c Ratio				0.98	0.81		1.11	0.74			0.67	
Control Delay				82.9	71.9		88.6	7.2			43.0	
Queue Delay				19.3	0.0		0.7	4.2			16.8	
Total Delay				102.2	71.9		89.3	11.4			59.8	
LOS				F	Е		F	В			E	
Approach Delay					93.2			41.6			59.8	
Approach LOS					F			D			E	
Queue Length 50th (ft)				249	196		~323	14			251	
Queue Length 95th (ft)				#481	#430		m#559	m88			428	
Internal Link Dist (ft)		271			808			150			421	
Turn Bay Length (ft)				500								
Base Capacity (vph)				641	327		475	1118			1120	
Starvation Cap Reductn				0	0		34	211			0	
Spillback Cap Reductn				44	0		0	0			374	
Storage Cap Reductn				0	0		0	0			0	
Reduced v/c Ratio				1.05	0.81		1.19	0.92			1.00	

Cycle Length: 150

Actuated Cycle Length: 133.2

Control Type: Actuated-Uncoordinated

Maximum v/c Ratio: 1.13

Intersection Signal Delay: 61.5
Intersection Capacity Utilization 80.5%

Intersection LOS: E ICU Level of Service D

Analysis Period (min) 15

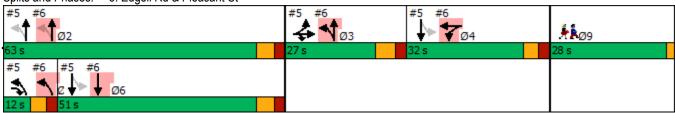
Volume exceeds capacity, queue is theoretically infinite.
 Queue shown is maximum after two cycles.

95th percentile volume exceeds capacity, queue may be longer.

Queue shown is maximum after two cycles.

m Volume for 95th percentile queue is metered by upstream signal.

Splits and Phases: 6: Edgell Rd & Pleasant St



	-	•	•	•	1	/					
Lane Group	EBT	EBR	WBL	WBT	NBL	NBR	Ø3	Ø4	Ø5	Ø10	
Lane Configurations	ተ ተኈ			ተተተ		77					
Traffic Volume (vph)	1750	35	0	2385	0	380					
Future Volume (vph)	1750	35	0	2385	0	380					
Satd. Flow (prot)	4807	0	0	4821	0	2642					
Flt Permitted											
Satd. Flow (perm)	4807	0	0	4821	0	2642					
Satd. Flow (RTOR)	2					986					
Lane Group Flow (vph)	1859	0	0	2484	0	396					
Turn Type	NA			NA		Prot					
Protected Phases	2			6		9	3	4	5	10	
Permitted Phases											
Total Split (s)	70.0			55.0		24.0	26.0	15.0	15.0	35.0	
Total Lost Time (s)	7.0			7.0		6.0					
Act Effct Green (s)	64.1			48.8		18.3					
Actuated g/C Ratio	0.50			0.38		0.14					
v/c Ratio	0.78			1.36		0.32					
Control Delay	31.3			187.7		0.7					
Queue Delay	0.6			0.2		0.1					
Total Delay	32.0			187.8		8.0					
LOS	С			F		Α					
Approach Delay	32.0			187.8	0.8						
Approach LOS	С			F	Α						
Queue Length 50th (ft)	393			~875		0					
Queue Length 95th (ft)	#873			m#928		0					
Internal Link Dist (ft)	422			244	416						
Turn Bay Length (ft)											
Base Capacity (vph)	2384			1821		1220					
Starvation Cap Reductn	0			108		0					
Spillback Cap Reductn	206			0		185					
Storage Cap Reductn	0			0		0					
Reduced v/c Ratio	0.85			1.45		0.38					

Cycle Length: 170

Actuated Cycle Length: 129.2

Control Type: Actuated-Uncoordinated

Maximum v/c Ratio: 1.38

Intersection Signal Delay: 111.1 Intersection Capacity Utilization 58.7% Intersection LOS: F
ICU Level of Service B

Analysis Period (min) 15

Volume exceeds capacity, queue is theoretically infinite.

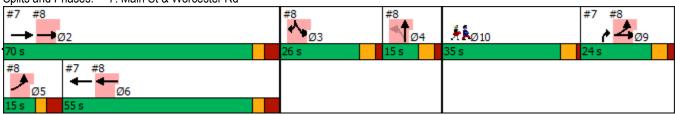
Queue shown is maximum after two cycles.

95th percentile volume exceeds capacity, queue may be longer.

Queue shown is maximum after two cycles.

m Volume for 95th percentile queue is metered by upstream signal.

Splits and Phases: 7: Main St & Worcester Rd



	•	→	\rightarrow	•	•	•	4	†	/	>	ļ	4
Lane Group	EBL	EBT	EBR	WBL	WBT	WBR	NBL	NBT	NBR	SBL	SBT	SBR
Lane Configurations	7	ተተተ			ተተ _ጉ			4		44		7
Traffic Volume (vph)	350	1815	0	0	2035	210	0	1	0	275	0	350
Future Volume (vph)	350	1815	0	0	2035	210	0	1	0	275	0	350
Satd. Flow (prot)	1678	4821	0	0	4754	0	0	1766	0	3255	0	1678
Flt Permitted	0.950									0.950		
Satd. Flow (perm)	1678	4821	0	0	4754	0	0	1766	0	3255	0	1678
Satd. Flow (RTOR)												
Lane Group Flow (vph)	365	1891	0	0	2339	0	0	1	0	286	0	365
Turn Type	Prot	NA			NA			NA		Prot		Prot
Protected Phases	5 9	29			6			4		3		3
Permitted Phases							4					
Total Split (s)					55.0		15.0	15.0		26.0		26.0
Total Lost Time (s)					7.0			6.0		6.0		6.0
Act Effct Green (s)	32.5	88.5			48.8			5.7		20.3		20.3
Actuated g/C Ratio	0.25	0.68			0.38			0.04		0.16		0.16
v/c Ratio	0.86	0.57			1.30			0.01		0.56		1.38
Control Delay	90.0	6.1			174.4			68.0		57.3		234.9
Queue Delay	53.3	0.2			0.8			0.0		0.0		1.7
Total Delay	143.3	6.2			175.1			68.0		57.3		236.6
LOS	F	Α			F			Е		Е		F
Approach Delay		28.4			175.1			68.0			157.8	
Approach LOS		С			F			Е			F	
Queue Length 50th (ft)	295	58			~819			1		105		~363
Queue Length 95th (ft)	#685	164			#1444			9		211		#808
Internal Link Dist (ft)		244			273			196			695	
Turn Bay Length (ft)												200
Base Capacity (vph)	422	3301			1795			125		512		264
Starvation Cap Reductn	139	461			0			0		0		0
Spillback Cap Reductn	0	0			388			0		0		31
Storage Cap Reductn	0	0			0			0		0		0
Reduced v/c Ratio	1.29	0.67			1.66			0.01		0.56		1.57

Cycle Length: 170

Actuated Cycle Length: 129.2

Control Type: Actuated-Uncoordinated

Maximum v/c Ratio: 1.38

Intersection Signal Delay: 109.9
Intersection Capacity Utilization 92.9%

Intersection LOS: F
ICU Level of Service F

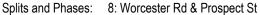
Analysis Period (min) 15

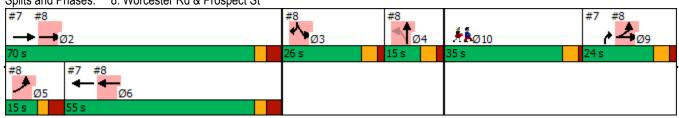
Volume exceeds capacity, queue is theoretically infinite.

Queue shown is maximum after two cycles.

95th percentile volume exceeds capacity, queue may be longer.

Queue shown is maximum after two cycles.





	•	→	\rightarrow	•	←	•	•	†	/	>	ţ	4
Lane Group	EBL	EBT	EBR	WBL	WBT	WBR	NBL	NBT	NBR	SBL	SBT	SBR
Lane Configurations	44	ተተ _ጉ		77	ተተኈ		¥	4		ሻሻ		7
Traffic Volume (vph)	380	1670	15	140	1790	215	80	0	45	220	0	185
Future Volume (vph)	380	1670	15	140	1790	215	80	0	45	220	0	185
Satd. Flow (prot)	3255	4816	0	3255	4744	0	1594	1469	0	3255	0	1501
Flt Permitted	0.950			0.950			0.950	0.988		0.714		
Satd. Flow (perm)	3255	4816	0	3255	4744	0	1594	1469	0	2446	0	1501
Satd. Flow (RTOR)												
Lane Group Flow (vph)	396	1756	0	146	2089	0	68	62	0	229	0	193
Turn Type	Prot	NA		Prot	NA		Perm	NA		Perm		Perm
Protected Phases	5	2		1	6			8				
Permitted Phases							8			4		4
Total Split (s)	22.0	44.0		15.0	37.0		21.0	21.0		21.0		21.0
Total Lost Time (s)	7.5	6.0		7.5	6.0		6.0	6.0		6.0		6.0
Act Effct Green (s)	18.9	64.0		9.5	54.6		15.0	15.0		15.0		15.0
Actuated g/C Ratio	0.16	0.56		0.08	0.47		0.13	0.13		0.13		0.13
v/c Ratio	0.74	0.65		0.55	0.93		0.33	0.32		0.72		0.99
Control Delay	55.3	21.7		58.9	37.4		50.3	50.6		61.6		112.6
Queue Delay	0.0	0.0		0.0	0.0		0.0	0.0		0.0		0.0
Total Delay	55.3	21.7		58.9	37.4		50.3	50.6		61.6		112.6
LOS	Е	С		Е	D		D	D		Е		F
Approach Delay		27.9			38.8			50.5			84.9	
Approach LOS		С			D			D			F	
Queue Length 50th (ft)	142	275		53	469		48	44		85		145
Queue Length 95th (ft)	#251	#639		#99	#915		96	90		#136		#295
Internal Link Dist (ft)		865			3810			474			672	
Turn Bay Length (ft)	500			300			250			300		
Base Capacity (vph)	534	2681		267	2252		207	191		319		195
Starvation Cap Reductn	0	0		0	0		0	0		0		0
Spillback Cap Reductn	0	0		0	0		0	0		0		0
Storage Cap Reductn	0	0		0	0		0	0		0		0
Reduced v/c Ratio	0.74	0.65		0.55	0.93		0.33	0.32		0.72		0.99

Cycle Length: 115

Actuated Cycle Length: 115

Offset: 12 (10%), Referenced to phase 2:EBT and 6:WBT, Start of Green

Control Type: Actuated-Coordinated

Maximum v/c Ratio: 0.99

Intersection Signal Delay: 38.3 Intersection Capacity Utilization 77.7%

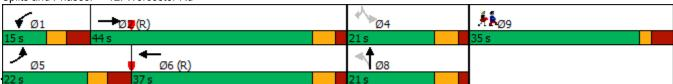
Intersection LOS: D
ICU Level of Service D

Analysis Period (min) 15

95th percentile volume exceeds capacity, queue may be longer.

Queue shown is maximum after two cycles.





Seth Synchro 11 Report Page 14

	•	→	•	•	←	•	4	†	/	>	ļ	4
Lane Group	EBL	EBT	EBR	WBL	WBT	WBR	NBL	NBT	NBR	SBL	SBT	SBR
Lane Configurations	ሻ	ተተኈ		ሻ	ተተ _ጉ		ň	†	7	ሻ	†	7
Traffic Volume (vph)	185	1520	135	160	1800	190	270	190	80	190	230	245
Future Volume (vph)	185	1520	135	160	1800	190	270	190	80	190	230	245
Satd. Flow (prot)	1678	4763	0	1678	4754	0	1678	1766	1501	1678	1766	1501
Flt Permitted	0.950			0.950			0.950			0.950		
Satd. Flow (perm)	1678	4763	0	1678	4754	0	1678	1766	1501	1678	1766	1501
Satd. Flow (RTOR)												
Lane Group Flow (vph)	193	1724	0	167	2073	0	281	198	83	198	240	255
Turn Type	Prot	NA		Prot	NA		Prot	NA	Perm	Prot	NA	Perm
Protected Phases	5	2		1	6		3	8		7	4	
Permitted Phases									8			4
Total Split (s)	15.0	39.0		15.0	39.0		18.0	18.0	18.0	18.0	18.0	18.0
Total Lost Time (s)	6.0	6.0		6.0	6.0		6.0	6.0	6.0	6.0	6.0	6.0
Act Effct Green (s)	9.0	33.0		9.0	33.0		12.0	12.0	12.0	12.0	12.0	12.0
Actuated g/C Ratio	0.10	0.37		0.10	0.37		0.13	0.13	0.13	0.13	0.13	0.13
v/c Ratio	1.16	0.99		1.00	1.19		1.26	0.84	0.41	0.89	1.02	1.27
Control Delay	156.6	48.0		113.2	119.5		183.1	69.1	42.8	77.5	105.3	191.6
Queue Delay	0.0	0.0		0.0	0.0		0.0	0.0	0.0	0.0	0.0	0.0
Total Delay	156.6	48.0		113.2	119.5		183.1	69.1	42.8	77.5	105.3	191.6
LOS	F	D		F	F		F	Е	D	Е	F	F
Approach Delay		58.9			119.0			122.2			129.1	
Approach LOS		Е			F			F			F	
Queue Length 50th (ft)	~130	350		97	~526		~202	112	44	112	~142	~185
Queue Length 95th (ft)	#263	#467		#224	#621		#356	#230	90	#237	#291	#333
Internal Link Dist (ft)		351			574			601			628	
Turn Bay Length (ft)	400			400			300		300	300		300
Base Capacity (vph)	167	1746		167	1743		223	235	200	223	235	200
Starvation Cap Reductn	0	0		0	0		0	0	0	0	0	0
Spillback Cap Reductn	0	0		0	0		0	0	0	0	0	0
Storage Cap Reductn	0	0		0	0		0	0	0	0	0	0
Reduced v/c Ratio	1.16	0.99		1.00	1.19		1.26	0.84	0.41	0.89	1.02	1.27

Cycle Length: 90

Actuated Cycle Length: 90

Control Type: Actuated-Uncoordinated

Maximum v/c Ratio: 1.27

Intersection Signal Delay: 99.4 Intersection Capacity Utilization 96.3% Intersection LOS: F
ICU Level of Service F

Analysis Period (min) 15

Volume exceeds capacity, queue is theoretically infinite.
 Queue shown is maximum after two cycles.

95th percentile volume exceeds capacity, queue may be longer.

Queue shown is maximum after two cycles.

Splits and Phases: 13: Oak Street & Worcester Rd



Part 3: 2030 AM Conditions

	•	→	\rightarrow	•	←	•	4	†	/	>	ļ	4
Lane Group	EBL	EBT	EBR	WBL	WBT	WBR	NBL	NBT	NBR	SBL	SBT	SBR
Lane Configurations	44	ተተኈ			ተተተ	7	Ĭ		7	, j	ર્ન	7
Traffic Volume (vph)	440	1690	20	0	2860	650	20	0	10	110	25	90
Future Volume (vph)	440	1690	20	0	2860	650	20	0	10	110	25	90
Satd. Flow (prot)	3255	4812	0	0	4821	1501	1678	0	1501	1594	1626	1501
Flt Permitted	0.950						0.707			0.950	0.969	
Satd. Flow (perm)	3255	4812	0	0	4821	1501	1249	0	1501	1594	1626	1501
Satd. Flow (RTOR)												
Lane Group Flow (vph)	472	1834	0	0	3069	697	21	0	11	72	73	97
Turn Type	Prot	NA			NA	Perm	Perm		Perm	Perm	NA	Perm
Protected Phases	1	6			2						8	
Permitted Phases						2	4		4	8		8
Total Split (s)	30.0	101.0			71.0	71.0	30.0		30.0	30.0	30.0	30.0
Total Lost Time (s)	5.0	6.0			6.0	6.0	5.0		5.0	5.0	5.0	5.0
Act Effct Green (s)	21.1	91.4			65.2	65.2	11.4		11.4	12.8	12.8	12.8
Actuated g/C Ratio	0.18	0.79			0.57	0.57	0.10		0.10	0.11	0.11	0.11
v/c Ratio	0.79	0.48			1.12	0.82	0.17		0.07	0.41	0.41	0.58
Control Delay	55.8	4.7			87.2	31.7	50.1		47.3	55.2	55.0	63.5
Queue Delay	0.0	0.0			0.0	0.0	0.0		0.0	0.0	0.0	0.0
Total Delay	55.8	4.7			87.2	31.7	50.1		47.3	55.2	55.0	63.5
LOS	Е	Α			F	С	D		D	Е	Е	Е
Approach Delay		15.2			76.9			49.2			58.5	
Approach LOS		В			Е			D			E	
Queue Length 50th (ft)	173	135			~975	404	14		7	53	53	70
Queue Length 95th (ft)	245	205			#1195	#748	41		26	105	107	130
Internal Link Dist (ft)		1018			585			187			263	
Turn Bay Length (ft)	400											
Base Capacity (vph)	709	3983			2730	850	272		326	347	354	326
Starvation Cap Reductn	0	0			0	0	0		0	0	0	0
Spillback Cap Reductn	0	0			0	0	0		0	0	0	0
Storage Cap Reductn	0	0			0	0	0		0	0	0	0
Reduced v/c Ratio	0.67	0.46			1.12	0.82	0.08		0.03	0.21	0.21	0.30

Cycle Length: 131

Actuated Cycle Length: 115.2

Control Type: Actuated-Uncoordinated

Maximum v/c Ratio: 1.12

Intersection Signal Delay: 53.7
Intersection Capacity Utilization 93.7%

Intersection LOS: D

ICU Level of Service F

Analysis Period (min) 15


Volume exceeds capacity, queue is theoretically infinite.

Queue shown is maximum after two cycles.

95th percentile volume exceeds capacity, queue may be longer.

Queue shown is maximum after two cycles.





		-	•	•	•	1	/
Lane Group	EBU	EBT	EBR	WBL	WBT	NBL	NBR
Lane Configurations	Ð	^	7	ň	^	ሻሻ	
Traffic Volume (vph)	30	1710	520	70	1640	420	70
Future Volume (vph)	30	1710	520	70	1640	420	70
Satd. Flow (prot)	1678	3355	1501	1678	3355	3217	0
Flt Permitted	0.950			0.950		0.959	
Satd. Flow (perm)	1678	3355	1501	1678	3355	3217	0
Satd. Flow (RTOR)			*200				
Lane Group Flow (vph)	32	1835	558	75	1760	526	0
Turn Type	Prot	NA	Prot	Prot	NA	Prot	
Protected Phases	1	6	6	5	2	4	
Permitted Phases							
Total Split (s)	10.0	70.0	70.0	11.0	71.0	24.0	
Total Lost Time (s)	5.0	6.0	6.0	5.0	6.0	5.0	
Act Effct Green (s)	5.0	64.0	64.0	6.0	69.0	18.8	
Actuated g/C Ratio	0.05	0.61	0.61	0.06	0.66	0.18	
v/c Ratio	0.41	0.90	0.56	0.79	0.80	0.91	
Control Delay	63.8	24.9	9.8	97.6	17.5	64.0	
Queue Delay	0.0	0.0	0.0	0.0	0.0	0.0	
Total Delay	63.8	24.9	9.8	97.6	17.5	64.0	
LOS	Е	С	Α	F	В	Е	
Approach Delay		22.0			20.7	64.0	
Approach LOS		С			С	Е	
Queue Length 50th (ft)	21	518	125	51	460	179	
Queue Length 95th (ft)	53	651	217	#132	577	#275	
Internal Link Dist (ft)		1378			1287	306	
Turn Bay Length (ft)	400		400	300			
Base Capacity (vph)	79	2048	994	95	2209	583	
Starvation Cap Reductn	0	0	0	0	0	0	
Spillback Cap Reductn	0	0	0	0	0	0	
Storage Cap Reductn	0	0	0	0	0	0	
Reduced v/c Ratio	0.41	0.90	0.56	0.79	0.80	0.90	

Cycle Length: 105

Actuated Cycle Length: 104.8

Control Type: Actuated-Uncoordinated

Maximum v/c Ratio: 0.91

Intersection Signal Delay: 26.1 Intersection Capacity Utilization 80.8% Intersection LOS: C

ICU Level of Service D

Analysis Period (min) 15

User Entered Value

95th percentile volume exceeds capacity, queue may be longer.

Queue shown is maximum after two cycles.

Splits and Phases: 2: Country Club Ln & Worcester Rd



Synchro 11 Report Seth

	₾	>	۶	→	-	←	-	Ļ	\	\mathbf{x}	4	•
Lane Group	EBU	EBL2	EBL	EBT	EBR	WBT	SBL2	SBL	SEL	SET	SER	NWL
Lane Configurations			Ä	^	7	ተተተ	ሻ	ሻ		↔		ሻ
Traffic Volume (vph)	30	50	0	1790	90	1470	65	145	270	130	25	140
Future Volume (vph)	30	50	0	1790	90	1470	65	145	270	130	25	140
Satd. Flow (prot)	0	0	1678	3355	1501	4821	1678	1678	0	1698	0	1678
Flt Permitted		*0.950	*0.950				0.950	0.950				
Satd. Flow (perm)	0	0	1678	3355	1501	4821	1678	1678	0	1752	0	1766
Satd. Flow (RTOR)												
Lane Group Flow (vph)	0	0	86	1921	97	1577	70	156	0	456	0	150
Turn Type	Prot	Prot	Perm	NA	Perm	NA	Prot	Prot	Perm	NA		Perm
Protected Phases	13	13		2		6	13	13		8		
Permitted Phases			2		2				8			4
Total Split (s)	32.0	32.0	75.0	75.0	75.0	75.0	32.0	32.0	40.0	40.0		40.0
Total Lost Time (s)			5.0	5.0	5.0	5.0	5.0	5.0		5.0		7.0
Act Effct Green (s)			70.5	70.5	70.5	70.5	18.3	18.3		35.3		33.3
Actuated g/C Ratio			0.49	0.49	0.49	0.49	0.13	0.13		0.25		0.23
v/c Ratio			0.10	1.16	0.13	0.66	0.33	0.73		1.06		0.36
Control Delay			22.4	112.6	22.8	30.4	61.7	80.1		68.2		51.4
Queue Delay			0.1	0.0	0.0	0.0	0.0	0.0		0.9		0.0
Total Delay			22.5	112.6	22.8	30.4	61.7	80.1		69.1		51.4
LOS			С	F	С	С	Е	F		Е		D
Approach Delay				104.8		30.4		74.4		69.1		
Approach LOS				F		С		Е		Е		
Queue Length 50th (ft)			39	~1048	45	369	58	136		~72		113
Queue Length 95th (ft)			98	#1596	110	609	122	245		m#709		224
Internal Link Dist (ft)				646		691		163		96		
Turn Bay Length (ft)			400		400							300
Base Capacity (vph)			828	1657	741	2381	319	319		432		411
Starvation Cap Reductn			0	0	0	0	0	0		1		0
Spillback Cap Reductn			211	0	0	0	0	0		0		0
Storage Cap Reductn			0	0	0	0	0	0		0		0
Reduced v/c Ratio			0.14	1.16	0.13	0.66	0.22	0.49		1.06		0.36

Cycle Length: 170

Actuated Cycle Length: 142.8

Control Type: Actuated-Uncoordinated

Maximum v/c Ratio: 1.16

Intersection Signal Delay: 71.4

Intersection LOS: E Intersection Capacity Utilization 115.5% ICU Level of Service H

Analysis Period (min) 15

- User Entered Value
- Volume exceeds capacity, queue is theoretically infinite.


Queue shown is maximum after two cycles.

95th percentile volume exceeds capacity, queue may be longer.

Queue shown is maximum after two cycles.

Volume for 95th percentile queue is metered by upstream signal.

Splits and Phases: 3: Temple St & Worcester Rd & Jug Handle





0	A 11 A / T	NIMPO	~11
Lane Group	NWT	NWR2	Ø14
Lane Configurations	₽		
Traffic Volume (vph)	140	100	
Future Volume (vph)	140	100	
Satd. Flow (prot)	1657	0	
Flt Permitted			
Satd. Flow (perm)	1657	0	
Satd. Flow (RTOR)			
Lane Group Flow (vph)	257	0	
Turn Type	NA		
Protected Phases	4		14
Permitted Phases			
Total Split (s)	40.0		23.0
Total Lost Time (s)	7.0		
Act Effct Green (s)	33.3		
Actuated g/C Ratio	0.23		
v/c Ratio	0.67		
Control Delay	61.0		
Queue Delay	0.7		
Total Delay	61.7		
LOS	Е		
Approach Delay	57.9		
Approach LOS	Е		
Queue Length 50th (ft)	209		
Queue Length 95th (ft)	#406		
Internal Link Dist (ft)	704		
Turn Bay Length (ft)			
Base Capacity (vph)	385		
Starvation Cap Reductn	0		
Spillback Cap Reductn	22		
Storage Cap Reductn	0		
Reduced v/c Ratio	0.71		
Intersection Summary			

Seth Synchro 11 Report
Page 4

	۶	→	\rightarrow	•	←	•	1	†	/	-	ţ	4
Lane Group	EBL	EBT	EBR	WBL	WBT	WBR	NBL	NBT	NBR	SBL	SBT	SBR
Lane Configurations		4			ĵ∍			र्स			ĵ∍	
Traffic Volume (vph)	10	0	55	0	20	90	20	175	0	0	360	5
Future Volume (vph)	10	0	55	0	20	90	20	175	0	0	360	5
Satd. Flow (prot)	0	1552	0	0	1570	0	0	1757	0	0	1762	0
Flt Permitted		0.962						*0.800				
Satd. Flow (perm)	0	1505	0	0	1570	0	0	1413	0	0	1762	0
Satd. Flow (RTOR)		77			97							
Lane Group Flow (vph)	0	70	0	0	118	0	0	209	0	0	391	0
Turn Type	Perm	NA			NA		Perm	NA			NA	
Protected Phases		2						4			8	
Permitted Phases	2				6		4					
Total Split (s)	75.0	75.0			75.0		40.0	40.0			40.0	
Total Lost Time (s)		5.0			5.0			7.0			5.0	
Act Effct Green (s)		70.5			70.5			33.3			35.3	
Actuated g/C Ratio		0.49			0.49			0.23			0.25	
v/c Ratio		0.09			0.14			0.64			0.90	
Control Delay		4.7			7.0			30.1			76.7	
Queue Delay		0.1			0.0			6.1			3.8	
Total Delay		4.8			7.0			36.2			80.5	
LOS		А			Α			D			F	
Approach Delay		4.8			7.0			36.2			80.5	
Approach LOS		А			Α			D			F	
Queue Length 50th (ft)		0			9			60			338	
Queue Length 95th (ft)		29			57			#244			#694	
Internal Link Dist (ft)		1206			164			96			221	
Turn Bay Length (ft)												
Base Capacity (vph)		782			824			329			435	
Starvation Cap Reductn		0			0			75			0	
Spillback Cap Reductn		215			0			0			17	
Storage Cap Reductn		0			0			0			0	
Reduced v/c Ratio		0.12			0.14			0.82			0.94	

Cycle Length: 170

Actuated Cycle Length: 142.8

Control Type: Actuated-Uncoordinated

Maximum v/c Ratio: 1.16

Intersection Signal Delay: 51.0
Intersection Capacity Utilization 47.4%

Intersection LOS: D
ICU Level of Service A

Analysis Period (min) 15

- * User Entered Value
- # 95th percentile volume exceeds capacity, queue may be longer.

Queue shown is maximum after two cycles.

Splits and Phases: 4: Temple St & Old Worcester Rd



	•	-	\rightarrow	•	•	•	1	†	/	-	ļ	4
Lane Group	EBL	EBT	EBR	WBL	WBT	WBR	NBL	NBT	NBR	SBL	SBT	SBR
Lane Configurations	, T	ર્ન	7					4î>			414	
Traffic Volume (vph)	329	23	284	0	0	0	28	842	3	201	525	187
Future Volume (vph)	329	23	284	0	0	0	28	842	3	201	525	187
Satd. Flow (prot)	1594	1607	1501	0	0	0	0	3349	0	0	3216	0
Flt Permitted	0.950	0.958						0.881			0.603	
Satd. Flow (perm)	1594	1607	1501	0	0	0	0	2956	0	0	1961	0
Satd. Flow (RTOR)												
Lane Group Flow (vph)	187	191	305	0	0	0	0	936	0	0	980	0
Turn Type	Split	NA	pt+ov				pm+pt	NA		Perm	NA	
Protected Phases	3	3	3 5				5	2			6 4	
Permitted Phases							2			6 4		
Total Split (s)	25.0	25.0					18.0	68.0				
Total Lost Time (s)	6.5	6.5						5.5				
Act Effct Green (s)	18.5	18.5	30.0					62.5			71.0	
Actuated g/C Ratio	0.15	0.15	0.24					0.50			0.57	
v/c Ratio	0.80	0.81	0.85					0.62			0.88	
Control Delay	75.8	76.7	46.8					24.2			15.4	
Queue Delay	2.2	2.3	0.0					0.1			0.0	
Total Delay	78.0	79.1	46.8					24.3			15.4	
LOS	Е	Е	D					С			В	
Approach Delay		64.3						24.3			15.4	
Approach LOS		Е						С			В	
Queue Length 50th (ft)	155	158	134					268			84	
Queue Length 95th (ft)	#281	#288	#270					331			#355	
Internal Link Dist (ft)		457			497			605			150	
Turn Bay Length (ft)	300		250									
Base Capacity (vph)	235	237	360					1517			1113	
Starvation Cap Reductn	0	0	0					0			0	
Spillback Cap Reductn	10	10	0					59			0	
Storage Cap Reductn	0	0	0					0			0	
Reduced v/c Ratio	0.83	0.84	0.85					0.64			0.88	

Cycle Length: 150

Actuated Cycle Length: 125

Control Type: Actuated-Uncoordinated

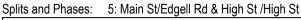
Maximum v/c Ratio: 0.96

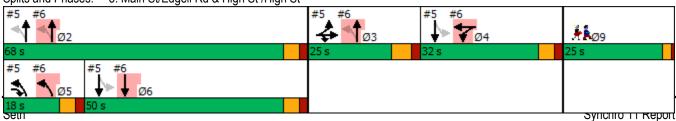
Intersection Signal Delay: 31.5 Intersection LOS: C
Intersection Capacity Utilization 76.6% ICU Level of Service D

Analysis Period (min) 15

95th percentile volume exceeds capacity, queue may be longer.

Queue shown is maximum after two cycles.





	•	→	\rightarrow	•	•	•	•	†	/	>	ļ	1
Lane Group	EBL	EBT	EBR	WBL	WBT	WBR	NBL	NBT	NBR	SBL	SBT	SBR
Lane Configurations				1,1	₽		¥	†			↑ ↑	
Traffic Volume (vph)	0	0	0	370	78	75	396	782	0	0	651	41
Future Volume (vph)	0	0	0	370	78	75	396	782	0	0	651	41
Satd. Flow (prot)	0	0	0	3255	1637	0	1678	1766	0	0	3325	0
Flt Permitted				0.950			0.258					
Satd. Flow (perm)	0	0	0	3255	1637	0	456	1766	0	0	3325	0
Satd. Flow (RTOR)												
Lane Group Flow (vph)	0	0	0	397	164	0	425	839	0	0	742	0
Turn Type				Split	NA		pm+pt	NA			NA	
Protected Phases				4	4		5	23			6	
Permitted Phases							23					
Total Split (s)				32.0	32.0		18.0				50.0	
Total Lost Time (s)				5.5	5.5		5.5				5.5	
Act Effct Green (s)				26.5	26.5		87.5	87.5			44.5	
Actuated g/C Ratio				0.21	0.21		0.70	0.70			0.36	
v/c Ratio				0.58	0.47		0.96	0.68			0.63	
Control Delay				48.0	48.4		48.8	5.9			36.3	
Queue Delay				0.0	0.0		10.1	0.3			0.1	
Total Delay				48.0	48.4		58.9	6.2			36.4	
LOS				D	D		Е	Α			D	
Approach Delay					48.1			23.9			36.4	
Approach LOS					D			С			D	
Queue Length 50th (ft)				150	117		77	30			260	
Queue Length 95th (ft)				203	189		m#171	67			327	
Internal Link Dist (ft)		271			808			150			421	
Turn Bay Length (ft)				500								
Base Capacity (vph)				690	347		441	1236			1183	
Starvation Cap Reductn				0	0		20	81			0	
Spillback Cap Reductn				0	0		0	0			48	
Storage Cap Reductn				0	0		0	0			0	
Reduced v/c Ratio				0.58	0.47		1.01	0.73			0.65	

Cycle Length: 150

Actuated Cycle Length: 125

Control Type: Actuated-Uncoordinated

Maximum v/c Ratio: 0.96

Intersection Signal Delay: 32.8 Intersection LOS: C
Intersection Capacity Utilization 67.1% ICU Level of Service C


Analysis Period (min) 15

95th percentile volume exceeds capacity, queue may be longer.

Queue shown is maximum after two cycles.

m Volume for 95th percentile queue is metered by upstream signal.

Splits and Phases: 6: Edgell Rd & Pleasant St



	-	•	€	•		~					
Lane Group	EBT	EBR	WBL	WBT	NBL	NBR	Ø3	Ø4	Ø5	Ø11	
Lane Configurations	ተተኈ			ተተተ		77					
Traffic Volume (vph)	1960	10	0	1522	0	550					
Future Volume (vph)	1960	10	0	1522	0	550					
Satd. Flow (prot)	4816	0	0	4821	0	2642					
Flt Permitted											
Satd. Flow (perm)	4816	0	0	4821	0	2642					
Satd. Flow (RTOR)	1					887					
Lane Group Flow (vph)	2114	0	0	1633	0	590					
Turn Type	NA			NA		Prot					
Protected Phases	2			6		9	3	4	5	11	
Permitted Phases											
Total Split (s)	70.0			55.0		24.0	26.0	15.0	15.0	25.0	
Total Lost Time (s)	6.0			6.0		6.0					
Act Effct Green (s)	64.7			53.3		18.2					
Actuated g/C Ratio	0.51			0.42		0.14					
v/c Ratio	0.86			0.81		0.52					
Control Delay	32.9			16.4		1.7					
Queue Delay	0.1			1.7		0.2					
Total Delay	33.1			18.0		1.9					
LOS	С			В		Α					
Approach Delay	33.1			18.0	1.9						
Approach LOS	С			В	Α						
Queue Length 50th (ft)	479			84		0					
Queue Length 95th (ft)	#963			#745		0					
Internal Link Dist (ft)	422			244	416						
Turn Bay Length (ft)											
Base Capacity (vph)	2450			2021		1138					
Starvation Cap Reductn	0			222		0					
Spillback Cap Reductn	28			0		118					
Storage Cap Reductn	0			0		0					
Reduced v/c Ratio	0.87			0.91		0.58					

Cycle Length: 160

Actuated Cycle Length: 127.2

Control Type: Actuated-Uncoordinated

Maximum v/c Ratio: 0.88


Intersection Signal Delay: 23.2 Intersection LOS: C
Intersection Capacity Utilization 69.1% ICU Level of Service C

Analysis Period (min) 15

95th percentile volume exceeds capacity, queue may be longer.

Queue shown is maximum after two cycles.

Splits and Phases: 7: Main St & Worcester Rd



	۶	→	\rightarrow	•	←	•	1	†	/	-	ţ	4
Lane Group	EBL	EBT	EBR	WBL	WBT	WBR	NBL	NBT	NBR	SBL	SBT	SBR
Lane Configurations	Ť	ተተተ			↑ ↑			4		44		7
Traffic Volume (vph)	200	2310	0	0	1560	90	0	1	0	375	0	200
Future Volume (vph)	200	2310	0	0	1560	90	0	1	0	375	0	200
Satd. Flow (prot)	1678	4821	0	0	4783	0	0	1766	0	3255	0	1678
Flt Permitted	0.950									0.950		
Satd. Flow (perm)	1678	4821	0	0	4783	0	0	1766	0	3255	0	1678
Satd. Flow (RTOR)												
Lane Group Flow (vph)	215	2478	0	0	1771	0	0	1	0	402	0	215
Turn Type	Prot	NA			NA			NA		Prot		Perm
Protected Phases	59	29			6			4		3		
Permitted Phases							4					3
Total Split (s)					55.0		15.0	15.0		26.0		26.0
Total Lost Time (s)					6.0			6.0		6.0		6.0
Act Effct Green (s)	30.4	88.0			53.3			5.7		20.2		20.2
Actuated g/C Ratio	0.24	0.69			0.42			0.04		0.16		0.16
v/c Ratio	0.54	0.74			0.88			0.01		0.78		0.81
Control Delay	69.1	7.7			41.0			65.0		63.2		75.3
Queue Delay	1.1	0.2			1.1			0.0		0.0		0.0
Total Delay	70.2	7.8			42.0			65.0		63.2		75.3
LOS	Е	Α			D			Е		Е		Е
Approach Delay		12.8			42.0			65.0			67.4	
Approach LOS		В			D			Е			Е	
Queue Length 50th (ft)	172	81			433			1		154		161
Queue Length 95th (ft)	m251	#298			#884			8		#321		#403
Internal Link Dist (ft)		244			273			196			695	
Turn Bay Length (ft)												200
Base Capacity (vph)	450	3334			2005			126		517		266
Starvation Cap Reductn	92	202			0			0		0		0
Spillback Cap Reductn	0	0			83			0		0		0
Storage Cap Reductn	0	0			0			0		0		0
Reduced v/c Ratio	0.60	0.79			0.92			0.01		0.78		0.81

Cycle Length: 160

Actuated Cycle Length: 127.2

Control Type: Actuated-Uncoordinated

Maximum v/c Ratio: 0.88

Intersection Signal Delay: 29.6
Intersection Capacity Utilization 74.3%

Intersection LOS: C
ICU Level of Service D

Analysis Period (min) 15

95th percentile volume exceeds capacity, queue may be longer.

Queue shown is maximum after two cycles.

m Volume for 95th percentile queue is metered by upstream signal.

Splits and Phases: 8: Worcester Rd & Prospect St



	•	→	\rightarrow	•	←	•	•	†	/	>	↓	✓
Lane Group	EBL	EBT	EBR	WBL	WBT	WBR	NBL	NBT	NBR	SBL	SBT	SBR
Lane Configurations	1,4	ተተ _ጉ		1,1	ተተ _ጉ		¥	4		1,1		7
Traffic Volume (vph)	400	2050	10	30	1310	110	60	0	70	110	0	100
Future Volume (vph)	400	2050	10	30	1310	110	60	0	70	110	0	100
Satd. Flow (prot)	3255	4816	0	3255	4763	0	1594	1439	0	3255	0	1501
Flt Permitted	0.950			0.950			0.950	0.996		0.833		
Satd. Flow (perm)	3255	4816	0	3255	4763	0	1594	1439	0	2854	0	1501
Satd. Flow (RTOR)												
Lane Group Flow (vph)	429	2210	0	32	1524	0	58	81	0	118	0	107
Turn Type	Prot	NA		Prot	NA		Perm	NA		Perm		pm+ov
Protected Phases	5	2		1	6			8				5
Permitted Phases							8			4		4
Total Split (s)	18.0	34.0		14.0	30.0		12.0	12.0		12.0		18.0
Total Lost Time (s)	7.5	6.0		7.5	6.0		6.0	6.0		6.0		7.5
Act Effct Green (s)	11.3	40.0		6.2	25.6		6.0	6.0		6.0		20.9
Actuated g/C Ratio	0.19	0.67		0.10	0.43		0.10	0.10		0.10		0.35
v/c Ratio	0.70	0.69		0.10	0.75		0.36	0.57		0.41		0.20
Control Delay	31.0	12.7		25.0	18.0		32.2	43.8		30.2		14.0
Queue Delay	0.0	0.0		0.0	0.0		0.0	0.0		0.0		0.0
Total Delay	31.0	12.7		25.0	18.0		32.2	43.8		30.2		14.0
LOS	С	В		С	В		С	D		С		В
Approach Delay		15.7			18.2			39.0			22.5	
Approach LOS		В			В			D			С	
Queue Length 50th (ft)	76	125		5	171		21	30		21		25
Queue Length 95th (ft)	#136	#400		16	225		53	#85		42		55
Internal Link Dist (ft)		865			3810			474			672	
Turn Bay Length (ft)	500			300			250			300		
Base Capacity (vph)	614	3212		352	2030		159	143		285		523
Starvation Cap Reductn	0	0		0	0		0	0		0		0
Spillback Cap Reductn	0	0		0	0		0	0		0		0
Storage Cap Reductn	0	0		0	0		0	0		0		0
Reduced v/c Ratio	0.70	0.69		0.09	0.75		0.36	0.57		0.41		0.20

Cycle Length: 60

Actuated Cycle Length: 60

Offset: 12 (20%), Referenced to phase 2:EBT and 6:WBT, Start of Green

Control Type: Actuated-Coordinated

Maximum v/c Ratio: 0.75

Intersection Signal Delay: 17.6
Intersection Capacity Utilization 72.9%


Intersection LOS: B ICU Level of Service C

Analysis Period (min) 15

95th percentile volume exceeds capacity, queue may be longer.

Queue shown is maximum after two cycles.





Seth

	•	→	\rightarrow	•	←	•	•	†	/	>	ļ	4
Lane Group	EBL	EBT	EBR	WBL	WBT	WBR	NBL	NBT	NBR	SBL	SBT	SBR
Lane Configurations	*	ተተኈ		ሻ	ተተኈ		ሻ	†	7	ሻ	†	7
Traffic Volume (vph)	150	1920	130	115	1390	220	180	281	130	275	210	120
Future Volume (vph)	150	1920	130	115	1390	220	180	281	130	275	210	120
Satd. Flow (prot)	1678	4778	0	1678	4725	0	1678	1766	1501	1678	1766	1501
Flt Permitted	0.950			0.950			0.950			0.950		
Satd. Flow (perm)	1678	4778	0	1678	4725	0	1678	1766	1501	1678	1766	1501
Satd. Flow (RTOR)												
Lane Group Flow (vph)	161	2199	0	123	1727	0	193	301	139	295	225	129
Turn Type	Prot	NA		Prot	NA		Prot	NA	Perm	Prot	NA	Perm
Protected Phases	5	2		1	6		3	8		7	4	
Permitted Phases									8			4
Total Split (s)	20.0	67.0		16.0	63.0		26.0	28.0	28.0	29.0	31.0	31.0
Total Lost Time (s)	6.0	6.0		6.0	6.0		6.0	6.0	6.0	6.0	6.0	6.0
Act Effct Green (s)	14.0	61.0		10.0	57.0		18.8	22.0	22.0	23.0	26.2	26.2
Actuated g/C Ratio	0.10	0.44		0.07	0.41		0.13	0.16	0.16	0.16	0.19	0.19
v/c Ratio	0.96	1.06		1.03	0.90		0.86	1.09	0.59	1.07	0.68	0.46
Control Delay	122.7	75.0		153.4	46.2		91.2	133.0	66.2	129.0	65.1	57.3
Queue Delay	0.0	0.0		0.0	0.0		0.0	0.0	0.0	0.0	0.0	0.0
Total Delay	122.7	75.0		153.4	46.2		91.2	133.0	66.2	129.0	65.1	57.3
LOS	F	Е		F	D		F	F	Е	F	Е	Е
Approach Delay		78.3			53.3			105.6			92.6	
Approach LOS		Е			D			F			F	
Queue Length 50th (ft)	148	~801		~119	533		173	~307	119	~297	195	107
Queue Length 95th (ft)	#295	#893		#253	604		#299	#496	193	#484	290	177
Internal Link Dist (ft)		351			574			601			628	
Turn Bay Length (ft)	400			400			300		300	300		300
Base Capacity (vph)	167	2081		119	1923		239	277	235	275	330	280
Starvation Cap Reductn	0	0		0	0		0	0	0	0	0	0
Spillback Cap Reductn	0	0		0	0		0	0	0	0	0	0
Storage Cap Reductn	0	0		0	0		0	0	0	0	0	0
Reduced v/c Ratio	0.96	1.06		1.03	0.90		0.81	1.09	0.59	1.07	0.68	0.46

Cycle Length: 140

Actuated Cycle Length: 140

Offset: 0 (0%), Referenced to phase 2:EBT and 6:WBT, Start of Green

Control Type: Actuated-Coordinated

Maximum v/c Ratio: 1.09 Intersection Signal Delay: 74.7

Intersection Capacity Utilization 98.7%

Intersection LOS: E ICU Level of Service F

Analysis Period (min) 15

~ Volume exceeds capacity, queue is theoretically infinite.

Queue shown is maximum after two cycles.

95th percentile volume exceeds capacity, queue may be longer.

Queue shown is maximum after two cycles.

Splits and Phases: 13: Oak Street & Worcester Rd



Part 4: 2030 PM Conditions

	۶	→	•	•	•	•	4	†	/	-	ļ	4
Lane Group	EBL	EBT	EBR	WBL	WBT	WBR	NBL	NBT	NBR	SBL	SBT	SBR
Lane Configurations	ሻሻ	ተ ተኈ			ተተተ	7	Ĭ		7	7	ર્ન	7
Traffic Volume (vph)	105	3140	10	0	2190	150	20	0	10	700	10	390
Future Volume (vph)	105	3140	10	0	2190	150	20	0	10	700	10	390
Satd. Flow (prot)	3255	4821	0	0	4821	1501	1678	0	1501	1594	1601	1501
Flt Permitted	0.950						0.150			0.950	0.954	
Satd. Flow (perm)	3255	4821	0	0	4821	1501	265	0	1501	1594	1601	1501
Satd. Flow (RTOR)												
Lane Group Flow (vph)	113	3380	0	0	2350	161	21	0	11	383	379	418
Turn Type	Prot	NA			NA	Perm	Perm		Perm	Perm	NA	Perm
Protected Phases	1	6			2						8	
Permitted Phases						2	4		2	8		8
Total Split (s)	11.0	93.0			82.0	82.0	38.0		82.0	38.0	38.0	38.0
Total Lost Time (s)	5.0	6.0			6.0	6.0	6.0		6.0	5.0	5.0	5.0
Act Effct Green (s)	6.0	87.0			76.0	76.0	32.0		76.0	33.0	33.0	33.0
Actuated g/C Ratio	0.05	0.66			0.58	0.58	0.24		0.58	0.25	0.25	0.25
v/c Ratio	0.76	1.06			0.84	0.19	0.33		0.01	0.96	0.94	1.11
Control Delay	91.6	56.0			26.1	13.6	57.0		11.7	83.5	80.4	123.2
Queue Delay	0.0	0.0			0.0	0.0	0.0		0.0	0.0	0.0	0.0
Total Delay	91.6	56.0			26.1	13.6	57.0		11.7	83.5	80.4	123.2
LOS	F	E			С	В	Е		В	F	F	F
Approach Delay		57.1			25.3			41.4			96.6	
Approach LOS		Е			С			D			F	
Queue Length 50th (ft)	50	~1149			572	61	15		4	338	333	~404
Queue Length 95th (ft)	#100	#1223			643	99	45		13	#550	#538	#610
Internal Link Dist (ft)		1018			585			187			263	
Turn Bay Length (ft)	400											
Base Capacity (vph)	149	3201			2796	870	64		870	401	403	378
Starvation Cap Reductn	0	0			0	0	0		0	0	0	0
Spillback Cap Reductn	0	0			0	0	0		0	0	0	0
Storage Cap Reductn	0	0			0	0	0		0	0	0	0
Reduced v/c Ratio	0.76	1.06			0.84	0.19	0.33		0.01	0.96	0.94	1.11

Cycle Length: 131

Actuated Cycle Length: 131

Control Type: Actuated-Uncoordinated

Maximum v/c Ratio: 1.11

Intersection Signal Delay: 52.4

Intersection LOS: D ICU Level of Service G

Intersection Capacity Utilization 101.3%


Analysis Period (min) 15

~ Volume exceeds capacity, queue is theoretically infinite. Queue shown is maximum after two cycles.

95th percentile volume exceeds capacity, queue may be longer.

Queue shown is maximum after two cycles.

Splits and Phases: 1: Driveway/California Ave & Worcester Rd



		-	•	•	•	~	~
Lane Group	EBU	EBT	EBR	WBL	WBT	NBL	NBR
Lane Configurations	Ð	^	7	ሻ	^	ሻሻ	
Traffic Volume (vph)	50	1740	430	200	1750	380	100
Future Volume (vph)	50	1740	430	200	1750	380	100
Satd. Flow (prot)	1678	3355	1501	1678	3355	3194	0
Flt Permitted	0.950			0.950		0.962	
Satd. Flow (perm)	1678	3355	1501	1678	3355	3194	0
Satd. Flow (RTOR)			*200				
Lane Group Flow (vph)	54	1867	461	215	1878	515	0
Turn Type	Prot	NA	pt+ov	Prot	NA	Prot	
Protected Phases	5	2	27	1	6	7	
Permitted Phases							
Total Split (s)	20.0	60.0		20.0	60.0	25.0	
Total Lost Time (s)	5.0	6.0		5.0	6.0	5.0	
Act Effct Green (s)	8.7	54.0	78.4	14.8	62.3	19.3	
Actuated g/C Ratio	0.08	0.52	0.75	0.14	0.60	0.19	
v/c Ratio	0.39	1.07	0.39	0.90	0.94	0.87	
Control Delay	52.7	70.4	3.4	83.0	31.3	57.7	
Queue Delay	0.0	0.0	0.0	0.0	0.0	0.0	
Total Delay	52.7	70.4	3.4	83.0	31.3	57.7	
LOS	D	Е	Α	F	С	E	
Approach Delay		57.0			36.6	57.7	
Approach LOS		Е			D	E	
Queue Length 50th (ft)	35	~742	44	144	603	173	
Queue Length 95th (ft)	73	#880	79	#281	#854	#258	
Internal Link Dist (ft)		1378			1287	306	
Turn Bay Length (ft)	400		400	300			
Base Capacity (vph)	241	1739	1186	241	2006	613	
Starvation Cap Reductn	0	0	0	0	0	0	
Spillback Cap Reductn	0	0	0	0	0	0	
Storage Cap Reductn	0	0	0	0	0	0	
Reduced v/c Ratio	0.22	1.07	0.39	0.89	0.94	0.84	

Cycle Length: 105

Actuated Cycle Length: 104.2

Control Type: Actuated-Uncoordinated

Maximum v/c Ratio: 1.07

Intersection Signal Delay: 48.5 Intersection Capacity Utilization 88.7% Intersection LOS: D

ICU Level of Service E

Analysis Period (min) 15

- * User Entered Value
- Volume exceeds capacity, queue is theoretically infinite.

Queue shown is maximum after two cycles.

95th percentile volume exceeds capacity, queue may be longer.

Queue shown is maximum after two cycles.

Splits and Phases: 2: Country Club Ln & Worcester Rd



		>	۶	→	74	•	-	Ļ	\	\mathbf{x}	4	•
Lane Group	EBU	EBL2	EBL	EBT	EBR	WBT	SBL2	SBL	SEL	SET	SER	NWL
Lane Configurations			Ä	^	7	^	ň	ň		4		7
Traffic Volume (vph)	35	60	0	1570	110	2035	130	220	180	135	35	160
Future Volume (vph)	35	60	0	1570	110	2035	130	220	180	135	35	160
Satd. Flow (prot)	0	0	1678	3355	1501	4821	1678	1678	0	1698	0	1678
Flt Permitted		*0.950	*0.950				0.950	0.950				
Satd. Flow (perm)	0	0	1678	3355	1501	4821	1678	1678	0	1741	0	1766
Satd. Flow (RTOR)												
Lane Group Flow (vph)	0	0	102	1684	118	2183	139	236	0	376	0	172
Turn Type	Prot	Prot	Perm	NA	Perm	NA	Prot	Prot	Perm	NA		Perm
Protected Phases	5	13		2		6	13	13		8		
Permitted Phases			2		2				8			4
Total Split (s)	25.0	25.0	85.0	85.0	85.0	85.0	25.0	25.0	35.0	35.0		35.0
Total Lost Time (s)			5.0	5.0	5.0	5.0	5.0	5.0		7.0		7.0
Act Effct Green (s)			80.2	80.2	80.2	80.2	20.1	20.1		28.1		28.1
Actuated g/C Ratio			0.54	0.54	0.54	0.54	0.13	0.13		0.19		0.19
v/c Ratio			0.11	0.93	0.15	0.84	0.62	1.05		1.15		0.52
Control Delay			18.5	42.6	19.0	33.5	74.6	133.1		107.7		61.9
Queue Delay			0.0	0.0	0.0	0.0	0.0	0.0		0.2		0.0
Total Delay			18.6	42.6	19.0	33.5	74.6	133.1		107.9		61.9
LOS			В	D	В	С	Е	F		F		Е
Approach Delay				39.9		33.5		111.4		107.9		
Approach LOS				D		С		F		F		
Queue Length 50th (ft)			45	729	52	598	125	~236		~372		147
Queue Length 95th (ft)			98	#1160	113	875	#236	#486		m#531		260
Internal Link Dist (ft)				646		691		163		96		
Turn Bay Length (ft)			400		400							300
Base Capacity (vph)			1185	2370	1060	2595	225	225		328		333
Starvation Cap Reductn			0	0	0	0	0	0		6		0
Spillback Cap Reductn			189	0	0	0	0	0		0		0
Storage Cap Reductn			0	0	0	0	0	0		0		0
Reduced v/c Ratio			0.10	0.71	0.11	0.84	0.62	1.05		1.17		0.52

Cycle Length: 190

Actuated Cycle Length: 149

Control Type: Actuated-Uncoordinated

Maximum v/c Ratio: 1.15

Intersection Signal Delay: 50.4 Intersection Capacity Utilization 116.6% Intersection LOS: D

ICU Level of Service H

Analysis Period (min) 15

- User Entered Value
- Volume exceeds capacity, queue is theoretically infinite.

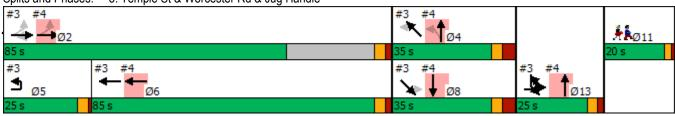
Queue shown is maximum after two cycles.

95th percentile volume exceeds capacity, queue may be longer.

Queue shown is maximum after two cycles.

Volume for 95th percentile queue is metered by upstream signal.

Splits and Phases: 3: Temple St & Worcester Rd & Jug Handle





Lane Group	NWT	NWR2	Ø11
Lane Configurations	1	TAVVILLE	211
Traffic Volume (vph)	180	70	
Future Volume (vph)	180	70	
	1692	0	
Satd. Flow (prot) Flt Permitted	1092	U	
	1692	0	
Satd. Flow (perm)	1092	0	
Satd. Flow (RTOR)	000	0	
Lane Group Flow (vph)	268	0	
Turn Type	NA		4.4
Protected Phases	4		11
Permitted Phases	05.0		00.0
Total Split (s)	35.0		20.0
Total Lost Time (s)	7.0		
Act Effct Green (s)	28.1		
Actuated g/C Ratio	0.19		
v/c Ratio	0.84		
Control Delay	81.5		
Queue Delay	8.3		
Total Delay	89.8		
LOS	F		
Approach Delay	78.9		
Approach LOS	Е		
Queue Length 50th (ft)	246		
Queue Length 95th (ft)	#473		
Internal Link Dist (ft)	704		
Turn Bay Length (ft)			
Base Capacity (vph)	318		
Starvation Cap Reductn	0		
Spillback Cap Reductn	30		
Storage Cap Reductn	0		
Reduced v/c Ratio	0.93		
Intersection Summary			

Seth Synchro 11 Report Page 4

	•	→	•	•	•	•	4	†	/	>	ļ	4
Lane Group	EBL	EBT	EBR	WBL	WBT	WBR	NBL	NBT	NBR	SBL	SBT	SBR
Lane Configurations		4			f)			4			î»	
Traffic Volume (vph)	10	0	60	0	25	85	15	225	0	0	290	10
Future Volume (vph)	10	0	60	0	25	85	15	225	0	0	290	10
Satd. Flow (prot)	0	1552	0	0	1582	0	0	1761	0	0	1757	0
Flt Permitted		0.963						*0.800				
Satd. Flow (perm)	0	1505	0	0	1582	0	0	1413	0	0	1757	0
Satd. Flow (RTOR)		69			91						1	
Lane Group Flow (vph)	0	75	0	0	118	0	0	257	0	0	322	0
Turn Type	Perm	NA			NA		custom	NA			NA	
Protected Phases		2			6			4 13			8	
Permitted Phases	2						4					
Total Split (s)	85.0	85.0			85.0		35.0				35.0	
Total Lost Time (s)		8.0			5.0						7.0	
Act Effct Green (s)		77.2			80.2			53.1			28.1	
Actuated g/C Ratio		0.52			0.54			0.36			0.19	
v/c Ratio		0.09			0.13			0.51			0.97	
Control Delay		5.6			6.1			20.4			101.7	
Queue Delay		0.1			0.0			15.9			21.1	
Total Delay		5.7			6.1			36.4			122.8	
LOS		Α			Α			D			F	
Approach Delay		5.7			6.1			36.4			122.8	
Approach LOS		Α			Α			D			F	
Queue Length 50th (ft)		3			11			65			303	
Queue Length 95th (ft)		35			52			m90			#594	
Internal Link Dist (ft)		1206			164			96			221	
Turn Bay Length (ft)												
Base Capacity (vph)		1054			893			503			332	
Starvation Cap Reductn		0			0			227			0	
Spillback Cap Reductn		442			0			0			25	
Storage Cap Reductn		0			0			0			0	
Reduced v/c Ratio		0.12			0.13			0.93			1.05	

Cycle Length: 190

Actuated Cycle Length: 149

Control Type: Actuated-Uncoordinated

Maximum v/c Ratio: 1.15

Intersection Signal Delay: 64.8
Intersection Capacity Utilization 48.4%

Intersection LOS: E ICU Level of Service A

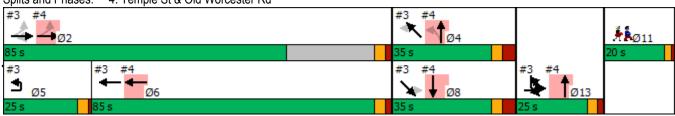
Analysis Period (min) 15

- * User Entered Value
- # 95th percentile volume exceeds capacity, queue may be longer.

Queue shown is maximum after two cycles.

m Volume for 95th percentile queue is metered by upstream signal.

Splits and Phases: 4: Temple St & Old Worcester Rd



	۶	-	•	•	←	•	•	†	/	-	↓	4
Lane Group	EBL	EBT	EBR	WBL	WBT	WBR	NBL	NBT	NBR	SBL	SBT	SBR
Lane Configurations	ሻ	ની	7					र्सी			€ 1₽	
Traffic Volume (vph)	360	31	251	0	0	0	29	913	34	135	621	351
Future Volume (vph)	360	31	251	0	0	0	29	913	34	135	621	351
Satd. Flow (prot)	1594	1611	1501	0	0	0	0	3335	0	0	3175	0
Flt Permitted	0.950	0.960						0.732			0.590	
Satd. Flow (perm)	1594	1611	1501	0	0	0	0	2444	0	0	1885	0
Satd. Flow (RTOR)												
Lane Group Flow (vph)	208	211	269	0	0	0	0	1047	0	0	1188	0
Turn Type	Split	NA	pt+ov				pm+pt	NA		Perm	NA	
Protected Phases	3	3	3 5				5	2			6 4	
Permitted Phases							2			6 4		
Total Split (s)	27.0	27.0					12.0	63.0				
Total Lost Time (s)	7.0	7.0						6.5				
Act Effct Green (s)	20.2	20.2	25.3					57.1			70.7	
Actuated g/C Ratio	0.15	0.15	0.19					0.43			0.53	
v/c Ratio	0.86	0.86	0.95					0.97			1.19	
Control Delay	87.3	87.5	83.0					57.3			108.5	
Queue Delay	52.5	51.8	0.0					41.8			0.0	
Total Delay	139.8	139.2	83.0					99.1			108.5	
LOS	F	F	F					F			F	
Approach Delay		117.4						99.1			108.5	
Approach LOS		F						F			F	
Queue Length 50th (ft)	168	170	151					332			~393	
Queue Length 95th (ft)	#396	#401	#417					#747			m#855	
Internal Link Dist (ft)		457			497			605			150	
Turn Bay Length (ft)	300		250									
Base Capacity (vph)	241	244	284					1084			1000	
Starvation Cap Reductn	0	0	0					0			0	
Spillback Cap Reductn	51	51	0					162			0	
Storage Cap Reductn	0	0	0					0			0	
Reduced v/c Ratio	1.09	1.09	0.95					1.14			1.19	

Cycle Length: 150

Actuated Cycle Length: 133.2

Control Type: Actuated-Uncoordinated

Maximum v/c Ratio: 1.19

Intersection Signal Delay: 107.2
Intersection Capacity Utilization 89.0%

Intersection LOS: F
ICU Level of Service E

Analysis Period (min) 15

Volume exceeds capacity, queue is theoretically infinite.


Queue shown is maximum after two cycles.

95th percentile volume exceeds capacity, queue may be longer.

Queue shown is maximum after two cycles.

m Volume for 95th percentile queue is metered by upstream signal.

Splits and Phases: 5: Main St/Edgell Rd & High St /High St



	۶	→	\rightarrow	•	←	•	1	†	/	-	ļ	4
Lane Group	EBL	EBT	EBR	WBL	WBT	WBR	NBL	NBT	NBR	SBL	SBT	SBR
Lane Configurations				16	1>		ሻ	↑			ħβ	
Traffic Volume (vph)	0	0	0	600	153	101	505	797	0	0	660	55
Future Volume (vph)	0	0	0	600	153	101	505	797	0	0	660	55
Satd. Flow (prot)	0	0	0	3255	1660	0	1678	1766	0	0	3315	0
Flt Permitted				0.950			0.182					
Satd. Flow (perm)	0	0	0	3255	1660	0	321	1766	0	0	3315	0
Satd. Flow (RTOR)												
Lane Group Flow (vph)	0	0	0	644	272	0	542	855	0	0	767	0
Turn Type				Split	NA		custom	NA			NA	
Protected Phases				4	4		53	23			6	
Permitted Phases							2					
Total Split (s)				32.0	32.0						51.0	
Total Lost Time (s)				6.0	6.0						6.5	
Act Effct Green (s)				26.3	26.3		78.8	84.4			45.0	
Actuated g/C Ratio				0.20	0.20		0.59	0.63			0.34	
v/c Ratio				1.00	0.83		1.16	0.76			0.69	
Control Delay				89.5	74.3		107.7	7.8			43.7	
Queue Delay				28.8	0.0		0.7	7.4			36.0	
Total Delay				118.4	74.3		108.4	15.1			79.7	
LOS				F	Е		F	В			Е	
Approach Delay					105.3			51.3			79.7	
Approach LOS					F			D			Е	
Queue Length 50th (ft)				258	203		~367	20			261	
Queue Length 95th (ft)				#504	#449		m#558	m86			443	
Internal Link Dist (ft)		271			808			150			421	
Turn Bay Length (ft)				500								
Base Capacity (vph)				641	327		467	1118			1119	
Starvation Cap Reductn				0	0		35	223			0	
Spillback Cap Reductn				50	0		0	0			396	
Storage Cap Reductn				0	0		0	0			0	
Reduced v/c Ratio				1.09	0.83		1.25	0.96			1.06	

Cycle Length: 150

Actuated Cycle Length: 133.2

Control Type: Actuated-Uncoordinated

Maximum v/c Ratio: 1.19

Intersection Signal Delay: 74.4 Intersection Capacity Utilization 82.5% Intersection LOS: E ICU Level of Service E

Analysis Period (min) 15

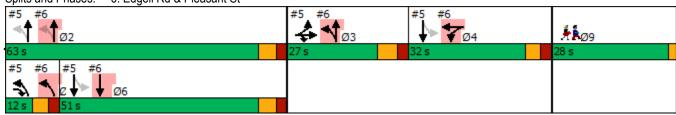
Volume exceeds capacity, queue is theoretically infinite.
 Queue shown is maximum after two cycles.

95th percentile volume exceeds capacity, queue may be longer.

Queue shown is maximum after two cycles.

m Volume for 95th percentile queue is metered by upstream signal.

Splits and Phases: 6: Edgell Rd & Pleasant St



	→	•	•	•	1	/					
Lane Group	EBT	EBR	WBL	WBT	NBL	NBR	Ø3	Ø4	Ø5	Ø10	
Lane Configurations	ተ ተኈ			ተተተ		77					
Traffic Volume (vph)	1750	35	0	2385	0	380					
Future Volume (vph)	1750	35	0	2385	0	380					
Satd. Flow (prot)	4807	0	0	4821	0	2642					
Flt Permitted											
Satd. Flow (perm)	4807	0	0	4821	0	2642					
Satd. Flow (RTOR)	2					873					
Lane Group Flow (vph)	1916	0	0	2559	0	408					
Turn Type	NA			NA		Prot					
Protected Phases	2			6		9	3	4	5	10	
Permitted Phases											
Total Split (s)	84.0			64.0		11.0	29.0	11.0	20.0	35.0	
Total Lost Time (s)	7.0			7.0		6.0					
Act Effct Green (s)	78.2			57.9		5.1					
Actuated g/C Ratio	0.59			0.44		0.04					
v/c Ratio	0.68			1.22		0.43					
Control Delay	22.9			120.6		1.5					
Queue Delay	0.2			0.2		0.3					
Total Delay	23.1			120.8		1.7					
LOS	С			F		Α					
Approach Delay	23.1			120.8	1.7						
Approach LOS	С			F	Α						
Queue Length 50th (ft)	331			~867		0					
Queue Length 95th (ft)	763		r	n#1084		0					
Internal Link Dist (ft)	422			244	416						
Turn Bay Length (ft)											
Base Capacity (vph)	2826			2098		940					
Starvation Cap Reductn	0			138		0					
Spillback Cap Reductn	203			0		147					
Storage Cap Reductn	0			0		0					
Reduced v/c Ratio	0.73			1.31		0.51					

Cycle Length: 170

Actuated Cycle Length: 133

Control Type: Actuated-Uncoordinated

Maximum v/c Ratio: 1.28

Intersection Signal Delay: 72.5

Intersection LOS: E ICU Level of Service B

Intersection Capacity Utilization 60.2%

Analysis Period (min) 15

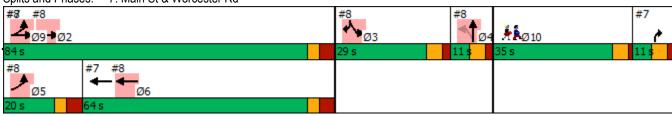
Volume exceeds capacity, queue is theoretically infinite.
 Queue shown is maximum after two cycles.

95th percentile volume exceeds capacity, queue may be longer.

Queue shown is maximum after two cycles.

m Volume for 95th percentile queue is metered by upstream signal.

Splits and Phases: 7: Main St & Worcester Rd



	۶	→	\rightarrow	•	←	•	1	†	/	-	ţ	4
Lane Group	EBL	EBT	EBR	WBL	WBT	WBR	NBL	NBT	NBR	SBL	SBT	SBR
Lane Configurations	ħ	ተተተ			ተተ _ጉ			4		ሻሻ		7
Traffic Volume (vph)	350	1815	0	0	2035	210	0	1	0	275	0	350
Future Volume (vph)	350	1815	0	0	2035	210	0	1	0	275	0	350
Satd. Flow (prot)	1678	4821	0	0	4754	0	0	1766	0	3255	0	1678
Flt Permitted	0.950									0.950		
Satd. Flow (perm)	1678	4821	0	0	4754	0	0	1766	0	3255	0	1678
Satd. Flow (RTOR)												
Lane Group Flow (vph)	376	1947	0	0	2408	0	0	1	0	295	0	376
Turn Type	Prot	NA			NA			NA		Prot		Prot
Protected Phases	59	29			6			4		3		3
Permitted Phases							4					
Total Split (s)					64.0		11.0	11.0		29.0		29.0
Total Lost Time (s)					7.0			6.0		6.0		6.0
Act Effct Green (s)	24.4	89.4			57.9			5.1		23.4		23.4
Actuated g/C Ratio	0.18	0.67			0.44			0.04		0.18		0.18
v/c Ratio	1.22	0.60			1.16			0.01		0.52		1.28
Control Delay	180.1	5.2			114.0			71.0		55.6		191.7
Queue Delay	1.1	0.0			0.5			0.0		0.0		1.3
Total Delay	181.2	5.3			114.6			71.0		55.6		193.0
LOS	F	Α			F			Е		E		F
Approach Delay		33.7			114.6			71.0			132.6	
Approach LOS		С			F			Е			F	
Queue Length 50th (ft)	~345	63			~803			1		110		~367
Queue Length 95th (ft)	#799	151			#1428			9		217		#818
Internal Link Dist (ft)		244			273			196			695	
Turn Bay Length (ft)												200
Base Capacity (vph)	307	3239			2069			67		571		294
Starvation Cap Reductn	26	112			0			0		0		0
Spillback Cap Reductn	0	0			362			0		0		29
Storage Cap Reductn	0	0			0			0		0		0
Reduced v/c Ratio	1.34	0.62			1.41			0.01		0.52		1.42

Cycle Length: 170

Actuated Cycle Length: 133

Control Type: Actuated-Uncoordinated

Maximum v/c Ratio: 1.28

Intersection Signal Delay: 82.0
Intersection Capacity Utilization 95.0%

Intersection LOS: F
ICU Level of Service F

Analysis Period (min) 15

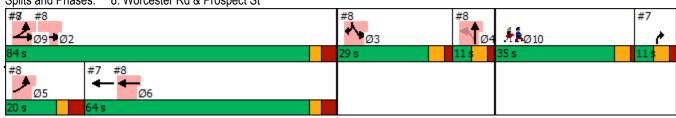
Volume exceeds capacity, queue is theoretically infinite.

Queue shown is maximum after two cycles.

95th percentile volume exceeds capacity, queue may be longer.

Queue shown is maximum after two cycles.

Splits and Phases: 8: Worcester Rd & Prospect St



	•	→	\rightarrow	•	←	•	•	†	/	>	ļ	4
Lane Group	EBL	EBT	EBR	WBL	WBT	WBR	NBL	NBT	NBR	SBL	SBT	SBR
Lane Configurations	ሻሻ	↑ ↑		44	ተ ተኈ		ň	4		14.54		7
Traffic Volume (vph)	380	1670	15	140	1790	215	80	0	45	220	0	185
Future Volume (vph)	380	1670	15	140	1790	215	80	0	45	220	0	185
Satd. Flow (prot)	3255	4816	0	3255	4744	0	1594	1470	0	3255	0	1501
Flt Permitted	0.950			0.950			0.950	0.988		0.713		
Satd. Flow (perm)	3255	4816	0	3255	4744	0	1594	1470	0	2443	0	1501
Satd. Flow (RTOR)												
Lane Group Flow (vph)	408	1808	0	150	2152	0	70	64	0	236	0	198
Turn Type	Prot	NA		Prot	NA		Perm	NA		Perm		Perm
Protected Phases	5	2		1	6			8				
Permitted Phases							8			4		4
Total Split (s)	22.0	44.0		15.0	37.0		21.0	21.0		21.0		21.0
Total Lost Time (s)	7.5	6.0		7.5	6.0		6.0	6.0		6.0		6.0
Act Effct Green (s)	19.8	63.9		9.6	53.7		15.0	15.0		15.0		15.0
Actuated g/C Ratio	0.17	0.56		0.08	0.47		0.13	0.13		0.13		0.13
v/c Ratio	0.73	0.68		0.56	0.97		0.34	0.34		0.74		1.02
Control Delay	53.9	22.1		59.1	43.9		50.6	50.9		63.2		118.6
Queue Delay	0.0	0.0		0.0	0.0		0.0	0.0		0.0		0.0
Total Delay	53.9	22.1		59.1	43.9		50.6	50.9		63.2		118.6
LOS	D	С		Е	D		D	D		Е		F
Approach Delay		28.0			44.9			50.7			88.5	
Approach LOS		С			D			D			F	
Queue Length 50th (ft)	145	289		55	503		50	46		88		~151
Queue Length 95th (ft)	#262	#668		#104	#950		98	93		#142		#304
Internal Link Dist (ft)		865			3810			474			672	
Turn Bay Length (ft)	500			300			250			300		
Base Capacity (vph)	560	2677		270	2215		207	191		318		195
Starvation Cap Reductn	0	0		0	0		0	0		0		0
Spillback Cap Reductn	0	0		0	0		0	0		0		0
Storage Cap Reductn	0	0		0	0		0	0		0		0
Reduced v/c Ratio	0.73	0.68		0.56	0.97		0.34	0.34		0.74		1.02

Cycle Length: 115

Actuated Cycle Length: 115

Offset: 12 (10%), Referenced to phase 2:EBT and 6:WBT, Start of Green

Control Type: Actuated-Coordinated

Maximum v/c Ratio: 1.02

Intersection Signal Delay: 41.4

Intersection Capacity Utilization 79.4%

Intersection LOS: D
ICU Level of Service D

Analysis Period (min) 15

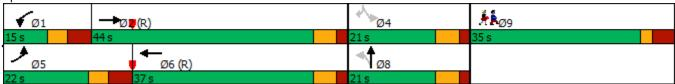
Volume exceeds capacity, queue is theoretically infinite.

Queue shown is maximum after two cycles.

95th percentile volume exceeds capacity, queue may be longer.

Queue shown is maximum after two cycles.

Splits and Phases: 12: Worcester Rd



	•	→	•	•	←	•	•	†	/	>	ļ	4
Lane Group	EBL	EBT	EBR	WBL	WBT	WBR	NBL	NBT	NBR	SBL	SBT	SBR
Lane Configurations	ሻ	ተተኈ		ሻ	ተተኈ		ሻ	^	7	ሻ	†	7
Traffic Volume (vph)	185	1520	135	160	1800	190	270	190	80	190	230	245
Future Volume (vph)	185	1520	135	160	1800	190	270	190	80	190	230	245
Satd. Flow (prot)	1678	4763	0	1678	4754	0	1678	1766	1501	1678	1766	1501
Flt Permitted	0.950			0.950			0.950			0.950		
Satd. Flow (perm)	1678	4763	0	1678	4754	0	1678	1766	1501	1678	1766	1501
Satd. Flow (RTOR)												
Lane Group Flow (vph)	198	1776	0	172	2135	0	290	204	86	204	247	263
Turn Type	Prot	NA		Prot	NA		Prot	NA	Perm	Prot	NA	Perm
Protected Phases	5	2		1	6		3	8		7	4	
Permitted Phases									8			4
Total Split (s)	20.0	53.0		20.0	53.0		23.0	24.0	24.0	23.0	24.0	24.0
Total Lost Time (s)	6.0	6.0		6.0	6.0		6.0	6.0	6.0	6.0	6.0	6.0
Act Effct Green (s)	14.0	47.2		13.8	47.0		17.0	18.5	18.5	16.5	18.0	18.0
Actuated g/C Ratio	0.12	0.39		0.12	0.39		0.14	0.15	0.15	0.14	0.15	0.15
v/c Ratio	1.02	0.95		0.89	1.15		1.22	0.75	0.37	0.89	0.94	1.17
Control Delay	121.2	47.4		94.5	107.5		175.7	66.9	51.2	87.2	92.0	158.1
Queue Delay	0.0	0.0		0.0	0.0		0.0	0.0	0.0	0.0	0.0	0.0
Total Delay	121.2	47.4		94.5	107.5		175.7	66.9	51.2	87.2	92.0	158.1
LOS	F	D		F	F		F	Е	D	F	F	F
Approach Delay		54.8			106.5			119.0			115.0	
Approach LOS		D			F			F			F	
Queue Length 50th (ft)	~158	483		133	~710		~276	154	61	157	191	~243
Queue Length 95th (ft)	#314	#594		#263	#805		#452	#270	114	#292	#351	#412
Internal Link Dist (ft)		351			574			601			628	
Turn Bay Length (ft)	400			400			300		300	300		300
Base Capacity (vph)	195	1871		195	1861		237	271	231	237	264	225
Starvation Cap Reductn	0	0		0	0		0	0	0	0	0	0
Spillback Cap Reductn	0	0		0	0		0	0	0	0	0	0
Storage Cap Reductn	0	0		0	0		0	0	0	0	0	0
Reduced v/c Ratio	1.02	0.95		0.88	1.15		1.22	0.75	0.37	0.86	0.94	1.17

Cycle Length: 120

Actuated Cycle Length: 120

Control Type: Actuated-Uncoordinated

Maximum v/c Ratio: 1.22

Intersection Signal Delay: 90.6
Intersection Capacity Utilization 98.6%


Intersection LOS: F
ICU Level of Service F

Analysis Period (min) 15

- Volume exceeds capacity, queue is theoretically infinite.
 - Queue shown is maximum after two cycles.
- # 95th percentile volume exceeds capacity, queue may be longer.

Queue shown is maximum after two cycles.

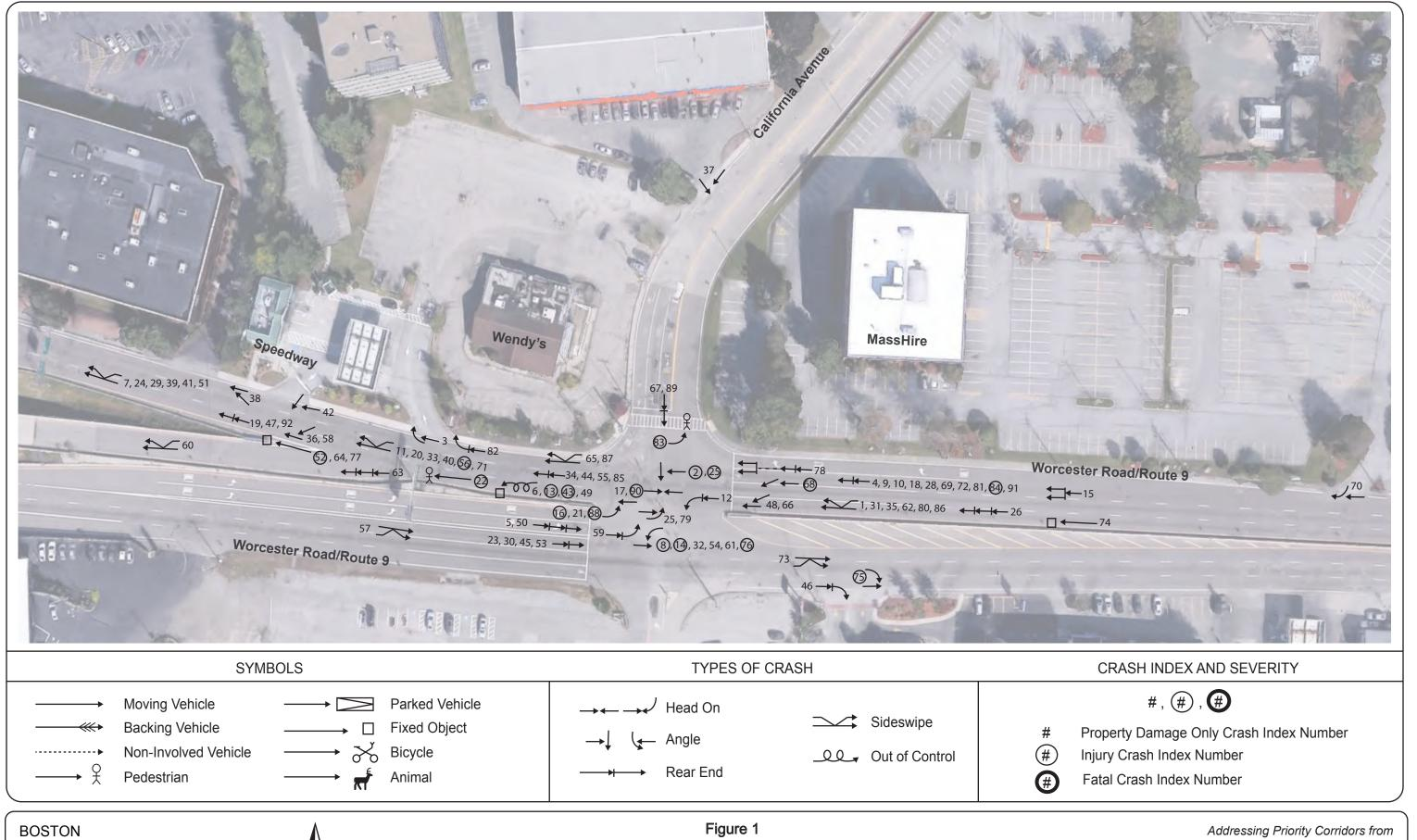
Splits and Phases: 13: Oak Street & Worcester Rd



Appendix E: Traffic Safety Data

1. Collision Diagrams

Part 1: Collision Diagrams



BOSTON REGION MPO



Figure 1
Collision Diagram 2015–19
Route 9 and California Avenue

Addressing Priority Corridors from the LRTP Needs Assessment: Route 9 in Framingham and Natick

Table 1 Crash Lookup: California Avenue at Route 9 MassDOT Crash Data 2015-2019

Index	Crash Date	Day	Time	Peak Hour	# Veh	# Injured	Crash Severity	Manner of Collision	Road Surface Conditions	Ambient Light Conditions	Weather Conditions	Vehicle Actions Prior to Crash	Most Harmful Event	Driver Contributing Code
1	01/18/2015	Sun	5:53 PM	Off-peak		2 0	Property damage only	Sideswipe, same direction	Wet	Dark - lighted roadway		Travelling straight ahead / Overtaking/passing	Collision with motor vehicle in traffic	No improper driving / Failure to keep in proper lane or running off road
2	01/22/2015	Thu	11:42 PM	Off-peak		2 2	2 Incapacitating	Angle	Dry	Dark - lighted roadway	Clear / Cloudy	Travelling straight ahead / Turning left	Collision with motor vehicle in traffic	Operating vehicle in erratic, reckless, careless, negligent or aggressive manner / No improper driving
3	02/20/2015		7:21 PM	Off-peak				Sideswipe, same direction	Dry	Dark - lighted roadway		Travelling straight ahead / Turning right		No improper driving / Other improper action
4	02/21/2015	Sat	2:54 PM	Off-peak		2 (Property damage	Rear-end	Snow	Daylight		Slowing or stopped in traffic / Travelling straight ahead	Collision with motor vehicle in traffic	No improper driving / Followed too closely
5	02/22/2015			Off-peak			Property damage only	Rear-end	Wet	Daylight		Slowing or stopped in traffic / Travelling straight ahead	Collision with ditch / Collision with motor vehicle in traffic	Inattention / Distracted / No improper driving
6	03/05/2015		3:15 AM	Off-peak			Property damage	Single vehicle crash	Sand, mud, dirt, oil, gravel	Dark - unlit roadway	,	Travelling straight ahead	Collision with motor vehicle in traffic	Unknown
7	03/17/2015	Tue	12:43 PM	Off-peak		2 (Property damage only	Sideswipe, same direction	Dry	Daylight	Cloudy	Travelling straight ahead / Turning left	Collision with motor vehicle in traffic	No improper driving
8	03/18/2015	Wed	7:53 AM	Peak		2 2	Non-incapacitating	Angle	Dry	Daylight	Clear	Making U-turn / Travelling straight ahead	Collision with motor vehicle in traffic	Made an improper turn / No improper driving
9	04/15/2015	Wed	1:17 PM	Off-peak		2 1	Possible	Rear-end	Dry	Daylight		Slowing or stopped in traffic / Travelling straight ahead	Collision with motor vehicle in traffic	No improper driving / Inattention
10	04/18/2015	Sat	11:21 AM	Off-peak		2 0	Property damage only	Rear-end	Dry	Daylight		Slowing or stopped in traffic / Travelling straight ahead	Collision with motor vehicle in traffic	No improper driving / Inattention
11	06/06/2015	Sat	7:40 PM	Off-peak		1 (Property damage only	Sideswipe, same direction	Dry	Daylight	Clear	Travelling straight ahead	Collision with motor vehicle in traffic	No improper driving
12	06/21/2015	Sun	12:20 PM	Off-peak		2 0	Property damage only	Rear-end	Wet	Daylight		Slowing or stopped in traffic / Travelling straight ahead	Collision with motor vehicle in traffic	Unknown / Disregarded traffic signs, signals, road markings / Made an improper turn
13	07/05/2015	Sun	1:49 AM	Off-peak		1 1	Non-incapacitating	Single vehicle crash	Dry	Dark - lighted roadway	Clear	Travelling straight ahead	Collision with guardrail	Fatigued/asleep / Failure to keep in proper lane or running off road
14	07/13/2015	Mon	8:47 AM	Peak		2 4	Non-incapacitating	Angle	Dry	Daylight	Clear	Travelling straight ahead / Turning left	Collision with motor vehicle in traffic	No improper driving / Disregarded traffic signs, signals, road markings / Made an improper turn
15	07/23/2015	Thu	10:26 PM	Off-peak		3 1	Possible	Rear-end	Dry	Dark - lighted roadway		Slowing or stopped in traffic / Travelling straight ahead	Collision with parked motor vehicle / Collision with motor vehicle in traffic	No improper driving / Driving too fast for conditions
16	07/29/2015	Wed	1:20 AM	Off-peak		2 1	Non-incapacitating	Anale	Dry	Dark - lighted roadway	Clear	Travelling straight ahead / Turning left	Collision with motor vehicle in traffic	Operating vehicle in erratic, reckless, careless, negligent or aggressive manner / No improper driving
17	08/17/2015		12:00 AM				Property damage	Head-on	Dry	Daylight		Travelling straight ahead	Reported but invalid / Collision with motor vehicle in traffic	No improper driving
18	10/23/2015		8:24 PM	Off-peak			Property damage	Rear-end	Dry	Dark - lighted roadway		Travelling straight ahead / Changing lanes	Collision with motor vehicle in traffic	No improper driving / Failure to keep in proper lane or running off road
19	10/29/2015			Peak				Rear-end	Dry	Dusk		Slowing or stopped in traffic / Travelling straight ahead	Collision with motor vehicle in traffic	Distracted / No improper driving
20	11/13/2015		6:25 PM	Peak			Property damage	Sideswipe, same direction	Dry	Dark - lighted roadway		Travelling straight ahead / Changing lanes	Collision with motor vehicle in traffic	No improper driving / Inattention
21	12/01/2015			Off-peak		2 0	Property damage only	Angle	Dry	Dark - lighted roadway		Slowing or stopped in traffic / Travelling straight ahead	Collision with motor vehicle in traffic	Disregarded traffic signs, signals, road markings / No improper driving

Table 1 Crash Lookup: California Avenue at Route 9 MassDOT Crash Data 2015-2019

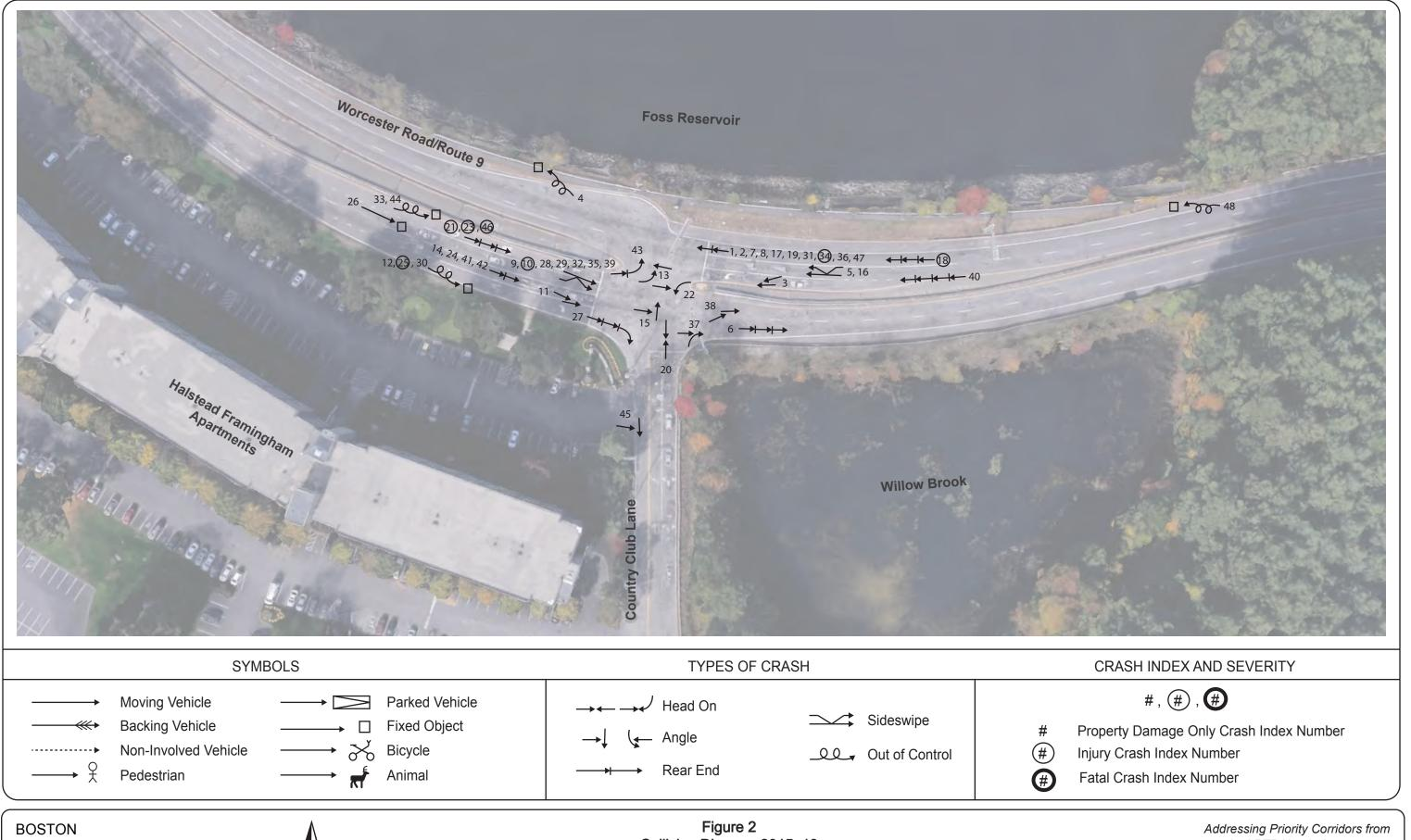
22												
22	01/04/2016	Mon 5:08 PM	Peak	1	2 Incapacitating Property damage	Unknown	Dry	Dusk	Clear	Travelling straight ahead	Collision with pedestrian Collision with motor	Unknown
23	01/13/2016	Wed 5:26 PM	Peak	2	only	Rear-end	Dry	Dark - lighted roadway	Clear	Slowing or stopped in traffic	vehicle in traffic	Unknown
24	00/00/0040	Mar. 4:40 DM	DI.		Property damage	Sideswipe, same	Des	D. P. L.	Observ	Travelling straight shoot	Collision with motor	
	02/22/2016	Mon 4:40 PM	Peak	2	0 only Property damage	direction	Dry	Daylight	Clear	Travelling straight ahead	vehicle in traffic Collision with motor	Unknown
25	03/04/2016	Fri 1:01 PM	Off-peak	2	0 only	Angle	Dry	Daylight	Cloudy	Turning left	vehicle in traffic	Unknown
26	03/12/2016	Sat 6:25 PM	Off-peak	2	Property damage only	Door and	Dmr	Dark - lighted roadway	Clear	Travelling straight ahead	Collision with motor vehicle in traffic	No impressor driving
	03/12/2016	Sat 6.25 PW	Оп-реак	3	Offiny	Rear-end	Dry	Dark - lighted roadway	Clear	Travelling Straight ahead	Collision with motor	No improper driving
27	03/13/2016	Sun 3:55 PM	Off-peak	2	1 Non-incapacitating	Angle	Dry	Daylight	Clear	Travelling straight ahead	vehicle in traffic	Unknown
28					Property damage					Slowing or stopped in traffic /	Collision with motor	No improper driving / Inattention /
20	04/14/2016	Thu 5:50 PM	Peak	2	0 only	Rear-end	Dry	Daylight	Clear	Travelling straight ahead	vehicle in traffic	Glare
					Dranarty damage	Cidoquino como				Travelling straight shood /	Collinian with mater	
29	04/19/2016	Tue 12:38 PM	Off-peak	2	Property damage 0 only	Sideswipe, same direction	Dry	Daylight	Clear	Travelling straight ahead / Changing lanes	Collision with motor vehicle in traffic	Unknown
								, ,				
30	05/01/2016	Sun 2:29 PM	Off-peak	2	Property damage only	Rear-end	Dry	Daylight	Cloudy	Slowing or stopped in traffic / Travelling straight ahead	Collision with motor vehicle in traffic	Unknown
24	03/01/2010	Our 2.23 1 W	Оп-рсак		Property damage	Sideswipe, same	Diy	Daylight	Oloudy	Travelling straight ahead / Turning		Olikilowii
31	05/13/2016	Fri 3:58 PM	Peak	2	0 only	direction	Dry	Daylight	Cloudy	left	vehicle in traffic	Unknown
32	05/19/2016	Thu 6:53 PM	Off-peak	2	Property damage o only	Angle	Dry	Daylight	Clear	Travelling straight ahead / Turning left	vehicle in traffic	Unknown
	00/10/2010	1110 0100 1 111	on poun		,				0.00.			
33	05/00/0046	Sun 7:19 PM	Off-peak		Property damage only	Sideswipe, same direction	Dm/	Davlight	Clear	Travelling straight ahead / Changing lanes	Collision with motor vehicle in traffic	No improper driving / Other improper action
	05/22/2016	Sull 7.19 PW	Оп-реак	2	Property damage	direction	Dry	Daylight	Clear	Changing lanes	Collision with motor	action
34	05/30/2016	Mon 8:09 PM	Off-peak	2	0 only	Rear-end	Dry	Dusk	Clear	Travelling straight ahead	vehicle in traffic	No improper driving
35					Property damage	Sideswipe, same				Travelling straight ahead /	Collision with motor	No improper driving / Failure to keep
35	06/02/2016	Thu 3:28 PM	Off-peak	2	only	direction	Dry	Daylight	Clear	Changing lanes	vehicle in traffic	in proper lane or running off road
36	00/44/0040	T 7.40 D14	0" 1		Property damage			B # 11		Travelling straight ahead / Turning		Exceeded authorized speed limit /
	06/14/2016	Tue 7:18 PM	Off-peak	2	0 only Property damage	Angle	Dry	Daylight	Clear	left Travelling straight ahead / Turning	vehicle in traffic Collision with motor	Failed to yield right of way Failed to yield right of way / No
37	07/09/2016	Sat 2:31 PM	Off-peak	2	0 only	Angle	Dry	Daylight	Cloudy	left	vehicle in traffic	improper driving
38	07/19/2016	Tue 5:57 PM	Peak	2	Property damage 0 only	Angle	Dry	Daylight	Clear	Travelling straight ahead / Turning left	Collision with motor vehicle in traffic	Unknown
	07/19/2010	Tue 5.57 FIVI	reak	2	Orny	Aligie	Ыу	Daylight	Cleal		vernole in traine	Olikilowii
39					Property damage	Sideswipe, same				Travelling straight ahead /	Collision with motor	
	07/23/2016	Sat 1:01 PM	Off-peak	2	0 only	direction	Dry	Daylight	Clear	Changing lanes	vehicle in traffic Collision with motor	Unknown
40					Property damage					Unknown / Travelling straight	vehicle in traffic /	
	08/06/2016	Sat 4:55 PM	Off-peak	2	0 only	direction Sideswipe, same	Dry	Daylight	Clear	ahead	Unknown Collision with motor	Unknown
41	08/24/2016	Wed 12:45 PM	Off-peak	2	Property damage only	direction	Dry	Daylight	Clear	Changing lanes / Unknown	vehicle in traffic	Unknown
											Collision with motor	
42					Property damage					Travelling straight ahead /	vehicle in traffic / Collision with median	Disregarded traffic signs, signals, road markings / Failed to yield right of
	11/05/2016	Sat 6:44 AM	Off-peak	2	0 only	Angle	Dry	Dawn	Clear	Changing lanes	barrier	way / No improper driving
43	44/07/0040	0 40 50 414	0.00		4 Non inconscitating	Cingle vehicle graph	Des	Dark lighted readway	Olara	Travelling straight shoot	Collision with median	Halaman
	11/27/2016	Sun 12:50 AM	Оп-реак		T Non-incapacitating	Single vehicle crash	Dry	Dark - lighted roadway	Clear	Travelling straight ahead	barrier Collision with parked	Unknown
44											motor vehicle / Collision	
	12/11/2016	Sun 10:30 AM	Off-neak	2	Property damage 0 only	Rear-end	Dry	Daylight	Clear	Slowing or stopped in traffic / Travelling straight ahead	with motor vehicle in traffic	Failure to keep in proper lane or running off road / Unknown
	12/11/2010	Juli 10.30 AIVI	OII-peak		o only	rtodi-criu	Di y	Daylight	Olcai	aroming otrangite unload	Collision with utility pole /	· ·
45	40/40/2046	M	D. d.		Property damage	D	NA - 1	Dork lighted reading.		Travalling atraight sheed	Collision with motor	No improper driving / Followed too
	12/12/2016	Mon 6:10 PM	Peak	2	0 only Property damage	Rear-end	Wet	Dark - lighted roadway	Cloudy	Travelling straight ahead Travelling straight ahead / Turning	vehicle in traffic Collision with motor	Closely Driving too fast for conditions /
46	01/06/2017	Fri 8:55 AM	Peak	2	0 only	Rear-end	Wet	Daylight	Snow	right	vehicle in traffic	Followed too closely

Table 1 Crash Lookup: California Avenue at Route 9 MassDOT Crash Data 2015-2019

47	01/09/2017	Mon 9:20 AM	Peak	2	Property damage 0 only	Rear-end	Dry	Daylight	Clear	Slowing or stopped in traffic / Travelling straight ahead	Collision with motor vehicle in traffic	Unknown
48										Travelling straight ahead /	Collision with motor	
	02/04/2017	Sat 1:38 PM	Off-peak	2	1 Possible	Angle	Dry	Daylight	Clear	Changing lanes	vehicle in traffic	Unknown
49	02/09/2017	Thu 2:30 AM	Off-peak	1	Property damage 0 only	Single vehicle crash	Dry	Dark - lighted roadway	Clear	Travelling straight ahead	Collision with motor vehicle in traffic	Unknown
50					Property damage					Slowing or stopped in traffic /	Collision with motor	
30	02/14/2017	Tue 2:00 PM	Off-peak	3	0 only	Rear-end	Dry	Daylight	Clear	Travelling straight ahead	vehicle in traffic	Unknown
51	02/17/2017	Fri 8:16 PM	Off-peak	2	Property damage only	Sideswipe, same direction	Sand, mud, dirt, oil, gravel	Daylight	Clear	Travelling straight ahead	Collision with motor vehicle in traffic	Unknown
52	02/19/2017	Sun 7:08 PM	Off-peak	1	1 Incapacitating	Single vehicle crash	Dry	Dark - lighted roadway	Clear	Travelling straight ahead	Collision with median barrier	Unknown
53	00/04/0047	10/24 5:40 004			Property damage o only			Davis		Slowing or stopped in traffic	Collision with motor vehicle in traffic	Halmania
	03/01/2017	Wed 5:42 AM	Off-peak	2	Offiny	Rear-end	Wet	Dawn	Rain	Slowing of Stopped in traffic	verilcie in tranic	Unknown
54	06/08/2017	Thu 9:41 PM	Off-peak	2	1 Possible	Angle	Dry	Dark - lighted roadway	Clear	Making U-turn / Travelling straight ahead	Collision with motor vehicle in traffic	Made an improper turn / Failed to yield right of way
55					Property damage					Slowing or stopped in traffic /	Collision with motor	
	06/17/2017	Sat 10:57 AM	Off-peak	2	0 only	Rear-end	Water (standing, moving)	Daylight	Cloudy	Travelling straight ahead	vehicle in traffic	Unknown
56						Sideswipe, same				Travelling straight ahead /	Collision with motor	Failure to keep in proper lane or running off road / Other improper
	07/02/2017	Sun 8:47 PM	Off-peak	2	1 Non-incapacitating	direction Sideswipe, same	Dry	Dusk	Cloudy / Unknown	Changing lanes Travelling straight ahead / Turning	vehicle in traffic Collision with motor	action
57	07/12/2017	Wed 8:38 PM	Off-peak	3	3 Non-incapacitating		Wet	Dark - lighted roadway	Cloudy / Rain	left	vehicle in traffic	Unknown
58	07/30/2017	Sun 1:55 PM	Off-peak	2	Property damage 0 only	Angle	Dry	Daylight	Clear	Travelling straight ahead / Turning left	Collision with motor vehicle in traffic	Unknown
59					Property damage						Collision with motor	No improper driving / Followed too
33	09/29/2017	Fri 7:22 AM	Peak	2	0 only	Rear-end	Dry	Daylight	Clear	Travelling straight ahead	vehicle in traffic	closely
60	10/03/2017	Tue 9:05 AM	Peak	2	Property damage o only	Sideswipe, same direction	Dry	Daylight	Clear	Travelling straight ahead / Changing lanes	Collision with motor vehicle in traffic	No improper driving / Other improper action
61					Property damage					Travelling straight ahead / Turning	Collision with motor	Disregarded traffic signs, signals,
	10/04/2017	Wed 6:44 PM	Off-peak	2	only	Angle	Dry	Dark - lighted roadway	Clear	left	vehicle in traffic	road markings / No improper driving
62					Property damage	Sideswipe, same				Unknown / Travelling straight	Collision with motor	
-	10/06/2017	Fri 8:32 PM	Off-peak	2	0 only	direction	Dry	Dark - lighted roadway	Clear		vehicle in traffic	Unknown
63					Property damage					Slowing or stopped in traffic /	Collision with motor	Unknown / No improper driving /
	10/31/2017	Tue 7:49 AM	Peak	3	0 only Property damage	Rear-end	Dry	Daylight	Clear	Travelling straight ahead	vehicle in traffic Collision with median	Followed too closely
64	01/04/2018	Thu 4:13 PM	Peak	1	0 only	Single vehicle crash	Snow	Dusk	Rain / Snow	Travelling straight ahead	barrier	Unknown
65	01/12/2018	Fri 6:49 PM	Off-peak	2	Property damage	Sideswipe, same direction	Wet	Dark - lighted roadway	Rain / Fog, smog, smoke	Travelling straight ahead / Turning right	Collision with motor vehicle in traffic	Disregarded traffic signs, signals, road markings / No improper driving
		3.101.31	p 36									Failure to keep in proper lane or
66	01/19/2018	Fri 11:23 PM	Off month	2	Property damage 0 only	Anglo	Sand, mud, dirt, oil, gravel	Dark - lighted roadway	Clear	Travelling straight ahead / Turning left	Collision with motor vehicle in traffic	running off road / Over- correcting/over-steering) / No improper driving
67			·	2	Property damage	Angle		Dark - lighted roadway	Clear		Collision with motor	
67	01/27/2018	Sat 9:04 AM	Off-peak	2	0 only	Rear-end	Dry	Daylight	Clear	Turning left	vehicle in traffic	Unknown
68	03/02/2018	Fri 9:28 AM	Peak	2	1 Non-incapacitating	Angle	Wet	Daylight	Rain	Entering traffic lane / Travelling straight ahead	Collision with motor vehicle in traffic	Failed to yield right of way / No improper driving
60					Property damage					Slowing or stopped in traffic /	Collision with motor	
69	03/06/2018	Tue 8:40 AM	Peak	2	0 only	Rear-end	Dry	Daylight	Clear		vehicle in traffic	No improper driving / Unknown
70					Property damage					Entering traffic lane / Travelling	Collision with motor	Failed to yield right of way / No
70	04/05/2018	Thu 11:39 AM	Off-peak	2	0 only	Angle	Dry	Daylight	Clear		vehicle in traffic	improper driving

Table 1 Crash Lookup: California Avenue at Route 9 MassDOT Crash Data 2015-2019

71	04/06/2018	Fri 7:33 AM	Peak	2	Property damage 0 only	Sideswipe, same direction	Dry	Daylight	Clear	Travelling straight ahead / Changing lanes	Collision with motor vehicle in traffic	No improper driving / Followed too closely
72	04/08/2018	Sun 10:15 PM	Off-peak	2	Property damage 0 only	Rear-end	Dry	Dark - lighted roadway	Clear	Slowing or stopped in traffic / Travelling straight ahead	Collision with motor vehicle in traffic	No improper driving
73	04/15/2018	Sun 10:47 AM	Off-peak	2	Property damage 0 only	Sideswipe, same direction	Wet	Daylight	Rain	Travelling straight ahead / Changing lanes	Collision with motor vehicle in traffic	Failed to yield right of way / No improper driving
74	05/08/2018	Tue 3:50 PM	Peak	1	Property damage only	Single vehicle crash	Dry	Daylight	Clear	Travelling straight ahead	Collision with unknown movable object	Unknown
75	05/10/2018	Thu 12:25 PM	Off-peak	2	1 Non-incapacitating	Angle	Dry	Daylight	Clear	Travelling straight ahead / Changing lanes	Collision with motor vehicle in traffic	Failed to yield right of way / No improper driving
76	07/12/2018	Thu 1:38 PM	Off-peak	2	2 Non-incapacitating Property damage	Angle	Dry	Daylight	Clear	Making U-turn / Travelling straight ahead	Collision with motor vehicle in traffic Collision with median	Disregarded traffic signs, signals, road markings / No improper driving
77	07/22/2018	Sun 3:03 AM	Off-peak	1	only	Single vehicle crash	Dry	Dark - lighted roadway	Clear	Travelling straight ahead	barrier	Unknown
78	08/16/2018	Thu 11:55 AM	Off-peak	4	Property damage 0 only	Angle	Dry	Daylight	Clear	Slowing or stopped in traffic / Changing lanes	Collision with motor vehicle in traffic	Inattention / No improper driving / No improper driving
79	09/11/2018	Tue 8:42 AM	Peak	2	Property damage 0 only	Angle	Dry	Daylight	Cloudy	Travelling straight ahead / Turning left	Collision with motor vehicle in traffic	No improper driving / Failure to keep in proper lane or running off road
80	12/10/2018	Mon 9:23 AM	Peak	2	Property damage only	Sideswipe, same direction	Dry	Daylight	Clear	Travelling straight ahead / Changing lanes	Collision with motor vehicle in traffic	Unknown
81					Property damage					Slowing or stopped in traffic /	Collision with motor	
	02/01/2019	Fri 11:09 AM	Off-peak	2	0 only Property damage	Rear-end	Dry	Daylight	Clear	Travelling straight ahead Travelling straight ahead / Turning	vehicle in traffic Collision with motor	No improper driving / Unknown
82	02/06/2019	Wed 2:36 PM	Off-peak	2	0 only	Rear-end	Dry	Daylight	Clear	right	vehicle in traffic	Unknown
83	05/12/2019	Sun 12:41 PM	Off-peak	1	1 Non-incapacitating	Single vehicle crash	Wet	Daylight	Rain	Turning left	Collision with pedestrian	No improper driving
84	05/21/2019	Tue 12:14 PM	Off-neak	2	1 Non-incapacitating	Rear-end	Dry	Daylight	Clear	Travelling straight ahead	Collision with motor vehicle in traffic	No improper driving / Followed too closely
85					Property damage						Collision with motor	
	05/31/2019	Fri 3:12 PM	Off-peak	2	0 only	Rear-end	Dry	Daylight	Clear	Travelling straight ahead	vehicle in traffic	No improper driving / Unknown Disregarded traffic signs, signals,
86	06/07/2019	Fri 1:44 PM	Off-peak	2	Property damage 0 only	Sideswipe, same direction	Dry	Daylight	Clear	Making U-turn / Travelling straight ahead	Collision with motor vehicle in traffic	road markings / Failure to keep in proper lane or running off road / No improper driving
87	07/03/2019	Wed 8:14 AM	Peak	2	Property damage 0 only	Sideswipe, same direction	Unknown	Daylight	Clear	Travelling straight ahead / Changing lanes	Other / Collision with motor vehicle in traffic	No improper driving / Failure to keep in proper lane or running off road
88	08/20/2019	Tue 8:05 PM	Off-peak	2	1 Non-incapacitating	Angle	Dry	Dark - lighted roadway	Clear	Slowing or stopped in traffic / Turning left	Collision with motor vehicle in traffic	Operating defective equipment / No improper driving
89	08/26/2019	Mon 1:25 PM	Off-peak	2	Property damage only	Rear-end	Dry	Daylight	Clear	Turning left	Collision with motor vehicle in traffic	No improper driving
90	09/21/2019	Sat 12:00 AM	Off-peak	2	4 Incapacitating	Head-on	Dry	Dark - lighted roadway	Clear	Travelling straight ahead / Turning left	Collision with motor vehicle in traffic	Disregarded traffic signs, signals, road markings / Exceeded authorized speed limit / No improper driving
91					Property damage						Collision with motor vehicle in traffic / Collision with unknown	No improper driving / Followed too closely / Exceeded authorized speed
	11/08/2019	Fri 2:47 AM	Off-peak	3	0 only	Rear-end	Wet	Dark - lighted roadway	Clear	Travelling straight ahead	movable object Collision with motor	limit
92	12/30/2019	Mon 4:47 PM	Peak	2	Property damage only	Rear-end	Wet	Dark - lighted roadway	Rain	Travelling straight ahead	vehicle in traffic	No improper driving



BOSTON REGION MPO



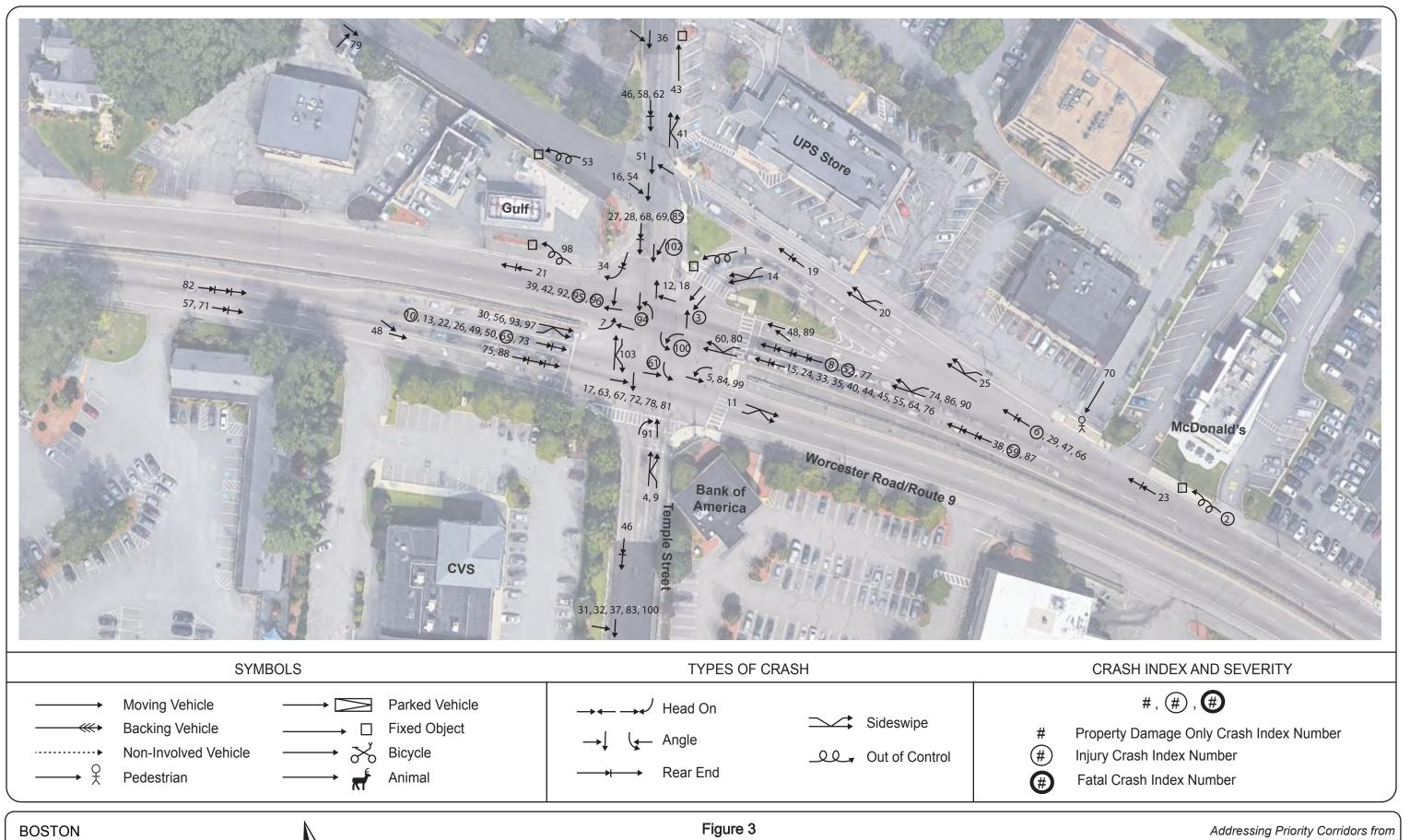
Figure 2
Collision Diagram 2015–19
Route 9 and Country Club Lane

Addressing Priority Corridors from the LRTP Needs Assessment: Route 9 in Framingham and Natick Table 2 Crash Lookup: Country Club Lane at Route 9 MassDOT Crash Data 2015-2019

Index	Crash Date	Day Time	e Pe	ak Hour	# Veh	# Injured	Crash Severity	Manner of Collision	Road Surface Condition	Ambient Light Conditions	Weather Conditions	Vehicle Actions Prior to Crash	Most Harmful Event	Driver Contributing Code
1	02/06/2015	Fri 9:35	PM Off	f-peak	1		0 Property damage only	Rear-end	Dry	Dark - lighted roadway	Clear	Travelling straight ahead	Collision with parked motor vehicle	Followed too closely
2	03/25/2015	Wed 8:44	AM Pe	eak	2	2	0 Property damage only	Rear-end	Dry	Daylight		Slowing or stopped in traffic / Travelling straight ahead	Collision with motor vehicle in traffic	No improper driving / Followed too closely
3	04/28/2015	Tue 10:20	0 AM Off	f-peak	2	2	0 Property damage only	Angle	Dry	Daylight	Clear	Slowing or stopped in traffic / Turning left	Collision with motor vehicle in traffic	No improper driving / Failure to keep in proper lane or running off road
4	05/18/2015	Mon 6:12	PM Pe	eak	1	1	0 Property damage only	Single vehicle crash	Sand, mud, dirt, oil, gravel	Daylight	Clear	Making U-turn	Collision with guardrail	Unknown
5	06/12/2015	Fri 7:00	PM Off	f-peak	2	2	1 Non-incapacitating	Sideswipe, same direction	Dry	Daylight		Slowing or stopped in traffic / Turning right	Collision with motor vehicle in traffic	No improper driving / Inattention
6	07/10/2015	Fri 6:00	PM Pe	eak	3	3	1 Possible	Rear-end	Dry	Daylight	Clear	Travelling straight ahead	Collision with motor vehicle in traffic	Followed too closely
7	08/06/2015	Thu 9:17	PM Off	f-peak	2	2	0 Property damage only	Rear-end	Dry	Dark - lighted roadway	Clear	Slowing or stopped in traffic	Collision with motor vehicle in traffic	No improper driving / Followed too closely
8	11/11/2015	Wed 9:30	PM Off	f-peak	2	2	0 Property damage only	Rear-end	Dry	Dark - lighted roadway		Slowing or stopped in traffic / Travelling straight ahead	Collision with motor vehicle in traffic	No improper driving / Inattention / Distracted
9	11/12/2015	Thu 12:21	7 PM Off	f-peak	2	2	0 Property damage only	Sideswipe, same direction	Wet	Daylight	Rain / Cloudy	Travelling straight ahead / Turning left	Collision with motor vehicle in traffic	No improper driving
10	02/05/2016	Fri 8:20	AM Pe	eak	2	2	1 Non-incapacitating	Sideswipe, same direction	Slush	Daylight		Slowing or stopped in traffic / Travelling straight ahead	Collision with motor vehicle in traffic	Other improper action / No improper driving
11	02/06/2016	Sat 3:20	AM Off	f-peak	2	2	1 Non-incapacitating	Angle	Ice	Dark - lighted roadway	Clear	Turning right / Travelling straight ahead	Collision with motor vehicle in traffic	Unknown
12	02/15/2016	Mon 8:41	PM Off	f-peak	1		O Property damage only	Single vehicle crash	Snow	Dark - lighted roadway	Snow / Blowing sand, snow	Slowing or stopped in traffic	Collision with tree	Driving too fast for conditions
13	04/12/2016	Tue 1:59	PM Off	f-peak	2	2	1 Possible	Angle	Wet	Daylight	Rain	Making U-turn / Travelling straight ahead	Collision with motor vehicle in traffic	Unknown
14	05/03/2016	Tue 10:29	9 AM Off	f-peak	2	2	0 Property damage only	Rear-end	Wet	Daylight	Rain	Slowing or stopped in traffic	Collision with motor vehicle in traffic	Unknown
15	05/21/2016	Sat 9:59	AM Off	f-peak	2	2	0 Property damage only		Dry	Daylight	Clear	Travelling straight ahead / Turning left	vehicle in traffic	Unknown
16	07/29/2016	Fri 6:38	AM Off	f-peak	3	3	Property damage only	Sideswipe, same direction	Wet	Daylight	Rain / Cloudy	Travelling straight ahead	Collision with motor vehicle in traffic	Unknown
17	08/08/2016	Mon 8:41	AM Pe	eak	2	2	0 Property damage only	Rear-end	Dry	Daylight	Clear	Slowing or stopped in traffic / Travelling straight ahead	Collision with motor vehicle in traffic	Unknown
18	08/26/2016	Fri 6:46	PM Off	f-peak	3	3	1 Non-incapacitating	Rear-end	Dry	Daylight	Clear	Travelling straight ahead	Collision with motor vehicle in traffic	No improper driving / Followed too closely
19	11/14/2016	Mon 11:00	0 AM Off	f-peak	2	2	0 Property damage only	Rear-end	Dry	Daylight	Clear	Travelling straight ahead	Collision with motor vehicle in traffic	Unknown
20	12/20/2016	Tue 6:04	PM Pe	eak	2	2	0 Property damage only	Head-on	Dry	Dark - lighted roadway		Slowing or stopped in traffic / Travelling straight ahead	Collision with motor vehicle in traffic	Unknown
21	01/09/2017	Mon 8:05	AM Pe	eak	3	3 :	2 Non-incapacitating	Rear-end	Wet	Daylight		Slowing or stopped in traffic / Travelling straight ahead	Collision with motor vehicle in traffic	Unknown
22	02/07/2017	Tue 7:42	PM Off	f-peak	2	2	D Property damage only	Angle	Ice	Dark - lighted roadway	Sleet, hail (freezing rain or drizzle)	Travelling straight ahead / Turning left	Collision with motor vehicle in traffic	Disregarded traffic signs, signals, road markings / Failed to yield right of way
23	02/17/2017	Fri 7:15	PM Off	f-peak	3	3	1 Non-incapacitating	Rear-end	Dry	Dark - lighted roadway		Slowing or stopped in traffic / Changing lanes	Collision with motor vehicle in traffic	Unknown
24	04/05/2017	Wed 9:49	AM Pe	eak	3	3	0 Property damage only	Rear-end	Dry	Daylight		Changing lanes / Travelling straight ahead	Collision with motor vehicle in traffic	Unknown

Table 2 Crash Lookup: Country Club Lane at Route 9 MassDOT Crash Data 2015-2019

25	05/29/2017	Mon 2:25 AM	Off-peak	1 1 Non-incapacitating	Single vehicle crash	Dry	Dark - lighted roadway	Clear	Travelling straight ahead	Collision with guardrail	Unknown
										Collision with light pole	
26	07/21/2017	Fri 4:53 AM	Off-peak	1 0 Property damage only	Single vehicle crash	Dry	Dawn	Clear	Travelling straight ahead	or other post/support	No improper driving
27	08/09/2017	Wed 4:36 PM	Peak	3 0 Property damage only	Rear-end	Dry	Daylight	Clear	Turning right / Slowing or stopped in traffic / Travelling straight ahead		No improper driving / Disregarded traffic signs, signals, road markings
28	10/01/2017	Sun 1:46 PM	Off-peak	2 0 Property damage only	Sideswipe, same direction	Dry	Daylight	Clear	Changing lanes / Travelling straight ahead	Collision with motor vehicle in traffic	Other improper action / No improper driving
29	11/12/2017	Sun 6:45 PM	Off-peak	2 0 Property damage only	Sideswipe, same	Dry	Dark - unknown	Clear	Travelling straight ahead / Unknown	Collision with motor vehicle in traffic	No improper driving / Followed too closely
20	11/12/2017	0.401 101	On pour	2 o i Toperty damage omy	an ootion	Diy	Jan Gillardin	Olcui			Failure to keep in proper
30	11/18/2017	Sat 3:36 AM	Off-peak	1 0 Property damage only	Single vehicle crash	Dry	Dark - lighted roadway	Clear	Travelling straight ahead	object (wall, building, tunnel, etc.)	lane or running off road / Fatigued/asleep
31	11/22/2017	Wed 12:00 AM	Off-peak	2 0 Property damage only	Rear-end	Wet	Daylight	Rain / Cloudy	Slowing or stopped in traffic / Travelling straight ahead	Collision with motor vehicle in traffic	Inattention / Followed too closely / No improper driving
32	02/10/2018	Sat 1:08 PM	Off-peak	2 0 Property damage only	Sideswipe, same direction	Wet	Daylight	Rain / Cloudy	Changing lanes / Travelling straight ahead	Collision with motor vehicle in traffic	Other improper action / No improper driving
33	07/07/2018	Sat 2:45 PM	Off-peak	1 0 Property damage only		Dry	Daylight	Clear	Travelling straight ahead		No improper driving
34	07/31/2018	Tue 6:35 AM	Off-peak	2 1 Non-incapacitating	Rear-end	Dry	Daylight	Clear	Slowing or stopped in traffic	Collision with motor vehicle in traffic	No improper driving
35	09/14/2018	Fri 6:00 PM	Peak	2 0 Property damage only	Sideswipe, same direction	Dry	Dusk	Clear	Turning right	Collision with motor vehicle in traffic	No improper driving
36	09/17/2018	Mon 2:53 PM	Off-peak	2 0 Property damage only	Rear-end	Dry	Daylight	Clear	Slowing or stopped in traffic / Travelling straight ahead	Collision with motor vehicle in traffic	No improper driving / Unknown
37	10/02/2018	Tue 6:54 PM	Off-peak	2 0 Property damage only	Angle	Wet	Dark - lighted roadway	Rain	Slowing or stopped in traffic / Travelling straight ahead	Collision with motor vehicle in traffic	Unknown
38	12/22/2018	Sat 2:22 PM	Off-peak	2 0 Property damage only	Angle	Dry	Daylight	Clear	Travelling straight ahead / Turning left	Collision with motor vehicle in traffic	Unknown
39	01/01/2019	Tue 4:22 PM	Peak	2 0 Property damage only	Sideswipe, same direction	Dry	Daylight	Clear	Changing lanes / Travelling straight ahead	Collision with motor vehicle in traffic	No improper driving
40	04/40/2040	Thu 5:20 PM	Deale	4 O Descripti decessor color	Danasad	Dev	Dark - unlit roadway	Olana	Slowing or stopped in traffic / Travelling straight ahead	Collision with motor vehicle in traffic	Halmanna
40	01/10/2019	111u 5.20 PW	Peak	4 0 Property damage only	Rear-end	Dry	Dark - uriiit roadway	Clear	Travelling Straight aneau	Collision with motor	Unknown No improper driving /
41	03/26/2019	Tue 4:31 PM	Peak	2 0 Property damage only	Rear-end	Dry	Daylight	Clear	Slowing or stopped in traffic	vehicle in traffic	Followed too closely
42	03/27/2019	Wed 10:46 AM	Off-peak	2 0 Property damage only	Rear-end	Dry	Daylight	Clear	Slowing or stopped in traffic	Collision with motor vehicle in traffic	No improper driving / Followed too closely
										Collision with motor	No improper driving /
43	06/28/2019	Fri 6:54 PM	Off-peak	2 0 Property damage only	Rear-end	Unknown	Daylight	Clear	Making U-turn	vehicle in traffic	Unknown
44	07/07/2019	Sun 2:10 PM	Off-peak	1 0 Property damage only	Single vehicle crash	Unknown	Daylight	Clear	Travelling straight ahead	Collision with light pole or other post/support	Other improper action
44	07/07/2019	3uii 2.10 Pivi	OII-peak	o Froperty damage only	onigie venicie crasti	Olikilowii	Daylight	Cicai	Travelling Straight aneau	or other post/support	Other improper action
45	08/22/2019	Thu 8:00 AM	Peak	2 0 Property damage only	Angle	Dry	Daylight	Cloudy / Clear	Travelling straight ahead / Turning left	Collision with motor vehicle in traffic	No improper driving / Failed to yield right of way
46	10/24/2019	Thu 5:25 PM	Peak	3 1 Non-incapacitating	Rear-end	Dry	Dusk	Clear	Slowing or stopped in traffic / Travelling straight ahead	Collision with motor vehicle in traffic	No improper driving / Followed too closely
47	12/11/2019	Wed 4:51 PM	Peak	2 0 Property damage only	Rear-end	Dry	Dark - lighted roadway	Cloudy	Slowing or stopped in traffic / Travelling straight ahead	Collision with motor vehicle in traffic	No improper driving / Followed too closely
48	12/13/2019	Fri 7:20 AM	Peak	1 0 Property damage only		Dry	Daylight	Clear	Travelling straight ahead	Collision with guardrail	Unknown



BOSTON REGION MPO



Figure 3
Collision Diagram 2015–19
Route 9 and Temple Street

Addressing Priority Corridors from the LRTP Needs Assessment: Route 9 in Framingham and Natick

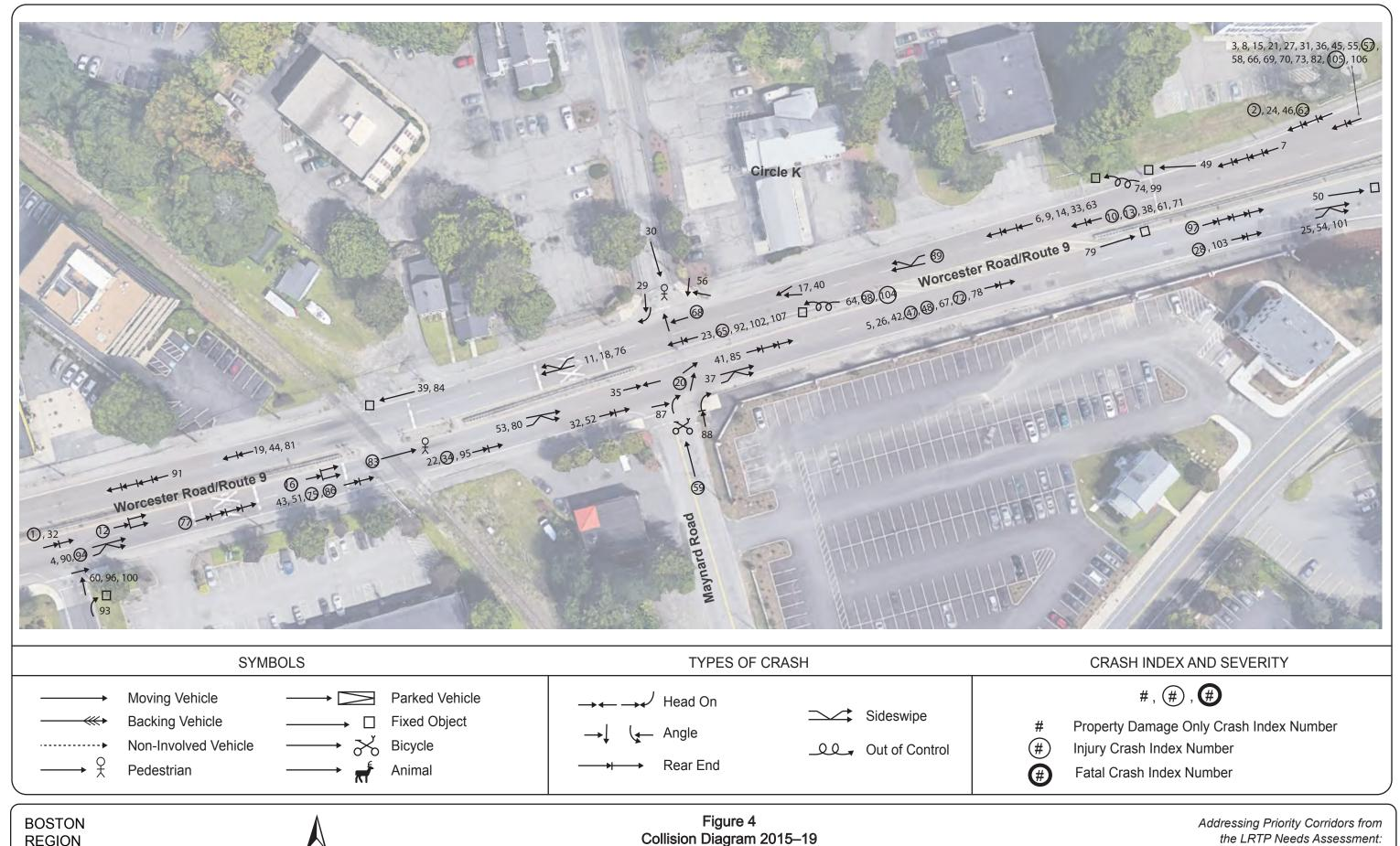
						·	Massbot Crasii Data	2010 2010		1		
Index	Crash Date	Day Time	Peak Hour	# Veh # Inju	ed Crash Severity	Manner of Collision	Road Surface Conditions	Ambient Light Conditions	Weather Conditions	Vehicle Actions Prior to Crash	Most Harmful Event	Driver Contributing Code
1	01/01/2015	Thu 12:40 AM	Off-peak	1	0 Property damage only	Single vehicle crash	Dry	Dark - lighted roadway	Clear	Turning left	Collision with utility pole	Unknown
2	01/02/2015	Fri 3:53 PM	Peak	1	1 Incapacitating	Single vehicle crash	Dry	Daylight	Clear	Travelling straight ahead	Collision with utility pole	Fatigued/asleep
3	02/25/2015	Wed 8:00 PM	Off-peak	3	1 Non-incapacitating	Angle	Dry	Dark - lighted roadway	Clear	Travelling straight ahead	Collision with motor vehicle in traffic	No improper driving / Disregarded traffic signs, signals, road markings
4	04/08/2015	Wed 12:00 AM	Off-peak	2	0 Property damage only	Sideswipe, same direction	Wet	Dark - lighted roadway	Rain	Entering traffic lane / Travelling straight ahead	Collision with motor vehicle in traffic	Failed to yield right of way / No improper driving
5	04/21/2015	Tue 3:00 PM	Off-peak	2	Property damage only	Angle	Dry	Daylight	Cloudy	Travelling straight ahead / Turning left	Collision with motor vehicle in traffic	No improper driving / Made an improper turn / Disregarded traffic signs, signals, road markings
6	04/25/2015	Sat 2:00 PM	Off-peak	2	1 Non-incapacitating	Rear-end	Dry	Daylight	Clear	Slowing or stopped in traffic / Travelling straight ahead	Collision with motor vehicle in traffic	No improper driving / Followed too closely
7	04/26/2015	Sun 1:34 AM	Off-peak	2	0 Property damage only	Angle	Dry	Dark - lighted roadway	Cloudy	Travelling straight ahead / Turning left	Collision with motor vehicle in traffic	No improper driving / Disregarded traffic signs, signals, road markings / Other improper action
8	05/05/2015	Tue 3:30 PM	Peak	4	2 Non-incapacitating	Rear-end	Dry	Daylight	Clear	Slowing or stopped in traffic / Travelling straight ahead	Collision with motor vehicle in traffic	No improper driving / Followed too closely
9	05/05/2015	Tue 8:05 PM	Off-peak	2	0 Property damage only	Sideswipe, same direction	Wet	Dark - lighted roadway	Rain	Entering traffic lane / Travelling straight ahead	Collision with motor vehicle in traffic	Failed to yield right of way / No improper driving
10	05/21/2015	Thu 4:00 PM	Peak	2	1 Non-incapacitating	Rear-end	Dry	Daylight	Clear	Slowing or stopped in traffic / Travelling straight ahead	Collision with motor vehicle in traffic	No improper driving / Followed too closely
11	07/19/2015	Sun 4:45 PM	Off-peak	1	0 Property damage only	Sideswipe, same direction	Dry	Daylight	Clear	Turning left	Collision with motor vehicle in traffic	No improper driving
12	08/03/2015		Off-peak	2	Property damage only	Angle	Dry	Dark - lighted roadway	Clear	Travelling straight ahead	Collision with ditch	Disregarded traffic signs, signals, road markings / Unknown
13	08/16/2015	Sun 8:46 PM	Off-peak	1	0 Property damage only	Rear-end	Wet	Dark - lighted roadway	Rain	Slowing or stopped in traffic	Collision with motor vehicle in traffic	No improper driving
14	09/21/2015		Off-peak	2	0 Property damage only	Sideswipe, same direction	Dry	Daylight	Clear	Travelling straight ahead / Changing lanes	Collision with motor vehicle in traffic	Failed to yield right of way / No improper driving
15	10/13/2015	Tue 11:57 AM	Off-peak	2	0 Property damage only	Rear-end	Wet	Daylight	Clear	Slowing or stopped in traffic / Travelling straight ahead	Collision with motor vehicle in traffic	No improper driving / Unknown
16	11/04/2015	Wed 7:29 AM	Peak	2	0 Property damage only	Angle	Dry	Daylight	Clear	Travelling straight ahead / Turning right	Collision with motor vehicle in traffic	No improper driving / Disregarded traffic signs, signals, road markings
17	11/14/2015	Sat 12:18 PM	Off-peak	2	1 Possible	Angle	Dry	Daylight	Clear	Travelling straight ahead	Collision with motor vehicle in traffic	No improper driving / Disregarded traffic signs, signals, road markings
18	12/08/2015	Tue 9:43 PM	Off-peak	2	0 Property damage only	Angle	Dry	Dark - unlit roadway	Clear	Travelling straight ahead	Collision with motor vehicle in traffic	Unknown
19	01/09/2016	Sat 11:25 AM	Off-peak	2	0 Property damage only	Rear-end	Wet	Daylight	Rain	Travelling straight ahead	Collision with motor vehicle in traffic	Unknown
20	01/11/2016	Mon 3:21 PM	Off-peak	2	0 Property damage only	Sideswipe, same direction	Dry	Daylight	Clear	Travelling straight ahead / Turning right	Collision with motor vehicle in traffic	Unknown
21	02/04/2016	Thu 10:32 PM	Off-peak	2	0 Property damage only	Rear-end	Dry	Dark - lighted roadway	Clear	Travelling straight ahead / Turning right	vehicle in traffic	No improper driving / Disregarded traffic signs, signals, road markings
22	02/10/2016	Wed 6:36 AM	Off-peak	2	0 Property damage only	Rear-end	Wet	Daylight	Cloudy / Snow	Slowing or stopped in traffic	Collision with motor vehicle in traffic	No improper driving / Unknown
23	02/13/2016	Sat 11:02 PM	Off-peak	2	0 Property damage only	Rear-end	Dry	Dark - lighted roadway	Clear / Other	Slowing or stopped in traffic	Collision with motor vehicle in traffic	Unknown

								ilidoobo'i Graoii bata			Slowing or stopped in traffic /	Collision with motor	
24	03/01/2016	Tue	3:32 PM	Peak	3	0 Property damage only	Rear-end	Dry	Daylight	Clear	Travelling straight ahead	vehicle in traffic	No improper driving
	00/45/0040	_					Sideswipe, same		D 11.1.		Overtaking/passing / Tuming viaht	Collision with motor	
25	03/15/2016	Tue	4:07 PM	Peak	2	0 Property damage only	direction	Wet	Daylight	Rain	Overtaking/passing / Turning right	vehicle in traffic	Unknown
26	04/13/2016	Wod	6:34 AM	Off-peak	2	0 Proporty damage only	Poor and	Dny	Daylight	Clear	Slowing or stopped in traffic	Collision with motor vehicle in traffic	No improper driving
20	04/13/2010	vveu	0.34 AIVI	Оп-реак	2	Property damage only	Rear-end	Dry	Daylight	Cleal	Slowing or stopped in traffic /	Collision with motor	No improper driving
27	06/13/2016	Mon	8:30 PM	Off-peak	2	0 Property damage only	Rear-end	Dry	Dusk	Clear	Travelling straight ahead	vehicle in traffic	Unknown
	00/10/2010		0.00 1	on poun		o roporty damage omy	11001 0110	2.9	- Julian State of the State of	0.00.	Slowing or stopped in traffic /	Collision with motor	
28	06/17/2016	Fri	1:02 PM	Off-peak	2	0 Property damage only	Rear-end	Dry	Daylight	Clear	Travelling straight ahead	vehicle in traffic	Emotional / Unknown
											Unknown / Travelling straight	Unknown / Collision with	
29	06/20/2016	Mon	4:29 PM	Peak	2	0 Property damage only	Rear-end	Dry	Daylight	Clear	ahead	motor vehicle in traffic	Unknown
••	07/00/0040		7 40 414	D .	•	0.0	Sideswipe, same		5	01	Slowing or stopped in traffic /	Collision with motor	No improper driving / Other
30	07/28/2016	Inu	7:49 AM	Peak	2	Property damage only	direction	Dry	Daylight	Clear	Travelling straight ahead	vehicle in traffic	improper action
31	08/15/2016	Mon	3:50 PM	Peak	2	0 Property damage only	Angle	Dry	Daylight	Clear	Travelling straight ahead / Turning right	vehicle in traffic	Unknown
31	06/15/2010	IVIOIT	3.50 FIVI	reak	2	o Froperty damage only	Arigie	Ыу	Daylight	Cleal	Entering traffic lane / Travelling	Collision with motor	Failed to yield right of way /
32	08/17/2016	Wed	7:41 AM	Peak	2	0 Property damage only	Angle	Dry	Daylight	Clear	straight ahead	vehicle in traffic	Glare
<u> </u>	00/11/2010	1100		- Cuit		o i roporty damage omy	79.0			0.00.		Collision with motor	No improper driving /
33	11/03/2016	Thu	4:13 PM	Peak	2	0 Property damage only	Rear-end	Wet	Daylight	Rain	Slowing or stopped in traffic	vehicle in traffic	Followed too closely
											Travelling straight ahead / Turning	Collision with motor	
34	11/19/2016	Sat	10:27 AM	Off-peak	2	0 Property damage only	Rear-end	Dry	Daylight	Clear	right	vehicle in traffic	No improper driving
											Slowing or stopped in traffic /	Collision with motor	No improper driving /
35	12/02/2016	Fri	12:13 PM	Off-peak	2	0 Property damage only	Rear-end	Dry	Daylight	Clear	Travelling straight ahead	vehicle in traffic	Followed too closely
20	40/00/0040	ть	5:04 DM	Deals	0	0 Danasatu danasan antu	A1	D	Dark lighted readway	Olean	Slowing or stopped in traffic /	Collision with motor vehicle in traffic	No improper driving /
36	12/08/2016	Inu	5:01 PM	Peak	2	Property damage only	Angle	Dry	Dark - lighted roadway	Clear	Travelling straight ahead Travelling straight ahead / Turning		Unknown
37	01/17/2017	Тир	5:51 PM	Peak	2	0 Property damage only	Angle	Wet	Dark - lighted roadway	Rain	left	vehicle in traffic	Unknown
O,	01/11/2011	Tuc	0.011101	1 Cuit		o i roperty damage omy	7 trigic	Wet	_ am ingrice reading,	- Nami	Slowing or stopped in traffic /	Collision with motor	Chicown
38	01/18/2017	Wed	4:08 PM	Peak	3	0 Property damage only	Rear-end	Wet	Daylight	Rain / Cloudy	Travelling straight ahead	vehicle in traffic	Unknown
						1 7 0 7					Travelling straight ahead / Turning	Collision with motor	
39	02/02/2017	Thu	12:00 AM	Off-peak	2	2 Possible	Angle	Dry	Dark - lighted roadway	Clear	left	vehicle in traffic	Unknown
											Slowing or stopped in traffic /	Collision with motor	
40	02/07/2017	Tue	7:50 PM	Off-peak	2	Property damage only	Rear-end	Ice	Dark - lighted roadway	Sleet, hail	Travelling straight ahead	vehicle in traffic	Unknown
44	00/47/0047	-	40.00 414	Off I-		0. Dan and the dame and and the	Sideswipe, same	1	Dark lighted readway	Olaran	Travelling straight ahead / Turning	vehicle in traffic	Halan acces
41	02/17/2017	Fri	12:00 AM	Off-peak	2	0 Property damage only	direction	Ice	Dark - lighted roadway	Clear	right	Collision with motor	Unknown
42	02/24/2017	Fri	9:33 PM	Off-peak	2	0 Property damage only	Angle	Dry	Dark - lighted roadway	Clear	Travelling straight ahead	vehicle in traffic	Unknown
	02/24/2011		0.00 T W	On peak		o i roperty damage omy	7 tingle	Diy .	Jan iiginoa i baanay	Olcui		Collision with motor	Chichowh
43	02/27/2017	Mon	12:12 PM	Off-peak	1	0 Property damage only	Single vehicle crash	Dry	Daylight	Clear	Travelling straight ahead	vehicle in traffic	No improper driving
44									, j		Slowing or stopped in traffic /	Collision with motor	
44	04/27/2017	Thu	6:30 AM	Off-peak	2	0 Property damage only	Rear-end	Wet	Daylight	Cloudy	Travelling straight ahead	vehicle in traffic	Unknown
												Collision with motor	
45	05/20/2017	Sat	7:12 PM	Off-peak	2	0 Property damage only	Rear-end	Dry	Daylight	Clear	Slowing or stopped in traffic	vehicle in traffic	Unknown
40	05/24/2047	\ \ /	E-E7 DM	Dook	2	1 Descible	Door and	Dny	Doulight	Cloor	Slowing or stopped in traffic / Travelling straight ahead	Collision with motor vehicle in traffic	Linknown
46	05/31/2017	vved	5:57 PM	Peak	2	1 Possible	Rear-end	Dry	Daylight	Clear	Slowing or stopped in traffic /	Collision with motor	Unknown
47	07/01/2017	Sat	9:09 PM	Off-peak	2	0 Property damage only	Rear-end	Wet	Dark - lighted roadway	Clear	Travelling straight ahead	vehicle in traffic	Unknown
7.	0.70172017	Jal	J.00 1 WI	On pour	_	t roporty damage only	. tour one			Jioui	Leaving traffic lane / Travelling	Collision with motor	Made an improper turn / No
48	07/19/2017	Wed	10:51 PM	Off-peak	2	1 Possible	Angle	Dry	Dark - lighted roadway	Clear	straight ahead	vehicle in traffic	improper driving
											Unknown / Slowing or stopped in	Collision with motor	No improper driving /
49	07/21/2017	Fri	4:20 PM	Peak	2	0 Property damage only	Rear-end	Dry	Daylight	Clear	traffic	vehicle in traffic	Followed too closely
_									D 1 11 1 1		Slowing or stopped in traffic /	Collision with motor	
50	07/27/2017	Thu	10:01 PM	Off-peak	2	0 Property damage only	Rear-end	Dry	Dark - lighted roadway	Clear	Travelling straight ahead	vehicle in traffic	No improper driving
	09/00/0047	т	0.E1 DM	Off reals		O Proporty damage and	Anglo	Dny	Doulight	Cloudy	Trovalling attribut about	Collision with motor vehicle in traffic	Linknown
51	08/29/2017	Tue	2:51 PM	Off-peak		0 Property damage only	Angle	Dry	Daylight	Cloudy	Travelling straight ahead	verile in traffic	Unknown
													Driving too fast for
											Slowing or stopped in traffic /	Collision with motor	conditions / Other improper
52	08/30/2017	Wed	5:51 PM	Peak	4	1 Non-incapacitating	Rear-end	Dry	Daylight	Clear	Travelling straight ahead	vehicle in traffic	action / No improper driving
													Driving too fast for
53	09/04/2017	Mon	6:41 PM	Off-peak	1	0 Property damage only	Single vehicle crash	Wet	Daylight	Rain	Travelling straight ahead	Collision with utility pole	conditions

							MassDOT Crash Data	a 2015-2019				
										Travelling straight ahead / Turning		Failed to yield right of way /
54	09/05/2017	Tue 5:46 PM	Peak	2	0 Property damage only	Angle	Dry	Daylight	Clear	right	vehicle in traffic	No improper driving
											Collision with motor	No improper driving /
55	10/05/2017	Thu 1:31 PM	Off-peak	2	0 Property damage only	Rear-end	Dry	Daylight	Clear	Travelling straight ahead	vehicle in traffic	Unknown
						Cide avvine a come				Clausing or atomical in traffic /	Callinian with mater	No improper driving / Failure
56	10/13/2017	Fri 7:43 PM	Off-peak	2	0 Proporty damage only	Sideswipe, same direction	Do	Dark - lighted roadway	Cloor	Slowing or stopped in traffic / Travelling straight ahead	Collision with motor vehicle in traffic	to keep in proper lane or running off road
36	10/13/2017	FII 7.43 PW	Оп-реак	2	0 Property damage only	direction	Dry	Dark - lighted roadway	Clear	Slowing or stopped in traffic /	Collision with motor	No improper driving /
57	12/04/2017	Mon 2:26 PM	Off-peak	2	0 Property damage only	Rear-end	Dry	Daylight	Clear	Travelling straight ahead	vehicle in traffic	Followed too closely
37	12/04/2017	WOT 2.20 T W	Оп-рсак		o i roperty damage omy	rtcar-criu	Біу	Daylight	Olcai	Slowing or stopped in traffic /	Collision with motor	i chewea too diocoly
58	12/09/2017	Sat 9:31 PM	Off-peak	2	0 Property damage only	Rear-end	Ice	Dark - lighted roadway	Snow	Travelling straight ahead	vehicle in traffic	No improper driving
	12/00/2011	out olo i i iii	On pour	_	o i roporty damage emy	rtodi orid		3,	Onow	3 11 3 11 11		Physical impairment /
												Disregarded traffic signs,
										Slowing or stopped in traffic /	Collision with motor	signals, road markings / No
59	12/30/2017	Sat 11:57 PM	Off-peak	3	1 Non-incapacitating	Rear-end	Dry	Dark - lighted roadway	Cloudy	Travelling straight ahead	vehicle in traffic	improper driving
												No improper driving / Failure
						Sideswipe, same				8 8	Collision with motor	to keep in proper lane or
60	12/30/2017	Sat 10:37 PM	Off-peak	2	0 Property damage only	direction	Dry	Dark - lighted roadway	Clear	left	vehicle in traffic	running off road
										Travelling straight ahead / Turning		
61	03/18/2018	Sun 9:02 PM	Off-peak	2	4 Non-incapacitating	Angle	Dry	Dark - lighted roadway	Clear	left	vehicle in traffic	Unknown
00	04/47/0040	T 7.55 DM	0#	0	0 Danasti danasa sahi	Description	D	Develo	Olara	Travelling straight ahead / Turning left	vehicle in traffic	No improper driving / Followed too closely
62	04/17/2018	Tue 7:55 PM	Off-peak	2	0 Property damage only	Rear-end	Dry	Dusk	Clear	leit	verilcle in traffic	
										Entering traffic lane / Travelling	Collision with motor	No improper driving / Disregarded traffic signs,
63	05/17/2018	Thu 8:20 AM	Peak	2	0 Property damage only	Angle	Dry	Daylight	Cloudy / Clear	straight ahead	vehicle in traffic	signals, road markings
00	00/1//2010	111d 0.20 7 W	1 Cuk		o i roperty damage omy	/ trigic	Diy	Bayiigiit	Oloudy / Oloui	2.1.2.3.1.2.1.2.1.2		Driving too fast for
												conditions / Followed too
										Slowing or stopped in traffic /	Collision with motor	closely / No improper
64	07/07/2018	Sat 3:26 PM	Off-peak	2	0 Property damage only	Rear-end	Dry	Daylight	Clear	Travelling straight ahead	vehicle in traffic	driving
										Slowing or stopped in traffic /	Collision with motor	No improper driving /
65	08/04/2018	Sat 5:25 PM	Off-peak	2	1 Non-incapacitating	Rear-end	Dry	Daylight	Clear / Cloudy	Travelling straight ahead	vehicle in traffic	Unknown
										Unknown / Slowing or stopped in	Collision with motor	
66	08/23/2018	Thu 10:39 AM	Off-peak	2	0 Property damage only	Rear-end	Dry	Daylight	Clear	traffic	vehicle in traffic / Other	No improper driving
											Collision with motor	No improper driving / Disregarded traffic signs,
67							6	- · · · ·				Distegatued traffic signs,
07	08/24/2018	Fri Q.25 AM	Peak	2	Property damage only	Δησίο		I)aylight	Clear	I ravalling straight aneag	vehicle in traffic	signals road markings
	08/24/2018	Fri 9:25 AM	Peak	2	0 Property damage only	Angle	Dry	Daylight	Clear	Travelling straight ahead Slowing or stopped in traffic /	vehicle in traffic Collision with motor	signals, road markings No improper driving /
68				2						Slowing or stopped in traffic /	Collision with motor vehicle in traffic	signals, road markings No improper driving / Followed too closely
68	08/24/2018	Fri 9:25 AM Sat 3:25 PM	Peak Off-peak	2	Property damage only Property damage only	Rear-end	Dry	Daylight	Clear	0 0	Collision with motor	No improper driving /
68 69				2 2 2						Slowing or stopped in traffic / Travelling straight ahead	Collision with motor vehicle in traffic	No improper driving / Followed too closely
	09/15/2018	Sat 3:25 PM	Off-peak Peak	2 2 2	0 Property damage only	Rear-end	Dry	Daylight Daylight	Clear	Slowing or stopped in traffic / Travelling straight ahead Slowing or stopped in traffic /	Collision with motor vehicle in traffic Collision with motor vehicle in traffic	No improper driving / Followed too closely No improper driving / Inattention
69	09/15/2018 10/10/2018	Sat 3:25 PM Wed 4:43 PM	Off-peak	2 2 1	0 Property damage only 0 Property damage only	Rear-end	Dry	Daylight	Clear	Slowing or stopped in traffic / Travelling straight ahead Slowing or stopped in traffic / Travelling straight ahead	Collision with motor vehicle in traffic Collision with motor	No improper driving / Followed too closely No improper driving /
69	09/15/2018 10/10/2018	Sat 3:25 PM Wed 4:43 PM	Off-peak Peak	2 2 1	0 Property damage only 0 Property damage only	Rear-end	Dry	Daylight Daylight	Clear	Slowing or stopped in traffic / Travelling straight ahead Slowing or stopped in traffic / Travelling straight ahead	Collision with motor vehicle in traffic Collision with motor vehicle in traffic	No improper driving / Followed too closely No improper driving / Inattention Failed to yield right of way
69	09/15/2018 10/10/2018	Sat 3:25 PM Wed 4:43 PM	Off-peak Peak	2 2 2 1	0 Property damage only 0 Property damage only	Rear-end	Dry	Daylight Daylight	Clear	Slowing or stopped in traffic / Travelling straight ahead Slowing or stopped in traffic / Travelling straight ahead Turning right	Collision with motor vehicle in traffic Collision with motor vehicle in traffic Collision with pedestrian Collision with motor vehicle in traffic	No improper driving / Followed too closely No improper driving / Inattention Failed to yield right of way No improper driving /
69 70 71	09/15/2018 10/10/2018 11/09/2018 11/20/2018	Sat 3:25 PM Wed 4:43 PM Fri 12:07 PM Tue 10:34 PM	Off-peak Peak Off-peak Off-peak	2 1	O Property damage only Property damage only Possible Property damage only Property damage only	Rear-end Rear-end Single vehicle crash	Dry Dry Wet	Daylight Daylight Daylight Dark - unlit roadway	Clear Clear Clear Clear	Slowing or stopped in traffic / Travelling straight ahead Slowing or stopped in traffic / Travelling straight ahead Turning right Slowing or stopped in traffic / Travelling straight ahead	Collision with motor vehicle in traffic Collision with motor vehicle in traffic Collision with pedestrian Collision with motor vehicle in traffic Collision with motor	No improper driving / Followed too closely No improper driving / Inattention Failed to yield right of way No improper driving / Driving too fast for conditions
69 70	09/15/2018 10/10/2018 11/09/2018	Sat 3:25 PM Wed 4:43 PM Fri 12:07 PM	Off-peak Peak Off-peak	2 2 1 2 2 2	Property damage only Property damage only Possible	Rear-end Rear-end Single vehicle crash	Dry Dry Dry	Daylight Daylight Daylight	Clear Clear Clear	Slowing or stopped in traffic / Travelling straight ahead Slowing or stopped in traffic / Travelling straight ahead Turning right Slowing or stopped in traffic /	Collision with motor vehicle in traffic Collision with motor vehicle in traffic Collision with pedestrian Collision with motor vehicle in traffic	No improper driving / Followed too closely No improper driving / Inattention Failed to yield right of way No improper driving / Driving too fast for conditions No improper driving
69 70 71	09/15/2018 10/10/2018 11/09/2018 11/20/2018	Sat 3:25 PM Wed 4:43 PM Fri 12:07 PM Tue 10:34 PM	Off-peak Peak Off-peak Off-peak	2 1	O Property damage only Property damage only Possible Property damage only Property damage only	Rear-end Rear-end Single vehicle crash Rear-end	Dry Dry Wet	Daylight Daylight Daylight Dark - unlit roadway	Clear Clear Clear Clear	Slowing or stopped in traffic / Travelling straight ahead Slowing or stopped in traffic / Travelling straight ahead Turning right Slowing or stopped in traffic / Travelling straight ahead Travelling straight ahead	Collision with motor vehicle in traffic Collision with motor vehicle in traffic Collision with pedestrian Collision with motor vehicle in traffic Collision with motor vehicle in traffic	No improper driving / Followed too closely No improper driving / Inattention Failed to yield right of way No improper driving / Driving too fast for conditions No improper driving No improper driving /
69 70 71 72	09/15/2018 10/10/2018 11/09/2018 11/20/2018 12/02/2018	Sat 3:25 PM Wed 4:43 PM Fri 12:07 PM Tue 10:34 PM Sun 7:45 PM	Off-peak Peak Off-peak Off-peak Off-peak	2 1	O Property damage only Property damage only Possible Property damage only Property damage only Property damage only	Rear-end Rear-end Single vehicle crash Rear-end Angle	Dry Dry Wet Wet	Daylight Daylight Daylight Dark - unlit roadway Dark - lighted roadway	Clear Clear Clear Clear Clear Clear Clear / Sleet, hail	Slowing or stopped in traffic / Travelling straight ahead Slowing or stopped in traffic / Travelling straight ahead Turning right Slowing or stopped in traffic / Travelling straight ahead Travelling straight ahead Slowing or stopped in traffic /	Collision with motor vehicle in traffic Collision with motor vehicle in traffic Collision with pedestrian Collision with motor vehicle in traffic Collision with motor vehicle in traffic Collision with motor vehicle in traffic	No improper driving / Followed too closely No improper driving / Inattention Failed to yield right of way No improper driving / Driving too fast for conditions No improper driving No improper driving / Inattention / Followed too
69 70 71	09/15/2018 10/10/2018 11/09/2018 11/20/2018	Sat 3:25 PM Wed 4:43 PM Fri 12:07 PM Tue 10:34 PM	Off-peak Peak Off-peak Off-peak	2 1	O Property damage only Property damage only Possible Property damage only Property damage only	Rear-end Rear-end Single vehicle crash Rear-end Angle Rear-end	Dry Dry Wet	Daylight Daylight Daylight Dark - unlit roadway	Clear Clear Clear Clear	Slowing or stopped in traffic / Travelling straight ahead Slowing or stopped in traffic / Travelling straight ahead Turning right Slowing or stopped in traffic / Travelling straight ahead Travelling straight ahead Slowing or stopped in traffic / Travelling straight ahead	Collision with motor vehicle in traffic Collision with motor vehicle in traffic Collision with pedestrian Collision with motor vehicle in traffic Collision with motor vehicle in traffic Collision with motor vehicle in traffic	No improper driving / Followed too closely No improper driving / Inattention Failed to yield right of way No improper driving / Driving too fast for conditions No improper driving No improper driving / Inattention / Followed too closely
69 70 71 72	09/15/2018 10/10/2018 11/09/2018 11/20/2018 12/02/2018 12/08/2018	Sat 3:25 PM Wed 4:43 PM Fri 12:07 PM Tue 10:34 PM Sun 7:45 PM Sat 10:15 PM	Off-peak Peak Off-peak Off-peak Off-peak	2 1 2 2 2	O Property damage only	Rear-end Single vehicle crash Rear-end Angle Rear-end Sideswipe, same	Dry Dry Wet Wet Dry	Daylight Daylight Daylight Dark - unlit roadway Dark - lighted roadway Dark - lighted roadway	Clear Clear Clear Clear Clear Clear / Sleet, hail Clear Clear	Slowing or stopped in traffic / Travelling straight ahead Slowing or stopped in traffic / Travelling straight ahead Turning right Slowing or stopped in traffic / Travelling straight ahead Travelling straight ahead Slowing or stopped in traffic / Travelling straight ahead Travelling straight ahead Travelling straight ahead	Collision with motor vehicle in traffic Collision with motor vehicle in traffic Collision with pedestrian Collision with motor vehicle in traffic Collision with motor vehicle in traffic Collision with motor vehicle in traffic	No improper driving / Followed too closely No improper driving / Inattention Failed to yield right of way No improper driving / Driving too fast for conditions No improper driving No improper driving / Inattention / Followed too closely Failed to yield right of way /
69 70 71 72	09/15/2018 10/10/2018 11/09/2018 11/20/2018 12/02/2018	Sat 3:25 PM Wed 4:43 PM Fri 12:07 PM Tue 10:34 PM Sun 7:45 PM	Off-peak Peak Off-peak Off-peak Off-peak	2 1	O Property damage only Property damage only Possible Property damage only Property damage only Property damage only	Rear-end Rear-end Single vehicle crash Rear-end Angle Rear-end	Dry Dry Wet Wet	Daylight Daylight Daylight Dark - unlit roadway Dark - lighted roadway	Clear Clear Clear Clear Clear Clear Clear / Sleet, hail	Slowing or stopped in traffic / Travelling straight ahead Slowing or stopped in traffic / Travelling straight ahead Turning right Slowing or stopped in traffic / Travelling straight ahead Travelling straight ahead Slowing or stopped in traffic / Travelling straight ahead / Changing lanes	Collision with motor vehicle in traffic Collision with motor vehicle in traffic Collision with pedestrian Collision with motor vehicle in traffic Collision with motor	No improper driving / Followed too closely No improper driving / Inattention Failed to yield right of way No improper driving / Driving too fast for conditions No improper driving No improper driving / Inattention / Followed too closely Failed to yield right of way / No improper driving
69 70 71 72	09/15/2018 10/10/2018 11/09/2018 11/20/2018 12/02/2018 12/08/2018	Sat 3:25 PM Wed 4:43 PM Fri 12:07 PM Tue 10:34 PM Sun 7:45 PM Sat 10:15 PM	Off-peak Peak Off-peak Off-peak Off-peak Peak Peak	2 1 2 2 2	O Property damage only Property damage only Possible Property damage only	Rear-end Single vehicle crash Rear-end Angle Rear-end Sideswipe, same	Dry Dry Wet Wet Dry Wet	Daylight Daylight Daylight Dark - unlit roadway Dark - lighted roadway Dark - lighted roadway	Clear Clear Clear Clear Clear Clear / Sleet, hail Clear Clear	Slowing or stopped in traffic / Travelling straight ahead Slowing or stopped in traffic / Travelling straight ahead Turning right Slowing or stopped in traffic / Travelling straight ahead Travelling straight ahead Slowing or stopped in traffic / Travelling straight ahead Travelling straight ahead Travelling straight ahead	Collision with motor vehicle in traffic Collision with motor vehicle in traffic Collision with pedestrian Collision with motor vehicle in traffic	No improper driving / Followed too closely No improper driving / Inattention Failed to yield right of way No improper driving / Driving too fast for conditions No improper driving No improper driving / Inattention / Followed too closely Failed to yield right of way /
69 70 71 72 73 74	09/15/2018 10/10/2018 11/09/2018 11/20/2018 12/02/2018 12/08/2018 01/03/2019	Sat 3:25 PM Wed 4:43 PM Fri 12:07 PM Tue 10:34 PM Sun 7:45 PM Sat 10:15 PM Thu 9:18 AM	Off-peak Peak Off-peak Off-peak Off-peak	2 1 2 2 2	O Property damage only	Rear-end Single vehicle crash Rear-end Angle Rear-end Sideswipe, same direction	Dry Dry Wet Wet Dry	Daylight Daylight Daylight Dark - unlit roadway Dark - lighted roadway Dark - lighted roadway Daylight Dark - lighted roadway	Clear Clear Clear Clear Clear Clear Clear Clear Cloudy	Slowing or stopped in traffic / Travelling straight ahead Slowing or stopped in traffic / Travelling straight ahead Turning right Slowing or stopped in traffic / Travelling straight ahead Travelling straight ahead Slowing or stopped in traffic / Travelling straight ahead / Changing lanes Slowing or stopped in traffic /	Collision with motor vehicle in traffic Collision with motor vehicle in traffic Collision with pedestrian Collision with motor vehicle in traffic Collision with motor	No improper driving / Followed too closely No improper driving / Inattention Failed to yield right of way No improper driving / Driving too fast for conditions No improper driving No improper driving / Inattention / Followed too closely Failed to yield right of way / No improper driving Failed to yield right of way /
69 70 71 72 73 74	09/15/2018 10/10/2018 11/09/2018 11/20/2018 12/02/2018 12/08/2018 01/03/2019	Sat 3:25 PM Wed 4:43 PM Fri 12:07 PM Tue 10:34 PM Sun 7:45 PM Sat 10:15 PM Thu 9:18 AM	Off-peak Peak Off-peak Off-peak Off-peak Peak Peak	2 1 2 2 2	O Property damage only Property damage only Possible Property damage only	Rear-end Single vehicle crash Rear-end Angle Rear-end Sideswipe, same direction	Dry Dry Wet Wet Dry Wet	Daylight Daylight Daylight Dark - unlit roadway Dark - lighted roadway Dark - lighted roadway Daylight	Clear Clear Clear Clear Clear Clear Clear Clear Cloudy	Slowing or stopped in traffic / Travelling straight ahead Slowing or stopped in traffic / Travelling straight ahead Turning right Slowing or stopped in traffic / Travelling straight ahead Travelling straight ahead Slowing or stopped in traffic / Travelling straight ahead / Changing lanes Slowing or stopped in traffic / Travelling straight ahead	Collision with motor vehicle in traffic Collision with motor vehicle in traffic Collision with pedestrian Collision with motor vehicle in traffic	No improper driving / Followed too closely No improper driving / Inattention Failed to yield right of way No improper driving / Driving too fast for conditions No improper driving No improper driving / Inattention / Followed too closely Failed to yield right of way / No improper driving Failed to yield right of way / No improper driving
69 70 71 72 73 74 75 76	09/15/2018 10/10/2018 11/09/2018 11/20/2018 12/02/2018 12/08/2018 01/03/2019 01/06/2019 01/14/2019	Sat 3:25 PM Wed 4:43 PM Fri 12:07 PM Tue 10:34 PM Sun 7:45 PM Sat 10:15 PM Thu 9:18 AM Sun 8:10 PM Mon 8:45 PM	Off-peak Peak Off-peak Off-peak Off-peak Off-peak Peak Off-peak Off-peak Off-peak	2 1 2 2 2 2 2 2	0 Property damage only 1 Possible 0 Property damage only 1 Possible 0 Property damage only	Rear-end Rear-end Single vehicle crash Rear-end Angle Rear-end Sideswipe, same direction Rear-end	Dry Dry Dry Wet Ury Wet Dry Dry Wet Dry Dry	Daylight Daylight Daylight Daylight Dark - unlit roadway Dark - lighted roadway Daylight Dark - lighted roadway Daylight Dark - lighted roadway	Clear Cloudy Clear Clear	Slowing or stopped in traffic / Travelling straight ahead Slowing or stopped in traffic / Travelling straight ahead Turning right Slowing or stopped in traffic / Travelling straight ahead Travelling straight ahead Slowing or stopped in traffic / Travelling straight ahead Travelling straight ahead Travelling straight ahead Travelling straight ahead Slowing or stopped in traffic / Travelling straight ahead Slowing or stopped in traffic / Travelling straight ahead Slowing or stopped in traffic / Travelling straight ahead Slowing or stopped in traffic /	Collision with motor vehicle in traffic Collision with motor vehicle in traffic Collision with pedestrian Collision with motor vehicle in traffic	No improper driving / Followed too closely No improper driving / Inattention Failed to yield right of way No improper driving / Driving too fast for conditions No improper driving No improper driving / Inattention / Followed too closely Failed to yield right of way / No improper driving Failed to yield right of way / No improper driving No improper driving No improper driving / Followed too closely No improper driving / Followed too closely No improper driving / Followed too closely
69 70 71 72 73 74	09/15/2018 10/10/2018 11/09/2018 11/20/2018 12/02/2018 12/08/2018 01/03/2019 01/06/2019	Sat 3:25 PM Wed 4:43 PM Fri 12:07 PM Tue 10:34 PM Sun 7:45 PM Sat 10:15 PM Thu 9:18 AM Sun 8:10 PM	Off-peak Peak Off-peak Off-peak Off-peak Off-peak Peak Off-peak	2 1 2 2 2 2 2 2	O Property damage only	Rear-end Rear-end Single vehicle crash Rear-end Angle Rear-end Sideswipe, same direction Rear-end	Dry Dry Wet Wet Dry Wet Dry	Daylight Daylight Daylight Dark - unlit roadway Dark - lighted roadway Dark - lighted roadway Daylight Dark - lighted roadway	Clear Cloudy Clear	Slowing or stopped in traffic / Travelling straight ahead Slowing or stopped in traffic / Travelling straight ahead Turning right Slowing or stopped in traffic / Travelling straight ahead Travelling straight ahead Slowing or stopped in traffic / Travelling straight ahead Travelling straight ahead Travelling straight ahead Travelling straight ahead Slowing or stopped in traffic / Travelling straight ahead Slowing or stopped in traffic / Travelling straight ahead Slowing or stopped in traffic / Travelling straight ahead	Collision with motor vehicle in traffic Collision with motor vehicle in traffic Collision with pedestrian Collision with motor vehicle in traffic	No improper driving / Followed too closely No improper driving / Inattention Failed to yield right of way No improper driving / Driving too fast for conditions No improper driving / Inattention / Followed too closely Failed to yield right of way / No improper driving Failed to yield right of way / No improper driving No improper driving No improper driving / Followed too closely
69 70 71 72 73 74 75 76	09/15/2018 10/10/2018 11/09/2018 11/20/2018 12/02/2018 12/08/2018 01/03/2019 01/06/2019 01/14/2019	Sat 3:25 PM Wed 4:43 PM Fri 12:07 PM Tue 10:34 PM Sun 7:45 PM Sat 10:15 PM Thu 9:18 AM Sun 8:10 PM Mon 8:45 PM	Off-peak Peak Off-peak Off-peak Off-peak Off-peak Peak Off-peak Off-peak Off-peak	2 1 2 2 2 2 2 2	0 Property damage only 1 Possible 0 Property damage only 1 Possible 0 Property damage only	Rear-end Rear-end Single vehicle crash Rear-end Angle Rear-end Sideswipe, same direction Rear-end Rear-end	Dry Dry Dry Wet Ury Wet Dry Dry Wet Dry Dry	Daylight Daylight Daylight Daylight Dark - unlit roadway Dark - lighted roadway Daylight Dark - lighted roadway Daylight Dark - lighted roadway	Clear Cloudy Clear Clear	Slowing or stopped in traffic / Travelling straight ahead Slowing or stopped in traffic / Travelling straight ahead Turning right Slowing or stopped in traffic / Travelling straight ahead Travelling straight ahead Slowing or stopped in traffic / Travelling straight ahead Travelling straight ahead Travelling straight ahead Travelling straight ahead Slowing or stopped in traffic / Travelling straight ahead Slowing or stopped in traffic / Travelling straight ahead Slowing or stopped in traffic / Travelling straight ahead Slowing or stopped in traffic /	Collision with motor vehicle in traffic Collision with motor vehicle in traffic Collision with pedestrian Collision with motor vehicle in traffic	No improper driving / Followed too closely No improper driving / Inattention Failed to yield right of way No improper driving / Driving too fast for conditions No improper driving No improper driving / Inattention / Followed too closely Failed to yield right of way / No improper driving Failed to yield right of way / No improper driving No improper driving No improper driving / Followed too closely
69 70 71 72 73 74 75 76	09/15/2018 10/10/2018 11/09/2018 11/20/2018 12/02/2018 12/08/2018 01/03/2019 01/06/2019 01/14/2019 03/11/2019	Sat 3:25 PM Wed 4:43 PM Fri 12:07 PM Tue 10:34 PM Sun 7:45 PM Sat 10:15 PM Thu 9:18 AM Sun 8:10 PM Mon 8:45 PM Mon 12:54 PM	Off-peak Peak Off-peak Off-peak Off-peak Off-peak Off-peak Off-peak Off-peak Off-peak Off-peak	2 1 2 2 2 2 2 3 2 3	0 Property damage only 1 Possible 0 Property damage only 1 Possible 0 Property damage only	Rear-end Rear-end Single vehicle crash Rear-end Angle Rear-end Sideswipe, same direction Rear-end Rear-end Rear-end	Dry Dry Dry Wet Wet Dry Wet Dry Vet Dry Dry Dry Dry	Daylight Daylight Daylight Daylight Dark - unlit roadway Dark - lighted roadway Dark - lighted roadway Daylight Dark - lighted roadway Daylight Dark - lighted roadway Daylight Dark - lighted roadway Daylight	Clear Cloudy Clear Clear Clear Clear	Slowing or stopped in traffic / Travelling straight ahead Slowing or stopped in traffic / Travelling straight ahead Turning right Slowing or stopped in traffic / Travelling straight ahead Travelling straight ahead Slowing or stopped in traffic / Travelling straight ahead Travelling straight ahead Travelling straight ahead Travelling straight ahead Slowing or stopped in traffic / Travelling straight ahead Slowing or stopped in traffic / Travelling straight ahead Slowing or stopped in traffic / Travelling straight ahead Slowing or stopped in traffic / Travelling straight ahead	Collision with motor vehicle in traffic Collision with motor vehicle in traffic Collision with pedestrian Collision with motor vehicle in traffic	No improper driving / Followed too closely No improper driving / Inattention Failed to yield right of way No improper driving / Driving too fast for conditions No improper driving No improper driving / Inattention / Followed too closely Failed to yield right of way / No improper driving Failed to yield right of way / No improper driving No improper driving No improper driving / Followed too closely No improper driving / Disregarded traffic signs,
69 70 71 72 73 74 75 76	09/15/2018 10/10/2018 11/09/2018 11/20/2018 12/02/2018 12/08/2018 01/03/2019 01/06/2019 01/14/2019	Sat 3:25 PM Wed 4:43 PM Fri 12:07 PM Tue 10:34 PM Sun 7:45 PM Sat 10:15 PM Thu 9:18 AM Sun 8:10 PM Mon 8:45 PM	Off-peak Peak Off-peak Off-peak Off-peak Off-peak Peak Off-peak Off-peak Off-peak	2 1 2 2 2 2 2 2	0 Property damage only 1 Possible 0 Property damage only 1 Possible 0 Property damage only	Rear-end Rear-end Single vehicle crash Rear-end Angle Rear-end Sideswipe, same direction Rear-end Rear-end	Dry Dry Dry Wet Ury Wet Dry Dry Wet Dry Dry	Daylight Daylight Daylight Daylight Dark - unlit roadway Dark - lighted roadway Daylight Dark - lighted roadway Daylight Dark - lighted roadway	Clear Cloudy Clear Clear	Slowing or stopped in traffic / Travelling straight ahead Slowing or stopped in traffic / Travelling straight ahead Turning right Slowing or stopped in traffic / Travelling straight ahead Travelling straight ahead Slowing or stopped in traffic / Travelling straight ahead Travelling straight ahead Travelling straight ahead Travelling straight ahead Slowing or stopped in traffic / Travelling straight ahead Slowing or stopped in traffic / Travelling straight ahead Slowing or stopped in traffic / Travelling straight ahead Slowing or stopped in traffic /	Collision with motor vehicle in traffic Collision with motor vehicle in traffic Collision with pedestrian Collision with motor vehicle in traffic	No improper driving / Followed too closely No improper driving / Inattention Failed to yield right of way No improper driving / Driving too fast for conditions No improper driving / Inattention / Followed too closely Failed to yield right of way / No improper driving Failed to yield right of way / No improper driving Failed to yield right of way / No improper driving No improper driving No improper driving / Followed too closely No improper driving / Followed too closely No improper driving / Followed too closely No improper driving / Disregarded traffic signs, signals, road markings
69 70 71 72 73 74 75 76	09/15/2018 10/10/2018 11/09/2018 11/20/2018 12/02/2018 12/08/2018 01/03/2019 01/06/2019 01/14/2019 03/11/2019	Sat 3:25 PM Wed 4:43 PM Fri 12:07 PM Tue 10:34 PM Sun 7:45 PM Sat 10:15 PM Thu 9:18 AM Sun 8:10 PM Mon 8:45 PM Mon 12:54 PM	Off-peak Peak Off-peak Off-peak Off-peak Off-peak Off-peak Off-peak Off-peak Off-peak Off-peak	2 1 2 2 2 2 2 3 2 3	0 Property damage only 1 Possible 0 Property damage only 1 Possible 0 Property damage only	Rear-end Rear-end Single vehicle crash Rear-end Angle Rear-end Sideswipe, same direction Rear-end Rear-end Rear-end	Dry Dry Dry Wet Wet Dry Wet Dry Vet Dry Dry Dry Dry	Daylight Daylight Daylight Daylight Dark - unlit roadway Dark - lighted roadway Dark - lighted roadway Daylight Dark - lighted roadway Daylight Dark - lighted roadway Daylight Dark - lighted roadway Daylight	Clear Cloudy Clear Clear Clear Clear	Slowing or stopped in traffic / Travelling straight ahead Slowing or stopped in traffic / Travelling straight ahead Turning right Slowing or stopped in traffic / Travelling straight ahead Travelling straight ahead Slowing or stopped in traffic / Travelling straight ahead Travelling straight ahead Travelling straight ahead Travelling straight ahead Slowing or stopped in traffic / Travelling straight ahead Slowing or stopped in traffic / Travelling straight ahead Slowing or stopped in traffic / Travelling straight ahead Slowing or stopped in traffic / Travelling straight ahead Travelling straight ahead	Collision with motor vehicle in traffic Collision with motor vehicle in traffic Collision with pedestrian Collision with motor vehicle in traffic	No improper driving / Followed too closely No improper driving / Inattention Failed to yield right of way No improper driving / Driving too fast for conditions No improper driving / Inattention / Followed too closely Failed to yield right of way / No improper driving Failed to yield right of way / No improper driving No improper driving Failed to yield right of way / No improper driving No improper driving / Followed too closely No improper driving / Followed too closely No improper driving / Followed too closely No improper driving / Disregarded traffic signs, signals, road markings No improper driving / Failed
69 70 71 72 73 74 75 76	09/15/2018 10/10/2018 11/09/2018 11/20/2018 12/02/2018 12/08/2018 01/03/2019 01/06/2019 01/14/2019 03/11/2019	Sat 3:25 PM Wed 4:43 PM Fri 12:07 PM Tue 10:34 PM Sun 7:45 PM Sat 10:15 PM Thu 9:18 AM Sun 8:10 PM Mon 8:45 PM Mon 12:54 PM	Off-peak Peak Off-peak Off-peak Off-peak Off-peak Off-peak Off-peak Off-peak Off-peak Off-peak	2 1 2 2 2 2 2 3 2 3	0 Property damage only 1 Possible 0 Property damage only 1 Possible 0 Property damage only	Rear-end Rear-end Single vehicle crash Rear-end Angle Rear-end Sideswipe, same direction Rear-end Rear-end Rear-end	Dry Dry Dry Wet Wet Dry Wet Dry Vet Dry Dry Dry Dry	Daylight Daylight Daylight Daylight Dark - unlit roadway Dark - lighted roadway Dark - lighted roadway Daylight Dark - lighted roadway Daylight Dark - lighted roadway Daylight Dark - lighted roadway Daylight	Clear Cloudy Clear Clear Clear Clear	Slowing or stopped in traffic / Travelling straight ahead Slowing or stopped in traffic / Travelling straight ahead Turning right Slowing or stopped in traffic / Travelling straight ahead Travelling straight ahead Slowing or stopped in traffic / Travelling straight ahead Travelling straight ahead Travelling straight ahead Travelling straight ahead Slowing or stopped in traffic / Travelling straight ahead Slowing or stopped in traffic / Travelling straight ahead Slowing or stopped in traffic / Travelling straight ahead Slowing or stopped in traffic / Travelling straight ahead	Collision with motor vehicle in traffic Collision with motor vehicle in traffic Collision with pedestrian Collision with motor vehicle in traffic	No improper driving / Followed too closely No improper driving / Inattention Failed to yield right of way No improper driving / Driving too fast for conditions No improper driving / Inattention / Followed too closely Failed to yield right of way / No improper driving Failed to yield right of way / No improper driving Failed to yield right of way / No improper driving No improper driving No improper driving / Followed too closely No improper driving / Followed too closely No improper driving / Followed too closely No improper driving / Disregarded traffic signs, signals, road markings

Table 3
Crash Lookup: Temple Street at Route 9
MassDOT Crash Data 2015-2019

								MassDOT Crash Data	a 2015-2019				
80	04/06/2019	Sat 11:32	2 PM C	Off-peak	2	0 Property damage only	Sideswipe, same direction	Wet	Dark - lighted roadway	Rain	Travelling straight ahead / Turning left	Collision with motor vehicle in traffic	No improper driving / Unknown
81	04/06/2019	Sat 5:07	AM C	Off-peak	2	Property damage only	Angle	Wet	Dark - lighted roadway	Cloudy / Rain	Travelling straight ahead	Collision with motor vehicle in traffic	No improper driving / Disregarded traffic signs, signals, road markings
82	05/25/2019	Sat 1:15	РМ С	Off-peak	3	0 Property damage only	Rear-end	Dry	Daylight	Clear	Slowing or stopped in traffic / Travelling straight ahead	Collision with motor vehicle in traffic	No improper driving / Followed too closely
83	07/09/2019	Tue 6:00	PM P	Peak	2	Property damage only	Angle	Unknown	Daylight	Clear	Travelling straight ahead / Turning left	Collision with motor vehicle in traffic	Failed to yield right of way / No improper driving
84	07/13/2019	Sat 9:50	РМ С	Off-peak	2	0 Property damage only	Angle	Unknown	Dark - lighted roadway	Clear	Travelling straight ahead / Turning left	Collision with motor vehicle in traffic	No improper driving / Disregarded traffic signs, signals, road markings
85	07/28/2019	Sun 1:17	PM C	Off-peak	2	1 Non-incapacitating	Rear-end	Unknown	Daylight	Clear	Slowing or stopped in traffic / Travelling straight ahead	Collision with motor vehicle in traffic	Unknown / Followed too closely
86	08/08/2019	Thu 2:44	AM C	Off-peak	2	0 Property damage only	Sideswipe, same direction	Dry	Dark - lighted roadway	Clear	Leaving traffic lane / Changing lanes	Collision with motor vehicle in traffic	No improper driving / Failure to keep in proper lane or running off road
87	08/09/2019	Fri 7:39	AM P	Peak	3	Property damage only	Rear-end	Dry	Daylight	Clear	Travelling straight ahead	Collision with motor vehicle in traffic	No improper driving
88	08/12/2019	Mon 9:15		Off-peak	3		Rear-end		Dark - lighted roadway	Clear	Slowing or stopped in traffic / Travelling straight ahead	Collision with motor vehicle in traffic	, i
					3	0 Property damage only		Dry				Collision with motor	No improper driving /
89	08/16/2019	Fri 12:35	5 PM C	Off-peak	2	Property damage only	Angle Sideswipe, same	Dry	Daylight	Clear	Travelling straight ahead Travelling straight ahead /	vehicle in traffic Collision with motor	Unknown No improper driving /
90	08/24/2019	Sat 3:26	РМ С	Off-peak	3	0 Property damage only	direction	Dry	Daylight	Clear	Changing lanes	vehicle in traffic	Unknown No improper driving /
91	09/05/2019	Thu 12:49	9 PM C	Off-peak	2	0 Property damage only	Angle	Dry	Daylight	Clear	Travelling straight ahead / Turning right	vehicle in traffic	Disregarded traffic signs, signals, road markings / Made an improper turn
92	09/05/2019	Thu 3:01	AM C	Off-peak	2	0 Property damage only	Angle	Dry	Dark - lighted roadway	Clear	Travelling straight ahead / Turning left	Collision with motor vehicle in traffic	Unknown
93	09/17/2019	Tue 5:11		Off-peak	2	0 Property damage only	Sideswipe, same direction	Dry	Dawn	Clear	Travelling straight ahead	Collision with motor vehicle in traffic	No improper driving / Failure to keep in proper lane or running off road
94	10/03/2019	Thu 9:04	PM C	Off-peak	2	1 Non-incapacitating	Angle	Wet	Dark - lighted roadway	Rain	Travelling straight ahead / Turning left	Collision with motor vehicle in traffic	Failed to yield right of way / No improper driving
95	10/21/2019	Mon 1:01		Off-peak	2	1 Non-incapacitating	Angle	Dry	Dark - lighted roadway	Clear	Travelling straight ahead	Collision with motor vehicle in traffic	No improper driving / Disregarded traffic signs, signals, road markings
96	10/24/2019	Thu 4:54	PM P	^o eak	2	1 Incapacitating	Angle	Dry	Daylight	Clear	Travelling straight ahead	Collision with motor vehicle in traffic	No improper driving / Disregarded traffic signs, signals, road markings
97	11/02/2019	Sat 11:00	D PM C	Off-peak	2	0 Property damage only	Sideswipe, same direction	Dry	Dark - lighted roadway	Clear	Travelling straight ahead	Collision with motor vehicle in traffic	Unknown
98	11/17/2019	Sun 4:00	AM C	Off-peak	1	0 Property damage only	Single vehicle crash	Dry	Dark - lighted roadway	Clear	Turning left	Collision with utility pole	Unknown
99	11/21/2019	Thu 7:15	PM C	Off-peak	2	Property damage only	Angle	Dry	Dark - lighted roadway	Cloudy	Travelling straight ahead / Turning left	Collision with motor vehicle in traffic	Unknown
100	11/21/2019	Thu 8:26	РМ С	Off-peak	2	1 Non-incapacitating	Angle	Dry	Dark - lighted roadway	Clear	Turning left	Collision with motor vehicle in traffic	No improper driving / Disregarded traffic signs, signals, road markings
101	12/04/2019	Wed 11:00	O PM C	Off-peak	2	Property damage only	Angle	Wet	Dark - lighted roadway	Clear	Travelling straight ahead	Collision with motor vehicle in traffic	No improper driving / Other improper action
102	12/11/2019	Wed 10:13		Off-peak	2	2 Non-incapacitating	Angle	Wet	Dark - lighted roadway	Rain	, ,	Collision with motor vehicle in traffic	No improper driving / Disregarded traffic signs, signals, road markings
							Sideswipe, opposite				Travelling straight ahead / Turning	Collision with motor	Failed to yield right of way /
103	12/18/2019	Wed 7:25	PM C	Off-peak	2	0 Property damage only	direction	Dry	Dark - lighted roadway	Clear	left	vehicle in traffic	No improper driving



REGION MPO



Route 9 and Maynard Road

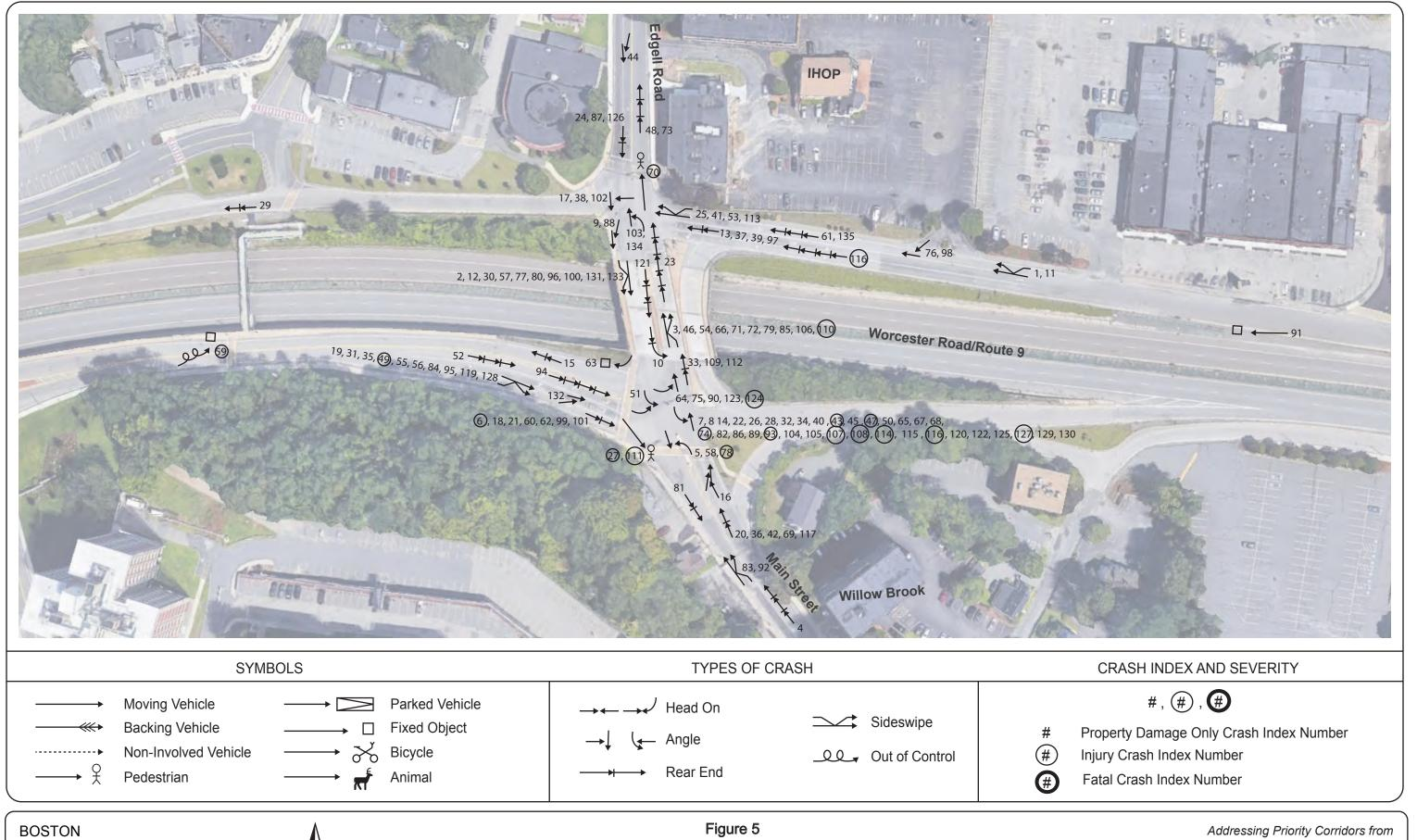
Route 9 in Framingham and Natick

Index	Crash Date	Day Ti	me	Peak Hour #	Veh #	Injured Crash Severity	Manner of Collision	Road Surface Conditions	Ambient Light Conditions	Weather Conditions	Vehicle Actions Prior to Crash	Most Harmful Event	Driver Contributing Code
1	02/06/2015	Fri	3:12 PM	Off-peak	2	1 Possible injury	Rear end	Wet	Daylight	Clear	Slowing or stopped in traffic	Collision with motor vehicle in transport	
											0	Collision with motor	
2	02/07/2015	Sat	2:35 PM	Off-peak	3	1 Non-incapacitating	Rear end	Slush	Daylight	Snow	Slowing or stopped in traffic	vehicle in transport Collision with motor	Inattention / No improper driving No improper driving / Followed too
3	02/10/2015	Tue	7:16 AM	Peak	2	0 Property damage only	Rear end	Slush	Daylight	Cloudy	Slowing or stopped in traffic	vehicle in transport	closely
							Sideswipe, same		3	,	<u> </u>	Collision with motor	
4	03/03/2015	Tue	7:11 AM	Peak	2	0 Property damage only	direction	Dry	Daylight	Clear	Travelling straight ahead	vehicle in transport	No improper driving / Unknown
5	03/07/2015	Sat	1.52 DM	Off-peak	2	0 Property damage only	Poor and	Dry	Daylight	Clear	Travelling straight ahead	Collision with motor vehicle in transport	No improper driving / Unknown
3	03/01/2013	Jai	1.55 1 101	Оп-реак	2	o i roperty damage omy	ixeai ellu	ыу	Dayligitt	Cicai	Traveling energin arread	Collision with motor	No improper driving / Followed too
6	04/09/2015	Thu	4:10 PM	Peak	3	0 Property damage only	Rear end	Wet	Daylight	Rain	Slowing or stopped in traffic	vehicle in transport	closely
_	0.4/00/0045		4.05.514						D 11.1		Travelling straight ahead / Slowing or		
7	04/29/2015	Wed	4:35 PM	Peak	4	0 Property damage only	Rear end	Dry	Daylight	Clear	stopped in traffic	vehicle in transport Collision with motor	No improper driving / Followed too
8	05/13/2015	Wed	1:58 PM	Off-peak	2	0 Property damage only	Rear end	Dry	Daylight	Clear	Travelling straight ahead / Merging	vehicle in transport	closely
												Collision with motor	No improper driving / Followed too
9	05/13/2015	Wed	3:32 PM	Peak	3	0 Property damage only	Rear end	Dry	Daylight	Clear	Travelling straight ahead / Slaving or	vehicle in transport	closely
10	06/12/2015	Fri	7·26 PM	Off-peak	2	1 Non-incapacitating	Rear end	Dry	Daylight	Cloudy	Travelling straight ahead / Slowing or stopped in traffic	Collision with motor vehicle in transport	Inattention / No improper driving
10	00/12/2010		7.20 T W	On peak		T Non independing	Sideswipe, same	Diy	Dayligitt	Cloudy	оторров и от от от	Collision with motor	
11	07/02/2015	Thu	3:06 PM	Off-peak	1	0 Property damage only	direction	Dry	Daylight	Clear	Travelling straight ahead	vehicle in transport	No improper driving
40	07/40/0045	Thu	4.00 DM	Deels	2	4 Danaikla inium.	Deerand	D	Decilialet	Class	Slowing or stopped in traffic	Collision with motor vehicle in transport	No improper driving / Followed too closely
12	07/16/2015	Thu	4:28 PM	Peak	3	1 Possible injury	Rear end	Dry	Daylight	Clear	Travelling straight ahead / Slowing or	•	closely
13	07/24/2015	Fri	7:36 AM	Peak	2	1 Possible injury	Rear end	Dry	Daylight	Clear	stopped in traffic	vehicle in transport	No improper driving / Unknown
												Collision with motor	
14	08/25/2015	Tue	4:08 PM	Peak	3	0 Property damage only	Rear end	Dry	Daylight	Clear	Travelling straight ahead / Slowing or	vehicle in transport	Unknown
15	09/01/2015	Tue	4:32 PM	Peak	2	0 Property damage only	Rear end	Dry	Daylight	Clear	Travelling straight ahead / Slowing or stopped in traffic	vehicle in transport	
						reperty damage cmy		,	= =,g		Travelling straight ahead / Slowing or	Collision with motor	
16	09/25/2015	Fri	12:41 PM	Off-peak	3	1 Possible injury	Rear end	Dry	Daylight	Clear	stopped in traffic	vehicle in transport	
													No improper driving / Made an
											Turning right / Travelling straight	Collision with motor	improper turn / Failure to keep in
17	10/07/2015	Wed	1:23 AM	Off-peak	2	0 Property damage only	Angle	Dry	Dark - lighted roadway	Clear	ahead	vehicle in transport	proper lane or running off road
40	11/02/2015	Tue	0.E4 DM	Off mode	2	O Dronarty damage only	Sideswipe, same direction	Dmr	Doublight	Class	Travelling straight ahead	Collision with motor vehicle in transport	No improper driving
18	11/03/2015	Tue	2:51 PM	Оп-реак	2	0 Property damage only	ullection	Dry	Daylight	Clear	Travelling Straight aneau	Collision with motor	No improper driving No improper driving / Followed too
19	11/08/2015	Sun	6:45 PM	Off-peak	2	0 Property damage only	Rear end	Dry	Dark - lighted roadway	Clear	Slowing or stopped in traffic	vehicle in transport	closely
												Collision with motor	No improper driving / Disregarded traffic signs, signals, road markings
20	11/11/2015	Wed	9:18 PM	Off-peak	2	1 Non-incapacitating	Angle	Wet	Dark - lighted roadway	Rain	Travelling straight ahead	vehicle in transport	/ Failed to yield right of way
						·					Travelling straight ahead / Slowing or		
21	12/15/2015	Tue	6:25 PM	Peak	2	0 Property damage only	Rear end	Dry	Dark - lighted roadway	Clear	stopped in traffic	vehicle in transport	No impropor driving / Falleys d.
22	01/13/2016	Wed	2:51 PM	Off-peak	2	0 Possible injury	Rear end	Dry	Daylight	Clear	Travelling straight ahead / Slowing or stopped in traffic	vehicle in transport	No improper driving / Followed too closely
	5 .7 TO/2010			p.san	-	. occidio irijury		,	= 5,1.5		Travelling straight ahead / Slowing or	•	No improper driving / Followed too
23	01/18/2016	Mon	5:07 PM	Peak	2	0 Property damage only	Rear end	Dry	Dark - lighted roadway	Clear	stopped in traffic	vehicle in transport	closely
24	04/40/0040	т	10-20 DI4	Off pools		O Proporty damage of	Door and	Dny	Dark - roadway not lighted	Cloor	Travelling straight ahead / Slowing or stopped in traffic	Collision with motor vehicle in transport	
24	01/19/2016	Tue	10:28 PM	Оп-реак	3	0 Property damage only	Sideswipe, same	Dry	Dark - Toduway Hot lighted	Clear	Stopped in traille	Collision with motor	
25	02/11/2016	Thu	6:43 PM	Off-peak	2	0 Property damage only	direction	Dry	Dark - lighted roadway	Clear	Travelling straight ahead	vehicle in transport	No improper driving / Unknown
							0:1:					O alliana and	N
26	02/20/2016	Sat	12:45 PM	Off-neak	2	0 Property damage only	Sideswipe, same direction	Dry	Daylight	Clear	Travelling straight ahead	Collision with motor vehicle in transport	No improper driving / Disregarded traffic signs, signals, road markings
20	02/20/2010	Jai	12.70 F IVI	оп-реак	2	o i Toperty damage only	all cotton	ыу	Daylight	Oicai	Travelling straight ahead / Slowing or	•	No improper driving / Followed too
27	02/29/2016	Mon	4:24 PM	Peak	2	0 Property damage only	Rear end	Dry	Daylight	Clear	stopped in traffic	vehicle in transport	closely
00	02/02/0240	\A/ ~ -!	44,44.4	Off no als	0	4 Naminana - Tatian	Door or d	Dev	Doublight	Clear	Travelling straight ahead / Slowing or stopped in traffic		No improper driving / Followed too
28	03/02/2016	Wed	11:11 AM	Оп-реак	2	1 Non-incapacitating	Rear end	Dry	Daylight	Clear	stopped in traffic Turning right / Travelling straight	vehicle in transport Collision with motor	closely
29	04/07/2016	Thu	11:26 AM	Off-peak	2	0 Property damage only	Angle	Dry	Daylight	Clear	ahead	vehicle in transport	No improper driving

20	00/47/0040	F.:	0.04 AM	Deal	4	O Decreate description	Anala	D	Day limbi	Olean	Clausing or atonned in traffic	Collision with padastrian	Na income a dalcina
30	06/17/2016	Fri	8:31 AM	Реак	1	0 Property damage only	Angle	Dry	Daylight	Clear	Slowing or stopped in traffic	Collision with pedestrian Collision with motor	No improper driving / Followed too
31	06/26/2016	Sun	4:16 PM	Off-peak	2	0 Property damage only	Rear end	Dry	Daylight	Clear	Entering traffic lane	vehicle in transport	closely
32	07/03/2016	Sun	12:00 AM	Off-peak	2	Property damage only	Rear end	Dry	Daylight	Clear	Travelling straight ahead / Slowing or stopped in traffic	vehicle in transport	No improper driving / Followed too closely
33	09/01/2016	Thu	7:14 AM		3			Dry	Daylight	Cloudy	Travelling straight ahead / Slowing or stopped in traffic	Collision with motor vehicle in transport	No improper driving / Followed too closely
												Collision with motor	No improper driving / Followed too
34	11/05/2016	Sat	12:46 PM	Off-peak	2	2 Possible injury	Rear end	Dry	Daylight Dark - unknown roadway	Clear	Slowing or stopped in traffic	vehicle in transport Collision with motor	Closely Wrong side or wrong way / No
35	11/12/2016	Sat	2:38 AM	Off-peak	2	0 Possible injury	Head on	Dry	lighting	Clear	Travelling straight ahead	vehicle in transport	improper driving
											Travelling straight ahead / Slowing or		
36	11/15/2016	Tue	4:39 PM	Реак	2	Property damage only	Rear end	Wet	Dusk	Rain	stopped in traffic	vehicle in transport	
37	11/22/2016	Tue	5:40 PM	Peak	2	0 Property damage only	Sideswipe, same direction	Dry	Dark - lighted roadway	Clear	Turning right	Collision with motor vehicle in transport	No improper driving / Operating vehicle in erratic, reckless, careless, negligent or aggressive manner / Other improper action
38	11/25/2016	Fri	10:50 AM	Off-peak	2	0 Property damage only	Rear end	Wet	Daylight	Rain	Travelling straight ahead	Collision with motor vehicle in transport	No improper driving / Operating vehicle in erratic, reckless, careless, negligent or aggressive manner
39	12/17/2016	Sat	1:16 PM	Off-peak	1	0 Property damage only	Single vehicle crash	Snow	Other	Snow	Other	Collision with light pole or other post/support	Other improper action
									Dada Paktadaradara			Collision with motor	
40	12/23/2016	Fri	4:46 PM	Peak	2	0 Property damage only	Angle	Dry	Dark - lighted roadway	Clear	lanes Travelling straight ahead / Slowing or	vehicle in transport Collision with motor	Unknown
41	01/10/2017	Tue	8:04 AM	Peak	3	0 Property damage only	Rear end	Ice	Daylight	Clear	stopped in traffic	vehicle in transport	No improper driving / Unknown
42	02/10/2017	Fri	5:25 PM	Peak	2	0 Property damage only	Rear end	Slush	Dark - lighted roadway	Clear	Travelling straight ahead / Slowing or stopped in traffic	Collision with motor vehicle in transport	
43	02/17/2017	Fri	7:20 AM	Peak	2	0 Property damage only	Rear end	Unknown	Unknown	Unknown	Travelling straight ahead / Slowing or stopped in traffic	Collision with motor vehicle in transport	No improper driving / Followed too closely / Other improper action
44	02/27/2017	Mon	8:14 AM	Dools	2	O Dranarti damaga anti	Door and	Dev	Daylight	Clear	Travelling straight ahead	Collision with motor vehicle in transport	No improper driving / Followed too closely
44	02/2//2017	Mon	0. 14 AIVI	reak	2	Property damage only	Rear end	Dry	Daylight	Clear	Travelling straight aread	Collision with motor	No improper driving / Followed too
45	03/10/2017	Fri	11:06 AM	Off-peak	2	0 Property damage only	Rear end	Snow	Daylight	Snow	Entering traffic lane	vehicle in transport	closely
46	04/03/2017	Mon	3:29 PM	Off-peak	3	0 Property damage only	Rear end	Dry	Daylight	Clear	Travelling straight ahead / Slowing or stopped in traffic	vehicle in transport	No improper driving / Followed too closely
47	04/12/2017	Wed	8:22 AM		2	1 Possible injury		Dry	Daylight	Clear	Travelling straight ahead		No improper driving / Followed too closely
40	04/40/0047	ام ۱۸۷	0.22 414	Deal	0	4 Non-in-ann-itation	Description	D	Davillahi	Olana	Travelling straight ahead / Slowing or		No improper driving / Followed too
48	04/12/2017	Wed	8:33 AM	геак	2	1 Non-incapacitating	Rear end	Dry	Daylight	Clear	stopped in traffic	vehicle in transport	closely
10	05/47/0047	104-1	4.44.51	Deal	4	O Drangat Have	Cinala velicita	D	Davidialet	Olara	Entoning to ffice to	Collision with light pole	Halmanin
49	05/17/2017	Wed	4:14 PM	reak	T	Property damage only	Single vehicle crash	Dry	Daylight	Clear	Entering traffic lane	or other post/support Collision with other	Unknown
50	06/02/2017	Fri	5:39 PM	Peak	1	0 Property damage only	Single vehicle crash	Dry	Daylight	Clear		movable object	No improper driving
51	07/06/2017	Thu	6:50 AM	Off-peak	2	0 Property damage only	Rear end	Dry	Daylight	Clear	Travelling straight ahead / Slowing or stopped in traffic	Collision with motor vehicle in transport	No improper driving / Followed too closely
J.	01700/2017	1110	0.00 AW	on pour		o . Toporty damage only			Daylight		Travelling straight ahead / Slowing or	Collision with motor	No improper driving / Followed too
52	07/28/2017	Fri	2:57 PM	Off-peak	2	0 Property damage only		Dry	Daylight	Clear	stopped in traffic	vehicle in transport Collision with parked	closely
53	08/10/2017	Thu	1:10 AM	Off-peak	2	0 Property damage only	Sideswipe, same direction Sideswipe, same	Dry	Dark - lighted roadway	Clear	Travelling straight ahead / Parked	motor vehicle Collision with motor	Fatigued/asleep
54	08/17/2017	Thu	2:28 PM	Off-peak	2	0 Property damage only	• •	Dry	Daylight	Clear	Travelling straight ahead	vehicle in transport	Unknown
	00/07/0047	Cum	6.20 DM	Off pook	2	O Bronorty domage and	Boor and	Day	Doulight	Cloor	Travelling straight ahead / Slowing or stopped in traffic	Collision with motor vehicle in transport	No improper driving / Followed too closely
55	08/27/2017	Sun	0.38 PM	Off-peak	3	Property damage only	real end	Dry	Daylight	Clear		Collision with motor	Glosely
56	09/05/2017	Tue	4:43 PM	Peak	2	0 Property damage only	Angle	Dry	Daylight	Clear	ahead	vehicle in transport	Unknown
57	09/29/2017	Fri	7:21 PM	Off-peak	2	1 Possible injury	Rear end	Dry	Dark - lighted roadway	Clear	Entering traffic lane / Travelling straight ahead	Collision with motor vehicle in transport	No improper driving / Followed too closely
								•	,				•

58	10/18/2017	Wed	8:44 AM	Peak	2	0 Possible injury	Rear end	Dry	Daylight	Clear	Travelling straight ahead / Slowing or stopped in traffic	Collision with motor vehicle in transport	No improper driving / Followed too closely
59	10/25/2017	Wed	4:08 PM	Peak	1	1 Non-incapacitating	Angle	Wet	Daylight	Rain	Slowing or stopped in traffic	Collision with cyclist	No improper driving
60	10/28/2017	Sat	10:33 PM	Off-peak	2	0 Property damage only	Angle	Dry	Dark - lighted roadway	Clear	Turning right	Collision with motor vehicle in transport	No improper driving / Other improper action
61	10/29/2017	Sun	1:36 PM	Off-peak	2	0 Property damage only	Rear end	Wet	Daylight	Rain		Collision with motor vehicle in transport	
62	11/06/2017	Mon	5:09 PM	Peak	3	1 Non-incapacitating	Rear end	Wet	Dark - lighted roadway	Rain	Travelling straight ahead / Slowing or stopped in traffic	vehicle in transport	Inattention / No improper driving
63	11/27/2017	Mon	12:34 PM	Off-peak	3	0 Property damage only	Rear end	Dry	Daylight	Clear	Travelling straight ahead	Collision with motor vehicle in transport	Unknown
64	12/25/2017	Mon	8:34 AM		1	0 Property damage only		Snow	Daylight	Snow	Travelling straight ahead	Collision with guardrail	No improper driving
						and the second second second					Slowing or stopped in traffic /	Collision with motor	No improper driving / Followed too
65	01/07/2018	Sun	5:05 PM	Off-peak	2	1 Non-incapacitating	Rear end	Wet	Dark - lighted roadway	Clear	Changing lanes	vehicle in transport	closely
20	04/44/0040	The	44.00.414	0.00		0. Daniel daniel and a series	December	NA/-1	D. C.L.	Observation	Travelling straight ahead / Slowing or		
66	01/11/2018	Thu	11:03 AM	Оп-реак	2	0 Property damage only	Rear end	Wet	Daylight	Cloudy	stopped in traffic Travelling straight ahead / Slowing or	vehicle in transport	Unknown No improper driving / Followed too
67	01/26/2018	Fri	11:20 AM	Off-peak	2	0 Property damage only	Rear end	Dry	Dark - roadway not lighted	Clear	stopped in traffic	vehicle in transport	closely
68	02/03/2018	Sat	5:32 AM	Off-peak	2	2 Non-incapacitating	Angle	Dry	Dark - lighted roadway	Clear	Travelling straight ahead	Collision with motor vehicle in transport	Failure to keep in proper lane or running off road / Operating vehicle in erratic, reckless, careless, negligent or aggressive manner / No improper driving
60	00/00/0040	Thu	5:40 DM	Deal		0 Dunnanti dannan anti-	Deerand	lee.	Dark lighted readway	Class	Travelling straight ahead / Slowing or		
69	02/08/2018	Thu	5:46 PM	Реак	2	0 Property damage only	Rear end	Ice	Dark - lighted roadway	Clear	stopped in traffic Travelling straight ahead / Slowing or	vehicle in transport	
70	03/19/2018	Mon	4:24 PM	Peak	2	0 Property damage only	Rear end	Dry	Daylight	Clear	stopped in traffic	vehicle in transport	
	331012012					and the second second second					Travelling straight ahead / Slowing or	Collision with motor	
71	05/03/2018	Thu	10:19 PM	Off-peak	2	0 Property damage only	Rear end	Dry	Dark - lighted roadway	Clear	stopped in traffic	vehicle in transport	No improper driving
72	05/08/2018	Tue	9:45 AM	Peak	2	1 Non-incapacitating	Rear end	Dry	Daylight	Clear	Travelling straight ahead / Slowing or stopped in traffic	Collision with motor vehicle in transport	No improper driving / Followed too closely
									, 0			Collision with motor	
73	05/24/2018	Thu	6:43 AM	Off-peak	2	0 Property damage only	Rear end	Dry	Daylight	Clear	Entering traffic lane	vehicle in transport	Followed too closely
74	07/01/2018	Sun	8:56 PM		1	0 Property damage only	Single vehicle crash	Dry	Dark - lighted roadway	Clear	Changing lanes / Travelling straight ahead Travelling straight ahead / Slowing or		Operating vehicle in erratic, reckless, careless, negligent or aggressive manner / No improper driving No improper driving / Followed too
75	08/07/2018	Tue	9:15 AM	Peak	2	1 Non-incapacitating	Rear end	Dry	Daylight	Clear	stopped in traffic	vehicle in transport	closely
76	09/06/2018	Thu	6:07 PM	Dook	2	0 Proporty domago only	Sideswipe, same direction	Wet	Doulight	Rain	Travelling straight ahead	Collision with motor vehicle in transport	No improper driving
70	09/00/2018	HIU	0.07 PIVI	reak	2	0 Property damage only	direction	vvei	Daylight	RdIII	Travelling straight ahead / Slowing or		No improper driving / Followed too
77	09/10/2018	Mon	3:43 PM	Peak	4	1 Possible injury	Rear end	Wet	Daylight	Rain	stopped in traffic	vehicle in transport	closely
											Travelling straight ahead / Slowing or		
78	10/04/2018	Thu	5:04 PM	Peak	2	0 Property damage only	Rear end	Dry	Daylight	Clear	stopped in traffic	vehicle in transport	No improper driving
79	10/06/2018	Sat	7:21 PM	Off-peak	1	0 Property damage only	Single vehicle crash	Dry	Dark - lighted roadway	Clear	Changing lanes	Collision with median barrier	Failure to keep in proper lane or running off road
				·			Sideswipe, same					Collision with motor	
80	10/13/2018	Sat	1:54 PM	Off-peak	2	0 Property damage only	direction	Dry	Daylight	Clear	lanes	vehicle in transport	Inattention / No improper driving
81	10/18/2018	Thu	6:34 PM	Off-peak	2	0 Property damage only	Rear end	Dry	Dark - lighted roadway	Clear	Travelling straight ahead / Slowing or stopped in traffic	Collision with motor vehicle in transport	
												Collision with motor	
82	11/13/2018	Tue	8:47 AM	Peak	2	0 Property damage only	Rear end	Wet	Daylight	Cloudy	Entering traffic lane	vehicle in transport	Distracted / No improper driving
83	12/11/2018	Tue	5:59 PM	Peak	1	1 Incapacitating	Single vehicle crash	Dry	Dark - lighted roadway	Clear	Travelling straight ahead	Collision with pedestrian	No improper driving
84	12/31/2018	Mon	2:30 AM	Off-peak	1	0 Property damage only	_	Dry	Dark - lighted roadway	Clear	Unknown	Unknown	Unknown
												Collision with motor	Followed too closely / No improper
85	01/07/2019	Mon	7:43 AM	Peak	3	0 Property damage only	Rear end	Sand, mud, dirt, oil, gravel	Daylight	Clear	Travelling straight ahead	vehicle in traffic	driving
86	01/07/2019	Mon	9:38 AM	Peak	2	1 Possible injury	Rear end	Dry	Daylight	Clear	Slowing or stopped in traffic / Travelling straight ahead	Collision with motor vehicle in traffic	No improper driving / Unknown
											Turning right / Travelling straight	Collision with motor	Failed to yield right of way /
87	01/08/2019	Tue	5:22 PM	Peak	2	0 Property damage only	Angle	Wet	Dark - lighted roadway	Rain	ahead	vehicle in traffic	Unknown

										Turning right / Slowing or stopped in	Collision with motor	Followed too closely / No improper
88	01/21/2019	Mon	6:55 PM Off-peak	2	0 Unknown	Rear end	Ice	Dark - lighted roadway	Clear	traffic	vehicle in traffic	driving
00	01/21/2010	IIIOII	o.co i iii on poak		o omalowii	Trour ond		_ am iiginea veaamay	Sidui			Failure to keep in proper lane or
						Sideswipe, same					Collision with motor	running off road / No improper
89	02/18/2019	Mon	11:00 PM Off-peak	2	2 Possible injury	direction	Dry	Dark - lighted roadway	Clear	Travelling straight ahead	vehicle in traffic	driving
						Sideswipe, same				Travelling straight ahead / Entering	Collision with motor	
90	03/19/2019	Tue	2:02 PM Off-peak	2	0 Property damage only	direction	Dry	Daylight	Clear	traffic lane	vehicle in traffic	No improper driving
										0	0 111 111 1	Followed too closely / Driving too
0.4	00/00/0040	-	0.40 DM 0%		O Decrete describe	Decreed	D.	Deckeld	Oleren	Slowing or stopped in traffic /	Collision with motor vehicle in traffic	fast for conditions / No improper
91	03/22/2019	Fri	3:13 PM Off-peak	4	0 Property damage only	Rear end	Dry	Daylight	Clear	Travelling straight ahead Travelling straight ahead / Slowing or		driving
92	04/19/2019	Fri	9:10 AM Peak	2	0 Property damage only	Rear end	Dry	Daylight	Clear	stopped in traffic	vehicle in traffic	Unknown / No improper driving
32	04/13/2013		3. TO AIM I Cak	2	o i roperty damage omy	rcar cna	Diy	Daylight	Olcai	ctopped in traine		Chimicani y the improper uniting
												Swerving or avoiding due to wind,
											Collision with motor	slippery surface, vehicle, object, non-
93	04/19/2019	Fri	6:05 PM Peak	1	0 Property damage only	Single vehicle crash	Dry	Daylight	Cloudy	Turning right	vehicle in traffic	motorist in roadway, etc
												Disregarded traffic signs, signals,
										a		road markings / Failure to keep in
	0.4/0.4/00.40		40.00.414.0%		0.11	Sideswipe, same		5 "11		Changing lanes / Travelling straight	Collision with motor	proper lane or running off road / No
94	04/24/2019	Wed	10:03 AM Off-peak	2	2 Non-incapacitating	direction	Dry	Daylight	Clear	ahead	vehicle in traffic	improper driving
95	06/21/2019	Fri	1:21 PM Off-peak	2	0 Property damage only	Rear end	Unknown	Daylight	Rain	Slowing or stopped in traffic / Travelling straight ahead	Collision with motor vehicle in traffic	Unknown
90	00/21/2019	FIL	1.21 FIVI OII-peak	Δ	o Property damage only	Real ellu	OTIKITOWIT	Daylight	Raili	Turning right / Travelling straight	Collision with motor	Olikilowii
96	06/28/2019	Fri	7:54 AM Peak	2	0 Property damage only	Angle	Unknown	Daylight	Clear	ahead	vehicle in traffic	Unknown / No improper driving
	00/20/2010		7101711111110111		o i reporty damage omy	/ u.ig.e		2 Lyngin				No improper driving / Followed too
										Slowing or stopped in traffic /	Collision with motor	closely / Driving too fast for
97	07/22/2019	Mon	7:49 AM Peak	4	2 Non-incapacitating	Rear end	Unknown	Daylight	Clear / Cloudy	Travelling straight ahead	vehicle in traffic	conditions
												Failure to keep in proper lane or
98	08/13/2019	Tue	7:17 PM Off-peak	1	1 Possible injury	Single vehicle crash	Dry	Daylight	Clear	Travelling straight ahead	Collision with guardrail	running off road
99	08/28/2019	Wed	2:21 PM Off-peak	1	0 Property damage only	Single vehicle crash	Wet	Daylight	Cloudy / Rain	Travelling straight ahead	Collision with utility pole	Followed too closely
										Slowing or stopped in traffic /	Collision with motor	
100	09/03/2019	Tue	4:28 PM Peak	2	Property damage only	Angle	Dry	Daylight	Clear	Travelling straight ahead	vehicle in traffic	Unknown
		_				Sideswipe, same				Changing lanes / Travelling straight	Collision with motor	Other improper action / No
101	09/24/2019	Tue	9:43 AM Peak	2	0 Property damage only	direction	Dry	Daylight	Clear	ahead	vehicle in traffic	improper driving
102	10/04/2019	Fri	2:44 PM Off-peak	2	0 Property damage only	Rear end	Dry	Daylight	Clear	Travelling straight ahead / Slowing or stopped in traffic	Collision with motor vehicle in traffic	Distracted / No improper driving
102	10/04/2019	FII	2.44 PIVI OII-peak	2	o Property damage only	Real ellu	Diy	Daylight	Cledi	Slowing or stopped in traffic /	Collision with motor	Distracted 7 No improper driving
103	10/11/2019	Fri	2:03 PM Off-peak	2	0 Property damage only	Rear end	Wet	Daylight	Rain	Travelling straight ahead	vehicle in traffic	Unknown / No improper driving
100	10/11/2010		2.00 FW On peak		o r roporty damage only	Tour ond	1100	Dayngiit	T WIII		Collision with motor	
104	10/30/2019	Wed	3:28 PM Off-peak	1	2 Possible injury	Single vehicle crash	Wet	Daylight	Cloudy / Rain	Travelling straight ahead	vehicle in traffic	No improper driving
						3 - 15.5 1.2.511			,		Collision with motor	Followed too closely / No improper
105	10/30/2019	Wed	7:20 PM Off-peak	2	3 Possible injury	Rear end	Wet	Dark - lighted roadway	Cloudy	Travelling straight ahead	vehicle in traffic	driving
											Collision with motor	No improper driving / Followed too
106	11/17/2019	Sun	5:12 PM Off-peak	2	0 Property damage only	Rear end	Wet	Dark - roadway not lighted	Snow	Entering traffic lane	vehicle in traffic	closely
										Travelling straight ahead / Slowing or		Followed too closely / No improper
107	12/12/2019	Thu	3:20 PM Off-peak	2	0 Property damage only	Rear end	Dry	Daylight	Clear	stopped in traffic	vehicle in traffic	driving



BOSTON REGION MPO



Figure 5
Collision Diagram 2015–19
Route 9 and Edgell Road/Main Street

Addressing Priority Corridors from the LRTP Needs Assessment: Route 9 in Framingham and Natick

								WidssDOT Crash	Data 2010-2010				
Index	Crash Date Day	у Т	ime	Peak Hour # Veh	# Injured	Crash Severity	Manner of Collision	Road Surface Condition	Ambient Light Conditions	Weather Conditions	Vehicle Actions Prior to Crash	Most Harmful Event	Driver Contributing Code
							Sideswipe, same					Collision with motor vehicle	No improper driving / Driving
1	01/03/2015	Sat 6	:33 PM	Off-peak	2	0 Property damage only	direction	Snow	Dark - lighted roadway	Snow / Sleet, hail	Travelling straight ahead	in traffic	too fast for conditions
							Sideswipe, same				Turning right / Travelling straight	Collision with motor vehicle	
2	01/15/2015	Thu 1	1:00 AM	Off-peak	2	0 Property damage only	direction	Wet	Daylight	Cloudy	ahead	in traffic	Inattention / Unknown
							Sideswipe, same					Collision with motor vehicle	
3	01/19/2015	Mon 5	:12 PM	Peak	2	Property damage only	direction	Dry	Dark - lighted roadway	Clear	Turning left	in traffic Collision with motor vehicle	Unknown No improper driving /
4	01/25/2015	Sun 1	2:00 PM	Off-peak	3	0 Property damage only	Rear-end	Wet	Daylight	Clear	Slowing or stopped in traffic	in traffic	Followed too closely
											Travelling straight ahead / Turning	Calliaion with mater vehicle	No improper driving / Failed
5	02/06/2015	Fri 5	:52 PM	Peak	2	0 Property damage only	Angle	Dry	Dark - unknown	Clear	left	in traffic	No improper driving / Failed to yield right of way
						, , , ,		,					
6	02/17/2015	Tue 5	:50 AM	Off-peak	2	1 Non-incapacitating	Rear-end	Dry	Dawn	Clear	Turning right	Collision with motor vehicle in traffic	Inattention / Followed too closely / No improper driving
-	02/1//2013	Tue 5	.50 AW	Оп-реак		1 Non-incapacitating	real-end	Diy	Dawii	Olcai	Turning right	in damo	closely 7 110 improper driving
_											Travelling straight ahead / Turning		No improper driving / Failed
7	02/25/2015	Wed 3	:13 PM	Off-peak	2	Property damage only	Angle	Dry	Daylight	Clear	left	in traffic	to yield right of way
											Travelling straight ahead / Turning	Collision with motor vehicle	No improper driving / Failed
8	04/22/2015	Wed 4	:02 PM	Peak	2	0 Property damage only	Angle	Dry	Daylight	Clear	left	in traffic	to yield right of way
												Collision with motor vehicle	No improper driving / Failed
9	05/05/2015	Tue 5	:06 PM	Peak	2	0 Property damage only	Angle	Dry	Daylight	Clear	Turning left	in traffic	to yield right of way
10	05/06/2015	Wed 6	:35 PM	Off-peak	2	Property damage only	Rear-end	Dry	Daylight	Clear	Turning left	Collision with motor vehicle in traffic	No improper driving
10	03/00/2013	Wed 0	.55 F W	Оп-реак	2	o Property damage only	i Near-end	Diy	Daylight	Cical	Turning left	in damo	No improper unving
							Sideswipe, same						No improper driving / Failed
11	05/16/2015	Sat 2	:27 PM	Off-peak	2	Property damage only	direction	Dry	Daylight	Clear / Cloudy	Travelling straight ahead	Collision with ditch	to yield right of way
							Sideswipe, same				Travelling straight ahead /	Collision with motor vehicle	No improper driving / Failed
12	06/16/2015	Tue 5	:20 PM	Peak	2	0 Property damage only	direction	Dry	Daylight	Cloudy	Changing lanes	in traffic	to yield right of way
											Slowing or stopped in traffic /	Collision with motor vehicle	No improper driving /
13	06/29/2015	Mon 1	:08 PM	Off-peak	2	0 Property damage only	Rear-end	Dry	Daylight	Cloudy	Travelling straight ahead	in traffic	Followed too closely
											Travelling straight ahead / Turning	Collision with motor vehicle	No improper driving / Failed
14	08/28/2015	Fri 3	:18 PM	Off-peak	2	0 Property damage only	Angle	Dry	Daylight	Clear	left	in traffic	to yield right of way
											Slowing or stopped in traffic /	Collision with motor vehicle	
15	09/15/2015	Tue 5	:30 PM	Peak	2	Property damage only	Rear-end	Dry	Dusk	Clear	Travelling straight ahead Changing lanes / Slowing or	in traffic	Unknown
											stopped in traffic / Travelling	Collision with motor vehicle	No improper driving / Failed
16	09/24/2015	Thu 4	:15 PM	Peak	3	0 Property damage only	Angle	Dry	Daylight	Clear	straight ahead	in traffic	to yield right of way
17	11/07/2015	Sat 7	:23 PM	Off-peak	2	0 Property damage only	Angle	Dry	Dark - lighted roadway	Cloudy	Travelling straight ahead / Turning left	Collision with motor vehicle in traffic	No improper driving / Failed to yield right of way
						opo.ty damage only						Collision with motor vehicle	No improper driving /
18	11/15/2015	Sun 8	:39 PM	Off-peak	2	0 Property damage only	Rear-end	Dry	Dark - lighted roadway	Clear	Travelling straight ahead	in traffic	Followed too closely
19	11/25/2015	Wed 2	:55 PM	Off-peak	2	0 Property damage only	Sideswipe, same direction	Unknown	Daylight	Unknown	Slowing or stopped in traffic / Turning left	Collision with motor vehicle in traffic	Unknown
											Slowing or stopped in traffic /	Collision with motor vehicle	
20	01/14/2016	Thu 1	2:00 AM	Off-peak	2	0 Property damage only	Rear-end	Dry	Daylight	Clear	Travelling straight ahead	in traffic Collision with motor vehicle	Unknown
21	01/21/2016	Thu 3	:55 PM	Peak	2	0 Property damage only	Rear-end	Dry	Daylight	Clear	Slowing or stopped in traffic	in traffic	No improper driving
											Travelling straight ahead / Turning		No improper driving / Failed
22	01/22/2016	Fri 1	:08 PM	Off-peak	2	Property damage only	Angle	Dry	Daylight	Clear	left Slowing or stopped in traffic /	in traffic Collision with motor vehicle	to yield right of way
23	01/28/2016	Thu 8	:03 AM	Peak	5	0 Property damage only	Rear-end	Dry	Daylight	Clear	Travelling straight ahead	in traffic	Unknown
0.4	00/00/0010	T	.24 .2.	0"	2	O Decreate descri	Deen exil	C	Durale	Claudin	Clowing or stonged in treffic	Collision with motor vehicle	
24	02/09/2016	Tue 6	:31 AM	Off-peak	2	Property damage only	Rear-end Sideswipe, same	Snow	Dusk	Cloudy	Slowing or stopped in traffic	in traffic Collision with motor vehicle	Unknown
25	03/16/2016	Wed 1	:59 PM	Off-peak	2	0 Property damage only	direction	Dry	Daylight	Clear	Turning left	in traffic	Unknown
26	03/24/2046	Mon 4	·21 DM	Off pack	2	0 Property democes and	Angle	Dny	Daylight	Clear	Travelling straight ahead / Turning left	Collision with motor vehicle in traffic	Unknown
26 27	03/21/2016 03/24/2016		:21 PM :12 PM	Off-peak Off-peak		0 Property damage only1 Non-incapacitating	Angle Single vehicle crash	Dry Unknown	Daylight Dusk	Clear Rain	Turning right	Collision with pedestrian	Unknown Unknown
21	03/24/2010	Thu 7	. IZ FIVI	Оп-реак		i Non-incapacitating	Olligie verlicie crasif	OTIKTIOWIT	Dusk	Ixalli	raming ngrit	Comsion with pedestrian	OHKHOWH

							macobo i ciaci			Travelling straight ahead / Turning	Collision with motor vehicle	Failed to yield right of way /
28	04/15/2016	Fri 8:20 AM	Peak	2	0 Property damage only	Head-on	Dry	Daylight	Clear	left	in traffic	Made an improper turn
											Collision with motor vehicle	
29	05/14/2016	Sat 5:46 PM	Off-peak	2	0 Property damage only	Rear-end	Dry	Daylight	Clear	Travelling straight ahead	in traffic Collision with motor vehicle	Unknown
30	06/05/2016	Sun 1:01 PM	Off-peak	2	0 Property damage only	Sideswipe, same direction	Wet	Daylight	Cloudy / Rain	Travelling straight ahead	in traffic	Unknown
31	06/12/2016	Sun 3:14 PM	Off-peak	2	Property damage only	Sideswipe, same direction	Dry	Daylight	Cloudy	Slowing or stopped in traffic / Changing lanes	Collision with motor vehicle in traffic	Operating vehicle in erratic, reckless, careless, negligent or aggressive manner / Failure to keep in proper lane or running off road
					, , , , ,			7,0		Travelling straight ahead / Turning	Collision with motor vehicle	
32	06/16/2016	Thu 6:19 PM	Peak	2	0 Property damage only	Angle	Dry	Daylight	Clear	left	in traffic	Unknown
33	07/06/2016	Wed 9:58 PM	Off-peak	2	0 Property damage only	Rear-end	Dry	Dark - lighted roadway	Clear	Travelling straight ahead	Collision with motor vehicle in traffic	Unknown
	0770072070		on poun		o i roporty damage omy	i tour ond	2.,	,	- Cloud	Travelling straight ahead / Turning	Collision with motor vehicle	
34	08/05/2016	Fri 1:54 PM	Off-peak	2	0 Property damage only	Angle	Dry	Daylight	Clear	left	in traffic	Unknown
35	08/12/2016	Fri 9:58 PM	Off-peak	2	0 Property damage only	Sideswipe, same direction	Dry	Dark - lighted roadway	Clear	Turning left	Collision with motor vehicle in traffic	Unknown
33	00/12/2010	1 11 9.30 F W	Оп-реак	2	o Property damage only	uncotion	Diy	Dark lighted roddway	Cicai	Slowing or stopped in traffic /	Collision with motor vehicle	
36	08/27/2016	Sat 3:29 PM	Off-peak	2	0 Property damage only	Rear-end	Dry	Daylight	Clear	Travelling straight ahead	in traffic	Followed too closely
	40/40/0040	0-4-0-00 FM	055 1-		0. Daniel	Description	Desir	Dark lighted readway	01	Slowing or stopped in traffic /		No improper driving /
37	12/10/2016	Sat 8:00 PM	Off-peak	2	0 Property damage only	Rear-end	Dry	Dark - lighted roadway	Clear	Travelling straight ahead	in traffic	Followed too closely Disregarded traffic signs,
38	12/13/2016	Tue 12:46 AM	Off-peak	2	0 Property damage only	Angle	Wet	Dark - lighted roadway	Rain	Slowing or stopped in traffic / Travelling straight ahead	Collision with motor vehicle in traffic	signals, road markings / No improper driving
	10/00/0010	W 1045 DM	0"					Dark lighted ready, av		Slowing or stopped in traffic /	Collision with motor vehicle	
39	12/28/2016	Wed 8:15 PM	Off-peak	2	0 Property damage only	Rear-end	Dry	Dark - lighted roadway	Clear	Travelling straight ahead Travelling straight ahead / Turning	in traffic Collision with motor vehicle	Unknown
40	12/28/2016	Wed 3:15 PM	Off-peak	2	1 Non-incapacitating	Angle	Dry	Daylight	Clear	left	in traffic	Unknown
						Sideswipe, same					Collision with motor vehicle	
41	01/19/2017	Thu 12:00 AM	Off-peak	2	Property damage only	direction	Dry	Daylight	Clear	Turning left	in traffic Collision with motor vehicle	Unknown
42	01/27/2017	Fri 4:25 PM	Peak	2	0 Property damage only	Rear-end	Dry	Dusk	Clear	Travelling straight ahead	in traffic	Unknown
										Travelling straight ahead / Turning	Collision with motor vehicle	
43	03/02/2017	Thu 6:15 PM	Peak	2	0 Property damage only	Angle	Dry	Dark - lighted roadway	Clear	left	in traffic	Unknown
44	03/16/2017	Thu 10:10 AM	Off-peak	2	0 Property damage only	Angle	Dry	Daylight	Clear	Unknown / Turning left	Collision with motor vehicle in traffic	Unknown
			į į		i i i i i i i i i i i i i i i i i i i			7, 3		Travelling straight ahead / Turning	Collision with motor vehicle	
45	03/31/2017	Fri 2:28 PM	Off-peak	2	1 Non-incapacitating	Angle	Wet	Daylight	Rain	left	in traffic	Unknown
46	04/08/2017	Sat 12:20 PM	Off-peak	2	0 Property damage only	Sideswipe, same direction	Dry	Daylight	Cloudy	Turning left	Collision with motor vehicle in traffic	Unknown
	0 11 001 20 11	500 12.20 1 111	on poun		o i reporty damage omy			24,9	Cicacy	Travelling straight ahead / Turning		
47	04/11/2017	Tue 3:40 PM	Peak	2	0 Property damage only	Angle	Dry	Daylight	Clear	left	in traffic	Unknown
48	04/16/2017	Sun 7:32 PM	Off-peak	3	0 Property damage only	Rear-end	Drv	Dark - lighted roadway	Clear	Travelling straight ahead / Overtaking/passing	Collision with motor vehicle in traffic	Unknown
40	04/10/2011	7.02 T W	оп реак		o Property damage only	Sideswipe, same	Diy	Jam ngmou roadmay	Olcai	C vortaining passing	Collision with motor vehicle	Onknown
49	04/24/2017	Mon 7:00 AM	Peak	2	1 Non-incapacitating	direction	Dry	Daylight	Clear	Turning right / Turning left	in traffic	Unknown
50	05/06/2017	Sat 1:31 PM	Off-peak	2	1 Possible	Angle	Wet	Daylight	Cloudy	Travelling straight ahead / Turning left	Collision with motor vehicle in traffic	Unknown
30	03/00/2017	Sat 1.31 FIVI	Оп-реак	2	I I USSIDIC	Aligie	** Cl	Dayligitt	Cioucy			Disregarded traffic signs,
											Collision with motor vehicle	signals, road markings /
51	06/01/2017	Thu 4:10 PM	Peak	2	0 Property damage only	Angle	Dry	Daylight	Clear	Turning left	in traffic	Failed to yield right of way
52	06/08/2017	Thu 7:04 PM	Off-peak	3	0 Property damage only	Rear-end Sideswipe, same	Dry	Daylight	Clear	Slowing or stopped in traffic / Travelling straight ahead Travelling straight ahead /	Collision with motor vehicle in traffic Collision with motor vehicle	Followed too closely
53	06/09/2017	Fri 3:49 PM	Peak	2	0 Property damage only	direction	Dry	Daylight	Clear	Changing lanes	in traffic	Unknown
					, ., .,	Sideswipe, same				Travelling straight ahead /	Collision with motor vehicle	Disregarded traffic signs, signals, road markings / Failure to keep in proper
54	06/23/2017	Fri 4:31 PM	Peak	2	0 Property damage only	direction	Dry	Daylight	Clear	Changing lanes	in traffic	lane or running off road
55	06/26/2017	Mon 3:38 PM	Peak	2	0 Property damage only	Sideswipe, same direction	Dry	Daylight	Clear	Travelling straight ahead / Turning left	Collision with motor vehicle in traffic	Unknown
- 55	00/20/2017	10011 3.30 F 101	ı Cak	-	o i Toperty damage only	3.1000011	Diy	Daylight	Olcai		Suno	Failure to keep in proper
						Sideswipe, same		B 1 1111				lane or running off road / No
56	07/10/2017	Mon 12:25 AM	Off-peak	2	0 Property damage only	direction	Dry	Dark - lighted roadway	Clear	Turning left	in traffic	improper driving

57	08/11/2017	Fri 1:06 PM	Off-peak	2	Property damage only	Sideswipe, same direction	Dry	Daylight	Clear	Travelling straight ahead / Unknown	Collision with motor vehicle in traffic	Unknown
31	00/11/2017	1 11 1.00 1 W	Оп-реак	2	o i roperty damage omy	u ooo	Біу	Daylight	Oleai	Travelling straight ahead / Turning		OTIKITOWIT
58	08/17/2017	Thu 8:46 PM	Off-peak	2	0 Property damage only	Angle	Dry	Daylight	Clear	left	in traffic	Unknown
59	08/20/2017	Sun 7:22 PM	Off-peak	1	1 Non-incapacitating	Single vehicle crash	Dry	Daylight	Clear	Travelling straight ahead	Collision with guardrail	Unknown
60	08/27/2017	Sun 12:36 AM	Off-peak	2	0 Property damage only	Rear-end	Dry	Dark - lighted roadway	Clear	Changing lanes	Collision with motor vehicle in traffic	Operating vehicle in erratic, reckless, careless, negligent or aggressive manner / Overcorrecting/over-steering
61	08/28/2017	Mon 5:34 PM	Peak	3	0 Property damage only	Rear-end	Dry	Daylight	Clear	Slowing or stopped in traffic / Travelling straight ahead	Collision with motor vehicle in traffic	No improper driving / Unknown
62	09/11/2017	Mon 3:55 PM	Peak	2	0 Property damage only	Rear-end	Dry	Daylight	Clear	Entering traffic lane	Collision with motor vehicle in traffic	No improper driving / Followed too closely
63	10/02/2017	Mon 8:24 AM	Peak	1	0 Property damage only	Single vehicle crash	Dry	Daylight	Clear	Turning right	Collision with motor vehicle in traffic	No improper driving
64	10/03/2017	Tue 12:59 PM	Off-peak	2	0 Property damage only	Angle	Dry	Daylight	Clear	Slowing or stopped in traffic / Travelling straight ahead	Collision with motor vehicle in traffic	Failed to yield right of way / Unknown
65	10/20/2017	Fri 10:59 PM	Off-peak	2	0 Property damage only	Angle	Dry	Dark - lighted roadway	Clear	Travelling straight ahead / Turning left	Collision with motor vehicle in traffic	No improper driving / Failed to yield right of way
						Sideswipe, same				Travelling straight ahead /	Collision with motor vehicle	
66	10/27/2017	Fri 2:32 PM	Off-peak	2	0 Property damage only	direction	Dry	Daylight	Clear	Changing lanes	in traffic Collision with motor vehicle	No improper driving
67	11/05/2017	Sun 1:44 PM	Off-peak	2	0 Property damage only	Angle	Dry	Daylight	Cloudy	Travelling straight ahead / Turning left	in traffic	No improper driving / Failed to yield right of way
68	12/08/2017	Fri 6:26 PM	Peak	2	0 Property damage only	Angle	Dry	Dark - lighted roadway	Clear / Cloudy	left	in traffic	No improper driving / Failed to yield right of way
69	01/10/2018	Wed 8:12 PM	Off-peak	2	0 Property damage only	Rear-end	Dry	Daylight	Clear	Slowing or stopped in traffic / Travelling straight ahead	Collision with motor vehicle in traffic	Inattention / No improper driving
03	01/10/2010	Wed 0.12 FW	OII-peak	2	o Froperty damage only	ixeai-ciiu	ыу	Daylight	Rain / Fog, smog,	Travelling Straight arread	in traine	diving
70	01/12/2018	Fri 6:01 PM	Peak	1	1 Incapacitating	Angle	Wet	Dark - lighted roadway	smoke	Travelling straight ahead	Collision with pedestrian	No improper driving
	04/40/0040	Th.: 0:00 DM	Deal		O December describe	Sideswipe, same direction	D	Declinic	Olasar	Travelling straight ahead /	Collision with motor vehicle in traffic	
71	01/18/2018	Thu 3:39 PM	Peak	2	0 Property damage only	Sideswipe, same	Dry	Daylight	Clear	Changing lanes	Collision with motor vehicle	to yield right of way Failure to keep in proper lane or running off road / No
72	01/20/2018	Sat 3:30 PM	Off-peak	2	0 Property damage only	direction	Dry	Daylight	Clear	Travelling straight ahead	in traffic	improper driving
73	02/08/2018	Thu 4:28 PM	Peak	3	0 Property damage only	Rear-end	Dry	Daylight	Clear	Slowing or stopped in traffic / Travelling straight ahead	Collision with motor vehicle in traffic	No improper driving / Followed too closely / Driving too fast for conditions
74	02/11/2018	Sun 4:05 PM	Off-peak	2	1 Non-incapacitating	Angle	Dry	Daylight	Clear	Travelling straight ahead / Turning left	Collision with motor vehicle in traffic	No improper driving / Failed to yield right of way
75	03/21/2018	Wed 8:51 PM	Off-peak	2	0 Property damage only	Angle	Dry	Dark - lighted roadway	Clear	Travelling straight ahead	Collision with motor vehicle in traffic	Unknown
76	03/23/2018	Fri 12:05 PM	Off-peak	2	0 Property damage only	Angle	Dry	Daylight	Cloudy	Travelling straight ahead / Entering traffic lane	Collision with motor vehicle in traffic	No improper driving
77	04/02/2018	Mon 4:25 PM	Peak	2	0 Property damage only	Sideswipe, same direction			Clear		Collision with motor vehicle in traffic	
	0-10212010	1VIOTI 4.23 FIVI	1 Can		o i Toperty damage only		Dry	Daylight	Olcai	Travelling straight ahead / Turning		
78	04/17/2018	Tue 12:44 PM	Off-peak	2	2 Non-incapacitating	Angle	Dry	Daylight	Cloudy	left	in traffic	Unknown
79	04/24/2018	Tue 10:34 PM	Off-peak	2	Property damage only	Sideswipe, same direction	Dry	Dark - lighted roadway	Clear	Travelling straight ahead / Unknown	Collision with motor vehicle in traffic / Unknown	No improper driving / Unknown
80	04/24/2018	Tue 3:13 PM	Off-peak	2	Property damage only	Sideswipe, same direction	Dry	Daylight	Clear	Travelling straight ahead	Collision with motor vehicle in traffic	Unknown
		3	p = w		z i z p z i j damago omy			.,,,,,,,,,,,,,,,,,,,,,,,,,,,,,,,,,,,,,,			Collision with motor vehicle	
81	05/04/2018	Fri 1:56 PM	Off-peak	2	0 Property damage only	Rear-end	Dry	Daylight	Clear	Travelling straight ahead	in traffic	No improper driving
82	05/07/2018	Mon 8:30 PM	Off-peak	2	0 Property damage only	Angle	Dry	Dark - lighted roadway	Clear	Travelling straight ahead / Turning left	Collision with motor vehicle in traffic	Unknown
83	05/21/2018	Mon 3:10 PM	Off-peak	2	0 Property damage only	Sideswipe, same direction	Dry	Daylight	Clear	Overtaking/passing / Slowing or stopped in traffic	Collision with motor vehicle in traffic	improper driving
84	05/23/2018	Wed 1:57 PM	Off-peak	2	1 Non-incapacitating	Sideswipe, same direction	Dry	Daylight	Clear	Slowing or stopped in traffic / Changing lanes	Collision with motor vehicle in traffic	No improper driving / Unknown
J4	03/23/2010	VVCu 1.37 FIVI	Эп-реак	2	1 Non-incapacitating	Sideswipe, same	J.y	Dayiigiit	Oledi	C. drightig tarioo	Collision with motor vehicle	No improper driving / Inattention / Failure to keep
85	05/27/2018	Sun 1:22 AM	Off-peak	2	0 Property damage only	direction	Wet	Dark - lighted roadway	Rain	Turning left	in traffic	road

86	06/01/2018	Fri	i 3:57 PM	Peak 2	2 0 Property damage only	Angle	Dry	Daylight	Clear	Travelling straight ahead / Turning left	Collision with motor vehicle in traffic	Unknown
87	06/11/2018	Mon	11:45 AM	Off-neak 2	2 0 Property damage only	Rear-end	Dry	Daylight	Clear	Slowing or stopped in traffic / Travelling straight ahead	Collision with parked motor vehicle / Collision with motor vehicle in traffic	No improper driving
88	06/19/2018		2 1:58 PM	Off-peak 2		Angle	Dry	Daylight	Clear	Travelling straight ahead	Collision with motor vehicle in traffic	Unknown
89										Travelling straight ahead / Turning left	Collision with motor vehicle in traffic	
	08/05/2018		11:31 AM		Tropon, samage on,	Angle	Dry	Daylight	Clear		Collision with motor vehicle	
90	08/28/2018		4:01 PM	Peak 2		Angle	Dry	Daylight	Clear	Travelling straight ahead	in traffic Collision with motor vehicle	Unknown
91	09/09/2018	Sun	6:19 AM	Off-peak 1	Property damage only	Single vehicle crash	Dry	Dawn	Clear	Leaving traffic lane	in traffic	Inattention Failure to keep in proper
92	09/14/2018	Fri	i 4:38 PM	Peak 2	2 0 Property damage only	Sideswipe, same direction	Dry	Daylight	Clear	Turning left	Collision with motor vehicle in traffic	lane or running off road / N improper driving
93	09/28/2018	Fri	i 1:14 PM	Off-peak 2	2 1 Non-incapacitating	Angle	Wet	Daylight	Cloudy / Rain	Travelling straight ahead / Turning left	Collision with motor vehicle in traffic	No improper driving / Faile to yield right of way
94	10/16/2018	Tue	8:50 AM	Peak	1 0 Property damage only	Rear-end	Dry	Daylight	Clear	Slowing or stopped in traffic / Travelling straight ahead	Collision with motor vehicle in traffic	Unknown
						Sideswipe, same					Collision with motor vehicle	
95	10/16/2018	Tue	1:41 PM	Off-peak 2	2 0 Property damage only	direction Sideswipe, same	Dry	Daylight	Clear	Turning left Slowing or stopped in traffic /	in traffic Collision with motor vehicle	Unknown
96	10/23/2018	Tue	10:57 AM	Off-peak 2	2 0 Property damage only	direction	Dry	Daylight	Cloudy	Turning right	in traffic	No improper driving
97	11/13/2018	Tue	8:56 AM	Peak 2	Non-incapacitating	Rear-end	Wet	Daylight	Rain	Slowing or stopped in traffic / Travelling straight ahead	Collision with motor vehicle in traffic	Followed too closely
98	11/27/2018	Tue	e 4:35 PM	Peak 2	2 0 Property damage only	Angle	Dry	Dusk	Clear	Turning right / Travelling straight ahead	Collision with motor vehicle in traffic	Disregarded traffic signs, signals, road markings / N improper driving
										Slowing or stopped in traffic /	Collision with motor vehicle	
99	12/05/2018	Wed	8:50 AM	Peak 2	2 0 Property damage only	Rear-end Sideswipe, same	Dry	Daylight	Clear	Travelling straight ahead Travelling straight ahead /	in traffic Collision with motor vehicle	No improper driving
100	12/11/2018	Tue	8:00 AM	Peak 2	2 0 Property damage only	direction	Dry	Dawn	Clear	Changing lanes	in traffic Collision with motor vehicle	No improper driving
101	01/01/2019	Tue	1:56 AM	Off-peak 2	2 0 Property damage only	Rear-end	Wet	Dark - lighted roadway	Rain	Slowing or stopped in traffic / Travelling straight ahead	in traffic	Followed too closely
102	01/03/2019	Thu	10:05 AM	Off-peak 2	2 0 Property damage only	Angle	Dry	Daylight	Clear	Travelling straight ahead	Collision with motor vehicle in traffic	Unknown
103	01/08/2019	Tue	7:31 AM	Peak 2	2 0 Property damage only	Angle	Wet	Daylight	Cloudy / Snow	Slowing or stopped in traffic / Turning left	Collision with parked motor vehicle / Collision with motor vehicle in traffic	Made an improper turn / N improper driving
104	02/11/2019	Mon	1 4:51 PM	Peak 2	2 0 Property damage only	Angle	Dry	Daylight	Clear	Travelling straight ahead / Turning left	Collision with motor vehicle in traffic	Unknown
105	04/05/2019	Fri	i 9:03 AM	Peak 2		Angle	Dry	Daylight	Clear	Travelling straight ahead / Turning left	Collision with motor vehicle in traffic	No improper driving
						Sideswipe, same					Collision with motor vehicle	
106	05/20/2019	Mon	7:21 AM	Peak 2	2 0 Property damage only	direction	Dry	Daylight	Cloudy / Clear	Turning left Travelling straight ahead / Turning	in traffic Collision with motor vehicle	Unknown
107	05/31/2019	Fri	i 6:24 PM	Peak 2	Non-incapacitating	Angle	Dry	Daylight	Clear	left	in traffic	Unknown
108	06/05/2019	Wed	1 11:35 AM	Off-peak 2	Non-incapacitating	Angle	Dry	Daylight	Clear	Travelling straight ahead / Turning left	in traffic	to yield right of way
109	06/19/2019	Wed	8:57 PM	Off-peak 2	2 0 Property damage only	Rear-end	Unknown	Dark - lighted roadway	Cloudy	Slowing or stopped in traffic / Unknown	Collision with motor vehicle in traffic	No improper driving
110	06/28/2019	Fri	i 2:58 PM	Off-peak 2	2 1 Non-incapacitating	Sideswipe, same direction	Unknown	Daylight	Clear	Travelling straight ahead	Collision with motor vehicle in traffic	Unknown
111	07/09/2019	Tue	11:24 AM		1 Non-incapacitating	Single vehicle crash	Unknown	Daylight	Clear	Turning left	Collision with pedestrian	Unknown
112	07/13/2019	Sat	t 2:13 AM	Off-peak 2	2 1 Possible	Rear-end	Unknown	Dark - lighted roadway	Clear	Travelling straight ahead	Collision with motor vehicle in traffic	No improper driving / Exceeded authorized spee limit
						Sideswipe, same	1			Travelling straight ahead /	Collision with motor vehicle	
113	07/16/2019		8:22 AM	Peak 2	the second comments and	direction	Unknown	Daylight	Clear		in traffic Collision with motor vehicle	
114	07/25/2019	Thu	9:41 AM	Peak 2	2 1 Incapacitating	Angle	Unknown	Daylight	Clear		in traffic Collision with motor vehicle	
115	07/28/2019	Sun	9:30 PM	Off-peak 2	2 0 Property damage only	Angle	Dry	Dark - unlit roadway	Clear	left	in traffic	to yield right of way

Table 5
Crash Lookup: Edgell Road/Main Street at Route 9
MassDOT Crash Data 2015-2019

								Massbot Clasi	1 Dala 2015-2019				
116	08/07/2019	Wed.	3:36 PM	Peak	2	3 Non-incapacitating	Angle	Dry	Daylight	Cloudy	Travelling straight ahead / Turning left	Collision with motor vehicle in traffic	Failed to yield right of way / Other improper action
110	00/01/2019	vveu	3.30 F W	reak	2	3 Non-incapacitating	Aligie	ыу	Daylight	Cloudy			
117	08/20/2019	Tue	5:38 PM	Peak	2	0 Property damage only	Rear-end	Dry	Daylight	Clear	Slowing or stopped in traffic / Travelling straight ahead	Collision with motor vehicle in traffic	Followed too closely
											Slowing or stopped in traffic /	Collision with motor vehicle	No improper driving /
118	08/26/2019	Mon	3:25 PM	Off-peak	4	1 Non-incapacitating	Rear-end	Dry	Daylight	Clear	Travelling straight ahead	in traffic	Followed too closely
119	08/29/2019	Thu	7:28 AM	Peak	2	0 Property damage only	Sideswipe, same direction	Dry	Daylight	Cloudy	Travelling straight ahead	Collision with motor vehicle in traffic	improper driving
											•	Collision with motor vehicle	
120	09/06/2019	Fri	8:02 AM	Peak	2	0 Property damage only	Angle	Dry	Daylight	Clear / Cloudy	Turning left	in traffic	Unknown
404	00/07/0040	0-4	40:00 414	055		0. Door out a door on a sub-	Decreed	D	Des district	01	Slowing or stopped in traffic /	Collision with motor vehicle in traffic	
121	09/07/2019	Sat	10:26 AM	Off-peak	3	0 Property damage only	Rear-end	Dry	Daylight	Clear	Travelling straight ahead		driving
122	09/09/2019	Mon	4:13 PM	Peak	2	O Dranarty damage only	Anglo	Dmr	Doulight	Clear	Travelling straight ahead / Turning left	Collision with motor vehicle in traffic	Unknown
122	09/09/2019	IVIOITI	4.13 PW	Peak	2	0 Property damage only	Angle	Dry	Daylight	Cleal	ieit	Collision with motor vehicle	Ulkilowii
123	09/10/2019	Tuo	8:01 AM	Peak	2	0 Property damage only	Angle	Dry	Daylight	Cloudy	Turning left	in traffic	Unknown
123	09/10/2019	Tue	O.U I AIVI	reak	2	o Property damage only	Aligic	Ыу	Daylight	Cloudy	Turning left	in taine	Disregarded traffic signs,
124	09/21/2019	Sat	6:31 PM	Off-peak	2	2 Non-incapacitating	Angle	Dry	Daylight	Clear	Travelling straight ahead	Collision with motor vehicle in traffic	
												Collision with motor vehicle	
125	10/01/2019	Tue	6:50 AM	Off-peak	2	0 Property damage only	Angle	Dry	Daylight	Clear	left	in traffic	Unknown
126	10/02/2019	Wed	8:03 PM	Off-peak	2	2 Possible	Rear-end	Wet	Dark - lighted roadway	Rain	Travelling straight ahead / Turning left	Collision with motor vehicle in traffic	No improper driving / Followed too closely
											Travelling straight ahead / Turning	Collision with motor vehicle	
127	10/03/2019	Thu	6:40 AM	Off-peak	2	2 Non-incapacitating	Angle	Dry	Daylight	Clear	left	in traffic	Unknown
							Sideswipe, same					Collision with motor vehicle	Inattention / No improper
128	10/04/2019	Fri	9:32 AM	Peak	2	0 Property damage only	direction	Dry	Daylight	Clear	Travelling straight ahead	in traffic	driving
													No improper driving / Failed
129	10/15/2019	Tue	1:33 PM	Off-peak	2	1 Possible	Angle	Dry	Daylight	Clear	left	in traffic	to yield right of way
											0 0	Collision with motor vehicle	
130	10/17/2019	Thu	1:05 PM	Off-peak	2	Property damage only	Angle	Wet	Daylight	Cloudy / Rain	left	in traffic	Unknown
							Sideswipe, same					Collision with motor vehicle	
131	11/06/2019	Wed	2:46 PM	Off-peak	2	0 Property damage only	direction	Dry	Daylight	Clear	Travelling straight ahead	in traffic	Unknown
400	4.4/00/0040	0.1	40.05.414	0" 1				_	B			Collision with motor vehicle	
132	11/23/2019	Sat	10:25 AM	Off-peak	2	0 Property damage only	Angle	Dry	Daylight	Clear	Turning left	in traffic	No improper driving
400	44/00/0040	Torr	C.00 DM	Deal		O Decreate description	Sideswipe, same	Des	Dark lighted readway	Class	Transis a vialet	Collision with motor vehicle in traffic	Eailed to yield right of year
133	11/26/2019	Tue	6:02 PM	Peak	2	0 Property damage only	direction	Dry	Dark - lighted roadway	Clear	Turning right		Failed to yield right of way
134	12/09/2019	Mon	8:54 PM	Off-peak	2	0 Property damage only	Anglo	Wet	Dark - unlit roadway	Rain	Travelling straight ahead / Turning left	Collision with motor vehicle in traffic	No improper driving / Failed to yield right of way
134	12/09/2019	IVION	0.34 PIVI	оп-реак		o Froperty damage only	Angle	VVEL	Dark - uriiit Toauway	Naill		Collision with motor vehicle	, , ,
135	12/18/2019	\Mod	4:00 PM	Peak	3	1 Non-incapacitating	Rear-end	Dny	Daylight	Clear	Slowing or stopped in traffic / Travelling straight ahead	in traffic	driving
133	12/10/2019	vveu	4.00 FW	reak	3	i Non-incapacitating	ixeai-eiiu	Dry	Daylight	Cleal	Travolling Straight anoda	iii danio	diving



BOSTON REGION MPO



Figure 6
Collision Diagram 2015–19
Route 9 and Prospect Street

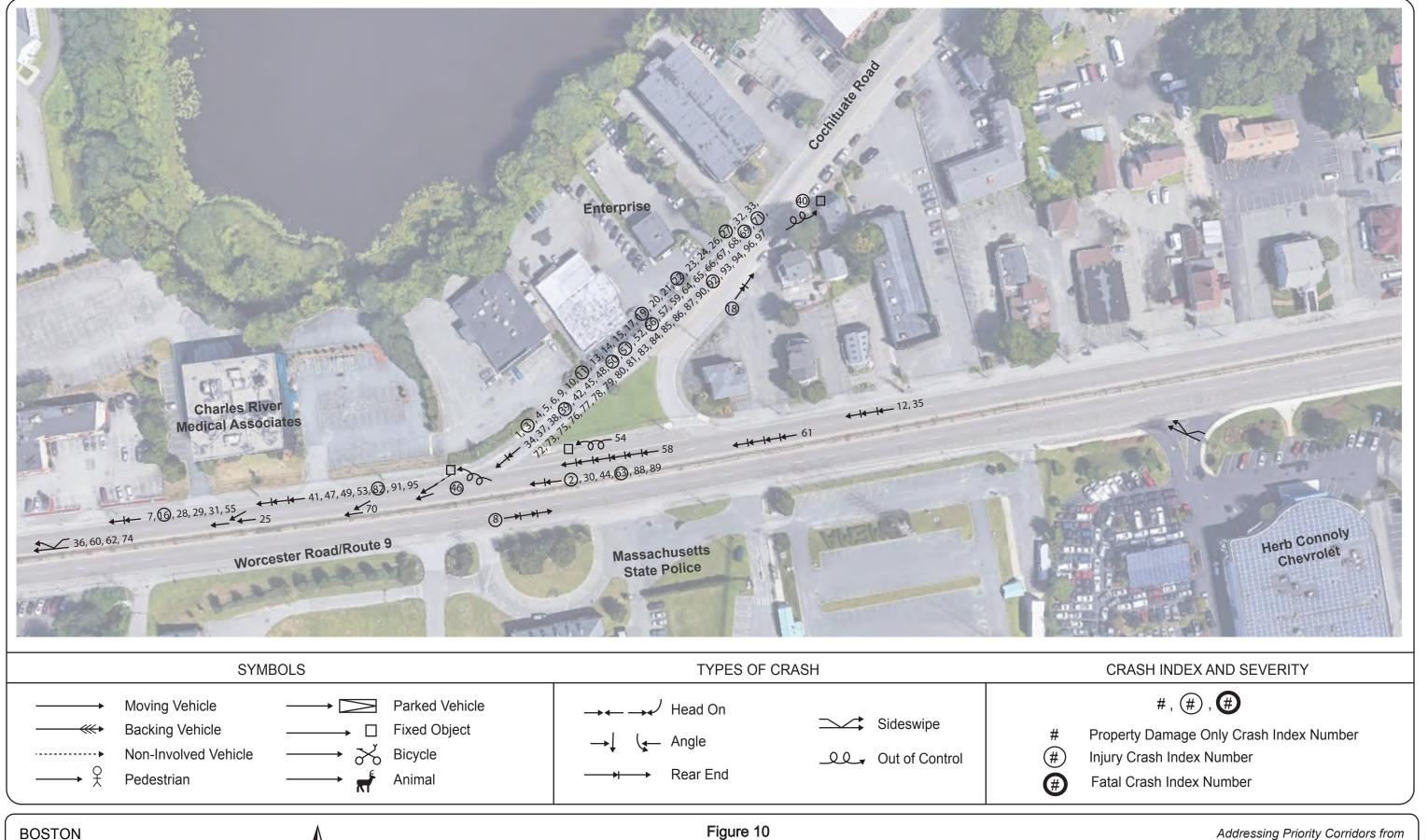
Addressing Priority Corridors from the LRTP Needs Assessment: Route 9 in Framingham and Natick

Index	Crash Date	Day	Time	Peak Hour	# Veh	# Injured	Crash Severity	Manner of Collision	Road Surface Conditions	Ambient Light Conditions	Weather Conditions	,	Most Harmful Event	Driver Contributing Code
1	01/10/2015	Sa	t 2:05 PM	Off-neak	2		3 Possible	Sideswipe, same direction	Dry	Daylight	Clear	Travelling straight ahead / Making U-turn	Collision with motor vehicle in traffic	No improper driving / Made an improper turn
2	02/14/2015		t 10:00 PM		2) Property damage only	Rear-end	Snow	Dark - unknown	Snow	Travelling straight ahead		No improper driving / Operating vehicle in erratic, reckless, careless, negligent or aggressive manner
_	02/14/2013	Oa	10.0011	Оп-реак		,	Troperty damage only	rcar-cria	Onow	Bank anknown	Onow	Travelling straight aneau	Collision with motor vehicle	
3	02/22/2015	Sur	3:50 PM	Off-peak	3	(Property damage only	Rear-end	Dry	Daylight	Cloudy	Travelling straight ahead	in traffic	Followed too closely
4	02/25/2015	Wed	i 2:48 PM	Off-peak	4		1 Unknown	Angle	Wet	Daylight	Clear	Entering traffic lane / Travelling straight ahead / Slowing or stopped in traffic	Collision with motor vehicle in traffic	Failed to yield right of way / Made an improper turn / No improper driving
5	04/27/2015	Mor	3:23 PM	Off-peak	2	2	2 Possible	Angle	Dry	Daylight	Clear	Slowing or stopped in traffic / Turning left	Collision with motor vehicle in traffic	No improper driving / Disregarded traffic signs, signals, road markings
6	05/31/2015	Sur	8:00 AM	Off-peak	3	(Property damage only	Rear-end	Dry	Daylight	Cloudy	Travelling straight ahead / Slowing or stopped in traffic	in traffic	driving
7	07/28/2015	Tuz	9:12 PM	Off poak	9		Proporty damage only	Rear-end	Dry	Dark - lighted roadway	Clear	Slowing or stopped in traffic	Collision with motor vehicle in traffic	No improper driving
,	0772872013	Tue	9.12 F IVI	OII-peak	2		Property damage only	Near-enu	Diy	Dark lighted roddway	Cicai	Turning left / Travelling straight	Collision with motor vehicle	No improper driving
8	09/01/2015	Tue	12:00 AM	Off-peak	2		1 Non-incapacitating	Angle	Dry	Daylight	Clear	ahead	in traffic	Unknown
	00/47/0045		40.00 DN4	0"						5 " 11		Travelling straight ahead /	Collision with motor vehicle	
9	09/17/2015	Int	12:33 PM	Оп-реак	2		Property damage only	Angle	Dry	Daylight	Clear	Unknown	in traffic	No improper driving
												Entering traffic lane / Travelling	Collision with motor vehicle	Failed to yield right of way /
10	09/22/2015	Tue	8:55 AM	Peak	2		1 Non-incapacitating	Angle	Dry	Daylight	Clear	straight ahead	in traffic	No improper driving
11	10/05/2015	Mor	9:30 PM	Off-peak	1	(Property damage only	Single vehicle crash	Wet	Dark - lighted roadway	Rain	Travelling straight ahead	Collision with other fixed object (wall, building, tunnel etc.)	, Failure to keep in proper lane or running off road
12	11/06/2015	Fr	i 1:14 AM	Off-peak	1		1 Possible	Single vehicle crash	Dry	Dark - lighted roadway	Clear	Travelling straight ahead	Collision with tree	Disregarded traffic signs, signals, road markings
13	11/16/2015	Mor	10:49 AM	Off-peak	2	. (Property damage only	Rear-end	Dry	Daylight	Clear	Travelling straight ahead / Slowing or stopped in traffic	in traffic	No improper driving / Followed too closely / Distracted
14	01/10/2016	Sur	11:13 PM	Off-neak	6		Property damage only	Rear-end	Wet	Dark - lighted roadway	Rain	Travelling straight ahead	Collision with motor vehicle in traffic	Unknown
14	0 17 10/20 10	Oui	111.1011	оп решк			1 Toperty damage only	real cha	Wet and a second		T Call	Traveling straight ahead		Chichewit
15	01/15/2016	Fr	i 5:50 PM	Peak	2	(Property damage only	Rear-end	Dry	Dark - lighted roadway	Clear	Travelling straight ahead / Slowing or stopped in traffic	Collision with motor vehicle in traffic	Inattention / No improper driving
16	01/20/2016	Wed	i 7:48 PM	Off-neak	1		1 Fatal injury	Single vehicle crash	Sand, mud, dirt, oil, gravel	Dark - lighted roadway	Clear	Travelling straight ahead	Collision with nedestrian	Operating vehicle in erratic, reckless, careless, negligent or aggressive manner
16	01/20/2016	vvec	7.40 FIVI	Oii-peak			i i atai iiijui y	onigle venicle crash	Carla, maa, ant, on, graver	Dank lighted foddway	Oleai	Travelling straight aneau	Collision with pedestrian	or aggressive mainer
17	04/13/2016	Wed	1 10:10 PM	Off-peak	2	. (Property damage only	Rear-end	Dry	Dark - lighted roadway	Clear	Travelling straight ahead / Slowing or stopped in traffic	Collision with motor vehicle in traffic	Unknown
18	05/06/2016	Fr	i 7:03 AM	Peak	2	. (Property damage only	Rear-end	Dry	Daylight	Clear	Travelling straight ahead / Slowing or stopped in traffic	Collision with motor vehicle in traffic	Unknown
19	06/08/2016	Wed	5:29 PM	Peak	2	(Property damage only	Sideswipe, same direction	Wet	Daylight	Cloudy	Changing lanes / Travelling straight ahead	Collision with motor vehicle in traffic	Unknown
20	08/23/2016	Tue	e 2:03 PM	Off-peak	2		Non-incapacitating	Rear-end	Dry	Daylight	Clear	Travelling straight ahead / Slowing or stopped in traffic	Collision with motor vehicle in traffic	Followed too closely / Other improper action / No improper driving
												- " , , , , , , , , , , , , , , , , , ,		
21	08/29/2016	Mor	1 4:29 PM	Peak	2	! (Property damage only	Sideswipe, same direction	Dry	Daylight	Clear	Travelling straight ahead / Slowing or stopped in traffic	in traffic	No improper driving / Followed too closely

22	08/30/2016	Tue 2	:20 PM	Off-peak	2	0 Property damage only	Rear-end	Dry	Daylight		Travelling straight ahead / Slowing or stopped in traffic	Collision with motor vehicle in traffic	No improper driving / Followed too closely / Distracted
23	11/03/2016	Thu 5	:42 PM	Peak	2	Property damage only	Angle	Wet	Dusk	Rain / Cloudy	Changing lanes / Slowing or stopped in traffic	Collision with motor vehicle in traffic	Failed to yield right of way / No improper driving
24	11/06/2016	Sun 7	:25 PM	Off-peak	2	0 Property damage only	Rear-end	Dry	Dark - lighted roadway	Clear	Travelling straight ahead / Slowing or stopped in traffic	Collision with motor vehicle in traffic / Collision with parked motor vehicle	Other improper action / No improper driving
25	11/26/2016	Sat 1	0:08 PM	Off-peak	2	0 Property damage only	Rear-end	Dry	Dark - lighted roadway	Clear	Travelling straight ahead / Slowing or stopped in traffic	Collision with motor vehicle in traffic	No improper driving / Followed too closely
26	12/02/2016	Fri 6	:28 PM	Peak	2	Property damage only	Rear-end	Dry	Dark - lighted roadway		Travelling straight ahead / Slowing or stopped in traffic	Collision with motor vehicle in traffic	Inattention / No improper driving
27	12/10/2016	Sat 2	:03 PM	Off-peak	2	Property damage only	Angle	Dry	Daylight	Clear	Entering traffic lane / Travelling straight ahead	Collision with motor vehicle in traffic	Failed to yield right of way / No improper driving
28	12/14/2016	Wed 9	:26 PM	Off-peak	2	Property damage only	Rear-end	Dry	Dark - lighted roadway	Clear	Travelling straight ahead / Slowing or stopped in traffic	Collision with motor vehicle in traffic	No improper driving / Followed too closely
20	40/45/0040	Thu O	:41 PM	O# ===!	2	0. December de marco a colo	Amala	D	Davillaht	Class	Turning left / Travelling straight ahead	Collision with motor vehicle in traffic	Unknown
29	12/15/2016	Tilu 2	.4 I PIVI	Оп-реак	3	Property damage only	Arigie	Dry	Daylight	Clear	alicau	Collision with other fixed object (wall, building, tunnel,	
30	01/05/2017	Thu 7	:16 AM	Peak	1	1 Non-incapacitating	Single vehicle crash	Dry	Daylight	Clear	Travelling straight ahead	etc.)	Unknown
											Turning left / Travelling straight ahead / Slowing or stopped in	Collision with motor vehicle	
31	01/07/2017	Sat 1	2:41 PM	Off-peak	3	Property damage only	Angle	Snow	Daylight	Snow	traffic Turning right / Slowing or stopped	in traffic Collision with motor vehicle	Unknown
32	01/10/2017	Tue 9	:27 AM	Peak	2	0 Property damage only	Head-on	Wet	Daylight	Cloudy	in traffic	in traffic	Unknown
33	03/25/2017	Sat 9	:03 AM	Off-peak	2	0 Property damage only	Sideswipe, same direction	Wet	Daylight	Cloudy/Rain	Changing lanes	Collision with motor vehicle in traffic	Unknown
34	04/26/2017	Wed 1	0:13 AM	Off-neak	3	1 Non-incapacitating	Angle	Wet	Daylight	Rain	Turning right / Travelling straight ahead / Slowing or stopped in traffic	Collision with motor vehicle in traffic / Collision with ditch	l Linknown
35	06/05/2017		:49 PM			2 Incapacitating	Single vehicle crash	Wet	Daylight	Rain / Cloudy		Collision with pedestrian	Unknown
											Travelling straight ahead / Slowing	Collision with motor vehicle	
36	06/09/2017	Fri 1	1:32 AM	Off-peak	2	1 Non-incapacitating	Rear-end	Dry	Daylight	Clear	or stopped in traffic	in traffic	Unknown
37	06/17/2017	Sat 1	0:46 AM	Off-peak	2	1 Non-incapacitating	Rear-end	Dry	Daylight		Travelling straight ahead / Slowing or stopped in traffic	Collision with motor vehicle in traffic	Unknown
38	08/05/2017	Sat 1	1:22 PM	Off-peak	2	1 Non-incapacitating	Rear-end	Wet	Dark - lighted roadway		Travelling straight ahead / Slowing or stopped in traffic	Collision with motor vehicle in traffic	No improper driving / Followed too closely / Distracted
39	10/03/2017		:38 AM			Property damage only		Dry	Daylight			Collision with motor vehicle in traffic	Failed to yield right of way / No improper driving
											<u> </u>	Collision with motor vehicle	No improper driving /
40	10/10/2017	Tue 4	:01 PM	Peak	3	0 Non-incapacitating	Rear-end	Dry	Daylight	Clear	Slowing or stopped in traffic	in traffic	Followed too closely
41	10/17/2017	Tue 1	1:38 AM	Off-peak	2	0 Property damage only	Angle	Dry	Daylight	Clear		in traffic	Failed to yield right of way / No improper driving
42	10/20/2017	Fri 3	:50 PM	Peak	1	0 Property damage only	Single vehicle crash	Dry	Daylight	Clear	Turning right	Collision with motor vehicle in traffic	No improper driving
43	10/23/2017	Mon 4	:09 PM	Peak	2	0 Property damage only	Rear-end	Dry	Daylight		Travelling straight ahead / Slowing or stopped in traffic	Collision with motor vehicle in traffic	No improper driving / Followed too closely
44	10/29/2017	Sun 3	:15 PM	Off-peak	2	Property damage only	Rear-end	Wet	Daylight		Travelling straight ahead / Slowing or stopped in traffic	Collision with motor vehicle in traffic	No improper driving / Followed too closely

										Travelling straight ahead / Slowing	Collision with mater vehicle	No improper driving / Operating vehicle in erratic,
45	12/02/2017	Sat	2:03 AM	Off-peak 2	0 Property damage onl	y Rear-end	Dry	Dark - lighted roadway	Clear	or stopped in traffic	in traffic	or aggressive manner
46	01/03/2018	Wed	10:35 AM	Off-peak 2	0 Property damage onl	y Rear-end	Ice	Daylight	Clear	Travelling straight ahead / Slowing or stopped in traffic	Collision with motor vehicle in traffic	Unknown
47	02/15/2018	Thu	7:18 PM	Off-peak 1	0 Fatal injury	Single vehicle crash	Wet	Dark - lighted roadway	Fog, smog, smoke	Changing lanes	Collision with pedestrian	Unknown
48	03/06/2018		4:19 PM		0 Property damage onl		Dry	Daylight	Clear	Travelling straight ahead / Slowing or stopped in traffic		No improper driving /
49	03/11/2018	Sun	7:45 PM	Off-peak 2	0 Property damage onl	y Sideswipe, same direction	Dry	Dark - lighted roadway	Clear	Entering traffic lane / Travelling straight ahead	Collision with motor vehicle in traffic	No improper driving / Disregarded traffic signs, signals, road markings
50	05/04/2018	Fri	8:46 PM	Off-peak 3	2 Non-incapacitating	Rear-end	Dry	Dark - unlit roadway	Clear	Travelling straight ahead / Slowing or stopped in traffic	Collision with motor vehicle in traffic	No improper driving / Followed too closely
51	06/03/2018	Sun	3:15 PM	Off-peak 2	0 Property damage onl	y Angle	Dry	Daylight	Clear	Entering traffic lane / Travelling straight ahead	Collision with motor vehicle in traffic Collision with motor vehicle	Failed to yield right of way / No improper driving
52	08/09/2018	Thu	1:31 PM	Off-peak 2	0 Property damage onl	y Angle	Dry	Daylight	Clear	Travelling straight ahead	in traffic	Unknown
53	09/23/2018	Sun	6:00 AM	Off-peak 1	0 Property damage onl	y Single vehicle crash	Dry	Dawn	Clear	Travelling straight ahead	Collision with utility pole	Visibility obstructed
54	09/27/2018	Thu	8:34 AM	Peak 3	0 Property damage onl		Dry	Daylight	Clear	Travelling straight ahead / Slowing or stopped in traffic	in traffic	No improper driving / Followed too closely
55	09/27/2018	Thu	9:00 AM	Peak 2	0 Property damage onl	Sideswipe, opposite direction	Dry	Daylight	Clear	Travelling straight ahead	Collision with motor vehicle in traffic	Unknown
56	10/15/2018		3:42 PM	Peak 3	3 Possible	Rear-end	Dry	Daylight	Clear / Cloudy	Making U-turn / Slowing or stopped in traffic / Travelling straight ahead	Collision with motor vehicle in traffic	Made an improper turn / No improper driving / Followed too closely
57	10/24/2018	Wed	4:52 PM	Peak 2	0 Property damage onl	y Sideswipe, same direction	Dry	Daylight	Clear	Turning left / Making U-turn	Collision with motor vehicle in traffic	No improper driving / Unknown
F 0	11/02/2018		9:48 AM							Slowing or stopped in traffic	Collision with motor vehicle in traffic	No improper driving
58 59	11/02/2018		9.46 AM	Peak 2 Off-peak 2	Property damage onl Property damage onl	y Rear-end y Sideswipe, same direction	Wet	Daylight Daylight	Cloudy	Changing lanes / Travelling straight ahead	Collision with motor vehicle in traffic / Collision with light pole or other post/support	No improper driving Inattention / No improper driving
60	11/28/2018	Wed	1:21 AM	Off-peak 2	0 Property damage onl	y Rear-end	Dry	Dark - lighted roadway	Clear	Travelling straight ahead / Slowing or stopped in traffic	Collision with motor vehicle in traffic	Inattention / Distracted / No improper driving
61	12/30/2018	Sun	10:30 PM	Off-peak 3	2 Incapacitating	Sideswipe, same direction	Dry	Dark - lighted roadway	Clear	Changing lanes / Travelling straight ahead / Slowing or stopped in traffic	Collision with motor vehicle in traffic	Inattention / Failure to keep in proper lane or running off road / No improper driving
62	02/19/2019	Tue	7:55 AM	Peak 2	1 Non-incapacitating	Rear-end	Dry	Daylight	Clear	Travelling straight ahead / Slowing or stopped in traffic	Collision with motor vehicle in traffic	Unknown
63	04/08/2019	Mon	9:07 AM	Peak 2	0 Property damage onl	y Sideswipe, same direction	Wet	Daylight	Rain	Turning right / Travelling straight ahead	Collision with motor vehicle in traffic	No improper driving / Disregarded traffic signs, signals, road markings
64	05/21/2019	Tue	8:28 AM	Peak 2	0 Property damage onl	y Head-on	Dry	Daylight	Clear	Turning left / Travelling straight ahead	Collision with motor vehicle in traffic	No improper driving / Disregarded traffic signs, signals, road markings
65	06/13/2019	Thu	11:29 AM	Off-peak 3	0 Property damage onl	y Rear-end	Unknown	Daylight	Rain	Travelling straight ahead / Slowing or stopped in traffic	Collision with motor vehicle in traffic	No improper driving

66	09/06/2019	Fri	9:06 AM	Peak	2	0	Property damage only	Rear-end	Dry	Daylight	Clear / Cloudy	Slowing or stopped in traffic		Unknown
67	09/18/2019	Wed	6:15 PM	Peak	2	0	Property damage only	Sideswipe, same direction	Dry	Daylight	Clear	Turning right		No improper driving / Made an improper turn
68	11/20/2019	Wed	9:56 AM	Peak	2	O	Property damage only	Sideswipe, same direction	Wet	Daylight	Clear	Changing lanes / Travelling straight ahead	Collision with motor vehicle in traffic	No improper driving
69	11/28/2019	Thu	1:49 AM	Off-peak	1	1	Possible	Single vehicle crash	Dry	Dark - lighted roadway	Clear	Travelling straight ahead	Collision with guardrail	Unknown
70	12/30/2019	Mon	12:58 PM	Off-peak	1	0	Property damage only	Single vehicle crash	Slush	Daylight	Snow / Sleet, hail	Slowing or stopped in traffic	Collision with median barrier	Driving too fast for conditions



BOSTON REGION MPO



Figure 10
Collision Diagram 2015–19
Route 9 and Cochituate Road

Addressing Priority Corridors from the LRTP Needs Assessment: Route 9 in Framingham and Natick

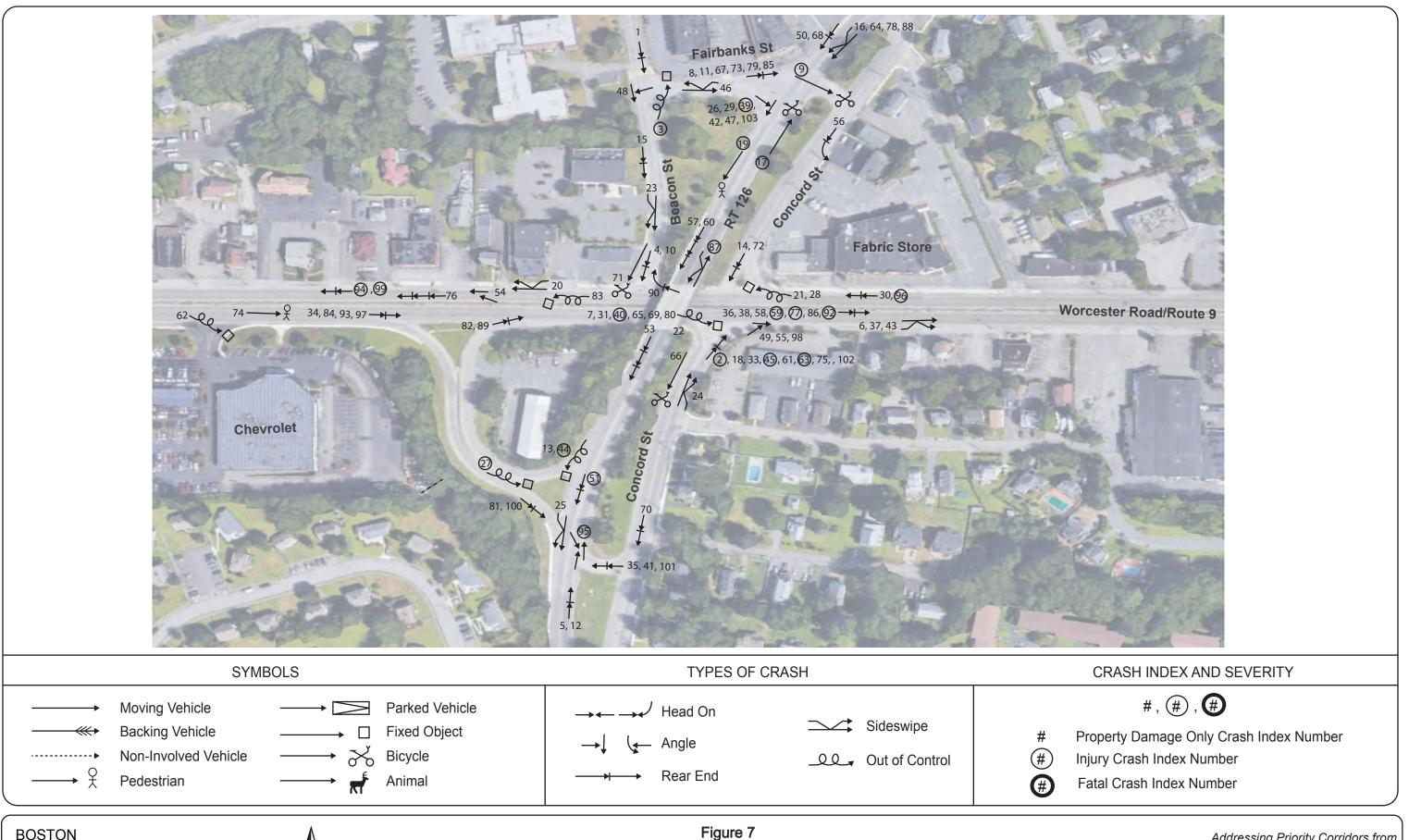
Index	Crash Date	Day	Time	Peak Hour	# Veh	# Injured	Crash Severity	Manner of Collision	Road Surface Conditions	Ambient Light Conditions	Weather Conditions	Vehicle Actions Prior to Crash	Most Harmful Event	Driver Contributing Code
												Travelling straight ahead / Slowing	Collision with motor vehicle	Followed too closely / No
1	01/20/2015	Tue	10:30 AM	Off-peak	2	2	0 Property damage only	Rear-end	Dry	Daylight	Clear	or stopped in traffic	in traffic	improper driving
2	01/26/2015	Mon	1:08 PM	Off-peak	2	2	1 Incapacitating	Rear-end	Dry	Daylight	Clear	Travelling straight ahead	in traffic	improper driving
3	03/03/2015	Tue	8:34 AM	Peak	2	2	1 Non-incapacitating	Rear-end	Dry	Daylight	Clear	Travelling straight ahead	Collision with motor vehicle in traffic	improper driving
4	03/14/2015	Sat	12:24 PM	Off-peak	2	2	0 Property damage only	Rear-end	Wet	Daylight	Rain	Slowing or stopped in traffic	Collision with motor vehicle in traffic	Unknown
5	03/23/2015	Mon	7:42 PM	Off-peak	2	2	1 Possible	Rear-end	Dry	Dark - lighted roadway	Clear	Slowing or stopped in traffic	Collision with motor vehicle in traffic	Followed too closely / No improper driving
6	03/24/2015	Tue	2:07 PM	Off-peak	2	,	1 Possible	Rear-end	Dry	Daylight	Clear	Slowing or stopped in traffic	Collision with motor vehicle in traffic	No improper driving / Inattention
	06/2 11/20 10	140		On poun				Trour one	2.9	July 11 g. 11	0.00.	Travelling straight ahead / Slowing		No improper driving /
7	03/30/2015	Mon	1:31 AM	Off-peak	2	2	2 Possible	Rear-end	Dry	Daylight	Cloudy	or stopped in traffic	in traffic	Inattention
	0.1/0=/00.1=	_										Travelling straight ahead / Slowing		
8	04/07/2015	Tue	5:25 PM	Peak	3	3	1 Non-incapacitating	Rear-end	Wet	Daylight	Rain	or stopped in traffic	in traffic	improper driving
9	04/20/2015	Mon	12:58 PM	Off-peak	2	2	0 Property damage only	Rear-end	Wet	Daylight	Rain / Cloudy	Travelling straight ahead / Slowing or stopped in traffic	Collision with motor vehicle in traffic	Followed too closely / No improper driving
10	04/24/2015	Fri	9:53 AM	Peak	2	2	1 Possible	Rear-end	Dry	Daylight	Clear	Slowing or stopped in traffic	Collision with motor vehicle in traffic	No improper driving / Inattention
11	05/07/2015	Thu	8:28 PM	Off-peak	2	2	1 Incapacitating	Rear-end	Dry	Dark - lighted roadway	Clear	Slowing or stopped in traffic	Collision with motor vehicle in traffic	Followed too closely / No improper driving
												Travelling straight ahead / Slowing	Collision with motor vehicle	No improper driving /
12	05/09/2015	Sat	3:30 PM	Off-peak	3	3	O Property damage only	Rear-end	Dry	Daylight	Clear	or stopped in traffic	in traffic	Inattention
42	05/05/0045	Man	2.24 DM	Off month			4 Descible	Deer and	D.,	Doublish	Class	Travelling straight ahead / Slowing or stopped in traffic	Collision with motor vehicle in traffic	No improper driving / Inattention
13	05/25/2015	INON	3:21 PM	Off-peak		4	4 Possible	Rear-end	Dry	Daylight	Clear			
14	06/16/2015	Tue	7:26 AM	Peak	2	2	0 Property damage only	Rear-end	Dry	Daylight	Cloudy	Travelling straight ahead / Slowing or stopped in traffic	in traffic	Followed too closely / No improper driving
												Travelling straight ahead / Slowing	Collision with motor vehicle	
15	07/09/2015	Thu	11:30 AM	Off-peak	2	2	Property damage only	Rear-end	Dry	Daylight	Cloudy / Clear	or stopped in traffic	in traffic Collision with motor vehicle	No improper driving
16	07/24/2015	Fri	4:30 PM	Peak	2	2	1 Non-incapacitating	Rear-end	Dry	Daylight	Cloudy / Rain	Slowing or stopped in traffic	in traffic Collision with motor vehicle	No improper driving Followed too closely / No
17	08/08/2015	Sat	11:04 AM	Off-peak	2	2	1 Possible	Rear-end	Dry	Daylight	Clear	Slowing or stopped in traffic	in traffic	improper driving
40	00/17/2015	Mon	10·50 AM	Off pook	2	,	4 Non inconscitating	Poor and	Dny	Daylight	Clear	Travelling straight ahead / Slowing or stopped in traffic	Collision with motor vehicle in traffic	Followed too closely / No improper driving
18	08/17/2015		10:59 AM	Off-peak			4 Non-incapacitating	Rear-end	Dry	Daylight		• •	Collision with motor vehicle in traffic	
19	08/29/2015		2:00 AM	Off-peak	2	2	1 Non-incapacitating	Rear-end	Dry	Daylight	Clear	<u> </u>	Collision with motor vehicle	No improper driving /
20	09/05/2015		4:06 PM	Off-peak	2	2	0 Property damage only		Dry	Daylight	Clear		in traffic Collision with motor vehicle	
21	09/06/2015	Sun	1:08 PM	Off-peak	2	2	Property damage only	Rear-end	Dry	Daylight	Clear	Travelling straight ahead	in traffic Collision with motor vehicle	driving Followed too closely / No
22	09/21/2015	Mon	2:47 PM	Off-peak	2	2	1 Non-incapacitating	Rear-end	Dry	Daylight	Clear	Entering traffic lane	in traffic	improper driving
23	11/17/2015	Tue	8:54 AM	Peak	2		0 Property damage only	Rear-end	Dry	Daylight	Clear	Travelling straight ahead / Slowing or stopped in traffic	Collision with motor vehicle in traffic	No improper driving / Inattention
24	01/15/2016		9:22 AM	Peak	2		1 Possible		Dry	Daylight	Cloudy	Slowing or stopped in traffic	Collision with motor vehicle in traffic	Unknown
24	01/15/2010	FII	J.ZZ MIVI	rcan			I I USSIDIC	real-cilu	Diy	Daylight	Cloudy	or stopped in traine	duno	
			0.46 = 1							Doub Bakt				Failure to keep in proper lane or running off road / No
25	02/02/2016	Tue	6:16 PM	Peak	3	3	O Property damage only	Angle	Dry	Dark - lighted roadway	Clear	Travelling straight ahead	in traffic	improper driving

						•	massbor orasir bar	.u 2010 2010				
26	04/20/2016	Wed 9:20 AM	Peak	2	0 Property damage only	Rear-end	Dry	Daylight	Clear	Travelling straight ahead / Slowing or stopped in traffic	Collision with motor vehicle in traffic	No improper driving / Followed too closely / Other improper action
27	05/13/2016	Fri 12:10 PM	Off-peak	2	1 Non-incapacitating	Rear-end	Dry	Daylight	Clear	Slowing or stopped in traffic / Entering traffic lane	Collision with motor vehicle in traffic	Unknown
28	05/22/2016	Sun 9:15 AM	Off-peak	2	Property damage only	Rear-end	Dry	Daylight	Cloudy	Travelling straight ahead / Slowing or stopped in traffic	Collision with motor vehicle in traffic	Unknown
29	06/03/2016	Fri 6:04 PM	Peak	2	2 Unknown	Rear-end	Dry	Daylight	Clear	Travelling straight ahead / Slowing or stopped in traffic	Collision with motor vehicle in traffic	Followed too closely / No improper driving
30	06/15/2016	Wed 2:07 PM	Off-peak	2	Property damage only	Rear-end	Dry	Daylight	Clear	Travelling straight ahead / Slowing or stopped in traffic	Collision with motor vehicle in traffic	Unknown
31	06/20/2016	Mon 5:21 PM	Peak	2	1 Possible	Rear-end	Dry	Daylight	Clear	Travelling straight ahead / Slowing or stopped in traffic	Collision with motor vehicle in traffic	Unknown
32	08/13/2016	Sat 1:10 PM	Off-peak	2	0 Property damage only	Rear-end	Dry	Daylight	Clear	Turning right / Slowing or stopped in traffic	Collision with motor vehicle in traffic Collision with motor vehicle	Unknown
33	11/03/2016	Thu 10:41 AM	Off-peak	2	0 Property damage only	Rear-end	Dry	Daylight	Clear	Slowing or stopped in traffic	in traffic	Distracted
34	11/08/2016	Tue 9:00 AM	Peak	2	0 Property damage only	Rear-end	Dry	Daylight	Clear	Travelling straight ahead / Slowing or stopped in traffic	Collision with motor vehicle in traffic	Followed too closely / No improper driving
35	11/08/2016	Tue 12:48 PM	Off-peak	3	0 Property damage only	Rear-end Sideswipe, same	Dry	Daylight	Clear	Travelling straight ahead / Slowing or stopped in traffic	Collision with motor vehicle in traffic Collision with motor vehicle	No improper driving
36	11/20/2016	Sun 12:00 AM	Off-peak	2	0 Property damage only	direction	Dry	Daylight	Clear	Travelling straight ahead	in traffic	No improper driving
37	12/06/2016	Tue 11:04 AM	Off-peak	2	0 Property damage only	Rear-end	Slush	Daylight	Clear	Travelling straight ahead / Slowing or stopped in traffic	Collision with motor vehicle in traffic	No improper driving
38	12/09/2016	Fri 12:40 PM	Off-peak	2	0 Property damage only	Rear-end	Dry	Daylight	Clear	Travelling straight ahead / Slowing or stopped in traffic	Collision with motor vehicle in traffic	No improper driving / Inattention
39	12/23/2016	Fri 9:55 AM	Peak	2	1 Non-incapacitating	Rear-end	Dry	Daylight	Clear	Travelling straight ahead / Slowing or stopped in traffic	Collision with motor vehicle in traffic	Unknown
40	02/12/2017	Sun 4:44 PM	Off-peak	1	1 Non-incapacitating	Single vehicle crash	Snow	Dark - lighted roadway	Snow	Turning left	Collision with curb	No improper driving
41	02/20/2017	Mon 3:35 PM	Peak	3	0 Property damage only	Rear-end	Dry	Daylight	Clear	Travelling straight ahead / Slowing or stopped in traffic	Collision with motor vehicle in traffic	Unknown
42	02/27/2017	Mon 3:00 PM	Off-peak	2	1 Possible	Rear-end	Dry	Daylight	Clear	Travelling straight ahead / Slowing or stopped in traffic	in traffic	Unknown
43	04/17/2017	Mon 4:32 PM	Peak	2	0 Property damage only	Rear-end	Dry	Daylight	Clear	Slowing or stopped in traffic	Collision with motor vehicle in traffic Collision with motor vehicle	Unknown
44	06/20/2017	Tue 3:24 PM	Off-peak	2	0 Property damage only	Rear-end	Dry	Daylight	Clear	Travelling straight ahead	in traffic	Unknown
45	08/03/2017	Thu 8:20 PM	Off-peak	2	0 Property damage only	Rear-end	Dry	Dark - lighted roadway	Clear	Slowing or stopped in traffic	Collision with motor vehicle in traffic	No improper driving / Inattention
46	08/07/2017	Mon 3:10 PM	Off-peak	2	1 Non-incapacitating	Angle	Dry	Daylight	Cloudy	Entering traffic lane / Travelling straight ahead	Collision with utility pole / Collision with motor vehicle in traffic	Failure to keep in proper lane or running off road / No improper driving
47	08/12/2017	Sat 5:13 PM	Off-peak	3	Property damage only	Rear-end	Dry	Daylight	Clear	Travelling straight ahead / Slowing or stopped in traffic	Collision with motor vehicle in traffic	Followed too closely / No improper driving
48	09/21/2017	Thu 2:21 PM	Off-peak	2	0 Property damage only	Rear-end	Dry	Daylight	Clear	Slowing or stopped in traffic / Entering traffic lane	Collision with motor vehicle in traffic	Followed too closely / No improper driving
49	11/22/2017	Wed 2:00 PM	Off-peak	3	3 Possible	Rear-end	Dry	Daylight	Clear	Travelling straight ahead / Slowing or stopped in traffic	Collision with motor vehicle in traffic	No improper driving / Inattention

										Travelling straight ahead / Slowing	Collision with motor vehicle	Followed too closely / No
50	01/12/2018	Fri 12:07 AM	Off-peak	2	1 Non-incapacitating	Rear-end	Wet	Dark - lighted roadway	Rain	or stopped in traffic	in traffic	improper driving
51	02/03/2018	Sat 11:06 PM	Off-peak	2	1 Non-incapacitating	Rear-end	Dry	Dark - lighted roadway	Clear	Travelling straight ahead / Slowing or stopped in traffic	Collision with motor vehicle in traffic	No improper driving
52	03/16/2018	Fri 11:31 AM	Off-peak	2	0 Property damage only	Rear-end	Dry	Daylight	Clear	Slowing or stopped in traffic / Unknown	Collision with motor vehicle in traffic / Unknown	Unknown / No improper driving
53	04/17/2018	Tue 2:17 PM	Off-peak	3	Property damage only	Rear-end	Dry	Daylight	Clear	Travelling straight ahead / Slowing or stopped in traffic	Collision with motor vehicle in traffic	No improper driving
54	04/28/2018	Sat 3:39 PM	Off-peak		Property damage only	Single vehicle crash	Dry	Daylight	Clear	Unknown	Collision with highway traffic sign post	
55	06/11/2018	Mon 6:15 PM	Peak	2	Property damage only	Rear-end	Dry	Daylight	Clear	Travelling straight ahead / Slowing or stopped in traffic	Collision with motor vehicle in traffic	Fatigued/asleep / No improper driving
56	08/05/2018	Sun 7:49 PM	Off-peak	2	1 Non-incapacitating	Rear-end	Dry	Daylight	Clear	Travelling straight ahead / Slowing or stopped in traffic	Collision with motor vehicle in traffic	Followed too closely / Physical impairment / No improper driving
57	09/23/2018	Sun 12:04 PM	Off-peak	2	0 Property damage only	Rear-end	Dry	Daylight	Clear	Entering traffic lane	Collision with motor vehicle in traffic	Unknown / No improper driving
58	09/29/2018	Sat 1:35 PM	Off-peak	6	0 Property damage only	Rear-end	Dry	Daylight	Clear / Cloudy	Travelling straight ahead / Slowing or stopped in traffic	Collision with motor vehicle in traffic	Followed too closely / No improper driving
59	10/03/2018	Wed 8:25 PM	Off-peak	2	0 Property damage only	Rear-end	Dry	Dark - lighted roadway	Clear	Travelling straight ahead / Slowing or stopped in traffic	Collision with motor vehicle in traffic	improper driving
60	10/08/2018	Mon 9:10 AM	Peak	2	0 Property damage only	Sideswipe, same direction	Dry	Daylight	Cloudy / Clear	Travelling straight ahead / Turning left	Collision with motor vehicle in traffic	No improper driving / Inattention / Visibility obstructed
61	10/11/2018	Thu 2:00 PM	Off-peak	4	1 Possible	Rear-end	Wet	Daylight	Cloudy	Travelling straight ahead / Slowing or stopped in traffic	Collision with motor vehicle in traffic	No improper driving / Inattention
62	10/11/2018	Thu 11:00 PM	Off-peak	2	0 Property damage only	Sideswipe, same direction	Dry	Dark - lighted roadway	Clear	Travelling straight ahead / Slowing or stopped in traffic	Collision with motor vehicle in traffic	Unknown
63	10/16/2018	Tue 4:00 PM	Peak	2	1 Non-incapacitating	Rear-end	Dry	Daylight	Clear	Travelling straight ahead / Slowing or stopped in traffic	Collision with motor vehicle in traffic	Followed too closely / No improper driving
64	10/22/2018	Mon 7:38 AM	Peak	2	0 Property damage only	Rear-end	Dry	Daylight	Clear	Slowing or stopped in traffic / Entering traffic lane	Collision with motor vehicle in traffic	No improper driving / Inattention
65	12/04/2018	Tue 10:13 PM	Off-peak	2	0 Property damage only	Rear-end	Dry	Dark - lighted roadway	Clear	Travelling straight ahead / Slowing or stopped in traffic	Collision with motor vehicle in traffic	Unknown / No improper driving
66	12/30/2018	Sun 3:50 PM	Off-peak	2	0 Property damage only	Rear-end	Dry	Daylight	Cloudy	Travelling straight ahead / Slowing or stopped in traffic	Collision with motor vehicle in traffic	No improper driving
67	01/04/2019	Fri 8:14 AM	Peak	2	Property damage only	Rear-end	Dry	Daylight	Clear	Travelling straight ahead / Slowing or stopped in traffic	in traffic	Inattention / Distracted / No improper driving
68	02/07/2019	Thu 11:15 AM	Off-peak	2	1 Possible	Rear-end	Wet	Daylight	Rain	Travelling straight ahead	Collision with motor vehicle in traffic	No improper driving
69	02/27/2019	Wed 7:01 PM	Off-peak	2	1 Non-incapacitating	Rear-end	Dry	Dark - lighted roadway	Clear	Entering traffic lane	Collision with motor vehicle in traffic Collision with motor vehicle	Followed too closely / No improper driving
70	03/05/2019	Tue 10:26 AM	Off-peak	2	0 Property damage only	Angle	Dry	Daylight	Clear	Travelling straight ahead	in traffic	Unknown
71	03/20/2019	Wed 12:50 PM	Off-peak	2	1 Non-incapacitating	Rear-end	Dry	Daylight	Clear / Cloudy	Entering traffic lane / Travelling straight ahead	Collision with motor vehicle in traffic	driving
72	04/20/2019	Sat 10:19 AM	Off-peak	2	0 Property damage only	Rear-end	Wet	Daylight	Rain / Cloudy	Entering traffic lane	Collision with motor vehicle in traffic	improper driving
73	04/22/2019	Mon 8:45 AM	Peak	2	0 Property damage only	Rear-end	Dry	Daylight	Clear / Cloudy	Entering traffic lane / Travelling straight ahead	Collision with motor vehicle in traffic	Followed too closely / No improper driving

						•	viassbot orașii bata	2010 2010				
74	06/10/2019	Mon 7:45 PM	Off-peak	2	0 Property damage only	Sideswipe, same direction	Dry	Dusk	Clear	Travelling straight ahead / Changing lanes	Collision with motor vehicle in traffic	No improper driving / Made an improper turn
75	07/13/2019	Sat 12:51 PM	Off-peak	2	0 Property damage only	Rear-end	Unknown	Daylight	Clear	Travelling straight ahead / Slowing or stopped in traffic	Collision with motor vehicle in traffic	Followed too closely / No improper driving
76	07/13/2019	Sat 12:59 PM	Off-peak	2	0 Property damage only	Rear-end	Unknown	Daylight	Clear	Travelling straight ahead / Slowing or stopped in traffic	Collision with motor vehicle in traffic	Followed too closely / Inattention / No improper driving
77	07/14/2019	Sun 12:57 PM	Off-peak	2	0 Property damage only	Rear-end	Unknown	Daylight	Clear	Travelling straight ahead / Slowing or stopped in traffic	Collision with motor vehicle in traffic	Unknown / No improper driving
78	07/16/2019	Tue 7:15 PM	Off-peak		0 Property damage only	Rear-end	Unknown	Daylight	Clear	Travelling straight ahead / Slowing or stopped in traffic	Collision with motor vehicle in traffic	No improper driving / Distracted
79	08/05/2019	Mon 12:54 PM	Off-peak		Property damage only	Rear-end	Dry	Daylight	Clear	Entering traffic lane / Travelling straight ahead	Collision with motor vehicle in traffic	Unknown
80	08/17/2019	Sat 4:45 PM	Off-peak		0 Property damage only	Rear-end	Dry	Daylight	Clear	Travelling straight ahead / Slowing or stopped in traffic	Collision with motor vehicle in traffic	No improper driving / Inattention
81	08/23/2019	Fri 10:05 AM	Off-peak		Property damage only Property damage only	Rear-end	Dry	Daylight	Clear	Travelling straight ahead / Slowing or stopped in traffic		Followed too closely / No improper driving
										Travelling straight ahead / Slowing or stopped in traffic		Unknown / No improper driving
82	08/28/2019	Wed 4:00 PM	Peak	3	1 Non-incapacitating	Rear-end	Wet	Daylight	Rain	Travelling straight ahead / Slowing		Followed too closely / No
83	09/08/2019	Sun 5:08 PM	Off-peak	2	1 Possible	Rear-end	Dry	Daylight	Clear	or stopped in traffic Travelling straight ahead / Slowing	Collision with motor vehicle	Unknown / No improper
84	09/10/2019	Tue 10:50 AM	Off-peak		0 Property damage only	Rear-end	Dry	Daylight	Clear	or stopped in traffic Travelling straight ahead / Slowing	in traffic Collision with motor vehicle	No improper driving /
85	09/11/2019	Wed 7:50 PM	Off-peak		0 Property damage only	Rear-end	Dry	Dark - lighted roadway	Cloudy	or stopped in traffic Travelling straight ahead / Slowing	in traffic Collision with motor vehicle	Followed too closely / No
86	09/20/2019	Fri 5:00 PM	Peak	2	0 Property damage only	Rear-end	Dry	Daylight	Clear	or stopped in traffic Travelling straight ahead / Slowing		improper driving Followed too closely / No
87	09/21/2019	Sat 1:20 PM	Off-peak	2	Property damage only	Rear-end	Dry	Daylight	Clear	or stopped in traffic Travelling straight ahead / Slowing	in traffic Collision with motor vehicle	improper driving No improper driving /
88	09/22/2019	Sun 4:30 PM Mon 7:00 PM	Off-peak Off-peak		O Property damage only O Property damage only	Rear-end Rear-end	Dry Dry	Daylight Dark - lighted roadway	Clear	or stopped in traffic Slowing or stopped in traffic / Unknown	in traffic Collision with motor vehicle in traffic	Distracted No improper driving
90	10/08/2019	Tue 10:35 AM	Off-peak		1 Possible	Rear-end	Wet	Daylight	Rain	Travelling straight ahead / Slowing or stopped in traffic		No improper driving
91	10/24/2019	Thu 12:17 PM			0 Property damage only	Rear-end	Dry	Daylight	Clear	Slowing or stopped in traffic		Unknown / No improper driving
92	10/25/2019	Fri 12:11 PM	Off-peak	2	1 Non-incapacitating	Rear-end	Dry	Daylight	Cloudy	Travelling straight ahead / Slowing or stopped in traffic	Collision with motor vehicle in traffic	Followed too closely / No improper driving
93	11/01/2019	Fri 9:00 AM	Peak	2	0 Property damage only	Rear-end	Dry	Daylight	Clear	Travelling straight ahead / Slowing or stopped in traffic		No improper driving
94	11/04/2019	Mon 11:35 AM	Off-peak	2	0 Property damage only	Rear-end	Dry	Daylight	Clear	Travelling straight ahead / Slowing or stopped in traffic	Collision with motor vehicle in traffic	Disregarded traffic signs, signals, road markings / No improper driving
95	12/08/2019	Sun 12:54 PM	Off-peak	3	1 Possible	Rear-end	Dry	Daylight	Clear	Travelling straight ahead / Slowing or stopped in traffic	Collision with motor vehicle in traffic	No improper driving

96	12/18/2019	Wed 8:22	2 PM	Off-peak	2	0	Property damage only	Rear-end	Dry	Dark - lighted roadway	Travelling straight ahead / Slowing or stopped in traffic	Collision with motor vehicle in traffic	No improper driving / Inattention
97	12/30/2019	Mon 9:12	2 AM	Peak	2	1	Possible	Rear-end	Wet	Daylight	Travelling straight ahead / Slowing or stopped in traffic	Collision with motor vehicle in traffic	Unknown / No improper driving



BOSTON REGION MPO



Figure 7
Collision Diagram 2015–19
Route 9 and Route 126

Addressing Priority Corridors from the LRTP Needs Assessment: Route 9 in Framingham and Natick

Table 7
Crash Lookup: RT 126 at Route 9
MassDOT Crash Data 2015-2019

							Massbot Crash Da	ata 2015-2019				
Indov	Crash Date D	ov Time	Peak Hour	# Veh # I	Injured Crash Severity	Manner of Collision	Road Surface Condition	Ambient Light Conditions	Weather Conditions	Vehicle Actions Prior to Crash	Most Harmful Event	Driver Contributing Code
index	Crash Date D	ay Time	Peak Hour	# ven # i	Injured Crash Severity	Manner of Comston	Road Surface Condition	Ambient Light Conditions	Weather Conditions	Turning left / Travelling straight	Collision with motor	Driver Contributing Code
	00/04/0045	\\\\ 0.00 D\\	Off 1.		O December de servicione	Danasad	0	Dark - lighted roadway	0		vehicle in traffic	Unknown / No improper driving
1	02/04/2015	Wed 9:30 PM	Off-peak	2	0 Property damage only	Rear-end	Snow	Dark - ligitled roadway	Snow			Officiowit 7 No improper driving
											Collision with motor	Falleward to a standard / No.
						_				Travelling straight ahead / Slowing		Followed too closely / No
2	02/28/2015	Sat 12:47 PM	Off-peak	2	1 Non-incapacitating	Rear-end	Dry	Daylight	Clear	or stopped in traffic	Collision with ditch	improper driving
												Driving too fast for conditions /
												Operating vehicle in erratic,
												reckless, careless, negligent or
3	03/21/2015	Sat 12:33 AM	Off-peak	1	1 Incapacitating	Single vehicle crash	Wet	Dark - lighted roadway	Sleet, hail		Collision with curb	aggressive manner
										· · · · · · · · · · · · · · · · · · ·	Collision with motor	Followed too closely / No
4	04/11/2015	Sat 12:53 PM	Off-peak	2	Property damage only	Rear-end	Dry	Daylight	Clear	Turning right	vehicle in traffic	improper driving
										Travelling straight ahead / Slowing		Followed too closely / Inattention
5	05/15/2015	Fri 9:00 PM	Off-peak	2	0 Property damage only	Rear-end	Dry	Dark - lighted roadway	Clear	or stopped in traffic	vehicle in traffic	/ No improper driving
												Failure to keep in proper lane or
						Sideswipe, same					Collision with motor	running off road / No improper
6	06/14/2015	Sun 1:15 PM	Off-peak	2	0 Property damage only	direction	Dry	Daylight	Clear	straight ahead	vehicle in traffic	driving
											Collision with light pole	
7	06/14/2015	Sun 2:19 PM	Off-peak	1	0 Property damage only	Single vehicle crash	Dry	Daylight	Clear	Travelling straight ahead	or other post/support	Unknown
										Travelling straight ahead / Slowing	Collision with motor	
8	06/15/2015	Mon 9:10 PM	Off-peak	2	1 Possible	Rear-end	Wet	Daylight	Rain	or stopped in traffic	vehicle in traffic	Inattention / No improper driving
											Collision with cyclist	
											(bicycle, tricycle,	
9	07/02/2015	Thu 7:30 PM	Off-peak	1	1 Non-incapacitating	Single vehicle crash	Dry	Daylight	Clear	Travelling straight ahead	unicycle, pedal car)	No improper driving
											Collision with motor	Followed too closely / No
10	07/31/2015	Fri 7:14 PM	Off-peak	2	0 Property damage only	Rear-end	Dry	Daylight	Clear	Entering traffic lane	vehicle in traffic	improper driving
										Travelling straight ahead / Slowing	Collision with motor	Followed too closely / No
11	08/25/2015	Tue 10:00 PM	Off-peak	2	0 Property damage only	Rear-end	Dry	Dark - lighted roadway	Clear	or stopped in traffic	vehicle in traffic	improper driving
												No improper driving / Followed
										Travelling straight ahead / Slowing	Collision with motor	too closely / Other improper
12	10/23/2015	Fri 2:57 PM	Off-peak	2	0 Property damage only	Rear-end	Dry	Daylight	Clear	or stopped in traffic	vehicle in traffic	action
												Failure to keep in proper lane or
											Collision with utility	running off road /
13	10/25/2015	Sun 4:38 AM	Off-peak	1	0 Property damage only	Single vehicle crash	Dry	Dark - unlit roadway	Cloudy / Rain	Travelling straight ahead	pole	Fatigued/asleep
											Collision with motor	Followed too closely / No
14	11/03/2015	Tue 4:48 PM	Peak	2	0 Property damage only	Rear-end	Dry	Dusk	Clear	Travelling straight ahead	vehicle in traffic	improper driving
					1 2 2						Collision with parked	
15	11/08/2015	Sun 12:51 AM	Off-peak	2	0 Property damage only	Rear-end	Dry	Dark - lighted roadway	Clear	Backing / Parked	motor vehicle	No improper driving
					1 7 5	Sideswipe, same	,			•	Collision with motor	No improper driving / Made an
16	12/04/2015	Fri 7:30 PM	Off-peak	2	0 Property damage only	direction	Dry	Dark - lighted roadway	Clear		vehicle in traffic	improper turn
					, , , , ,						Collision with cyclist	
						Sideswipe, same					(bicycle, tricycle,	
17	12/26/2015	Sat 9:12 AM	Off-peak	1	1 Incapacitating	direction	Dry	Daylight	Clear		unicycle, pedal car)	No improper driving
										0 0	Collision with motor	
18	12/31/2015	Thu 11:09 AM	Peak	2	0 Property damage only	Rear-end	Wet	Daylight	Clear		vehicle in traffic	Unknown / No improper driving
					.,,			, ,			Collision with motor	ļ i ļ i i i i i i i i i i i i i i i i i
19	03/05/2016	Sat 9:34 PM	Off-peak	1	2 Non-incapacitating	Single vehicle crash	Dry	Dark - unlit roadway	Clear		vehicle in traffic	Unknown
			1 2 3 1 1		311 m 22 p 310 m 3	3 2 2 3 3 3 3 3 3 3 3 3 3 3 3 3 3 3 3 3	,					
												Disregarded traffic signs,
												signals, road markings / Failure
						Sideswipe, same				Travelling straight ahead / Turning	Collision with motor	to keep in proper lane or running
20	03/17/2016	Thu 12:50 AM	Off-peak	2	0 Property damage only	direction	Wet	Dark - lighted roadway	Cloudy		vehicle in traffic	off road / No improper driving
	55/11/2010	12.00711	J. Pour		opony damage omy			<u> </u>	,			Driving too fast for conditions /
												Failure to keep in proper lane or
21	03/25/2016	Fri 12:16 AM	Off-peak	1	0 Property damage only	Single vehicle crash	Wet	Dark - lighted roadway	Rain	Turning right	Collision with curb	running off road
	00/20/2010	111 12.10 7 (IVI	On pour		Troporty damage only	Single verifole dradit			1 MIII		Collision with motor	No improper driving / Other
22	04/16/2016	Sat 5:56 PM	Off-peak	2	0 Property damage only	Angle	Dry	Daylight	Clear		vehicle in traffic	improper action
LL	0-11012010	Out 0.00 1 W	On-peak		o i Topolty damage only	, angle	Diy	Dayiigiit	Oledi			

Table 7 Crash Lookup: RT 126 at Route 9 MassDOT Crash Data 2015-2019

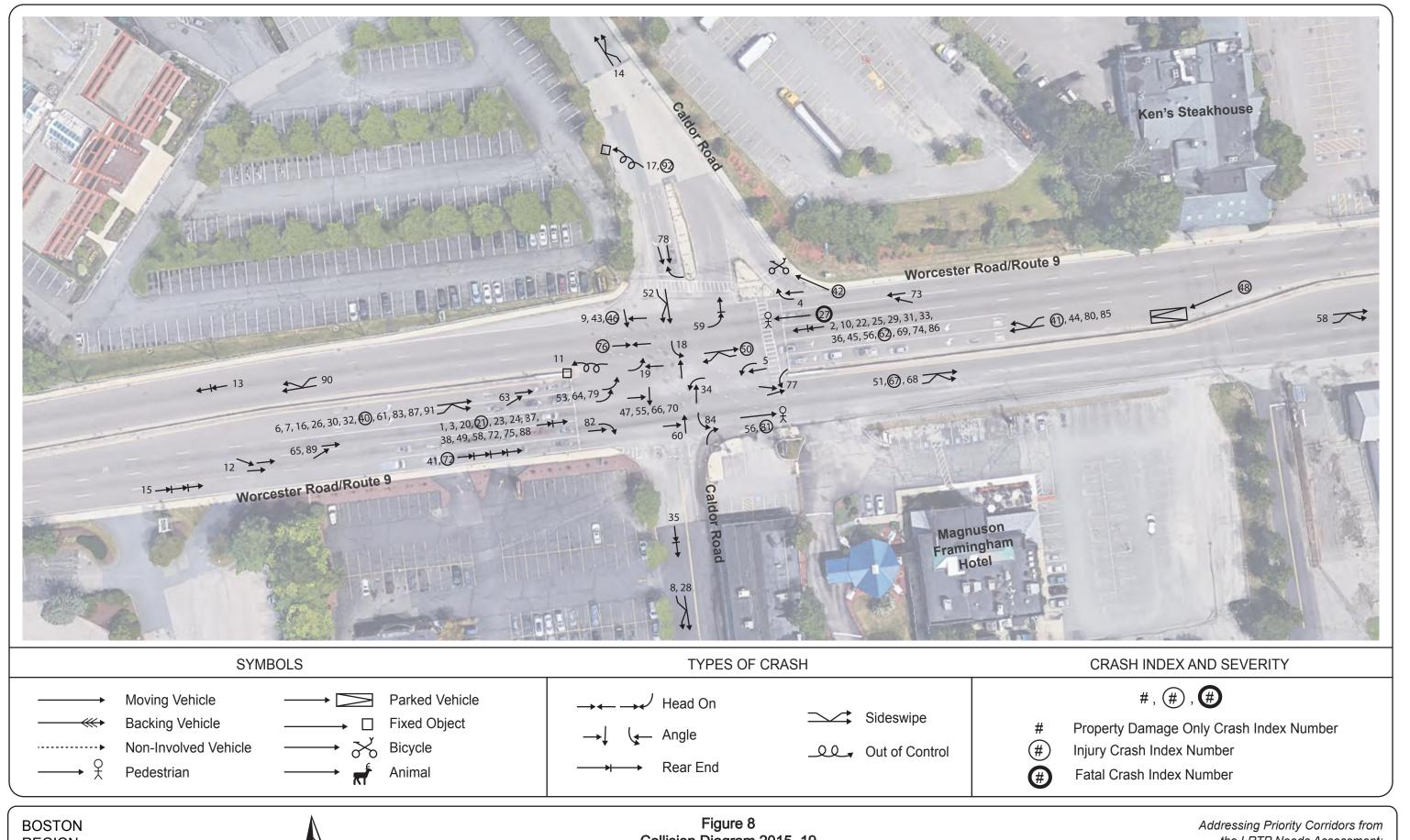
23	05/01/2016	Sun 9:50 AM	Off-peak	2	0 Property damage only	Sideswipe, same direction	Dry	Daylight	Clear	Turning right	Collision with motor vehicle in traffic	No improper driving / Made an improper turn / Failure to keep in proper lane or running off road
24	05/21/2016	Sat 7:01 PM	Off-peak	2	0 Property damage only	Sideswipe, same direction	Dry	Daylight	Clear	Overtaking/passing / Slowing or stopped in traffic	Collision with motor vehicle in traffic	Unknown
25	05/28/2016	Sat 8:29 AM	Off-peak	2	0 Property damage only	Sideswipe, same direction	Dry	Daylight	Clear	Travelling straight ahead	Collision with motor vehicle in traffic	Visibility obstructed / Unknown
26	06/20/2016	Mon 1:55 PM	Off-peak	2	0 Property damage only	Angle	Dry	Daylight	Clear	Entering traffic lane / Travelling straight ahead	Collision with motor vehicle in traffic	No improper driving
27	06/30/2016	Thu 7:16 PM	Off-peak	1	1 Non-incapacitating	Single vehicle crash	Dry	Dusk	Clear	Leaving traffic lane	Collision with guardrail	Driving too fast for conditions
28	07/06/2016	Wed 9:31 AM	Peak	1	0 Property damage only	Single vehicle crash	Dry	Daylight	Clear	Turning right	Collision with curb	No improper driving
29	07/08/2016	Fri 2:10 PM	Off-peak	2	0 Property damage only	Angle	Dry	Daylight	Cloudy	Travelling straight ahead / Turning right	Collision with light pole or other post/support / Collision with motor vehicle in traffic	Failed to yield right of way
										Travelling straight ahead / Slowing	Collision with motor	No improper driving / Followed
30	07/14/2016	Thu 7:20 AM	Peak	2	0 Property damage only	Rear-end	Dry	Daylight	Clear	or stopped in traffic	vehicle in traffic	too closely / Unknown
31	08/11/2016	Thu 2:17 PM	Off-peak	1	0 Property damage only	Single vehicle crash	Wet	Daylight	Rain	Turning right Turning left / Travelling straight	Collision with highway traffic sign post Collision with motor	Driving too fast for conditions No improper driving / Failed to
32	08/27/2016	Sat 10:53 AM	Off-peak	2	0 Property damage only	Angle	Dry	Daylight	Clear	ahead	vehicle in traffic Collision with motor	yield right of way
33	11/14/2016	Mon 9:00 AM	Peak	2	0 Property damage only	Rear-end	Dry	Daylight	Clear / Cloudy	Turning right	vehicle in traffic Collision with motor	No improper driving / Distracted Followed too closely / No
34	12/15/2016	Thu 3:07 PM	Off-peak	2	0 Property damage only	Rear-end	Dry	Daylight	Clear	right	vehicle in traffic	improper driving
35	12/16/2016	Fri 7:46 AM	Peak	2	Property damage only	Rear-end	Dry	Daylight	Clear	Turning right	Collision with motor vehicle in traffic	No improper driving / Followed too closely / Failure to keep in proper lane or running off road
36	01/11/2017	Wed 11:51 AM	Off-peak	2	1 Possible	Rear-end	Wet	Daylight	Clear	Slowing or stopped in traffic / Turning right	Collision with motor vehicle in traffic	Unknown / No improper driving
37	01/11/2017	Wed 9:30 AM	Peak	2		Sideswipe, same direction			Clear	Entering traffic lane / Travelling straight ahead	Collision with motor vehicle in traffic	
31	01/11/2017	vveu 9.30 Alvi	reak	2	0 Property damage only	uncetion	Dry	Daylight	Clear	Straight ancad	Collision with motor	No improper driving Followed too closely / No
38	01/13/2017	Fri 2:30 PM	Off-peak	2	0 Property damage only	Rear-end	Dry	Daylight	Clear	Travelling straight ahead	vehicle in traffic Collision with motor	improper driving Other improper action /
39	02/02/2017	Thu 5:31 AM	Off-peak	2	1 Non-incapacitating	Angle	Dry	Dark - lighted roadway	Clear	Slowing or stopped in traffic	vehicle in traffic	Unknown
40	00/07/0047	Tue 7:57 PM	0#		A Name in a second station	Cia ala conhista assala		Dark - lighted roadway	Olast hail / Dair	Ti. ai.ah	Collision with other fixed object (wall, building, tunnel, etc.)	
40	02/07/2017	Tue 7.57 PW	Off-peak		1 Non-incapacitating	Single vehicle crash	Ice	Dark - lighted roadway	Sleet, hail / Rain	Turning right	building, turiner, etc.)	Driving too fast for conditions No improper driving / Followed
41	04/01/2017	Sat 5:12 PM	Off-peak	2	0 Possible	Rear-end	Wet	Daylight	Rain / Snow	Travelling straight ahead / Slowing or stopped in traffic	Collision with motor vehicle in traffic	too closely / Other improper action
41	04/01/2017	3at 3.12 PW	OII-peak	2	U POSSIDIE	Real-ellu	vvec	Daylight	Raill / Silow		Collision with motor	action
42	05/15/2017	Mon 5:00 PM	Peak	2	0 Property damage only	Angle Sideswipe, same	Dry	Daylight	Clear	Travelling straight ahead / Backing Travelling straight ahead / Turning		No improper driving No improper driving / Failed to
43	06/05/2017	Mon 5:52 AM	Off-peak	2	0 Property damage only	direction	Wet	Daylight	Rain	right	vehicle in traffic	yield right of way
44	07/11/2017	Tue 8:35 PM	Off-peak	1	1 Non-incapacitating	Single vehicle crash	Wet	Dark - lighted roadway	Rain	Leaving traffic lane	Collision with utility pole	Failure to keep in proper lane or running off road
45	07/11/2017	Tue 1:22 PM	Off-peak	2	1 Non-incapacitating	Rear-end	Dry	Daylight	Clear	Slowing or stopped in traffic	Collision with motor vehicle in traffic	Unknown / No improper driving
40	0771172017	1.22 1 101	оп реак	2	1 Non modpacitating	rear end	Diy	Daylight	Olcui	or stopped in dame	Reported but invalid /	Failure to keep in proper lane or
10	07/05/00 17	T 40.00 411	0#		O Description in	Sideswipe, opposite	Dev	Dark lighted read-	Olara		Collision with motor	running off road / No improper
46	07/25/2017	Tue 12:20 AM	Off-peak	2	0 Property damage only	direction	Dry	Dark - lighted roadway	Clear	Travelling straight ahead Turning left / Travelling straight	vehicle in traffic Collision with motor	driving No improper driving / Failed to
47	08/03/2017	Thu 6:15 PM	Peak	2	0 Property damage only	Angle	Dry	Daylight	Clear	ahead	vehicle in traffic Collision with motor	yield right of way No improper driving / Failed to
48	08/27/2017	Sun 1:40 PM	Off-peak	2	1 Property damage only	Angle	Dry	Daylight	Clear	ahead	vehicle in traffic	yield right of way

Table 7 Crash Lookup: RT 126 at Route 9 MassDOT Crash Data 2015-2019

							MassDOT Crash Da	ita 2015-2019				
49	09/02/2017	Sat 6:44 AM	Off-peak	2	0 Property damage only	Angle	Dry	Daylight	Clear		Collision with motor vehicle in traffic	Unknown
50	09/03/2017	Sun 6:52 PM	Off-peak	2	0 Property damage only	Rear-end	Wet	Dusk	Rain	Travelling straight ahead / Slowing or stopped in traffic	Collision with motor vehicle in traffic	Unknown / Followed too closely
51	10/02/2017	Mon 10:10 AM	Off-peak	2	1 Non-incapacitating	Rear-end	Dry	Daylight	Clear	Travelling straight ahead / Slowing or stopped in traffic	Collision with motor vehicle in traffic	Followed too closely / No improper driving
52	10/13/2017	Fri 7:27 PM	Off-peak	2	1 Possible	Sideswipe, same direction	Dry	Dark - lighted roadway	Clear	Travelling straight ahead / Slowing		Followed too closely / No improper driving
											Collision with motor vehicle in traffic	
53	10/23/2017	Mon 7:06 PM	Off-peak	3	1 Possible	Rear-end	Dry	Dark - lighted roadway	Clear	Travelling straight ahead / Turning	Collision with motor	Unknown / No improper driving No improper driving / Failed to
54	11/21/2017	Tue 6:45 PM	Off-peak	2	0 Property damage only	Angle	Dry	Dark - unlit roadway	Clear	Travelling straight ahead / Turning	vehicle in traffic Collision with motor	yield right of way No improper driving / Failed to
55	12/06/2017	Wed 12:50 PM	Off-peak	2	0 Property damage only	Angle	Dry	Daylight	Clear	right Travelling straight ahead / Slowing	vehicle in traffic Collision with motor	yield right of way
56	12/17/2017	Sun 10:49 AM	Off-peak	2	1 Possible	Rear-end	Dry	Daylight	Clear	or stopped in traffic Travelling straight ahead / Slowing	vehicle in traffic Collision with motor	Inattention / No improper driving Followed too closely / No
57	12/28/2017	Thu 7:46 PM	Off-peak	3	0 Property damage only	Rear-end	Dry	Dark - unlit roadway	Clear	or stopped in traffic	vehicle in traffic Collision with motor	improper driving
58	01/03/2018	Wed 3:22 PM	Off-peak	2	0 Property damage only	Rear-end	Dry	Daylight	Clear	Travelling straight ahead	vehicle in traffic	Unknown / No improper driving
59	02/08/2018	Thu 10:43 AM	Off-peak	2	1 Non-incapacitating	Rear-end	Dry	Daylight	Clear	Travelling straight ahead	Collision with motor vehicle in traffic	Followed too closely / No improper driving
60	02/14/2018	Wed 6:07 PM	Peak	3	0 Property damage only	Rear-end	Dry	Dark - unlit roadway	Clear		Collision with motor vehicle in traffic	Followed too closely / No improper driving
											Collision with motor vehicle in traffic /	
61	02/25/2018	Sun 4:37 PM	Off-peak	2	0 Property damage only	Rear-end	Dry	Daylight	Clear	Slowing or stopped in traffic	Unknown	Unknown / No improper driving
												Exceeded authorized speed limit / Operating vehicle in erratic,
62	02/28/2018	Wed 1:42 AM	Off-peak	1	0 Property damage only	Single vehicle crash	Dry	Dark - lighted roadway	Clear	Travelling straight ahead	Collision with curb	reckless, careless, negligent or aggressive manner
63	03/30/2018	Fri 4:53 PM	Peak	2	0 Non-incapacitating	Rear-end			Clear		Collision with motor vehicle in traffic	Unknown
03	03/30/2018	FII 4.55 FIVI	reak	2	o Non-incapacitating	Sideswipe, same	Dry	Daylight	Cicai		Collision with motor	No improper driving / Failed to
64	05/15/2018	Tue 2:19 PM	Off-peak	2	0 Property damage only	direction	Dry	Daylight	Clear	Travelling straight ahead	vehicle in traffic	yield right of way
65	05/16/2018	Wed 7:26 AM	Peak	1	0 Property damage only	Single vehicle crash	Sand, mud, dirt, oil, gravel	Daylight	Cloudy / Clear	0 0	Other	Unknown
											Collision with cyclist (bicycle, tricycle,	
66	06/16/2018	Sat 2:26 PM	Off-peak	1	0 Property damage only	Single vehicle crash	Wet	Daylight	Rain	•	unicycle, pedal car)	Unknown
67	06/19/2018	Tue 8:40 AM	Peak	2	0 Property damage only	Rear-end	Dry	Daylight	Clear		Collision with motor vehicle in traffic	Followed too closely / No improper driving
											Collision with motor	Followed too closely / Inattention
68	06/20/2018	Wed 2:18 PM	Off-peak	2	0 Property damage only	Rear-end	Dry	Daylight	Clear		vehicle in traffic Collision with other	/ No improper driving
69	09/03/2018	Mon 6:00 PM	Peak	1	0 Property damage only	Single vehicle crash	Dry	Daylight	Clear	Turning right	fixed object (wall, building, tunnel, etc.)	Failure to keep in proper lane or running off road
70	09/06/2018	Thu 5:47 PM	Peak	2	0 Property damage only	Rear-end	Wet	Daylight	Rain	Travelling straight ahead / Slowing or stopped in traffic	Collision with motor vehicle in traffic	Followed too closely / No improper driving
											Collision with cyclist (bicycle, tricycle,	
71	09/17/2018	Mon 2:37 PM	Off-peak	1	1 Property damage only	Single vehicle crash	Dry	Daylight	Clear		unicycle, pedal car)	No improper driving Inattention / Distracted / No
72	09/19/2018	Wed 2:27 PM	Off-peak	2	0 Property damage only	Rear-end	Wet	Daylight	Rain / Cloudy	or stopped in traffic	vehicle in traffic	improper driving
73	09/21/2018	Fri 4:42 PM	Peak	2	1 Possible	Rear-end	Dry	Daylight	Cloudy	or stopped in traffic	Collision with motor vehicle in traffic	Unknown / No improper driving
74	10/08/2018	Mon 7:29 PM	Off-peak	1	1 Possible	Single vehicle crash	Wet	Dark - lighted roadway	Rain		Collision with pedestrian	No improper driving
75	11/02/2018	Fri 4:45 PM	Peak	2	Property damage only	Rear-end	Wet	Daylight	Cloudy	Slowing or stopped in traffic /	Collision with motor vehicle in traffic	Followed too closely / No improper driving
	11/12/2018										Collision with motor	Followed too closely / No
76		Mon 3:59 PM	Peak	3	0 Property damage only	Rear-end	Dry	Daylight	Clear	Travelling straight ahead	vehicle in traffic	improper driving

Table 7 Crash Lookup: RT 126 at Route 9 MassDOT Crash Data 2015-2019

							Wassbor Grasii Bi				Collision with motor	
77	11/15/2018	Thu 8:36 AM	Peak	2	1 Non-incapacitating	Rear-end	Dry	Daylight	Cloudy / Clear	3 1 1 3 1 1 1 1 1 1 1 1 1 1 1 1 1 1 1 1	vehicle in traffic	Unknown
						Sideswipe, same					Collision with motor	No improper driving / Failed to
78	11/16/2018	Fri 2:54 PM	Off-peak	2	0 Property damage only	direction	Wet	Daylight	Snow	Travelling straight ahead	vehicle in traffic	yield right of way
												No improper driving / Disregarded traffic signs,
										Travelling straight ahead / Slowing	Collision with motor	signals, road markings /
79	12/03/2018	Mon 1:13 PM	Off-peak	2	0 Property damage only	Rear-end	Dry	Daylight	Clear	or stopped in traffic	vehicle in traffic	Followed too closely
80	12/14/2018	Fri 8:05 PM	Off-peak	1	0 Property damage only	Single vehicle crash	Dry	Daylight	Clear		Collision with curb	Unknown
	12/11/2010		on poun		i roporty damage emy					0 0	Collision with motor	
81	03/05/2019	Tue 2:18 PM	Off-peak	2	0 Property damage only	Rear-end	Dry	Daylight	Clear	•	vehicle in traffic	Unknown / No improper driving
										Travelling straight ahead / Slowing		Followed too closely / No
82	03/13/2019	Wed 4:00 PM	Peak	2	0 Property damage only	Rear-end	Dry	Daylight	Clear	or stopped in traffic	vehicle in traffic	improper driving
00	02/46/2040	C-+ 11.0C AM	Off monte		1 Dranarty damage and	Angle	Dmi	Daviliaht	Class	Travalling attainst about	Collision with guardrail	No increase or deixing
83	03/16/2019	Sat 11:06 AM	Off-peak		1 Property damage only	Angle	Dry	Daylight	Clear	0 0	Collision with motor	No improper driving Followed too closely / No
84	04/01/2019	Mon 3:33 PM	Peak	2	1 Property damage only	Rear-end	Dry	Daylight	Clear		vehicle in traffic	improper driving
	0 11 0 11 20 10				i roporty damage emy	1.100.1 0.110					Collision with motor	
85	04/14/2019	Sun 11:05 PM	Off-peak	2	0 Property damage only	Rear-end	Wet	Dark - lighted roadway	Rain	Slowing or stopped in traffic	vehicle in traffic	Unknown / No improper driving
												Exceeded authorized speed limit
												/ Operating vehicle in erratic,
											Collision with motor	reckless, careless, negligent or
86	04/15/2019	Mon 2:44 PM	Off-peak	2	0 Property damage only	Rear-end	Dry	Daylight	Cloudy		vehicle in traffic	aggressive manner / No improper driving
00	04/13/2019	2.44 1 101	Оп-реак		o i roperty damage omy	ixear-end	Ыу	Daylight	Cloudy	Travelling straight aneau	vernole in traine	improper unving
												Disregarded traffic signs,
												signals, road markings / Failure
						Sideswipe, opposite					Collision with motor	to keep in proper lane or running
87	05/17/2019	Fri 7:36 AM	Peak	2	2 Non-incapacitating	direction	Wet	Daylight	Rain	3 11 3 11 11	vehicle in traffic	off road / No improper driving
00	00/40/0040	\\\\\ 4.00 D\\	Deal		O Bassasti dana ara ara	Sideswipe, same direction	D	Davidant	Olama		Collision with motor vehicle in traffic	Followed too closely / No improper driving
88	06/12/2019	Wed 4:09 PM	Peak	2	0 Property damage only	unection	Dry	Daylight	Clear	3 3	Collision with motor	improper unving
89	06/13/2019	Thu 8:12 AM	Peak	2	0 Property damage only	Rear-end	Unknown	Daylight	Rain		vehicle in traffic	Inattention / No improper driving
											Collision with motor	h that a
90	06/14/2019	Fri 7:39 AM	Peak	1	0 Property damage only	Rear-end	Unknown	Daylight	Cloudy	Turning right	vehicle in traffic	No improper driving
											Collision with motor	Followed too closely / No
91	06/17/2019	Mon 3:20 PM	Off-peak	2	0 Property damage only	Rear-end	Unknown	Daylight	Clear	Slowing or stopped in traffic	vehicle in traffic	improper driving
02	06/30/2019	Sun 10:01 AM	Off-peak	2	1 Non-incapacitating	Rear-end	Unknown	Daylight	Cloudy		Collision with motor vehicle in traffic	Unknown / Followed too closely
92	00/30/2019	Suii 10.01 Aivi	OII-peak	2	i Non-incapacitating	Real-ellu	OTIKITOWIT	Daylight	Cloudy	7 2.7	Collision with motor	Officiowit / Followed too closely
93	07/16/2019	Tue 7:24 AM	Peak	2	0 Property damage only	Rear-end	Unknown	Daylight	Clear		vehicle in traffic	Inattention / No improper driving
										Travelling straight ahead / Turning	Collision with motor	No improper driving / Failed to
94	07/17/2019	Wed 1:36 PM	Off-peak	2	1 Non-incapacitating	Rear-end	Unknown	Daylight	Clear	right	vehicle in traffic	yield right of way
												Failed to yield right of way /
										Making U-turn / Travelling straight	Collision with motor	Disregarded traffic signs,
95	07/18/2019	Thu 9:14 AM	Peak	3	2 Non-incapacitating	Angle	Unknown	Daylight	Rain		vehicle in traffic	signals, road markings / No improper driving
33	01/10/2019	1110 3.14 AW	I Cak	3	2 Non-incapacitating	raigic	CHRIOWIT	Daylight	Tall	Travelling straight ahead / Slowing		Followed too closely / No
96	07/18/2019	Thu 5:30 PM	Peak	2	1 Non-incapacitating	Rear-end	Unknown	Daylight	Cloudy		vehicle in traffic	improper driving
											Collision with motor	
97	09/17/2019	Tue 9:40 PM	Off-peak	2	0 Property damage only	Rear-end	Dry	Dark - lighted roadway	Clear		vehicle in traffic	Unknown / No improper driving
-					_					Travelling straight ahead / Turning		
98	09/29/2019	Sun 11:00 AM	Off-peak	2	0 Property damage only	Angle	Dry	Daylight	Clear	· ·	vehicle in traffic	No improper driving
99	10/10/2019	Thu 10:29 AM	Off-peak		1 Non-incapacitating	Rear-end	Wet	Daylight	Cloudy / Rain		Collision with motor vehicle in traffic	No improper driving / Failed to yield right of way
35	10/10/2019	THU TO.29 AIVI	On-peak	Z	i Non-incapacitating	ixeai-cilu	VV CL	Daylight	Cloudy / INAIII	Travelling straight ahead / Slowing		Followed too closely / No
100	11/06/2019	Wed 2:10 PM	Off-peak	2	0 Property damage only	Rear-end	Dry	Daylight	Clear		vehicle in traffic	improper driving
					, , , , ,						Collision with motor	Followed too closely / No
101	11/06/2019	Wed 5:15 PM	Peak	2	0 Property damage only	Rear-end	Dry	Dark - lighted roadway	Clear	7	vehicle in traffic	improper driving
					_						Collision with motor	Followed too closely / No
102	11/13/2019	Wed 1:25 PM	Off-peak	2	0 Property damage only	Rear-end	Dry	Daylight	Clear	3 11	vehicle in traffic	improper driving
402	12/21/2010	Sat 12:00 AM	Off pools		0 Preparty damage only	Anglo	Dny	Dark - lighted roadway	Clear		Collision with motor vehicle in traffic	Linknown / No impropor driving
103	12/21/2019	Sat 12:00 AM	Off-peak	Z	0 Property damage only	Angle	Dry	Dark - lighted roadway	Clear	ancau	vernore in traint	Unknown / No improper driving



REGION MPO



Collision Diagram 2015–19 Route 9 and Caldor Road

the LRTP Needs Assessment: Route 9 in Framingham and Natick

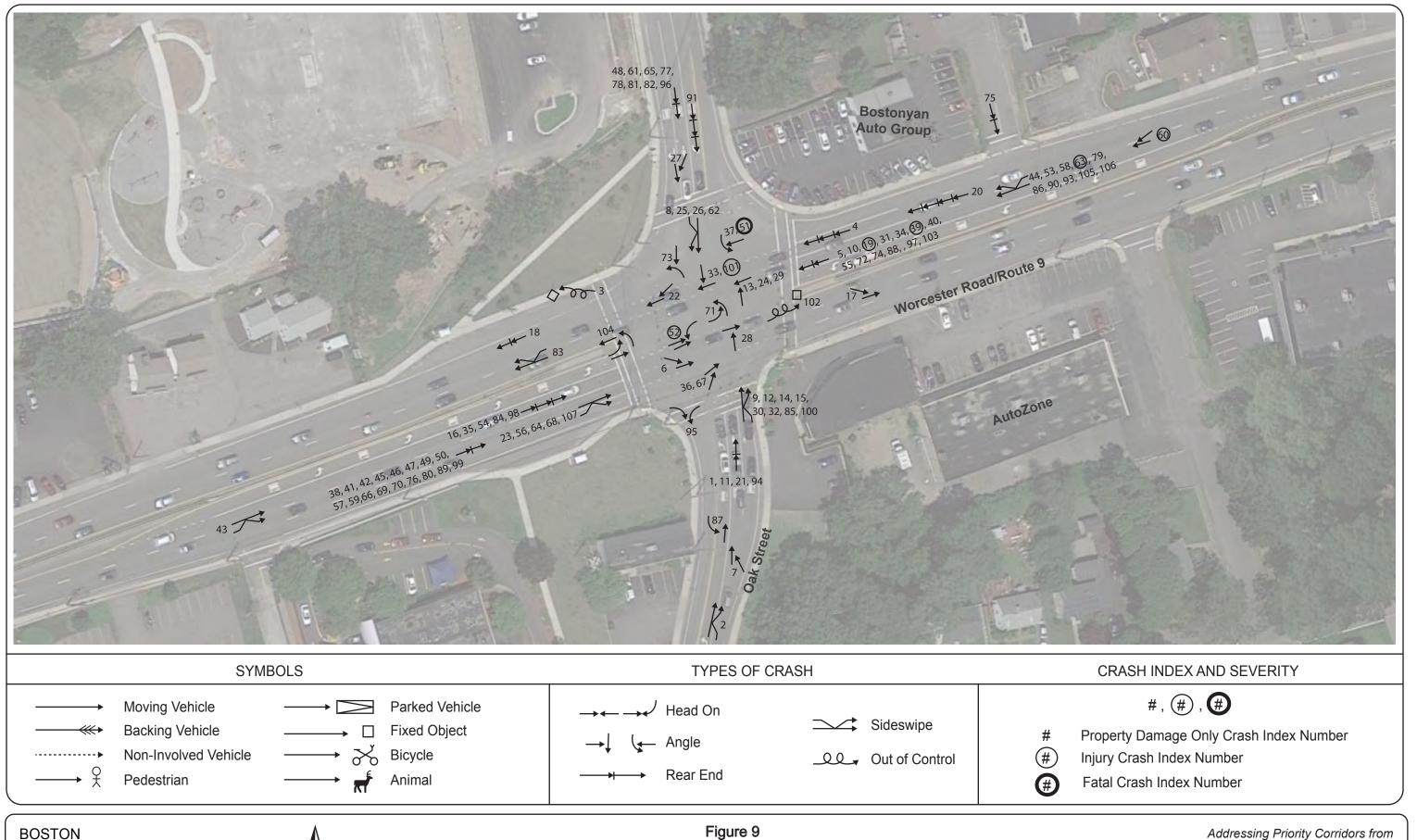
Index	Crash Date D	ay Time	Peak Hour	# Veh # Injured	Crash Severity	Manner of Collision	Road Surface Conditions	Ambient Light Conditions	Weather Conditions	Vehicle Actions Prior to Crash	Most Harmful Event	Driver Contributing Code
1	01/01/2015	Thu 5:27 PM	Peak	2	0 Property damage only	Rear-end	Dry	Dark - lighted roadway	Clear	Slowing or stopped in traffic / Travelling straight ahead	Collision with motor vehicle in traffic	No improper driving / Followed too closely
2	01/06/2015	Tue 9:19 PM	Off-peak	2	0 Property damage only	Rear-end	Dry	Dark - lighted roadway	Clear	Slowing or stopped in traffic / Travelling straight ahead	Collision with motor vehicle in traffic	No improper driving
3	01/16/2015	Fri 6:59 AM	Off-peak	2	0 Property damage only	Rear-end	Dry	Daylight	Cloudy	Slowing or stopped in traffic / Travelling straight ahead	Collision with motor vehicle in traffic	No improper driving / Followed too closely
4	01/30/2015	Fri 2:30 PM	Off-peak		Property damage only		Wet	Daylight	Clear / Other	Turning right / Travelling straight ahead	Collision with motor vehicle in traffic	Unknown / Other improper action
					a speny samage omy						Collision with motor vehicle	Failure to keep in proper lane or running off road / No
5	01/31/2015	Sat 3:55 PM	Off-peak	2	0 Property damage only	Angle	Dry	Daylight	Clear	Turning left	in traffic	improper driving
6	05/20/2015	Wed 4:13 PM	Peak	2	0 Property damage only	Sideswipe, same direction	Dry	Dusk	Clear	Travelling straight ahead	Collision with motor vehicle in traffic Collision with motor vehicle	No improper driving
7	06/10/2015	Wed 9:10 AM	Peak	2	0 Property damage only	Sideswipe, same direction	Dry	Daylight	Clear	Turning left	in traffic	Unknown
8	06/29/2015	Mon 7:02 PM	Off-peak	2	0 Property damage only	Sideswipe, same direction	Dry	Daylight	Clear	Travelling straight ahead / Unknown	Collision with motor vehicle in traffic	No improper driving
9	08/09/2015	Sun 8:20 AM	Off-peak	2	0 Property damage only	Angle	Dry	Daylight	Clear	Slowing or stopped in traffic / Travelling straight ahead	Collision with motor vehicle in traffic	Unknown
40	00/04/2045	Tue 0:00 DM	Off month	2	O Dranarty damage anky	Deer and	Des	Dark - lighted roadway	Clear	Travelling straight shood	Collision with motor vehicle in traffic	No impressor driving
10	09/01/2015	Tue 9:08 PM	Off-peak	2	Property damage only	Real-ellu	Dry	Dark - lighted roadway	Clear	Travelling straight ahead	in trainc	No improper driving
44	10/18/2015	Sup 12:00 D	4 Off noak	1	O Proporty domago only	Single yehiole greek	Dny	Doulight	Cloudy	Travelling attaight ahead	Collision with median barrier	Operating vehicle in erratic, reckless, careless, negligent
11	10/18/2015	Sun 12:09 PI	и Оп-реак		0 Property damage only	Single venicle crash	Dry	Daylight	Cloudy	Travelling straight ahead	Collision with median pamer	or aggressive manner
12	12/11/2015	Fri 12:00 Al	И Off-peak	3	0 Property damage only	Angle	Wet	Dawn	Fog, smog, smoke / Cloudy	Slowing or stopped in traffic / Travelling straight ahead	Collision with motor vehicle in traffic	No improper driving / Followed too closely
13	01/14/2016	Thu 5:52 PM	Peak	2	0 Property damage only	Rear-end	Dry	Dark - lighted roadway	Clear	Entering traffic lane / Travelling straight ahead	Collision with motor vehicle in traffic	Unknown
14	01/29/2016	Fri 10:14 Pl	И Off-peak	2	0 Property damage only	Sideswipe, same direction	Dry	Dark - unlit roadway	Clear	Changing lanes / Travelling straight ahead	Collision with motor vehicle in traffic	Unknown
15	02/15/2016	Mon 2:52 PM	Off-neak	3	3 Possible	Rear-end	Dry	Daylight	Clear	Travelling straight ahead	Collision with motor vehicle in traffic	Unknown
											Collision with motor vehicle in traffic	
16	02/27/2016	Sat 10:22 Al	и Оп-реак	2	o Property damage only	Sideswipe, same direction	Ыу	Daylight	Clear	Turning left	in trainc	Unknown Failure to keep in proper lane or running off road /
17	03/04/2016	Fri 2:53 AM	Off-peak	1	1 Unknown	Single vehicle crash	Dry	Dark - lighted roadway	Clear	Turning right	Collision with tree	Unknown
18	03/11/2016	Fri 6:50 PM	Off-peak	2	0 Property damage only	Angle	Dry	Dark - lighted roadway	Clear	Turning left Travelling straight ahead / Turning	Collision with motor vehicle in traffic	Unknown
19	05/01/2016	Sun 8:35 AM	Off-peak	2	2 Unknown	Head-on	Dry	Daylight	Clear	left	in traffic	Unknown
20	05/31/2016	Tue 8:04 AM	Peak	2	0 Property damage only	Rear-end	Dry	Daylight	Clear	Turning left / Making U-turn	Collision with motor vehicle in traffic	No improper driving / Followed too closely
21	06/04/2016	Sat 9:13 PM	Off-peak	2	1 Non-incapacitating	Rear-end	Dry	Dark - lighted roadway	Clear	Slowing or stopped in traffic	Collision with motor vehicle in traffic	Unknown
22	06/21/2016	Tue 6:23 PM		2	0 Property damage only		Dry	Daylight	Clear	Travelling straight ahead	Collision with motor vehicle in traffic	Followed too closely / Inattention
												Disregarded traffic signs, signals, road markings /
23	07/05/2016	Tue 10:56 PI	И Off-peak	2	1 Possible	Rear-end	Dry	Dark - lighted roadway	Clear	Travelling straight ahead / Turning left	Collision with motor vehicle in traffic	Failed to yield right of way / No improper driving

											Collision with motor vehicle	
24	07/06/2016	Wed 3:46 PM	Peak	2	0 Property damage only	Rear-end	Dry	Daylight	Clear	Slowing or stopped in traffic	in traffic	Unknown
25	07/14/2016	Thu 5:26 PM	Peak	2	0 Property damage only	Rear-end	Dry	Daylight	Clear	Slowing or stopped in traffic / Travelling straight ahead	in traffic	No improper driving / Followed too closely
26	07/23/2016	Sat 10:41 AM	Off-peak	2	0 Property damage only	Sideswipe, same direction	Dry	Daylight	Clear	Turning left	Collision with motor vehicle in traffic	No improper driving
27	08/09/2016	Tue 9:02 PM	Off-peak	1	2 Fatal	Single vehicle crash	Dry	Dark - unlit roadway	Clear	Travelling straight ahead	Collision with pedestrian Collision with motor vehicle	No improper driving
28	08/26/2016	Fri 8:14 PM	Off-peak	2	0 Property damage only	Sideswipe, same direction	Dry	Dark - lighted roadway	Clear	Turning right	in traffic	No improper driving
29	08/30/2016	Tue 6:00 PM	Peak	2	0 Property damage only	Rear-end	Dry	Daylight	Clear	Travelling straight ahead	Collision with motor vehicle in traffic	Inattention / Distracted / No improper driving
30	11/11/2016	Fri 1:35 PM	Off-peak	2	1 Non-incapacitating	Sideswipe, same direction	Dry	Daylight	Clear	Turning left / Making U-turn		Inattention / No improper driving
31	01/25/2017	Wed 5:32 PM	Peak	2	0 Property damage only	Rear-end	Dry	Dark - lighted roadway	Clear	Slowing or stopped in traffic / Travelling straight ahead	Collision with motor vehicle in traffic	Unknown
							Diy	,			Collision with motor vehicle	
32	01/28/2017	Sat 9:57 AM	Off-peak	2	0 Property damage only	Sideswipe, same direction	Dry	Daylight	Clear	Turning left	in traffic	Unknown
33	03/26/2017	Sun 2:14 PM	Off-peak	2	0 Property damage only	Rear-end	Wet	Daylight	Cloudy / Rain	Slowing or stopped in traffic / Travelling straight ahead	Collision with motor vehicle in traffic	Unknown
34	04/01/2017	Sat 1:38 PM	Off-peak	2	0 Property damage only	Angle	Slush	Daylight	Sleet, hail / Snow	Turning left / Making U-turn	Collision with motor vehicle in traffic	Unknown
35	05/03/2017	Wed 7:53 PM	Off-peak	2	0 Property damage only	Rear-end	Dry	Daylight	Clear	Turning right / Travelling straight ahead	Collision with motor vehicle in traffic	Unknown
36	05/05/2017	Fri 5:33 PM	Peak	2	0 Property damage only	Rear-end	Wet	Daylight	Rain	Slowing or stopped in traffic / Unknown	Collision with motor vehicle in traffic / Unknown	Unknown
										Clausing or atomand in traffic /	Calliaian with mater vehicle	Followed too closely /
37	05/10/2017	Wed 11:54 PM	Off-peak	2	1 Possible	Rear-end	Dry	Dark - lighted roadway	Clear	Slowing or stopped in traffic / Travelling straight ahead	Collision with motor vehicle in traffic	Inattention
38	05/13/2017	Sat 2:12 PM	Off-peak	2	0 Property damage only	Rear-end	Dry	Daylight	Clear / Cloudy	Slowing or stopped in traffic / Travelling straight ahead	Collision with motor vehicle in traffic	Unknown
39	07/20/2017	Thu 4:50 PM	Peak	4	3 Possible	Rear-end	Dry	Daylight	Clear	Travelling straight ahead	Collision with motor vehicle in traffic	Unknown / No improper driving
39	0772072017	111u 4.50 PW	reak	4	5 Possible	Real-ellu	ыу	Daylight	Clear	Travelling Straight aheau	in danic	unving
40	08/14/2017	Mon 10:35 PM	Off-peak	3	2 Incapacitating	Sideswipe, same direction	Dny	Dark - lighted roadway	Clear	Slowing or stopped in traffic / Travelling straight ahead	Collision with motor vehicle in traffic	Inattention / No improper driving
40	00/14/2017	10.551 W	Оп-реак	3	2 incapacitating	Sideswipe, same direction	Ыу	Bank lighted readingy	Cleai			
41	09/14/2017	Thu 9:20 PM	Off-peak	2	1 Non-incapacitating	Sideswipe, same direction	Wet	Dark - unlit roadway	Rain	Changing lanes / Travelling straight ahead	Collision with motor vehicle in traffic	Unknown / No improper driving
	00/14/2017	1110 0.201 W	On pour		1 Non modpaonamig	oldeswipe, same direction	Wot		ram		Collision with cyclist	
42	09/25/2017	Mon 3:25 PM	Off-peak	1	1 Non-incapacitating	Single vehicle crash	Dry	Daylight	Clear	Slowing or stopped in traffic	(bicycle, tricycle, unicycle, pedal car)	Unknown
					January 3	J. C.		., 3			,	
											Collision with motor vehicle	No improper driving / Disregarded traffic signs,
43	10/07/2017	Sat 9:30 AM	Off-peak	2	0 Property damage only	Angle	Dry	Daylight	Clear	Travelling straight ahead	in traffic	signals, road markings
44	10/18/2017	Wed 8:00 AM	Peak	2	0 Property damage only	Sideswipe, same direction	Dry	Daylight	Clear	Travelling straight ahead / Turning right	Collision with motor vehicle in traffic	driving
45	44/00/0047	F.: 44.00 F.14	0"		O Draw arts described	Danasad	D		Class / Obs.	Slowing or stopped in traffic /	Collision with motor vehicle	
45	11/03/2017	Fri 11:32 PM	Оп-реак	2	0 Property damage only	Rear-end	Dry	Dark - lighted roadway	Clear / Cloudy	Travelling straight ahead Travelling straight ahead / Turning	in traffic Collision with motor vehicle	driving Unknown / Other improper
46	11/04/2017	Sat 7:35 AM	Off-peak	2	1 Non-incapacitating	Angle	Dry	Daylight	Clear	left	in traffic	action
			0"					Dorle lighted and horse				0 7
47	11/13/2017	Mon 9:50 PM	Off-peak	2	0 Property damage only	Angle	Wet	Dark - lighted roadway	Cloudy / Rain	Travelling straight ahead	in traffic	signals, road markings

48	11/17/2017	Fri 4:09 AM	Off-peak	3	2 Non-incapacitating	Angle	Dry	Dark - lighted roadway	Clear	Travelling straight ahead / Parked	Collision with parked motor vehicle	Operating vehicle in erratic, reckless, careless, negligent or aggressive manner / Failure to keep in proper lane or running off road / No improper driving
49	11/20/2017	Mon 7:27 PM	Off-peak	2	0 Property damage only	Rear-end	Dry	Dark - lighted roadway	Clear	Travelling straight ahead	Collision with motor vehicle in traffic	Unknown
	10/00/0017	0.1.10.07.711	0".			Sideswipe, opposite		5 5 11		Slowing or stopped in traffic /	Collision with motor vehicle	Inattention / No improper
50	12/02/2017	Sat 12:37 PM	Off-peak	2	1 Non-incapacitating	direction	Dry	Daylight	Clear	Backing	in traffic	driving
										Turning right / Travelling straight	Collision with motor vehicle	
51	12/12/2017	Tue 9:57 PM	Off-peak	2	0 Property damage only	Sideswipe, same direction	Wet	Dark - unlit roadway	Rain / Fog, smog,	ahead Travelling straight ahead / Turning	in traffic Collision with motor vehicle	Unknown
52	01/12/2018	Fri 10:41 PM	Off-peak	2	0 Property damage only	Sideswipe, same direction	Wet	Dark - lighted roadway	smoke	left	in traffic	Unknown
53	02/16/2018	Fri 1:55 PM	Off-peak	2	0 Property damage only	Anglo	Dry	Daylight	Clear	Turning left	Collision with motor vehicle in traffic	Unknown / No improper driving
33	02/10/2010	FII 1.55 FWI	Оп-реак	2	o Froperty damage only	Aligie	Diy	Daylight	Cicai	Turning right / Slowing or stopped		No improper driving /
54	02/20/2018	Tue 1:02 PM	Off-peak	2	0 Property damage only	Rear-end	Dry	Daylight	Clear	in traffic	in traffic	Followed too closely
55	03/02/2018	Fri 12:00 AM	Off-peak	2	0 Property damage only	Angle	Wet	Dark - lighted roadway	Rain / Severe crosswinds	Travelling straight ahead	Collision with motor vehicle in traffic	No improper driving / Disregarded traffic signs, signals, road markings
56	03/04/2018	Sun 7:53 PM	Off-peak	1	1 Possible	Single vehicle crash	Wet	Dark - lighted roadway	Rain	Unknown	Unknown	Unknown
											O 111	
57	03/31/2018	Sat 3:28 PM	Off-peak	2	Property damage only	Sideswipe, same direction	Drv	Daylight	Clear	Slowing or stopped in traffic / Travelling straight ahead	Collision with motor vehicle in traffic	No improper driving
						, , , , , , , , , , , , , , , , , , , ,	,	., 0				
58	04/15/2018	Sun 6:42 PM	Off-peak	2	0 Property damage only	Rear-end	Wet	Daylight	Rain	Slowing or stopped in traffic / Travelling straight ahead	Collision with motor vehicle in traffic	No improper driving / Followed too closely
59	04/18/2018	Wed 1:47 PM	Off-peak	2	0 Property damage only		Dry	Daylight	Clear	Travelling straight ahead / Turning left	Collision with parked motor vehicle / Collision with motor vehicle in traffic	Unknown / No improper driving
60	05/08/2018	Tue 9:40 AM	Peak	2	0 Property damage only	Angle	Dry	Daylight	Clear	Entering traffic lane / Travelling straight ahead	Collision with motor vehicle in traffic	Disregarded traffic signs, signals, road markings / Failed to yield right of way / No improper driving
61	05/15/2018	Tue 11:01 AM	Off-peak	2	0 Proporty damage only	Sidoswino samo direction	Dry	Davlight	Clear	Turning loft	Collision with motor vehicle in traffic	Linknown
01	03/13/2018	Tue TT.01 AIVI	On-peak	Z	o Property damage only	Sideswipe, same direction	Diy	Daylight	Clear	Turning left	iii daliic	Unknown
62	06/13/2018	Wed 9:48 PM	Off-peak	2	1 Non-incapacitating	Rear-end	Dry	Dark - lighted roadway	Clear	Slowing or stopped in traffic / Travelling straight ahead	Collision with parked motor vehicle / Collision with motor vehicle in traffic	No improper driving / Followed too closely
63	06/27/2018	Wed 12:28 PM	Off-peak	2	0 Property damage only	Angle	Dry	Daylight	Clear	Turning left	Collision with motor vehicle in traffic	Unknown
64	08/15/2018	Wed 3:48 PM	Peak	2	Property damage only Property damage only		Dry	Daylight	Clear	Making U-turn	Collision with motor vehicle in traffic	No improper driving / Failure to keep in proper lane or running off road / Made an improper turn
					, , , , , , , , , , , , , , , , , , , ,							
65	08/20/2018	Mon 9:33 AM	Peak	2	0 Property damage only	Angle	Dry	Daylight	Cloudy	Changing lanes / Travelling straight ahead	Collision with motor vehicle in traffic	Unknown / No improper driving
											Collision with motor vehicle	Inattention / No improper
66	09/18/2018	Tue 11:11 AM	Off-peak	2	0 Property damage only	Angle	Wet	Daylight	Rain / Cloudy	Travelling straight ahead	in traffic	driving
67	10/22/2018	Mon 11:56 AM	Off-peak	2	1 Non-incapacitating	Sideswipe, same direction	Dry	Daylight	Clear	Changing lanes / Travelling straight ahead	Collision with motor vehicle in traffic	Unknown / No improper driving

68	11/07/2018	Wed 8:40 AM	Peak 2	0 Property damage only	Sideswipe, same direction	Dry	Daylight	Clear	Turning left	Collision with motor vehicle in traffic	Failure to keep in proper lane or running off road / No improper driving
									Slowing or stopped in traffic /	Collision with motor vehicle	Other improper action / No
69	11/14/2018	Wed 11:35 PM	Off-peak 2	0 Property damage only	Rear-end	Dry	Dark - lighted roadway	Clear	Backing	in traffic	improper driving
70	11/18/2018	Sun 5:01 PM	Off-peak 2	0 Property damage only	Angle	Dry	Dark - unlit roadway	Clear	Travelling straight ahead	Collision with motor vehicle in traffic	No improper driving / Disregarded traffic signs, signals, road markings
71	11/29/2018	Thu 5:11 PM	Peak 4	1 Non-incapacitating	Rear-end	Dry	Dark - lighted roadway	Clear	Slowing or stopped in traffic / Travelling straight ahead	Collision with motor vehicle in traffic	Unknown / No improper driving
72	11/29/2018	Thu 7:53 PM	Off-peak 2	0 Property damage only	Rear-end	Dry	Dark - lighted roadway	Clear	Slowing or stopped in traffic / Travelling straight ahead	Collision with motor vehicle in traffic	No improper driving / Followed too closely
73	12/21/2018	Fri 1:33 PM	Off-peak 2	Property damage only	Angle	Wet	Daylight	Rain	Changing lanes / Travelling straight ahead	Collision with motor vehicle in traffic	Failure to keep in proper lane or running off road / No improper driving
74	12/21/2018	Fri 5:30 PM	Peak 3	0 Property damage only	Rear-end	Wet	Dusk	Rain	Travelling straight ahead	Collision with motor vehicle in traffic	Followed too closely
75	01/30/2019	Wed 5:00 PM	Peak 2	0 Property damage only	Rear-end	Dry	Dusk	Clear	Travelling straight ahead	Collision with motor vehicle in traffic	No improper driving / Followed too closely
	01/00/2010		1 out	o rioporty damage omy	Trour one		Buok	O.Ou.	Travelling straight ahead / Turning	Collision with motor vehicle	, , , , , , , , , , , , , , , , , , , ,
76	04/01/2019	Mon 7:40 AM	Peak 2	2 Non-incapacitating	Head-on	Dry	Daylight	Clear	left	in traffic	Unknown
77	04/17/2019	Wed 6:20 PM	Peak 3	0 Property damage only	Angle	Dry	Daylight	Clear	Travelling straight ahead / Turning left	in traffic	Unknown / No improper driving
78	07/22/2019	Mon 4:14 PM	Peak 3	1 Possible	Head-on	Dry	Daylight	Clear	Turning right / Travelling straight ahead	Collision with motor vehicle in traffic	Made an improper turn / Failure to keep in proper lane or running off road / No improper driving
79	08/01/2019	Thu 8:19 AM	Peak 2	0 Property damage only	Angle	Dry	Daylight	Cloudy	Turning left	Collision with motor vehicle in traffic	Unknown
80	08/17/2019	Sat 7:40 PM	Off-peak 2	0 Property damage only	Sideswipe, same direction	Wet	Dark - unlit roadway	Rain	Turning left / Making U-turn	Collision with motor vehicle in traffic	right of way
81	09/03/2019	Tue 8:34 PM	Off-peak 1	1 Non-incapacitating	Single vehicle crash	Dry	Dark - lighted roadway	Clear	Travelling straight ahead	Collision with pedestrian	No improper driving
82	09/15/2019	Sun 6:40 PM	Off-peak 2	0 Property damage only	Angle	Dry	Daylight	Clear	Turning right / Travelling straight ahead	Collision with motor vehicle in traffic	No improper driving / Failed to yield right of way
83	10/05/2019	Sat 4:15 PM	Off-peak 2	0 Property damage only	Sideswipe, same direction	Dry	Daylight	Clear	Changing lanes / Travelling straight ahead	in traffic	Made an improper turn / No improper driving
84	10/14/2019	Mon 12:15 PM	Off-peak 2	0 Property damage only	Angle	Dry	Daylight	Clear	Turning left / Turning right	Collision with motor vehicle in traffic	No improper driving
85	10/23/2019	Wed 9:00 AM	Peak 2	0 Property damage only	Sideswipe, same direction	Dry	Daylight	Clear	Turning right / Slowing or stopped in traffic	Collision with motor vehicle in traffic	Made an improper turn / No improper driving
86	10/31/2019	Thu 6:18 PM	Peak 4	0 Property damage only	Rear-end	Wet	Dark - lighted roadway	Rain	Slowing or stopped in traffic / Travelling straight ahead	Collision with motor vehicle in traffic	Unknown / No improper driving
87	11/04/2019	Mon 11:30 AM	Off-peak 2	2 Possible	Sideswipe, same direction	Dry	Daylight	Clear	Changing lanes / Travelling straight ahead	Collision with motor vehicle in traffic	Failed to yield right of way / Disregarded traffic signs, signals, road markings / No improper driving
88	11/06/2019	Wed 7:21 PM	Off-peak 2	0 Property damage only	Rear-end	Dry	Dark - lighted roadway	Clear		Collision with motor vehicle in traffic	No improper driving / Followed too closely / Failure to keep in proper lane or running off road
89	11/24/2019	Sun 6:43 PM	Off-peak 2	0 Property damage only	Angle	Wet	Dark - lighted roadway	Rain	Changing lanes / Travelling straight ahead	Collision with motor vehicle in traffic	Inattention / No improper driving

90	11/29/2019	Fri 6:20 PM	Peak	2	0 Property damage only	Sideswipe, same direction	Dry	Daylight	Clear	Overtaking/passing	in traffic	No improper driving / Failed to yield right of way
91	12/27/2019	Fri 1:53 PM	Off-peak	2	0 Property damage only	Sideswipe, same direction	Dry	Daylight	Cloudy	Turning left	Collision with motor vehicle in traffic	Unknown
92	12/28/2019	Sat 5:14 PM	Off-peak	1	1 Non-incapacitating	Single vehicle crash	Dry	Dark - lighted roadway	Clear	Turning left	Collision with tree	Illness



BOSTON REGION MPO



Figure 9
Collision Diagram 2015–19
Route 9 and Oak Street

Addressing Priority Corridors from the LRTP Needs Assessment: Route 9 in Framingham and Natick

Index	Crash Date	Day	Time	Peak Hour	# Veh	# Injured Crash Severity	Manner of Collision	Road Surface Condition	Ambient Light Conditions	Weather Conditions	Vehicle Actions Prior to Crash	Most Harmful Event	Driver Contributing Code
1	01/20/2015	Tue	8:38 AM	Peak	:	2 0 Property damage only	Rear-end	Dry	Daylight	Clear	Slowing or stopped in traffic	Collision with motor vehicle in traffic	No improper driving / Other improper action
2	02/20/2015	Eri	12:00 PM	Off-peak		2 0 Property damage only	Sideswipe, same direction	Dry	Daylight	Clear	Slowing or stopped in traffic / Travelling straight ahead	Collision with motor vehicle in traffic	No improper driving / Other improper action
3	03/04/2015		8:54 PM	Off-peak		1 0 Property damage only	Single vehicle crash	Wet	Dark - lighted roadway	Clear	Other	Collision with highway traffic sign post	Other improper action
											Slowing or stopped in traffic /	Collision with motor vehicle	
4	03/05/2015		1:26 PM	Off-peak	;	3 0 Property damage only	Rear-end	Dry	Daylight	Cloudy	Travelling straight ahead /	in traffic Collision with motor vehicle	
6	03/06/2015		5:11 PM	Peak		2 0 Property damage only	Rear-end	Dry	Daylight	Clear	Changing lanes Travelling straight ahead / Changing lanes	in traffic Collision with motor vehicle in traffic	Inattention No improper driving / Other improper action
7	03/19/2015		8:29 AM 4:51 PM	Peak Peak		2 0 Property damage only 2 0 Property damage only	Angle Angle	Dry Dry	Daylight Daylight	Cloudy	Travelling straight ahead / Changing lanes		No improper driving / Other improper action
8	04/01/2015		9:26 AM	Peak		2 0 Property damage only	Sideswipe, same direction	Dry	Daylight	Clear	Travelling straight ahead / Turning left		
													Failure to keep in proper
9	04/10/2015	Fri	2:23 PM	Off-peak	:	2 0 Property damage only	Sideswipe, same direction	Dry	Daylight	Cloudy	Travelling straight ahead Slowing or stopped in traffic /	in traffic Collision with motor vehicle Collision with motor vehicle	lane or running off road / No improper driving
10	05/11/2015	Mon	5:40 PM	Peak	2	2 0 Property damage only	Rear-end	Dry	Daylight	Clear	Backing	in traffic	No improper driving
11	05/13/2015	Wed	2:10 PM	Off-peak	2	2 0 Property damage only	Rear-end	Dry	Daylight	Cloudy	Slowing or stopped in traffic	Collision with motor vehicle in traffic	No improper driving / Other improper action
12	05/22/2015	Eri	7:41 AM	Peak		2 0 Property damage only	Sideswipe, same direction	Dry	Daylight	Clear	Travelling straight ahead	Collision with motor vehicle in traffic	Failure to keep in proper lane or running off road / No improper driving
12	03/22/2013	1 11	7.41 AW	I Cak	•	2 0 1 Toperty damage only	un oction	Ыу		Cical	Travelling Straight ahead	Collision with motor vehicle	No improper driving /
13	05/28/2015	Thu	10:31 PM	Off-peak		2 0 Property damage only	Angle	Dry	Dark - lighted roadway	Clear	Travelling straight ahead	in traffic	Inattention
14	06/02/2015	Tue	9:40 PM	Off-peak		2 0 Property damage only	Sideswipe, same direction	Dry	Dark - lighted roadway	Cloudy	Travelling straight ahead / Changing lanes	Collision with motor vehicle in traffic	Failure to keep in proper lane or running off road / No improper driving
14	00/02/2010	Tuc	0.40 T W	On peak		2 0 1 roperty damage only				Cloudy			
15	06/04/2015	Thu	6:57 PM	Off-peak	:	2 0 Property damage only	Sideswipe, same direction	Dry	Daylight	Clear	Travelling straight ahead / Changing lanes	Collision with motor vehicle in traffic	Failure to keep in proper lane or running off road / No improper driving
		_									Slowing or stopped in traffic /	Collision with motor vehicle	
16	06/04/2015	Thu	2:28 PM	Off-peak	;	3 0 Property damage only	Rear-end	Dry	Daylight	Cloudy	Travelling straight ahead	in traffic	Inattention
17	06/24/2015	Wed	7:26 PM	Off-peak		2 0 Property damage only	Angle	Dry	Daylight	Clear	Travelling straight ahead	Collision with motor vehicle in traffic	Failure to keep in proper lane or running off road / No improper driving
18	07/12/2015	Sun	12:31 PM	Off-peak		2 0 Property damage only	Rear-end	Dry	Daylight	Clear	Entering traffic lane	Collision with motor vehicle in traffic	No improper driving / Followed too closely
10	077 1272013	Juli	12.511 W	Оп-реак		2 0 Property damage only	ivear-end	Ыу	Daylight	Clear			
19	07/18/2015	Sat	12:19 AM	Off-peak	:	2 1 Non-incapacitating	Rear-end	Dry	Dark - lighted roadway	Clear	Slowing or stopped in traffic / Travelling straight ahead	Collision with motor vehicle in traffic	improper driving
20	07/20/2015	Mon	6:45 PM	Off-peak		4 0 Property damage only	Rear-end	Dry	Daylight	Clear	Slowing or stopped in traffic / Travelling straight ahead	Collision with motor vehicle in traffic	Fatigued/asleep / No improper driving
												Collision with motor vehicle	Wrong side or wrong way / Failed to yield right of way /
21	08/04/2015	Tue	6:42 PM	Off-peak		2 0 Property damage only	Rear-end	Wet	Daylight	Clear	Backing / Travelling straight ahead	in traffic Collision with motor vehicle	No improper driving
22	08/17/2015	Mon	3:15 PM	Off-peak		2 0 Property damage only	Angle	Dry	Daylight	Clear	Travelling straight ahead		Other improper action

								nassbor Crasii bat	a 2013-2013				
23	08/21/2015	Fri	1:26 PM	Off-peak	2	0 Property damage only	Sideswipe, same direction	Dry	Daylight	Cloudy	Slowing or stopped in traffic / Turning left	Collision with motor vehicle in traffic	Failure to keep in proper lane or running off road / No improper driving
24	08/21/2015	Fri	7:34 AM	Peak	2	0 Property damage only	Angle	Wet	Daylight	Cloudy / Rain	Slowing or stopped in traffic / Travelling straight ahead	in traffic	No improper driving / Other improper action
25	08/24/2015	Mon	12:25 PM	Off-peak	3	0 Property damage only	Sideswipe, same direction	Wet	Daylight	Cloudy	Travelling straight ahead	Collision with motor vehicle in traffic	Unknown
26	08/27/2015	Thu	7:08 AM	Peak	2	0 Property damage only	Sideswipe, same direction	Dry	Daylight	Clear	Travelling straight ahead / Changing lanes	Collision with motor vehicle in traffic	Failure to keep in proper lane or running off road / No improper driving
27	08/31/2015	Mon	12:24 PM	Off-peak	2	0 Property damage only	Angle	Dry	Daylight	Clear	Travelling straight ahead	Collision with motor vehicle in traffic	Failure to keep in proper lane or running off road / No improper driving
28	09/02/2015	Wed	7:49 AM	Peak	2	Property damage only	Angle	Dry	Daylight	Clear	Travelling straight ahead	Collision with motor vehicle in traffic	No improper driving / Disregarded traffic signs, signals, road markings
												Collision with motor vehicle in traffic	
29	09/08/2015		8:46 PM	Off-peak	2	0 Property damage only	Angle Sideswipe, same	Dry	Dark - lighted roadway	Clear	Travelling straight ahead Travelling straight ahead / Turning	Collision with motor vehicle	
30	09/08/2015		1:27 PM	Off-peak	2	0 Property damage only	direction	Dry	Daylight	Clear	right		improper driving No improper driving / Other
31	09/11/2015		10:56 AM	Off-peak	2	0 Property damage only	Rear-end Sideswipe, same	Wet	Daylight	Cloudy	Slowing or stopped in traffic Travelling straight ahead / Turning		
32	09/27/2015	Sun	8:58 PM	Off-peak	2	0 Property damage only	direction	Dry	Daylight	Clear	left	in traffic	Inattention
33	10/06/2015	Tue	4:19 PM	Peak	2	0 Property damage only	Angle	Dry	Daylight	Clear	Overtaking/passing / Slowing or stopped in traffic	Collision with motor vehicle in traffic	Inattention
34	10/07/2015	Wed	10:00 PM	Off-peak	2	0 Property damage only	Rear-end	Dry	Dark - lighted roadway	Clear	Slowing or stopped in traffic / Travelling straight ahead	Collision with motor vehicle in traffic	No improper driving / Inattention
35	10/23/2015	Fri	10:59 AM	Off-peak	3	0 Property damage only	Rear-end	Dry	Daylight	Clear	Travelling straight ahead / Changing lanes	Collision with motor vehicle in traffic Collision with motor vehicle	lane or running off road
36	11/03/2015	Tue	10:17 AM	Off-peak	2	0 Property damage only	Angle	Dry	Daylight	Clear	Travelling straight ahead	in traffic Collision with motor vehicle	No improper driving
37	11/15/2015	Sun	8:28 AM	Off-peak	2	0 Property damage only	Angle	Dry	Daylight	Clear	Travelling straight ahead	in traffic	No improper driving
38	01/25/2016	Mon	6:37 AM	Off-peak	2	0 Property damage only	Rear-end	Dry	Dawn	Clear	Slowing or stopped in traffic / Travelling straight ahead	Collision with motor vehicle in traffic	No improper driving / Followed too closely
39	02/02/2016	Tue	2:03 AM	Off-peak	2	1 Non-incapacitating	Rear-end	Dry	Dark - lighted roadway	Clear	Slowing or stopped in traffic / Travelling straight ahead	Collision with motor vehicle in traffic	Fatigued/asleep / No improper driving
40	02/06/2016	Sat	3:07 PM	Off-peak	2	0 Property damage only	Rear-end	Wet	Daylight	Cloudy	Slowing or stopped in traffic	Collision with motor vehicle in traffic	No improper driving / Other improper action
41	03/13/2016	Sun	6:19 PM	Peak	2	0 Property damage only	Rear-end	Dry	Daylight	Clear	Slowing or stopped in traffic / Travelling straight ahead	Collision with motor vehicle in traffic	Inattention
42	03/15/2016	Tue	9:47 PM	Off-peak	2	0 Property damage only	Rear-end	Wet	Dark - unlit roadway	Rain / Cloudy	Slowing or stopped in traffic	Collision with motor vehicle in traffic	Inattention
43	03/18/2016	Fri	8:45 AM	Peak	2	0 Property damage only	Sideswipe, same direction	Dry	Daylight	Clear	Travelling straight ahead / Changing lanes	Collision with motor vehicle in traffic	Inattention
44	04/11/2016	Mon	1:21 PM	Off-peak	1	0 Property damage only	Sideswipe, same direction	Dry	Daylight	Clear	Travelling straight ahead	Collision with motor vehicle in traffic	No improper driving

45	05/04/2016	Wed	2:16 PM	Off-peak 2	0 Property damage only	Rear-end	Dry	Daylight	Cloudy	Slowing or stopped in traffic / Travelling straight ahead	Collision with motor vehicle in traffic	No improper driving / Inattention
46	06/09/2016	Thu	4:52 AM	Off-peak 2	0 Property damage only	Rear-end	Dry	Dawn	Clear	Slowing or stopped in traffic / Travelling straight ahead	Collision with motor vehicle in traffic	No improper driving / Other improper action
47	06/30/2016	Thu	11:52 AM	Off-peak 2	0 Property damage only	Rear-end	Dry	Daylight	Clear	Slowing or stopped in traffic / Travelling straight ahead	Collision with motor vehicle in traffic	No improper driving / Other improper action
48	07/12/2016	Tue	9:30 AM	Peak 2	Property damage only	Rear-end	Dry	Daylight	Clear	Slowing or stopped in traffic / Travelling straight ahead	Collision with motor vehicle in traffic	No improper driving / Followed too closely
49	07/13/2016		8:07 AM	Peak 2	Property damage only	Rear-end	Dry	Daylight	Clear	Slowing or stopped in traffic	Collision with motor vehicle in traffic	No improper driving / Other improper action
50	08/04/2016	Thu	12:38 PM	Off-peak 2	3 Possible	Rear-end	Dry	Daylight	Clear	Slowing or stopped in traffic / Travelling straight ahead	Collision with motor vehicle in traffic	No improper driving / Followed too closely
51	08/07/2016		6:20 AM	Off-peak 2	1 Fatal injury	Angle	Dry	Daylight	Clear	Travelling straight ahead / Turning left	Collision with motor vehicle in traffic	No improper driving / Disregarded traffic signs, signals, road markings / Failed to yield right of way
52	08/21/2016	Sun	12:56 PM	Off-peak 3	1 Incapacitating	Angle	Dry	Daylight	Clear	Travelling straight ahead / Turning left	Collision with motor vehicle in traffic	No improper driving / Operating vehicle in erratic, reckless, careless, negligent or aggressive manner
53	09/01/2016	Thu	4:15 PM	Peak 1	0 Property damage only	Sideswipe, same direction	Dry	Daylight	Clear	Turning right	Collision with motor vehicle in traffic	No improper driving
54	09/22/2016	Thu	8:31 AM	Peak 3	0 Property damage only	Rear-end	Dry	Daylight	Clear	Slowing or stopped in traffic / Travelling straight ahead	Collision with motor vehicle in traffic	No improper driving / Inattention
55	09/23/2016	Fri	10:33 AM	Off-peak 2	0 Property damage only	Rear-end	Dry	Daylight	Cloudy	Slowing or stopped in traffic	in traffic	No improper driving / Other improper action
56	10/24/2016	Mon	9:06 AM	Peak 2	0 Property damage only	Sideswipe, same direction	Dry	Daylight	Clear	Travelling straight ahead / Changing lanes	Collision with motor vehicle in traffic	No improper driving / Other improper action
57	10/27/2016	Thu	7:42 PM	Off-peak 2	Property damage only	Rear-end	Wet	Dark - unlit roadway	Rain / Cloudy	Slowing or stopped in traffic / Travelling straight ahead	Collision with motor vehicle in traffic	No improper driving / Inattention
58	12/02/2016	Fri	5:39 PM	Peak 2	0 Property damage only	Sideswipe, same direction	Dry	Dark - lighted roadway	Cloudy	Travelling straight ahead / Changing lanes	Collision with motor vehicle in traffic	Inattention
59	01/13/2017	Fri	12:25 PM	Off-peak 2	0 Property damage only	Rear-end	Dry	Daylight	Clear	Travelling straight ahead	Collision with motor vehicle in traffic	Inattention
60	03/26/2017	Sun	8:47 AM	Off-peak 2	1 Non-incapacitating	Angle	Dry	Daylight	Clear	Travelling straight ahead / Turning left	in traffic	improper action No improper driving / Other
61	05/09/2017	Tue	2:43 PM	Off-peak 2	0 Property damage only	Rear-end Sideswipe, same	Dry	Daylight	Cloudy	Slowing or stopped in traffic	in traffic	improper action Made an improper turn / No
62	05/11/2017	Thu	5:07 PM	Peak 2	0 Property damage only	direction	Dry	Daylight	Clear	Turning right	in traffic	improper driving
63	05/20/2017	Sat	10:09 PM	Off-peak 2	1 Non-incapacitating	Sideswipe, same direction	Dry	Dark - lighted roadway	Clear	Slowing or stopped in traffic / Travelling straight ahead	Collision with motor vehicle in traffic	Unknown / No improper driving
64	05/30/2017	Tue	7:03 AM	Peak 2	0 Property damage only	Sideswipe, same direction	Dry	Daylight	Clear	Travelling straight ahead / Changing lanes	Collision with motor vehicle	Failure to keep in proper lane or running off road / No improper driving
65	06/06/2017	Tue	1:49 PM	Off-peak 2	Property damage only	Rear-end	Wet	Daylight	Rain	Slowing or stopped in traffic / Travelling straight ahead	Collision with motor vehicle in traffic	No improper driving / Inattention
66	07/06/2017	Thu	4:38 PM	Peak 2	0 Property damage only	Rear-end	Dry	Daylight	Clear	Slowing or stopped in traffic	Collision with motor vehicle in traffic	Inattention
67	08/11/2017	Fri	1:01 PM	Off-peak 2	0 Property damage only	Angle	Dry	Daylight	Clear	Travelling straight ahead / Changing lanes	Collision with motor vehicle in traffic	No improper driving / Other improper action

						Sideswipe, same	lacobo i Gracii bata			Travelling straight ahead /	Collision with motor vehicle	No improper driving / Other
68	10/19/2017	Thu	9:59 AM	Peak 2	0 Property damage only	direction	Dry	Daylight	Clear	Changing lanes	in traffic	improper action
69	10/22/2017	Sun	3:31 PM	Off-peak 2	0 Property damage only	Rear-end	Dry	Daylight	Clear	Slowing or stopped in traffic	Collision with motor vehicle in traffic	No improper driving / Other improper action
										Clausian an atomic dia target		No improper driving / Other
70	11/27/2017	Mon	10:39 AM	Off-peak 2	0 Property damage only	Rear-end	Dry	Daylight	Cloudy	Slowing or stopped in traffic	in traffic Collision with motor vehicle	improper action
71	12/13/2017	Wed	6:42 PM	Off-peak 2	0 Property damage only	Angle	Dry	Dark - lighted roadway	Cloudy	Turning left / Making U-turn	in traffic	No improper driving
72	12/14/2017	Thu	1:50 PM	Off-peak 2	0 Property damage only	Rear-end	Dry	Daylight	Clear	Slowing or stopped in traffic / Travelling straight ahead	Collision with motor vehicle in traffic	No improper driving / Inattention
73	02/12/2018	Mon	8:21 PM	Off-peak 2	0 Property damage only	Angle	Dry	Dark - lighted roadway	Clear	Travelling straight ahead / Turning left	Collision with motor vehicle in traffic	Failed to yield right of way / No improper driving
												No improper driving / Other
74	03/22/2018	Thu	1:49 PM	Off-peak 2	0 Property damage only	Rear-end	Wet	Daylight	Cloudy	Slowing or stopped in traffic Slowing or stopped in traffic /	in traffic Collision with motor vehicle	improper action
75	03/29/2018	Thu	5:29 PM	Peak 2	0 Property damage only	Rear-end	Dry	Daylight	Cloudy	Backing	in traffic	Inattention
											Collision with motor vehicle	
76	05/03/2018	Thu	6:44 PM	Off-peak 2	0 Property damage only	Rear-end	Dry	Daylight	Cloudy	Slowing or stopped in traffic	in traffic	Inattention No improper driving / Other
77	05/21/2018	Mon	3:51 PM	Peak 2	0 Property damage only	Rear-end	Dry	Daylight	Clear	Slowing or stopped in traffic	in traffic	improper action
					, , , , ,			, 0				
70	00/05/0040	т	4.50 DM	Do-ali 0	O Danie articularia a a antic	Dana and	D	Day disability	01	Slowing or stopped in traffic / Travelling straight ahead	Collision with motor vehicle in traffic	Na income a debite a
78	06/05/2018	Tue	4:58 PM	Peak 2	0 Property damage only	Rear-end	Dry	Daylight	Clear	Travelling Straight aneau	III trailic	No improper driving
79	09/06/2018	Thu	4:54 PM	Peak 2	0 Property damage only	Sideswipe, same direction	Wet	Daylight	Rain / Cloudy	Travelling straight ahead / Turning right	Collision with motor vehicle in traffic	Failed to yield right of way / No improper driving
	00/40/0040							- " · · ·				No improper driving / Other
80	09/13/2018	Thu	9:04 AM	Peak 2	0 Property damage only	Rear-end	Dry	Daylight	Cloudy	Slowing or stopped in traffic	in traffic	improper action
										Slowing or stopped in traffic /	Collision with motor vehicle	No improper driving /
81	09/23/2018	Sun	1:53 PM	Off-peak 2	0 Property damage only	Rear-end	Dry	Daylight	Cloudy	Travelling straight ahead	in traffic	Distracted
										Slowing or stopped in traffic /	Collision with motor vehicle	No improper driving /
82	10/09/2018	Tue	10:09 AM	Off-peak 2	0 Property damage only	Rear-end	Dry	Daylight	Clear	Travelling straight ahead	in traffic	Followed too closely
					The state of the s	Sideswipe, same					Collision with motor vehicle	
83	10/10/2018	Wed	1:08 PM	Off-peak 2	0 Property damage only	direction	Dry	Daylight	Clear	Turning left	in traffic	No improper driving
84	10/14/2018	Sun	7:27 PM	Off-peak 3	0 Property damage only	Rear-end	Dry	Dark - lighted roadway	Clear	Travelling straight ahead	Collision with motor vehicle in traffic	No improper driving / Inattention
04	10/14/2010	Juli	7.27 T IVI	Оп-реак 3	o i Toperty damage only	Sideswipe, same	. Поту	Bank lighted readinay	Clear	Travelling straight ahead /	Collision with motor vehicle	
85	10/26/2018	Fri	6:05 PM	Peak 2	0 Property damage only	direction	Dry	Dusk	Clear	Changing lanes	in traffic	Inattention
						Cideouine come				Travelling straight shood /	Callinian with mater vehicle	Failed to viold right of way /
86	11/21/2018	Wed	2:42 PM	Off-peak 2	0 Property damage only	Sideswipe, same direction	Dry	Daylight	Clear	Travelling straight ahead / Changing lanes	in traffic	Failed to yield right of way / No improper driving
	22010											
	11/05/22									Travelling straight ahead / Turning		, ,
87	11/27/2018	Tue	5:04 PM	Peak 2	0 Property damage only	Angle	Dry	Dusk	Clear	left	in traffic Collision with motor vehicle	No improper driving
88	12/10/2018	Mon	1:40 PM	Off-peak 2	0 Property damage only	Rear-end	Dry	Daylight	Clear	Slowing or stopped in traffic	in traffic	Inattention
					, , .,,							
	0.4.00.100.40		10 == 011	0"				5 " 1 (Slowing or stopped in traffic /		No improper driving / Other
89	01/06/2019	Sun	12:57 PM	Оп-реак 2	0 Property damage only	Rear-end	Dry	Daylight	Clear	Travelling straight ahead	in traffic	improper action
												Failure to keep in proper
		_				Sideswipe, opposite				Travelling straight ahead /		lane or running off road / No
90	02/05/2019	Tue	3:22 PM	Off-peak 2	0 Property damage only	direction	Dry	Daylight	Clear	Changing lanes	in traffic	improper driving
										Slowing or stopped in traffic /	Collision with motor vehicle	No improper driving /
91	02/23/2019	Sat	2:54 PM	Off-peak 3	0 Property damage only	Rear-end	Dry	Daylight	Clear	Travelling straight ahead	in traffic	Inattention
00	02/02/040	0-1	0.00 DM	Off mark	O Dronorti deserva	Door and	Cmanu	Davlight	Cnaw	Clausing or atoms - disc traffic	Collision with motor vehicle in traffic	No improper driving / Inattention
92	03/02/2019	Sat	2:23 PM	Off-peak 2	0 Property damage only	Rear-end Sideswipe, same	Snow	Daylight	Snow	Slowing or stopped in traffic Travelling straight ahead /	Collision with motor vehicle	
93	03/18/2019	Mon	4:15 PM	Peak 2	0 Property damage only		Dry	Daylight	Clear	Changing lanes		No improper driving

								MassDOI Crash I	Jata 2015-2019				
94	03/25/2019	Mon	2:48 PM	Off-peak	2	0 Property damage only	Rear-end	Dry	Daylight	Clear	Slowing or stopped in traffic / Travelling straight ahead	Collision with motor vehicle in traffic	No improper driving / Other improper action
95	04/07/2019	Sun	8:42 AM	Off-peak	2	0 Property damage only	Angle	Dry	Daylight	Clear	Slowing or stopped in traffic	Collision with motor vehicle in traffic	No improper driving / Other improper action
96	05/17/2019	Fri	4:45 PM	Peak	2	1 Non-incapacitating	Rear-end	Wet	Daylight	Clear	Slowing or stopped in traffic	Collision with motor vehicle in traffic	No improper driving
97	06/11/2019	Tue	1:12 PM	Off-peak	2	0 Property damage only	Rear-end	Dry	Daylight	Clear	Travelling straight ahead	Collision with motor vehicle in traffic	No improper driving / Followed too closely
98	06/17/2019	Mon	8:18 AM	Peak	3	2 Non-incapacitating	Rear-end	Dry	Daylight	Clear	Slowing or stopped in traffic / Travelling straight ahead	Collision with motor vehicle in traffic	No improper driving / Operating vehicle in erratic, reckless, careless, negligent or aggressive manner
99	08/08/2019	Thu	8:00 AM	Peak	2	0 Property damage only	Rear-end	Dry	Daylight	Clear / Other	Travelling straight ahead	Collision with motor vehicle in traffic	No improper driving / Other improper action
100	08/09/2019	Fri	3:25 PM	Off-peak	2	0 Property damage only	Sideswipe, same direction	Dry	Daylight	Clear	Travelling straight ahead	Collision with motor vehicle in traffic	No improper driving / Disregarded traffic signs, signals, road markings
101	08/19/2019	Mon	12:47 PM	Off-peak	2	1 Non-incapacitating	Angle	Dry	Daylight	Clear / Other	Travelling straight ahead / Turning left	Collision with motor vehicle in traffic	Disregarded traffic signs, signals, road markings / Other improper action / No improper driving
102	08/31/2019	Sat	11:42 PM	Off-peak	1	0 Property damage only	Single vehicle crash	Dry	Dark - unlit roadway	Clear	Travelling straight ahead	Collision with median barrier	Fatigued/asleep / Operating vehicle in erratic, reckless, careless, negligent or aggressive manner
103	10/01/2019	Tue	2:14 PM	Off-peak	2	0 Property damage only	Rear-end	Dry	Daylight	Cloudy	Slowing or stopped in traffic	Collision with motor vehicle in traffic	No improper driving / Other improper action
104	10/07/2019			Peak	4	0 Property damage only	Angle	Dry	Daylight	Cloudy	Making U-turn / Turning left	Collision with motor vehicle in traffic	No improper driving
105	11/06/2019	Wed	2:49 PM	Off-peak	2	0 Property damage only	Sideswipe, same direction	Dry	Daylight	Clear	Travelling straight ahead	Collision with motor vehicle in traffic	Inattention
106	11/18/2019		4:58 PM	Peak	2	0 Property damage only	Sideswipe, same direction	Wet	Dark - lighted roadway	Rain		Collision with motor vehicle in traffic	
107	12/16/2019	Mon	12:51 PM	Off-peak	2	0 Property damage only	Sideswipe, same direction	Dry	Daylight	Cloudy / Other	Travelling straight ahead	Collision with motor vehicle in traffic	Unknown

Appendix F: MassDOT Highway Division Project Development Process

Overview of the Project Development Process

Transportation decision-making is complex and can be influenced by legislative mandates, environmental regulations, financial limitations, agency programmatic commitments, and partnering opportunities. Decision-makers and reviewing agencies, when consulted early and often throughout the project development process, can ensure that all participants understand the potential impact these factors can have on project implementation. Project development is the process that takes a transportation improvement from concept through construction.

The MassDOT Highway Division has developed a comprehensive project development process which is contained in Chapter 2 of the *MassDOT Highway Division's Project Development and Design Guide*. The eight-step process covers a range of activities extending from identification of a project need, through completion of a set of finished contract plans, to construction of the project. The sequence of decisions made through the project development process progressively narrows the project focus and, ultimately, leads to a project that addresses the identified needs. The descriptions provided below are focused on the process for a highway project, but the same basic process will need to be followed for non-highway projects as well.

1. Needs Identification

For each of the locations at which an improvement is to be implemented, MassDOT leads an effort to define the problem, establishes project goals and objectives, and defines the scope of the planning needed for implementation. To that end, it has to complete a Project Need Form (PNF), which states in general terms the deficiencies or needs related to the transportation facility or location. The PNF documents the problems and explains why corrective action is needed. For this study, the information defining the need for the project will be drawn primarily, perhaps exclusively, from the present report. Also, at this point in the process, MassDOT meets with potential participants, such as the Metropolitan Planning Organization (MPO) and community members, to allow for an informal review of the project.

The PNF is reviewed by the MassDOT Highway Division district office whose jurisdiction includes the location of the proposed project. MassDOT also sends the PNF to the MPO, for informational purposes. The outcome of this step determines whether the project requires further planning, whether it is already well supported by prior planning studies, and, therefore, whether it is ready to move forward into the design phase, or whether it should be dismissed from further consideration.

2. Planning

This phase will likely not be required for the implementation of the improvements proposed in this planning study, as this planning report should constitute the outcome of this step. However, in general, the purpose of this implementation step is for the project proponent to identify issues, impacts, and approvals that may need to be obtained, so that the subsequent design and permitting processes are understood.

The level of planning needed will vary widely, based on the complexity of the project. Typical tasks include: define the existing context, confirm project need, establish goals and objectives, initiate public outreach, define the project, collect data, develop and analyze alternatives, make recommendations, and provide documentation. Likely outcomes include consensus on the project definition to enable it to move forward into environmental documentation (if needed) and design, or a recommendation to delay the project or dismiss it from further consideration.

3. Project Initiation

At this point in the process, the proponent, MassDOT Highway Division, fills out a Project Initiation Form (PIF) for each improvement, which is reviewed by its Project Review Committee (PRC) and the MPO. The PRC is composed of the Chief Engineer, each District Highway Director, and representatives of the Project Management, Environmental, Planning, Right-of-Way, Traffic, and Bridge departments, and the MassDOT Federal Aid Program Office (FAPO). The PIF documents the project type and description, summarizes the project planning process, identifies likely funding and project management responsibility, and defines a plan for interagency and public participation. First the PRC reviews and evaluates the proposed project based on the MassDOT's statewide priorities and criteria. If the result is positive, MassDOT Highway Division moves the project forward to the design phase, and to programming review by the MPO. The PRC may provide a Project Management Plan to define roles and responsibilities for subsequent steps. The MPO review includes project evaluation based on the MPO's regional priorities and criteria. The MPO may assign project evaluation criteria score, a Transportation Improvement Program (TIP) year, a tentative project category, and a tentative funding category.

4. Environmental Permitting, Design, and Right-of-Way Process

This step has four distinct but closely integrated elements: public outreach, environmental documentation and permitting (if required), design, and right-of-way acquisition (if required). The outcome of this step is a fully designed and permitted project ready for construction. However, a project does not have to be fully designed in order for the MPO to program it in the TIP. The sections below provide more detailed information on the four elements of this step of the project development process.

Public Outreach

Continued public outreach in the design and environmental process is essential to maintain public support for the project and to seek meaningful input on the design elements. The public outreach is often in the form of required public hearings, but can also include less formal dialogues with those interested in and affected by a proposed project.

Environmental Documentation and Permitting

The project proponent, in coordination with the Environmental Services section of the MassDOT Highway Division, will be responsible for identifying and complying with all applicable federal, state, and local environmental laws and requirements. This includes determining the appropriate project category for both the Massachusetts Environmental Protection Act (MEPA) and the National Environmental Protection Act (NEPA). Environmental documentation and permitting is often completed in conjunction with the **Preliminary Design** phase described below.

Design

There are three major phases of design. The first is **Preliminary Design**, which is also referred to as the 25-percent submission. The major components of this phase include full survey of the project area, preparation of base plans, development of basic geometric layout, development of preliminary cost estimates, and submission of a functional design report. Preliminary Design, although not required to, is often completed in conjunction with the Environmental Documentation and Permitting. The next phase is **Final Design**, which is also referred to as the 75-percent and 100-percent submission. The major components of this phase include preparation of a subsurface exploratory plan (if required), coordination of utility relocations, development of traffic management plans through construction zones, development of final cost estimates, and refinement and finalization of the construction plans. Once Final Design is complete, a full set of **Plans, Specifications, and Estimates (PS&E)** is developed for the project.

Right-of-Way Acquisition

A separate set of Right-of-Way plans are required for any project that requires land acquisition or easements. The plans must identify the existing and proposed layout lines, easements, property lines, names of property owners, and the dimensions and areas of estimated takings and easements.

5. Programming (Identification of Funding)

Programming, which typically begins during the design phase, can actually occur at any time during the process, from planning to design. In this step, which is distinct from project initiation, the proponent requests that the MPO place the project in the region's Transportation Improvement Program (TIP). The proponent requesting the project's listing on the TIP can be the community or it can be one of the MPO member agencies (the Regional Planning Agency, MassDOT, and the Regional Transit Authority). The MPO then considers the project in terms of state and regional needs, evaluation criteria, and compliance with the regional Transportation Plan and decides whether to place it in the draft TIP for public review and then in the final TIP.

6. Procurement

Following project design and programming of a highway project, the MassDOT Highway Division publishes a request for proposals. It then reviews the bids and awards the contract to the qualified bidder with the lowest bid.

7. Construction

After a construction contract is awarded, MassDOT Highway Division and the contractor develop a public participation plan and a management plan for the construction process.

8. Project Assessment

The purpose of this step is to receive constituents' comments on the project development process and the project's design elements. MassDOT Highway Division can apply what is learned in this process to future projects.

Project Development Schematic Timetable

Description	Schedule Influence	Typical Duration
Step I: Problem/Need/Opportunity Identification The proponent completes a Project Need Form (PNF). This form is then reviewed by the MassDOT District office which provides guidance to the proponent on the subsequent steps	The Project Need Form has been developed so that it can be prepared quickly by the proponent, including any supporting data that is readily available. The District office shall return comments	1 to 3 months
of the process.	to the proponent within one month of PNF submission.	
Step II: Planning Project planning can range from agreement that the problem should be addressed through a clear solution to a detailed analysis of alternatives and their impacts.	For some projects, no planning beyond preparation of the Project Need Form is required. Some projects require a planning study centered on specific project issues associated with the proposed solution or a narrow family of alternatives. More complex projects will likely require a detailed alternatives analysis.	Project Planning Report: 3 to 24+ months
Step III: Project Initiation The proponent prepares and submits a Project Initiation Form (PIF) and a Transportation Evaluation Criteria (TEC) form in this step. The PIF and TEC are informally reviewed by the Metropolitan Planning Organization (MPO) and MassDOT District office, and formally reviewed by the PRC.	The PIF includes refinement of the preliminary information contained in the PNF. Additional information summarizing the results of the planning process, such as the Project Planning Report, are included with the PIF and TEC. The schedule is determined by PRC staff review (dependent on project complexity) and meeting schedule.	1 to 4 months
Step IV: Design, Environmental, and Right of Way The proponent completes the project design. Concurrently, the proponent completes necessary environmental permitting analyses and files applications for permits. Any right of way needed for the project is identified and the acquisition process begins.	The schedule for this step is dependent upon the size of the project and the complexity of the design, permitting, and right-of-way issues. Design review by the MassDOT district and appropriate sections is completed in this step.	3 to 48+ months
Step V: Programming The MPO considers the project in terms of its regional priorities and determines whether or not to include the project in the draft Regional Transportation Improvement Program (TIP) which is then made available for public comment. The TIP includes a project description and funding source.	The schedule for this step is subject to each MPO's programming cycle and meeting schedule. It is also possible that the MPO will not include a project in its Draft TIP based on its review and approval procedures.	3 to 12+ months
Step VI: Procurement The project is advertised for construction and a contract awarded.	Administration of competing projects can influence the advertising schedule.	1 to 12 months
Step VII: Construction The construction process is initiated including public notification and any anticipated public involvement. Construction continues to project completion.	The duration for this step is entirely dependent upon project complexity and phasing.	3 to 60+ months
Step VIII: Project Assessment The construction period is complete and project elements and processes are evaluated on a voluntary basis. Source: Mess DOT Highway Division Project Days	The duration for this step is dependent upon the proponent's approach to this step and any follow-up required.	1 month

Source: MassDOT Highway Division Project Development and Design Guide